

**Government Gazette** 

### of the State of New South Wales

#### Number 117 Friday, 16 December 2016

The *New South Wales Government Gazette* is the permanent public record of official notices issued by the New South Wales Government. It also contains local council and other notices and private advertisements.

The Gazette is compiled by the Parliamentary Counsel's Office and published on the NSW legislation website (<u>www.legislation.nsw.gov.au</u>) under the authority of the NSW Government. The website contains a permanent archive of past Gazettes.

To submit a notice for gazettal - see Gazette Information.

### **GOVERNMENT NOTICES** Miscellaneous Instruments

#### Energy Savings Scheme (Electricity Load Exemptions) Order 2016

under the

#### Electricity Supply Act 1995

I, Anthony John Roberts MP, Minister for Industry, Resources and Energy, in pursuance of sections 119(1)(b) and 122(2) of the *Electricity Supply Act 1995* and being satisfied that each electricity load to which this Order applies is used in connection with an industry or activity that is both emissions intensive and trade exposed and that the exemptions are generally consistent with the objects of Part 9 of the *Electricity Supply Act 1995*, make the following Order.

Dated this 12<sup>th</sup> day of December 2016.

#### ANTHONY JOHN ROBERTS, MP Minister for Industry, Resources and Energy

#### **Explanatory note**

The objects of this Order are:

- a) to grant exemptions from the Energy Savings Scheme in respect of any electricity load used in connection with a specified activity, and
- b) to specify allowances that may be made by scheme participants in applying the exemptions, and
- c) to authorise the Scheme Regulator to make rules with respect to the exemptions granted by this Order (including rules relating to the assessment of deductions under Division 5 of Part 9 of the *Electricity Supply Act 1995*), and
- d) to revoke the previous order granting exemptions from the Energy Savings Scheme published on 18 December 2015.

This Order is made under sections 119(1)(b) and 122(2) of the Electricity Supply Act 1995.

#### Energy Savings Scheme (Electricity Load Exemptions) Order 2016

under the

Electricity Supply Act 1995

#### 1 Name of Order

This Order is the Energy Savings Scheme (Electricity Load Exemptions) Order 2016.

#### 2 Commencement

This Order commences on 1 January 2017 and is required to be published in the *NSW Government Gazette*.

#### 3 Exemptions

(1) Any electricity load used in connection with a specified activity set out in Column 1 of Schedule 1, at the corresponding location specified in Column 2 of Schedule 1, is

either fully or partially exempt from the Energy Savings Scheme in Part 9 of the *Electricity Supply Act 1995* as specified in Column 3 of Schedule 1.

(2) For partial exemptions, the exemption proportion of each electricity load is specified in Column 4 of Schedule 1 (expressed as a percentage).

#### 4 Allowances

In applying an exemption granted by this Order, a scheme participant may deduct from the total value of its liable acquisitions an allowance of 5% of the exempt proportion (specified in Column 4 of Schedule 1) for electricity losses occurring between the purchase of the electricity by the scheme participant and its use.

#### 5 Rules

The Scheme Regulator is authorised to make rules with respect to the exemptions granted by this Order (including rules relating to the assessment of deductions under Division 5 of Part 9 of the *Electricity Supply Act 1995*).

#### 6 Revocation

The order made under section 119 of the *Electricity Supply Act 1995* dated 15 December 2015 and published in NSW Government Gazette No 115 of 18 December 2015, pages 4149-4152, is revoked.

**Note**: In accordance with section 122(3) of the *Electricity Supply Act* 1995, this revocation will take effect on 1 January 2017.

| Column 1<br>Specified Activity                        | Column 2<br>Location<br>(address)                  | Column 3<br>Type of<br>exemption | Column 4<br>Exempt<br>proportion (for<br>partial<br>exemptions) | Reference  |
|---|--|----------------------------------|---|--|
| Tissue paper<br>manufacturing                         | 63-65 Redfern<br>Street Wetherill<br>Park NSW 2164 | Partial exemption                | 90%   | A.B.C. Paper &<br>Paper Mills Pty Ltd<br>41 003 879 098        |
| Integrated iron and steel manufacturing               | Five Islands Road<br>Port Kembla NSW<br>2505       | Partial exemption                | 90%   | BlueScope Steel<br>(AIS) Pty Ltd 19<br>000 019 625             |
| Production of clinker                                 | Taylor Avenue New<br>Berrima NSW 2577              | Partial exemption                | 90%   | Boral Shared<br>Business Services<br>Pty Ltd 13 008 421<br>761 |
| Production of lime                                    | Hume Street<br>Marulan South<br>NSW 2576           | Partial exemption                | 90%   | Boral Shared<br>Business Services<br>Pty Ltd 13 008 421<br>761 |
| Manufacture of<br>reconstituted wood-<br>based panels | Lowes Mount Road<br>Oberon NSW 2787                | Partial exemption                | 90%   | Borg<br>Manufacturing Pty<br>Ltd 31 003 246<br>357             |
| Manufacture of<br>reconstituted wood-<br>based panels | Lowes Mount Road<br>Oberon NSW 2787                | Partial exemption                | 90%   | Carter Holt Harvey<br>Pinepanels Pty Ltd<br>51 107 211 567     |
| Manufacture of reconstituted wood-                    | Jepsen Avenue<br>Tumut NSW 2720                    | Partial exemption                | 90%   | Carter Holt Harvey<br>Pinepanels Pty Ltd                       |

#### Schedule 1 Table of Exemptions

| Column 1<br>Specified Activity   | Column 2<br>Location<br>(address)                 | Column 3<br>Type of<br>exemption | Column 4<br>Exempt<br>proportion (for<br>partial<br>exemptions) | Reference   |
|--|---|----------------------------------|---|---|
| based panels   |   |                                  |   | 51 107 211 567  |
| Production of magnesia   | 1 and 2 Park<br>Avenue Young<br>NSW 2594          | Partial exemption                | 90%   | Causmag Ore<br>Company Pty Ltd<br>73 004 301 517                      |
| Integrated iron and steel manufacturing  | 2 Maud Street<br>Waratah NSW<br>2298              | Partial exemption                | 90%   | Commonwealth<br>Steel Company Pty<br>Ltd 58 000 007<br>698            |
| Manufacture of carbon steel from cold ferrous feed                               | 2 Maud Street<br>Waratah NSW<br>2298              | Partial exemption                | 90%   | Commonwealth<br>Steel Company Pty<br>Ltd 58 000 007<br>698            |
| Production of glass wool   | 55 Stennett Road<br>Ingleburn NSW<br>2565         | Partial exemption                | 90%   | CSR Building<br>Products Ltd 55<br>008 631 356                        |
| Production of dried<br>distillers grains with<br>solubles                        | 36 Bolong Road<br>Bomaderry NSW<br>2541           | Partial exemption                | 90%   | Honan Holdings<br>Pty Ltd 31 000<br>392 727                           |
| Production of high purity ethanol  | 36 Bolong Road<br>Bomaderry NSW<br>2541           | Partial exemption                | 90%   | Honan Holdings<br>Pty Ltd 31 000<br>392 727                           |
| Production of chlorine<br>gas and sodium<br>hydroxide (caustic<br>soda) solution | 16-20 Beauchamp<br>Road<br>Matraville NSW<br>2036 | Partial exemption                | 90%   | IXOM Operations<br>Pty Ltd 51 600 546<br>512                          |
| Rendering of animal<br>by-products   | Regulator Road<br>Yanco NSW 2703                  | Partial exemption                | 90%   | JBS Australia Pty<br>Limited 14 011 062<br>338                        |
| Rendering of animal<br>by-products   | Muffett Street<br>Scone NSW 2337                  | Partial exemption                | 90%   | JBS Australia Pty<br>Limited 14 011 062<br>338                        |
| Production of ceramic floor and wall tiles                                       | 175 Racecourse<br>Road Rutherford<br>NSW 2320     | Partial exemption                | 90%   | National Ceramic<br>Industries Australia<br>Pty Ltd 83 100 467<br>267 |
| Manufacture of newsprint   | 117 R.W. Henry<br>Drive Ettamogah<br>NSW 2640     | Partial exemption                | 90%   | Norske Skog<br>Paper Mills<br>(Australia) Ltd 84<br>009 477 132       |
| Production of glass containers   | 5 Andrews Road<br>Penrith NSW 2750                | Partial exemption                | 90%   | O-I Australia Pty<br>Ltd 94 004 230 326                               |
| Integrated iron and steel manufacturing  | Ingall Street<br>Mayfield NSW 2304                | Partial exemption                | 90%   | OneSteel<br>Manufacturing Pty<br>Ltd 42 004 651 325                   |
| Manufacture of carbon<br>steel from cold ferrous<br>feed                         | Ingall Street<br>Mayfield NSW 2304                | Partial exemption                | 90%   | OneSteel<br>Manufacturing Pty<br>Ltd 42 004 651 325                   |
| Integrated iron and steel manufacturing  | 22 Kellogg Road<br>Rooty Hill NSW<br>2766         | Partial exemption                | 90%   | OneSteel NSW Pty<br>Ltd 59 003 312 892                                |
| Manufacture of carbon steel from cold ferrous                                    | 22 Kellogg Road<br>Rooty Hill NSW                 | Partial exemption                | 90%   | OneSteel NSW Pty<br>Ltd 59 003 312 892                                |

| Column 1<br>Specified Activity   | Column 2<br>Location<br>(address)                    | Column 3<br>Type of<br>exemption | Column 4<br>Exempt<br>proportion (for<br>partial<br>exemptions) | Reference  |
|--|--|----------------------------------|---|--|
| feed   | 2766   |                                  |   |  |
| Production of ammonia  | 15 Greenleaf Road<br>Kooragang Island<br>NSW 2304    | Partial exemption                | 90%   | Orica Australia Pty<br>Ltd 99 004 117<br>828                               |
| Production of ammonium nitrate   | 15 Greenleaf Road<br>Kooragang Island<br>NSW 2304    | Partial exemption                | 90%   | Orica Australia Pty<br>Ltd 99 004 117<br>828                               |
| Packaging and<br>industrial paper<br>manufacturing                     | 1891 Botany Road<br>Matraville NSW<br>2036           | Partial exemption                | 90%   | Orora Ltd 55 004<br>275 165  |
| Production of polymer<br>grade propene<br>(polymer grade<br>propylene) | 16-20 Beauchamp<br>Road<br>Matraville NSW<br>2036    | Partial exemption                | 90%   | Qenos Pty Ltd 62<br>054 196 771  |
| Production of ethene<br>(ethylene)                                     | 16-20 Beauchamp<br>Road<br>Matraville NSW<br>2036    | Partial exemption                | 90%   | Qenos Pty Ltd 62<br>054 196 771  |
| Production of polyethylene   | 16-20 Beauchamp<br>Road<br>Matraville NSW<br>2036    | Partial exemption                | 90%   | Qenos Pty Ltd 62<br>054 196 771  |
| Production of lime   | Eubindal Road<br>Galong NSW 2585                     | Partial exemption                | 90%   | Sibelco Asia<br>Pacific Pty Ltd 70<br>092 916 811                          |
| Production of lime   | Garthowen Road<br>Attunga NSW 2345                   | Partial exemption                | 90%   | Sibelco Australia<br>Limited 20 000 971<br>844                             |
| Production of<br>hydrogen peroxide                                     | 20-22 McPherson<br>Street<br>Banksmeadow<br>NSW 2019 | Partial exemption                | 90%   | Solvay Interox Pty<br>Ltd 70 000 882 137                                   |
| Production of high<br>purity ethanol                                   | Beelbangera Road<br>Beelbangera NSW<br>2680          | Partial exemption                | 90%   | Tarac<br>Technologies Pty<br>Ltd 28 007 513 813                            |
| Rendering of animal<br>by-products                                     | Dampier Street<br>Wagga Wagga<br>NSW 2650            | Partial exemption                | 90%   | Teys Australia Pty<br>Ltd 38 009 872 600                                   |
| Rendering of animal<br>by-products                                     | 32-90 Phoenix<br>Street Tamworth<br>NSW 2340         | Partial exemption                | 90%   | Teys Australia<br>Southern Pty Ltd<br>53 084 034 695                       |
| Rendering of animal by-products  | Phoenix Street<br>Tamworth NSW<br>2340               | Partial exemption                | 90%   | Thomas Foods<br>International<br>Tamworth Pty<br>Limited 82 089 140<br>634 |
| Aluminium smelting   | 638 Tomago Road<br>Tomago NSW 2322                   | Partial exemption                | 90%   | Tomago Aluminium<br>Company Pty Ltd<br>68 001 862 228                      |
| Packaging and<br>industrial paper<br>manufacturing                     | 436 Gadara Road<br>Tumut NSW 2720                    | Partial exemption                | 90%   | Visy Industries<br>Australia Pty Ltd<br>74 004 337 615                     |

| Column 1<br>Specified Activity                        | Column 2<br>Location<br>(address)            | Column 3<br>Type of<br>exemption | Column 4<br>Exempt<br>proportion (for<br>partial<br>exemptions) | Reference  |
|---|--|----------------------------------|---|--|
| Packaging and<br>industrial paper<br>manufacturing    | 158 Mccredie Rd<br>Smithfield NSW<br>2164    | Partial exemption                | 90%   | Visy Industries<br>Australia Pty Ltd<br>74 004 337 615 |
| Manufacture of<br>reconstituted wood-<br>based panels | Masonite Road<br>Raymond Terrace<br>NSW 2324 | Partial exemption                | 90%   | Weathertex Pty Ltd<br>67 084 713 986                   |



# Fisheries Management (Recreational Fishing in Snowy River Catchment) Order 2016

under the

Fisheries Management Act 1994

I, the Minister for Primary Industries, in pursuance of section 2211A of the *Fisheries Management Act 1994*, make the following Order. Dated, this 22nd day of September 2016.

NIALL BLAIR, MLC Minister for Primary Industries

#### Explanatory note

The object of this Order is to allow certain recreational fishing activities in the Snowy River catchment, subject to compliance with any applicable fishing regulatory controls imposed by or under the *Fisheries Management Act 1994*, for Australian Bass (*Macquaria novemaculeata*), Estuary Perch (*Macquaria colonorum*), Longfin Eel (*Anguilla reinhardtii*) and Southern Shortfin Eel (*Anguilla australis*). This Order is made under section 2211A of the *Fisheries Management Act 1994*.

s2011-410.d18

Fisheries Management (Recreational Fishing in Snowy River Catchment) Order 2016 [NSW]

# Fisheries Management (Recreational Fishing in Snowy River Catchment) Order 2016

under the

Fisheries Management Act 1994

#### 1 Name of Order

This Order is the Fisheries Management (Recreational Fishing in Snowy River Catchment) Order 2016.

#### 2 Commencement

This Order commences on the day on which it is published in the Gazette.

#### 3 Recreational fishing may be carried out

- (1) A recreational fisher may, subject to compliance with any applicable fishing regulatory controls, take or possess any of the following fish, or carry out any fishing activity in connection with the taking or possession of any of those fish, from the Snowy River Catchment:
  - (a) Longfin Eel (Anguilla reinhardtii),
  - (b) Southern Shortfin Eel (*Anguilla australis*).
- (2) A recreational fisher may, subject to compliance with any applicable fishing regulatory controls, carry out any fishing activity for the purpose of taking the following fish from the Snowy River Catchment, but only if any such fish that is caught, gathered, collected or removed from the Catchment is not killed, and is immediately returned to waters from which it was taken:
  - (a) Australian Bass (*Macquaria novemaculeata*),
  - (b) Estuary Perch (*Macquaria colonorum*).
- (3) The common name of a species specified in this clause is for information purposes only and does not limit the description of the species.
- (4) In this clause:

*applicable fishing regulatory controls* means requirements imposed by or under the *Fisheries Management Act 1994* that apply to or in respect of the activities concerned.

**Snowy River Catchment** means the catchment of the Snowy River in NSW as described in the final determination of the Fisheries Scientific Committee to list the aquatic ecological community in that catchment as an endangered ecological community.



# **Notice of Final Determination**

under the

**Threatened Species Conservation Act 1995** 

The Scientific Committee established under the *Threatened Species Conservation Act 1995* has made a final determination to list the following species as a critically endangered species under that Act and, accordingly, Part 1 of Schedule 1A to that Act is amended by inserting the following in alphabetical order in the matter relating to Myrtaceae under the heading **Plants**:

#### Callistemon purpurascens S.M. Douglas & S. David

This Notice commences on the day on which it is published in the Gazette. Dated, this 2nd day of December 2016.

Dr Mark Eldridge Chairperson of the Scientific Committee

#### Copies of final determination and reasons

Copies of the final determination and the reasons for it are available to members of the public (free of charge) as follows:

- (a) on the Internet at www.environment.nsw.gov.au,
- (b) by contacting the Scientific Committee Unit, by post C/- Office of Environment and Heritage, PO Box 1967, Hurstville BC NSW 1481, by telephone (02) 9585 6940 or by facsimile (02) 9585 6606,
- (c) in person at the Office of Environment and Heritage Information Centre, Level 14, 59–61 Goulburn St, Sydney.

s2016-479.d02



# **Notice of Final Determination**

under the

**Threatened Species Conservation Act 1995** 

The Scientific Committee established under the *Threatened Species Conservation Act 1995* has made a final determination to omit the following species as a vulnerable species under that Act, and, accordingly, Schedule 2 to that Act is amended by omitting from Part 1 under the heading **Plants**:

Callitrichaceae

\* Callitriche cyclocarpa Hegelm.

This Notice commences on the day on which it is published in the Gazette. Dated, this 2nd day of December 2016.

Dr Mark Eldridge Chairperson of the Scientific Committee

#### Copies of final determination and reasons

Copies of the final determination and the reasons for it are available to members of the public (free of charge) as follows:

- (a) on the Internet at www.environment.nsw.gov.au,
- (b) by contacting the Scientific Committee Unit, by post C/- Office of Environment and Heritage, PO Box 1967, Hurstville BC NSW 1481, by telephone (02) 9585 6940 or by facsimile (02) 9585 6606,
- (c) in person at the Office of Environment and Heritage Information Centre, Level 14, 59–61 Goulburn St, Sydney.

s2016-486.d03



# **Notice of Final Determination**

under the

**Threatened Species Conservation Act 1995** 

The Scientific Committee established under the *Threatened Species Conservation Act 1995* has made a final determination to list the following species as an endangered species under that Act and, accordingly, Schedule 1 to that Act is amended by inserting the following in appropriate order in Part 1 in the matter relating to Camaenidae under the heading **Molluscs**:

\* Pommerhelix duralensis (Cox, 1868)

Dural Land Snail

This Notice commences on the day on which it is published in the Gazette. Dated, this 2nd day of December 2016.

Dr Mark Eldridge Chairperson of the Scientific Committee

#### Copies of final determination and reasons

Copies of the final determination and the reasons for it are available to members of the public (free of charge) as follows:

- (a) on the Internet at www.environment.nsw.gov.au,
- (b) by contacting the Scientific Committee Unit, by post C/- Office of Environment and Heritage, PO Box 1967, Hurstville BC NSW 1481, by telephone (02) 9585 6940 or by facsimile (02) 9585 6606,
- (c) in person at the Office of Environment and Heritage Information Centre, Level 14, 59–61 Goulburn St, Sydney.

s2016-481.d03



# **Notice of Final Determination**

under the

**Threatened Species Conservation Act 1995** 

The Scientific Committee established under the *Threatened Species Conservation Act 1995* has made a final determination to list the following population as an endangered population under that Act and, accordingly, Schedule 1 to that Act is amended by inserting the following in Part 2 in alphabetical order in the matter relating to Pseudocheiridae under the heading **Mammals**:

Petauroides volans (Kerr, 1792)

Greater Glider population in the Seven Mile Beach National Park area

This Notice commences on the day on which it is published in the Gazette. Dated, this 2nd day of December 2016.

Dr Mark Eldridge Chairperson of the Scientific Committee

#### Copies of final determination and reasons

Copies of the final determination and the reasons for it are available to members of the public (free of charge) as follows:

- (a) on the Internet at www.environment.nsw.gov.au,
- (b) by contacting the Scientific Committee Unit, by post C/- Office of Environment and Heritage, PO Box 1967, Hurstville BC NSW 1481, by telephone (02) 9585 6940 or by facsimile (02) 9585 6606,
- (c) in person at the Office of Environment and Heritage Information Centre, Level 14, 59–61 Goulburn St, Sydney.

s2016-484.d03



# **Notice of Final Determination**

under the

**Threatened Species Conservation Act 1995** 

The Scientific Committee established under the *Threatened Species Conservation Act 1995* has made a final determination to list the following species as a critically endangered species under that Act and, accordingly, Part 1 of Schedule 1A to that Act is amended by inserting the following in alphabetical order in the matter relating to Rutaceae under the heading **Plants**:

Phebalium speciosum I. Telford

This Notice commences on the day on which it is published in the Gazette. Dated, this 2nd day of December 2016.

Dr Mark Eldridge Chairperson of the Scientific Committee

#### Copies of final determination and reasons

Copies of the final determination and the reasons for it are available to members of the public (free of charge) as follows:

- (a) on the Internet at www.environment.nsw.gov.au,
- (b) by contacting the Scientific Committee Unit, by post C/- Office of Environment and Heritage, PO Box 1967, Hurstville BC NSW 1481, by telephone (02) 9585 6940 or by facsimile (02) 9585 6606,
- (c) in person at the Office of Environment and Heritage Information Centre, Level 14, 59–61 Goulburn St, Sydney.

s2016-478.d02



# **Notice of Final Determination**

under the

**Threatened Species Conservation Act 1995** 

The Scientific Committee established under the *Threatened Species Conservation Act 1995* has made a final determination to omit the following species as a critically endangered species under that Act, and, accordingly, Schedule 1A to that Act is amended by omitting from Part 1 in the matter relating to Orchidaceae under the heading **Plants**:

#### \* Prasophyllum uroglossum Rupp

This Notice commences on the day on which it is published in the Gazette. Dated, this 2nd day of December 2016.

Dr Mark Eldridge Chairperson of the Scientific Committee

#### Copies of final determination and reasons

Copies of the final determination and the reasons for it are available to members of the public (free of charge) as follows:

- (a) on the Internet at www.environment.nsw.gov.au,
- (b) by contacting the Scientific Committee Unit, by post C/- Office of Environment and Heritage, PO Box 1967, Hurstville BC NSW 1481, by telephone (02) 9585 6940 or by facsimile (02) 9585 6606,
- (c) in person at the Office of Environment and Heritage Information Centre, Level 14, 59–61 Goulburn St, Sydney.

s2016-485.d03



# **Notice of Final Determination**

under the

**Threatened Species Conservation Act 1995** 

The Scientific Committee established under the *Threatened Species Conservation Act 1995* has made a final determination to list the following species as a vulnerable species under that Act and, accordingly, Schedule 2 to that Act is amended by inserting the following in appropriate order in Part 1 in the matter relating to Orchidaceae under the heading **Plants**:

Pterostylis foliata Hook. f.

This Notice commences on the day on which it is published in the Gazette. Dated, this 2nd day of December 2016.

Dr Mark Eldridge Chairperson of the Scientific Committee

#### Copies of final determination and reasons

Copies of the final determination and the reasons for it are available to members of the public (free of charge) as follows:

- (a) on the Internet at www.environment.nsw.gov.au,
- (b) by contacting the Scientific Committee Unit, by post C/- Office of Environment and Heritage, PO Box 1967, Hurstville BC NSW 1481, by telephone (02) 9585 6940 or by facsimile (02) 9585 6606,
- (c) in person at the Office of Environment and Heritage Information Centre, Level 14, 59–61 Goulburn St, Sydney.

s2016-482.d02



# **Notice of Final Determination**

under the

Threatened Species Conservation Act 1995

The Scientific Committee established under the *Threatened Species Conservation Act 1995* has made a final determination to insert the ecological community referred to in paragraph (a) as a critically endangered ecological community under that Act and, as a consequence, to omit a reference to the ecological community referred to in paragraph (b) as an endangered ecological community and, accordingly:

- (a) Schedule 1A to that Act is amended by inserting in Part 2 in alphabetical order:
  - \* Robertson Basalt Tall Open-forest in the Sydney Basin and South Eastern Highlands Bioregions (as described in the final determination of the Scientific Committee to list the ecological community)
- (b) Schedule 1 to that Act is amended by omitting from Part 3:

Robertson Basalt Tall Open-forest in the Sydney Basin Bioregion (as described in the determination of the Scientific Committee under Division 5 of Part 2)

This Notice commences on the day on which it is published in the Gazette. Dated, this 2nd day of December 2016.

Dr Mark Eldridge Chairperson of the Scientific Committee

#### Copies of final determination and reasons

Copies of the final determination and the reasons for it are available to members of the public (free of charge) as follows:

- (a) on the Internet at www.environment.nsw.gov.au,
- (b) by contacting the Scientific Committee Unit, by post C/- Office of Environment and Heritage, PO Box 1967, Hurstville BC NSW 1481, by telephone (02) 9585 6940 or by facsimile (02) 9585 6606,
- (c) in person at the Office of Environment and Heritage Information Centre, Level 14, 59–61 Goulburn St, Sydney.

s2016-487.d04

#### **Final Determination**

The Scientific Committee, established by the *Threatened Species Conservation Act 1995* (the Act), has made a Final Determination under Section 23 of the Act to list Robertson Basalt Tall Open-forest in the Sydney Basin and South Eastern Highlands Bioregions as a CRITICALLY ENDANGERED ECOLOGICAL COMMUNITY in Part 2 of Schedule 1A of the Act and, as a consequence, to omit reference to the Robertson Basalt Tall Open-forest in the Sydney Basin Bioregion from Part 3 of Schedule 1 (Endangered Ecological Communities) of the Act.

#### This determination contains the following information:

- Parts 1 & 2: Section 4 of the Act defines an ecological community as "an assemblage of species occupying a particular area". These features of Robertson Basalt Tall Open-forest in the Sydney Basin and South Eastern Highlands bioregions are described in Parts 1 and 2 of this Determination, respectively.
- **Part 3**: Part 3 of this Determination describes the eligibility for listing of this ecological community in Part 2 of Schedule 1A of the Act according to criteria as prescribed by the *Threatened Species Conservation Regulation 2010*:
- **Part 4:** Part 4 of this Determination provides additional information intended to aid recognition of this community in the field.

#### Part 1. Assemblage of species

1.1 Robertson Basalt Tall Open-forest in the Sydney Basin and South Eastern Highlands Bioregions, hereafter referred to as the Robertson Basalt Tall Open-forest, is characterised by the assemblage of species listed below.

| Acacia melanoxylon                      | Acaena novae-zelandiae                |
|---|---------------------------------------|
| Adiantum aethiopicum                    | Arrhenechthites mixta                 |
| Asperula conferta                       | Austrostipa rudis                     |
| Clematis aristata                       | Coprosma quadrifida                   |
| Dianella caerulea                       | Dianella longifolia                   |
| Dichelachne inaequiglumis               | Dichondra repens                      |
| Doodia aspera                           | Echinopogon ovatus                    |
| Eucalyptus cypellocarpa                 | Eucalyptus elata                      |
| Eucalyptus fastigata                    | Eucalyptus obliqua                    |
| Eucalyptus piperita                     | Eucalyptus radiata subsp. radiata     |
| Eucalyptus viminalis                    | Eustrephus latifolius                 |
| Galium propinquum                       | Geranium potentilloides               |
| Glycine clandestina                     | Gonocarpus tetragynus                 |
| Hardenbergia violacea                   | Hedycarya angustifolia                |
| Helichrysum scorpioides                 | Hibbertia scandens                    |
| Hydrocotyle peduncularis                | Hymenanthera dentata                  |
| Hypericum gramineum                     | Lagenifera stipitata                  |
| Leucopogon lanceolatus var. lanceolatus | Lomandra longifolia                   |
| Microlaena stipoides                    | Pittosporum multiflorum               |
| Plantago debilis                        | Poa labillardierei var.labillardierei |

Robertson Basalt Tall Open-forest in the SB and SEH bioregions FD.docx ESTABLISHED UNDER THE THREATENED SPECIES CONSERVATION ACT 1995

Poranthera microphylla Schelhammera undulata Smilax australis Stellaria pungens Veronica plebeia Pteridium esculentum Senecio diaschides Stellaria flaccida Tylophora barbata Viola hederacea

1.2 The total species list of the community across all occurrences is likely to be considerably larger than that given above. Due to variation across the range of the community, not all of the above species are present at every site and many sites may also contain species not listed above.

Characteristic species may be abundant or rare and comprise only a subset of the complete list of species recorded in known examples of the community. Some characteristic species show a high fidelity (are relatively restricted) to the community, but may also occur in other communities, while others are more typically found in a range of communities.

The number and identity of species recorded at a site is a function of sampling scale and effort. In general, the number of species recorded is likely to increase with the size of the site and there is a greater possibility of recording species that are rare in the landscape.

Species presence and relative abundance (dominance) will vary from site to site as a function of environmental factors such as soil properties (chemical composition, texture, depth, drainage), topography, climate, and through time as a function of disturbance (*e.g.* fire, logging, grazing) and weather (*e.g.* flooding, drought, extreme heat or cold).

At any one time, above ground individuals of some species may be absent, but the species may be represented below ground in the soil seed bank or as dormant structures such as bulbs, corms, rhizomes, rootstocks or lignotubers.

The species listed above are vascular plants, however the community also includes microorganisms, fungi and cryptogamic plants as well as vertebrate and invertebrate fauna. These components of the community are less well documented.

#### Part 2. Particular area occupied by the ecological community

- 2.1 The assemblage of species listed in Part 1.1 above which characterises the Robertson Basalt Tall Open-forest occurs within the Sydney Basin and South East Highlands Bioregions. These Bioregions are defined by SEWPaC (2012) Interim Biogeographic Regionalisation for Australia, Version 7. Department of Sustainability, Environment, Water, Population and Communities. http://www.environment.gov.au/parks/nrs/science/bioregion-framework/ibra/maps.html
- 2.2 It is the intent of the Scientific Committee that all occurrences of the ecological community (both recorded and as yet unrecorded, and independent of their condition) that occur within these bioregions be covered by this Determination.

Robertson Basalt Tall Open-forest in the SB and SEH bioregions FD.docx ESTABLISHED UNDER THE THREATENED SPECIES CONSERVATION ACT 1995

#### Part 3. Eligibility for listing

#### 3.1 <u>Reasons for determining eligibility for listing</u>

- 3.1.1 Robertson Basalt Tall Open-forest was listed as an Endangered Ecological Community under the Act in 2001 (NSW Scientific Committee 2011). Since this original listing new data have become available and the Scientific Committee has undertaken a review of the conservation status of the ecological community to inform the current listing status under the Act.
- 3.1.2 Robertson Basalt Tall Open-forest has undergone a very large reduction in geographic distribution. Tozer *et al.* (2010) estimated that Southern Highlands Basalt Forest (which includes Robertson Basalt Tall Open-forest) has undergone a reduction of 65–80% from its estimated pre-European distribution. Subsequent analysis of remnant vegetation attributable to Robertson Basalt Tall Open-forest suggests that the pre-European distribution of the ecological community was approximately 67 km<sup>2</sup>, of which only 13.9 km<sup>2</sup> remains (C. Simpson *in litt.* February 2016). The remaining Robertson Basalt Tall Open-forest comprises approximately 300 patches, primarily isolated in cleared land and with a mean patch size of 0.04 km<sup>2</sup> (Tozer *et al.* 2010).
- 3.1.3 The geographic distribution of Robertson Basalt Tall Open-forest is highly restricted. The extent of occurrence is 1,204 km<sup>2</sup>, based on a minimum convex polygon enclosing all mapped occurrences of the community, the method of assessment recommended by IUCN (2014). The area of occupancy (AOO) of Robertson Basalt Tall Open-forest is 352 km<sup>2</sup>, based on occupancy of 2 x 2 km grid cells, the scale recommended for AOO by IUCN (2014).
- 3.1.4 Major threats to Robertson Basalt Tall Open-forest include the impacts of farming, grazing and residential development, inappropriate fire regimes, invasion by weeds and feral animals and climate change (TSSC 2011). Much of the clearing of this community occurred in the hundred years after the opening of the Southern Railway Line in the Southern Highlands in 1867. Robertson Basalt Tall Open-forest was felled for timber and to facilitate the exploitation of the fertile basalt soils for grazing and other farming practices. Future clearing is likely to be associated with ruralresidential development. Much of the remaining forest occurs on private land and unfenced remnants are subject to the impacts of grazing by domestic stock, including selective herbivory, trampling, soil compaction, soil erosion, nutrient enrichment and weed invasion. Invasive species include Asparagus asparagoides (Bridal Creeper), Berberis vulgaris (Barberry), Genista spp (Broom), Hedera helix (English Ivy), Ilex aquifolium (English Holly), Ligustrum lucidum (Largeleaved Privet), Ligustrum. sinense (Small-leaved Privet), Lonicera japonica (Japanese Honeysuckle), Passiflora mollisimma (Banana Passionfruit), Prunus laurocerasus (Cherry Laurel), Pvracantha spp. (Firethorn), Rubus anglocandicans, Rubus leightonii and Rubus ulmifolius (Blackberry) (TSSC 2011). 'Clearing of native vegetation' and 'Loss and degradation of native plant and animal habitat by invasion of escaped garden plants, including aquatic plants' are listed as Key Threatening Processes under the Act.
- 3.1.5 Robertson Basalt Tall Open-forest is included within the Southern Escarpment Wet Sclerophyll Forest class of Keith (2004). Wet sclerophyll forests occur in areas receiving high rainfall and are characterised by high levels of fuel accumulation and fire regimes driven by the rarity of conditions under which low fuel moisture and high fire danger coincide. As a consequence, average fire-return intervals in Robertson Basalt Tall Open-forest are likely to be in the range 50–100 years (Bradstock 2010). Sclerophyll species may be progressively replaced by mesic species in the long-term absence of fire, for example, in remnants isolated from other vegetation in agricultural land. Conversely, frequent burning may eliminate shrub species and promote a grass and forb-

Robertson Basalt Tall Open-forest in the SB and SEH bioregions FD.docx ESTABLISHED UNDER THE THREATENED SPECIES CONSERVATION ACT 1995

dominated understorey (Keith 1996). Thus both inappropriately high frequency fires and inappropriately low frequency fires are threats to this ecological community. 'High frequency fire resulting in the disruption of life cycle processes in plants and animals and loss of vegetation structure and composition' is listed as a Key Threatening Process under the Act.

3.2 Criteria for listing

Robertson Basalt Tall Open-forest in the Sydney Basin and South East Highlands Bioregions is eligible to be listed as a Critically Endangered Ecological Community in accordance with Section 12 of the Act as, in the opinion of the Scientific Committee, it is facing an extremely high risk of extinction in New South Wales in the immediate future, as determined in accordance with the following criteria as prescribed by the *Threatened Species Conservation Regulation 2010*:

#### Clause 17 Reduction in geographic distribution of the ecological community

The ecological community has undergone, is observed, estimated, inferred or reasonably suspected to have undergone or is likely to undergo within a time span appropriate to the life cycle and habitat characteristics of its component species:

(a) a very large reduction in geographic distribution.

Dr Mark Eldridge Chairperson NSW Scientific Committee

#### Part 4. Additional information about the ecological community

The following information is additional to that required to meet the definition of an ecological community under the Act, but is provided to assist in the recognition of Robertson Basalt Tall Open-forest in the field. Given natural variability, along with disturbance history, Robertson Basalt Tall Open-forest may sometimes occur outside the typical range of variation in the features described below.

- 4.1 Robertson Basalt Tall Open-forest is restricted to moist, elevated areas on fertile soils associated with Tertiary volcanics on the Robertson Plateau and at Sassafras located at the northern end of the Morton Plateau. It is known to occur between 650 and 850 m a.s.l. where mean annual rainfall is in the range 1000–1,450 mm. Robertson Basalt Tall Open-forest is currently known to occur in Wingecarribee, Shoalhaven, Palerang and Wollongong local government areas but may occur elsewhere in the bioregions.
- 4.2 Robertson Basalt Tall Open-forest is dominated by *Eucalyptus* species up to, or exceeding, 30 m in height with an open shrub layer and a moist herbaceous groundcover (Tozer *et al.* 2010). The community is characterised by a tall open-forest structure in its climax state, however its original distribution has been highly fragmented by clearing and some remnants now resemble open forest or woodland. The canopy composition is variable but usually dominated by one or more of the species *Eucalyptus fastigata*, *E. cypellocarpa* or *E. radiata* subsp. *radiata*. Other canopy species which may be locally common or dominant include *E. piperita*, *E. elata*, *E. viminalis* and *E. obliqua* (Tozer *et al.* 2010). A eucalypt canopy may be absent from previously cleared or otherwise highly disturbed stands. *Acacia melanoxylon* frequently forms a sub-canopy layer below the *Eucalyptus* spp. or may be the dominant species in heavily disturbed remnants. A sparse shrub layer is usually present but not highly diverse and may include *Leucopogon lanceolatus* var.

Robertson Basalt Tall Open-forest in the SB and SEH bioregions FD.docx ESTABLISHED UNDER THE THREATENED SPECIES CONSERVATION ACT 1995

lanceolatus, Hedycarya angustifolia, Hymenanthera dentata, Pittosporum multiflorum and Coprosma quadrifida. The ground cover is typically dense and contains a diverse range of ferns, forbs and grasses including Lomandra longifolia, Pteridium esculentum, Viola hederacea, Dichondra spp., Microlaena stipoides, Poa labillardierei, Dianella caerulea, Hydrocotyle peduncularis, Poranthera microphylla, Echinopogon ovatus, Geranium potentilloides, Helichrysum scorpioides, Schelhammera undulata, Stellaria pungens, Veronica plebeia, Adiantum aethiopicum, Austrostipa rudis, Galium propinquum and Stellaria flaccida. Grasses such as P. labillardierei are often dominant in drier sites at the western end of the range but the understory becomes progressively more mesic with increasing rainfall to the east.

- 4.3 Robertson Basalt Tall Open-forest includes vegetation described under Map Unit 6k (Robertson Basalt Tall Forest) by Benson and Howell (1994) and Fisher et al. (1995). Tozer et al. (2010) combined Robertson Basalt Tall Open-forest and Mount Gibraltar Forest (listed separately as an Endangered Ecological Community) in a single map unit (WSF p266; Southern Highlands Basalt Forest).
- 4.4 Robertson Basalt Tall Open-forest grades into High Range Sheltered Forest (WSF p66, Tozer et al. 2010) on soils of lower fertility. High Range Sheltered Forest is more common in areas receiving less than 1000 mm in annual rainfall on the tablelands and Great Dividing Range to the west of the Wingecarribee Plateau and differs from Robertson Basalt Tall Open-forest in the more frequent occurrence of species such as Eucalyptus elata, Olearia viscidula, Acacia falciformis, Galium binifolium, E. viminalis, Lagenifera gracilis and E. dalrympleana subsp. dalrympleana. Species that occur more frequently in Robertson Basalt Tall Open-forest than High Range Sheltered Forest include A. melanoxylon, Tylophora barbata, E. fastigata, Hibbertia scandens, Poa labillardierei var. labillardierei, Hardenbergia violacea, Schelhammera undulata, Stellaria flaccida, Asperula conferta and Smilax australis.
- 45 Robertson Basalt Tall Open-forest grades into Tableland Basalt Forest (GW p20, Tozer et al. 2010) with decreasing rainfall and average minimum temperature. Robertson Basalt Tall Openforest rarely occurs in areas receiving less than 1000 mm of annual rainfall while the converse is true for Tableland Basalt Forest. Species common in Robertson Basalt Tall Open-forest but rare or absent from Tableland Basalt Forest include Tylophora barbata, Eustrephus latifolius, Hibbertia scandens, Stellaria flaccida, Schelhammera undulata, Eucalyptus cypellocarpa, Arrhenechthites mixta, Smilax australis, Hedycarya angustifolia, Doodia aspera and Eucalyptus piperita. Species such as Viola hederacea, Coprosma quadrifida, Lomandra longifolia, Hardenbergia violacea, Eucalyptus fastigata, Dianella longifolia, Dianella caerulea and Geranium potentilloides occur in both communities but occur more frequently in Robertson Basalt Tall Open-forest. Species common in Tableland Basalt Forest but rare or absent from Robertson Basalt Tall Open-forest include Cymbonotus lawsonianus, Acacia dealbata, Eucalyptus pauciflora, Plantago varia, Wahlenbergia luteola and Cynoglossum australe. Species such as Eucalyptus viminalis, Hydrocotyle laxiflora, Acaena novae-zelandiae and Viola betonicifolia occur in both communities but are more common in Tableland Basalt Forest.
- 4.6 Small areas of Robertson Basalt Tall Open-forest may occur in Morton National Park in the vicinity of The Vines, however the community grades into temperate rainforest with decreasing elevation in this area (Tozer et al. 2010).
- Robertson Basalt Tall Open-forest is included within the Endangered ecological community listed 4.7 under the Environment Protection and Biodiversity Conservation Act 1999 as 'Upland Basalt Eucalypt Forests of the Sydney Basin Bioregion'. However the Commonwealth listing advice Robertson Basalt Tall Open-forest in the SB and SEH bioregions FD.docx ESTABLISHED UNDER THE THREATENED SPECIES CONSERVATION ACT 1995

excludes some patches, here regarded as Robertson Basalt Tall Open-forest, on the basis of condition or structure thresholds (including patch size, ground cover and tree density).

4.8 Robertson Basalt Tall Open-forest is likely to contain a number of threatened animal species, listed in the table below.

| Species                             | Common name           | TSC Act*                 | EPBC Act <sup>+</sup>                  |
|-------------------------------------|-----------------------|--------------------------|--|
| Birds                               |                       | ~                        | ~                                      |
| Anthochaera phrygia                 | Regent Honeyeater     | Critically               | Critically                             |
| Lathamus discolor                   | Swift Parrot          | Endangered<br>Endangered | Endangered<br>Critically<br>Endangered |
| Calyptorhynchus lathami             | Glossy Black Cockatoo | Vulnerable               | -                                      |
| Lophoictinia isura                  | Square-tailed Kite    | Vulnerable               |  |
| Ninox connivens                     | Barking Owl           | Vulnerable               |  |
| Ninox strenua                       | Powerful Owl          | Vulnerable               |  |
| Pachycephala olivacea               | Olive Whistler        | Vulnerable               |  |
| Mammals                             |                       |                          |  |
| Dasyurus maculatus                  | Tiger Quoll           | Vulnerable               | Endangered                             |
| Miniopterus schreibersii oceanensis | Eastern Bentwing-bat  | Vulnerable               | -                                      |
| Petaurus australis                  | Yellow-bellied Glider | Vulnerable               |  |
| Phascolarctos cinereus              | Koala                 | Vulnerable               | Vulnerable                             |
| Potorous tridactylus                | Long-nosed Potoroo    | Vulnerable               | Vulnerable                             |
| Amphibians                          |                       |                          |  |
| Heleioporus australiacus            | Giant Burrowing Frog  | Vulnerable               | Vulnerable                             |
|                                     |                       |                          |  |

\* Threatened Species Conservation Act 1995

<sup>+</sup> Environment Protection and Biodiversity Conservation Act 1999

#### References

- Benson DH, Howell J (1994) Hawkesbury–Nepean Catchment vegetation mapping: explanatory notes for the Moss Vale - Kiama 1: 100 000 map sheets. Unpublished Report (Royal Botanic Gardens: Sydney)
- Bradstock RA (2010) A biogeographic model of fire regimes in Australia: current and future implications. *Global Ecology and Biogeography* **19**, 145–158.
- Fisher M, Ryan K, Lembit R (1995) The natural vegetation of the Burragorang 1: 100 000 map sheet. *Cunninghamia* **4**, 143–215.
- Keith DA (1996) Fire-driven extinction of plant populations: a synthesis of theory and review of evidence from Australian vegetation. *Proceedings of the Linnean Society of New South Wales* **116**, 37–78.
- Keith DA (2004) Ocean shores to desert dunes: the native vegetation of NSW and the ACT. Department of Environment and Conservation (NSW).

Robertson Basalt Tall Open-forest in the SB and SEH bioregions FD.docx ESTABLISHED UNDER THE THREATENED SPECIES CONSERVATION ACT 1995

- NSW Scientific Committee (2011) Robertson Basalt Tall Open-forest in the Sydney Basin Bioregion. Minor amendment Determination - endangered ecological community. NSW Scientific Committee, Sydney. http://www.environment.nsw.gov.au/determinations/index.htm
- Tozer MG, Turner K, Simpson C, Keith DA, Beukers P, MacKenzie B, Tindall D, Pennay C (2010) Native vegetation of southeast NSW: a revised classification and map for the coast and eastern tablelands. *Cunninghamia* 11, 359–406.
- TSSC (Threatened Species Scientific Committee) (2011) Commonwealth Listing Advice on Upland Basalt Eucalypt Forests of the Sydney Basin Bioregion <u>http://www.environment.gov.au/cgi-bin/sprat/public/publiclookupcommunities.pl</u> (accessed 26 November 2015)

Robertson Basalt Tall Open-forest in the SB and SEH bioregions FD.docx ESTABLISHED UNDER THE THREATENED SPECIES CONSERVATION ACT 1995



### **Notice of Final Determination**

under the

Threatened Species Conservation Act 1995

The Scientific Committee established under the *Threatened Species Conservation Act 1995* has made a final determination to insert the species referred to in paragraph (a) as a critically endangered species under that Act, and, as a consequence, to omit reference to that species as an endangered species and, accordingly:

(a) Schedule 1A to that Act is amended by inserting the following in Part 1 before the matter relating to Psittacidae (under the headings **Animals** and **Birds**):

#### Columbidae

- *Geophaps scripta scripta* (Temminck, 1821) Squatter Pigeon (southern subspecies)
- (b) Schedule 1 to that Act is amended by omitting the following from Part 1 in the matter relating to Columbidae (under the headings **Animals** and **Birds**):
  - \* Geophaps scripta (Temminck, 1821) Squatter Pigeon

This Notice commences on the day on which it is published in the Gazette. Dated, this 2nd day of December 2016.

Dr Mark Eldridge Chairperson of the Scientific Committee

#### Copies of final determination and reasons

Copies of the final determination and the reasons for it are available to members of the public (free of charge) as follows:

- (a) on the Internet at www.environment.nsw.gov.au,
- (b) by contacting the Scientific Committee Unit, by post C/- Office of Environment and Heritage, PO Box 1967, Hurstville BC NSW 1481, by telephone (02) 9585 6940 or by facsimile (02) 9585 6606,
- (c) in person at the Office of Environment and Heritage Information Centre, Level 14, 59–61 Goulburn St, Sydney.

s2016-480.d05



# **Notice of Final Determination**

under the

**Threatened Species Conservation Act 1995** 

The Scientific Committee established under the *Threatened Species Conservation Act 1995* has made a final determination to list the following species as a vulnerable species under that Act and, accordingly, Schedule 2 to that Act is amended by inserting the following in appropriate order in Part 1 in the matter relating to Accipitridae under the heading **Birds**:

Haliaeetus leucogaster (Gmelin, 1788)

White-bellied Sea-eagle

This Notice commences on the day on which it is published in the Gazette. Dated, this 2nd day of December 2016.

Dr Mark Eldridge Chairperson of the Scientific Committee

#### Copies of final determination and reasons

Copies of the final determination and the reasons for it are available to members of the public (free of charge) as follows:

- (a) on the Internet at www.environment.nsw.gov.au,
- (b) by contacting the Scientific Committee Unit, by post C/- Office of Environment and Heritage, PO Box 1967, Hurstville BC NSW 1481, by telephone (02) 9585 6940 or by facsimile (02) 9585 6606,
- (c) in person at the Office of Environment and Heritage Information Centre, Level 14, 59–61 Goulburn St, Sydney.

s2016-483.d02



Notice of Determination for Provisional Listing on an Emergency Basis

under the

Threatened Species Conservation Act 1995

The Scientific Committee established under the *Threatened Species Conservation Act 1995* has made a determination for provisional listing, on an emergency basis, of the following species as a critically endangered species under that Act, and, accordingly, Schedule 1A to that Act is taken to have been amended by inserting in Part 1 in alphabetical order in the matter relating to Dilleniaceae under the heading **Plants**:

Hibbertia fumana Sieber ex Toelken

This Notice commences on the day on which it is published in the Gazette. Dated, this 9th day of December 2016.

Dr Mark Eldridge Chairperson of the Scientific Committee

#### Copies of determination and reasons

Copies of the determination and the reasons for it are available to members of the public (free of charge) as follows:

- (a) on the Internet at www.environment.nsw.gov.au,
- (b) by contacting the Scientific Committee Unit, by post C/- Office of Environment and Heritage, PO Box 1967, Hurstville BC NSW 1481, by telephone (02) 9585 6940 or by facsimile (02) 9585 6606,
- (c) in person at the Office of Environment and Heritage Information Centre, Level 14, 59–61 Goulburn St, Sydney.

s2016-539.d02

### Appointments

#### **CONSTITUTION ACT 1902**

#### MINISTERIAL ARRANGEMENTS FOR THE MINISTER FOR TRADE, TOURISM AND MAJOR EVENTS, AND MINISTER FOR SPORT

Pursuant to section 36 of the *Constitution Act 1902*, His Excellency the Governor, with the advice of the Executive Council, has authorised the Honourable D F Perrottet MP to act for and on behalf of the Minister for Trade, Tourism and Major Events, and Minister for Sport for the period from 9 January to 29 January 2017, inclusive.

MIKE BAIRD MP Premier

14 December 2016

#### CONSTITUTION ACT 1902

MINISTERIAL ARRANGEMENTS FOR THE TREASURER, AND MINISTER FOR INDUSTRIAL RELATIONS

Pursuant to section 36 of the *Constitution Act 1902*, His Excellency the Governor, with the advice of the Executive Council, has authorised the Honourable D F Perrottet MP to act for and on behalf of the Treasurer, and Minister for Industrial Relations for the period from 9 January to 18 January 2017, inclusive.

MIKE BAIRD MP Premier

14 December 2016

#### **CONSTITUTION ACT 1902**

# MINISTERIAL ARRANGEMENTS FOR THE MINISTER FOR PRIMARY INDUSTRIES, AND MINISTER FOR LANDS AND WATER

Pursuant to section 36 of the *Constitution Act 1902*, His Excellency the Governor, with the advice of the Executive Council, has authorised The Honourable L G Williams MP to act for and on behalf of the Minister for Primary Industries, and Minister for Lands and Water for the period from 7 January to 11 January 2017, inclusive; and the Honourable A J Roberts MP to act for and on behalf of the Minister for Primary Industries, and Water for the period from 12 January to 27 January 2017, inclusive.

MIKE BAIRD MP Premier

14 December 2016

#### **CONSTITUTION ACT 1902**

MINISTERIAL ARRANGEMENTS FOR THE MINISTER FOR JUSTICE AND POLICE, MINISTER FOR THE ARTS, AND MINISTER FOR RACING

Pursuant to section 36 of the *Constitution Act 1902*, His Excellency the Governor, with the advice of the Executive Council, has authorised the Honourable D A Elliott MP to act for and on behalf of the Minister for Justice and Police, Minister for the Arts, and Minister for Racing for the period from 17 December to 31 December 2016, inclusive.

MIKE BAIRD MP Premier

14 December 2016

#### CONSTITUTION ACT 1902

#### MINISTERIAL ARRANGEMENTS FOR THE MINISTER FOR PLANNING

Pursuant to section 36 of the *Constitution Act 1902*, His Excellency the Governor, with the advice of the Executive Council, has authorised the Honourable M R Speakman SC MP to act for and on behalf of the Minister for Planning for the period from 12 January to 29 January 2017, inclusive.

MIKE BAIRD MP Premier

14 December 2016

#### **CONSTITUTION ACT 1902**

#### MINISTERIAL ARRANGEMENTS FOR THE ATTORNEY GENERAL

Pursuant to section 36 of the *Constitution Act 1902*, His Excellency the Governor, with the advice of the Executive Council, has authorised the Honourable T W Grant MP to act for and on behalf of the Attorney General for the period from 1 January to 15 January 2017, inclusive.

MIKE BAIRD MP Premier

14 December 2016

#### **CONSTITUTION ACT 1902**

# MINISTERIAL ARRANGEMENTS DURING THE ABSENCE FROM DUTY OF THE PREMIER, AND MINISTER FOR WESTERN SYDNEY

Pursuant to section 36 of the *Constitution Act 1902*, His Excellency the Governor, with the advice of the Executive Council, has authorised the Honourable G D Barilaro MP to act for and on behalf of the Premier, and the Minister for Western Sydney for the periods from 2 January to 6 January 2017 and 11 January to 13 January 2017, inclusive.

MIKE BAIRD MP Premier

14 December 2016

#### **CONSTITUTION ACT 1902**

MINISTERIAL ARRANGEMENTS DURING THE ABSENCE FROM DUTY OF THE PREMIER, AND MINISTER FOR WESTERN SYDNEY

Pursuant to section 36 of the *Constitution Act 1902*, His Excellency the Governor, with the advice of the Executive Council, has authorised the Honourable G D Barilaro MP to act for and on behalf of the Premier, and the Minister for Western Sydney for the period from 17 December to 24 December 2016, inclusive.

MIKE BAIRD MP Premier

14 December 2016

#### WATER MANAGEMENT ACT 2000

Appointment

His Excellency, the Governor, with the advice of the Executive Council, and in pursuance of clauses 5 and 22 of Schedule 5 to the *Water Management Act 2000*, appoints Mrs Lilliane Olive Brady OAM to the Cobar Water Board for a period of 5 years commencing on 7/12/2016.

The Hon Niall Blair MLC Minister for Primary Industries Minister for Lands and Water

#### WATER MANAGEMENT ACT 2000

#### Appointment

His Excellency, the Governor, with the advice of the Executive Council, and in pursuance of clauses 5 and 22 of Schedule 5 to the *Water Management Act 2000*, appoints Mr Peter George Yench to the Cobar Water Board for a period of 5 years commencing on 7/12 2016.

The Hon Niall Blair MLC Minister for Primary Industries Minister for Lands and Water

### **Roads and Maritime Notices**

#### **MARINE SAFETY ACT 1998**

#### MARINE NOTICE

#### Section 12(2)

#### REGULATION OF VESSELS – EXCLUSION ZONE

#### Location

 $Lake \,\,Mulwala\,-Lake \,\,Mulwala \,\,Lagoon, \,adjacent \,\,to \,\,the \,\,Lake \,\,Mulwala \,\,Ski \,\,Club \,\,and \,\,Lake \,\,Mulwala \,\,Holiday \,\,Park.$ 

#### Duration

5:00pm Saturday 31st December 2016 to 1:00am Sunday 1st January 2017, and

2:00pm to 10:30pm Saturday 7th January 2017.

#### Detail

Water skiing exhibitions and fire work displays will be conducted on the waters of the Lake Mulwala Lagoon, as specified above, involving the use of power vessels and persons being towed.

An **EXCLUSION ZONE** is specified during the event, which will be marked by buoys, and will be created at the location specified above.

All vessel operators and persons using the waters of Lake Mulwala should keep a proper lookout, keep well clear of performing and support vessels, and heed the exclusion zone.

Unauthorised vessels and persons are strictly prohibited from entering the exclusion zone which will also be patrolled by Roads and Maritime vessels.

Penalties may apply (section 12(5) – Marine Safety Act 1998)

For full details visit the Roads and Maritime Services website - www.rms.nsw.gov.au/maritime

Marine Notice: SO1669

Date: 14 December 2016

Mike Hammond Delegate

#### **MARINE SAFETY ACT 1998**

#### MARINE NOTICE

Section 12(2)

#### REGULATION OF VESSELS – EXCLUSION ZONE

#### Location

Port Stephens, adjacent to Nelson Bay Marine Breakwall, Nelson Bay.

#### Duration

8.00pm to 10.00pm — Saturday 31 December 2016

#### Detail

A fireworks display will be conducted on Port Stephens, adjacent to Nelson Bay Marine Breakwall, Nelson Bay during the above times. The area directly around the moored firing barge may be dangerous and hazardous while fireworks are being launched.

An **EXCLUSION ZONE** is specified during the event, which will form an area of the waterway around the firing barge.

Vessel operators must keep a proper lookout and should exercise caution near the exclusion zone.

Unauthorised vessels and persons are strictly prohibited from entering the exclusion zone, which will form a 250 metre perimeter around the firing barge and will be patrolled by control vessels.

Penalties may apply (Section 12(5) - Marine Safety Act 1998)

For full details visit the Roads and Maritime Services website - www.rms.nsw.gov.au/maritime

Marine Notice NH16163

Date: 12 December 2016

Rod McDonagh A/Principal Manager North Boating Operations Branch Delegate

#### MARINE SAFETY ACT 1998

#### MARINE NOTICE

Section 12(2)

#### **REGULATION OF VESSELS – EXCLUSION ZONE**

#### Location

Lake Macquarie, adjacent to Wangi RSL Club Jetty, Wangi Wangi Bay.

#### Duration

8.30pm to 10.00pm — Saturday 31 December 2016

#### Detail

A fireworks display will be conducted on Lake Macquarie, adjacent to Wangi RSL Club Jetty, Wangi Wangi Bay during the above times. The area directly around the moored firing barge may be dangerous and hazardous while fireworks are being launched.

An **EXCLUSION ZONE** is specified during the event, which will form an area of the waterway around the firing barge.

Vessel operators must keep a proper lookout and should exercise caution near the exclusion zone.

Unauthorised vessels and persons are strictly prohibited from entering the exclusion zone, which will form a 200 metre perimeter around the firing barge and will be patrolled by control vessels.

Penalties may apply (Section 12(5) – *Marine Safety Act 1998*)

For full details visit the Roads and Maritime Services website - www.rms.nsw.gov.au/maritime

Marine Notice NH16164

Date: 12 December 2016

Rod McDonagh A/Principal Manager North Boating Operations Branch Delegate

#### MARINE SAFETY ACT 1998

MARINE NOTICE

Section 12(2)

#### **REGULATION OF VESSELS – EXCLUSION ZONE**

#### Location

Ulladulla Harbour and Tasman Sea – forming a 125 metre radius of the southern end of Ulladulla Harbour Northern Breakwall.

#### Duration

9.00pm to 10.00pm Saturday 31 December 2016.

#### Detail

A fireworks display celebrating New Years Eve will be conducted from land at the Ulladulla Harbour, as specified above, and during the above times. The waters of the harbour generally may be dangerous and hazardous during the display.

An **EXCLUSION ZONE** is specified during the event and will be created at the location specified above, which will be monitored by control vessels.

Vessel operators must keep a proper lookout and should exercise extreme caution near the exclusion zone.

Unauthorised vessels and persons are strictly prohibited from entering the exclusion zone, which will be patrolled by Roads and Maritime vessels.

Penalties may apply (section 12(5) – Marine Safety Act 1998)

For full details visit the Roads and Maritime Services website - www.rms.nsw.gov.au/maritime

Marine Notice: SO1688

Date: 14 December 2016

Mike Hammond Principal Manager South (Boating Operations) Delegate

#### **MARINE SAFETY ACT 1998**

MARINE NOTICE

Section 12(2)

#### REGULATION OF VESSELS – EXCLUSION ZONE

#### Location

Murray River - near the locality of Moama and:

- (On Saturday 14 January 2017) between the land-based features of the Cobb Highway Bridge downstream to the Riverside Dock, and
- (On Sunday 15 January 2017) between the land-based features of the Port of Echuca and downstream to the Merool Bend.

#### Duration

6.00pm to 7.30pm Saturday 14 January 2017, and

10.00am to 12.00pm on Sunday 15 January 2017.

#### Detail

The swimming leg of a triathlon will be conducted on the waters of the Murray River at the location specified above.

An **EXCLUSION ZONE** is specified during the event and will be created at the location detailed above. Course buoys will be placed and the exclusion zone will be to the starboard hand side (or NSW side) of the river.

A 'transit lane' will be established on the port hand (or Victorian side) of the river and vessels using the transit lane must maintain a speed **not exceeding four knots**.

All vessel operators and persons using the waters of the Murray River should keep a proper lookout, keep well clear of competing swimmers and support vessels, and exercise extreme caution when navigating near the exclusion zone.

Unauthorised vessels and persons are strictly prohibited from entering the exclusion zone which will be patrolled by Roads and Maritime vessels.

Penalties may apply (section 12(5) - Marine Safety Act 1998).

For full details visit the Roads and Maritime Services website - www.rms.nsw.gov.au/maritime

Marine Notice: SO1703

Date: 14 December 2016

Mike Hammond Principal Manager South (Boating Operations) Delegate

#### MARINE SAFETY ACT 1998

#### MARINE NOTICE

#### Section 12(2)

#### **REGULATION OF VESSELS – EXCLUSION ZONE**

#### Location

Tasman Sea adjoining Wollongong Harbour and waters within Wollongong Harbour – defined by:

- 1. the shoreline of Wollongong Harbour adjacent to the intersection of Harbour Street and Cliff Road, to
- 2. the eastern side of the remnants of the stone structure adjacent to the former Wollongong Slipway, Wollongong Harbour, to
- 3. the entrance into the Wollongong Harbour, Tasman Sea.

#### Duration

7.30am to 10.30am Thursday 26 January 2017.

#### Detail

The swimming leg of a triathlon will be conducted on the waters of the Tasman Sea adjoining Wollongong Harbour and waters within Wollongong Harbour as specified above.

An **EXCLUSION ZONE** is specified during the event and will be created at the location detailed above. Course rounding buoys will be placed and the Exclusion Zone will extend for 20 metres outside the buoys at the above times.

Unauthorised vessels and persons are strictly prohibited from entering the exclusion zone which will be patrolled by Roads and Maritime and Water Police vessels.

All vessel operators and persons using the waters specified above should keep a proper lookout, keep well clear of competing swimmers and support vessels, and exercise extreme caution when navigating near the exclusion zone.

Penalties may apply (section 12(5) – Marine Safety Act 1998).

For full details visit the Roads and Maritime Services website - www.rms.nsw.gov.au/maritime

Marine Notice: SO1704

Date: 14 December 2016

Mike Hammond Principal Manager South (Boating Operations) Delegate

### ROADS ACT 1993

ORDER

Governor

I, General The Honourable David Hurley AC DSC (Ret'd) Governor of the State of New South Wales, with the advice of the Executive Council, and pursuant to the definition of *approved toll camera* in section 250A of the *Roads Act 1993*, do, by this Order, approve the types of digital cameras named in Schedule 1 as being designed to take a photograph of a vehicle as it is driven past a toll point and to record on the photograph the matters specified in that definition.

Schedule 1 – Types of digital cameras:

Kapsch VRX-3401-LPC

Kapsch VRX-3401-LPI

Kapsch VRX-2400-LPC

Kapsch VRX-2400-LPI

Signed at Sydney, this 14th day of December, 2016.

By His Excellency's Command,

DUNCAN GAY, MLC Minister for Roads, Maritime and Freight

#### ROADS ACT 1993

#### LAND ACQUISITION (JUST TERMS COMPENSATION) ACT 1991

Notice of Compulsory Acquisition of Land at Ashfield in the Inner West Council Area

Roads and Maritime Services by its delegate declares, with the approval of His Excellency the Governor, that the land described in the schedule below is acquired by compulsory process under the provisions of the *Land Acquisition (Just Terms Compensation) Act 1991* for the purposes of the *Roads Act 1993*.

K DURIE

Manager, Compulsory Acquisition & Road Dedication Roads and Maritime Services

#### Schedule

All those pieces or parcels of land situated in the Inner West Council area, Parish of Concord and County of Cumberland, shown as Lots 101 and 102 Deposited Plan 1223025, being parts of the land in Certificate of Title 2/858653.

The land is said to be in the possession of BPI No 1 Pty Ltd (registered proprietor), BNY Trust Company of Australia Limited (mortgagee) and Bunnings Group Limited (lessee).

(RMS papers: SF2016/160700; RO SF2015/119031)

#### TRANSPORT ADMINISTRATION ACT 1988

#### LAND ACQUISITION (JUST TERMS COMPENSATION) ACT 1991

Transport for NSW

#### ERRATUM

The Notice of Compulsory Acquisition of Land published in the New South Wales Government Gazette No 53 of 24 June 2016, Folio 1570, contained errors. The following corrects those errors and the Gazettal date remains 24 June 2016.

#### Schedule

Schedule should have read:

All that piece of land situated in the Local Government Area of Willoughby, Parish of Willoughby and County of Cumberland, comprising:

- Lot 1 in DP537580, being the whole of land in Certificate of Title 1/537580,
- the whole of land in Auto Consol 1470-104,
- Lot 1 in DP503447, being the whole of land in Certificate of Title 1/503447,
- Lot 3 in DP961402, being the whole of land in Certificate of Title 3/961402, and
- the whole of land in Auto Consol 12181-210,

said to be in the possession of Ausgrid ABN 67 505 337 385 excluding from the compulsory acquisition:

- Easement in Book 1888 No 293 for drainage affecting the part of Lot 2 in DP221896 shown so burdened in DP221896; and
- Easement C997733 for drainage affecting the part of Lot 2 in DP221896 shown so burdened in plan with C997733.

Tom Gellibrand Deputy Program Director Sydney Metro Transport for NSW

### Mining and Petroleum Notices

NOTICE is given that the following applications have been received:

#### **EXPLORATION LICENCE APPLICATIONS**

#### (T16-1168)

No. 5408, MURRAY MACKAY, area of 10 units, for Group 1 and Group 2, dated 1 December, 2016. (Singleton Mining Division).

#### (T16-1170)

No. 5410, SCANDIUM21 PTY LTD (ACN 008 755 155), area of 13 units, for Group 2, dated 6 December, 2016. (Orange Mining Division).

#### (T16-1172)

No. 5412, WESTERN WOOD CAPITAL PTY LTD (ACN 616068832), area of 12 units, for Group 1, dated 8 December, 2016. (Cobar Mining Division).

#### (T16-1173)

No. 5413, WESTERN WOOD CAPITAL PTY LTD (ACN 616068832), area of 42 units, for Group 1, dated 8 December, 2016. (Broken Hill Mining Division).

#### (T16-1174)

No. 5414, WESTERN WOOD CAPITAL PTY LTD (ACN 616068832), area of 100 units, for Group 1, dated 8 December, 2016. (Cobar Mining Division).

(V16-8022)

No. 5416, SILVER CITY MINERALS LIMITED (ACN 130 933 309), area of 98 units, for Group 1, dated 13 December, 2016. (Cobar Mining Division).

The Hon Anthony Roberts MP Minister for Industry, Resources and Energy

NOTICE is given that the following applications have been withdrawn:

#### EXPLORATION LICENCE APPLICATIONS

(T16-1123)

No. 5363, ALKANE RESOURCES LTD (ACN 000 689 216), County of Bathurst, Map Sheet (8730, 8830). Withdrawal took effect on 23 November, 2016.

(T16-1164)

No. 5404, SILVER CITY MINERALS LIMITED (ACN 130 933 309), County of Robinson and County of Yanda, Map Sheet (8035). Withdrawal took effect on 14 December, 2016.

The Hon Anthony Roberts MP Minister for Industry, Resources and Energy

NOTICE is given that the following applications for renewal have been received:

(13-2352)

Exploration Licence No. 6358, RUTILA RESOURCES LIMITED (ACN 139 886 187), area of 4 units. Application for renewal received 7 December, 2016.

(T12-1175)

Exploration Licence No. 8213, ARGENT (KEMPFIELD) PTY LTD (ACN 155 759 550), area of 18 units. Application for renewal received 9 December, 2016.

#### (C00-0308)

Mining Lease No. 1607 (Act 1992), THE WALLERAWANG COLLIERIES LIMITED (ACN 000 001 436), area of 2503 square metres. Application for renewal received 6 December, 2016.

The Hon Anthony Roberts MP Minister for Industry, Resources and Energy

NOTICE is given that the following authorities have been renewed:

#### **RENEWAL OF CERTAIN AUTHORITIES**

#### (07-1229)

Exploration Licence No. 4458, NYMAGEE RESOURCES PTY LTD (ACN 154 131 138) AND AUSMINDEX PTY LIMITED (ACN 003 287 634), County of Mouramba, Map Sheet (8133), area of 4 units, for a further term until 16 December, 2016. Renewal effective on and from 7 December, 2016.

(T08-0138)

Exploration Licence No. 7264, PERILYA BROKEN HILL LIMITED (ACN 099 761 289), County of Yancowinna, Map Sheet (7134), area of 5 units, for a further term until 31 October, 2018. Renewal effective on and from 7 December, 2016.

#### (T12-1211)

Exploration Licence No. 8092, ANTHONY CLAUDE BERGER, Counties of Arrawatta and Gough, Map Sheet (9138), area of 1 units, for a further term until 20 May, 2018. Renewal effective on and from 9 December, 2016.

(13-3088)

Mining Lease No. 1325 (Act 1992), CUMNOCK NO.1 COLLIERY PTY LIMITED (ACN 051 932 122) AND ICRA CUMNOCK PTY LTD (ACN 129 006 819), area of 5500 square metres, for a further term until 9 September, 2035. Renewal effective on and from 15 November, 2016.

#### (15-2570)

Mining Lease No. 1384 (Act 1992), CHARBON COAL PTY LIMITED (ACN 064 237 118) AND SK NETWORKS RESOURCES AUSTRALIA PTY LTD (ACN 003964225), area of 195.5 hectares, for a further term until 18 January, 2038. Renewal effective on and from 19 January, 2017.

The Hon Anthony Roberts MP Minister for Industry, Resources and Energy

#### TRANSFERS

#### (16-1536)

Exploration Licence No. 7257, formerly held by TRI ORIGIN MINING PTY LIMITED (ACN 115 529 112) has been transferred to TARAGO OPERATIONS PTY LTD (ACN 127 810 413). The transfer was registered on 5 December, 2016.

(16-1536)

Exploration Licence No. 7468, formerly held by TRI ORIGIN MINING PTY LIMITED (ACN 115 529 112) has been transferred to TARAGO OPERATIONS PTY LTD (ACN 127 810 413). The transfer was registered on 5 December, 2016.

(16-1536)

Exploration Licence No. 7469, formerly held by TRI ORIGIN MINING PTY LIMITED (ACN 115 529 112) has been transferred to TARAGO OPERATIONS PTY LTD (ACN 127 810 413). The transfer was registered on 5 December, 2016.

#### (16-1536)

Exploration Licence No. 7954, formerly held by TRIAUSMIN PTY LTD (ACN 062 002 475) has been transferred to TARAGO OPERATIONS PTY LTD (ACN 127 810 413). The transfer was registered on 5 December, 2016.

# (16-1536)

Exploration Licence No. 8325, formerly held by OCHRE RESOURCES PTY LTD (ACN 112 833 351) has been transferred to TARAGO OPERATIONS PTY LTD (ACN 127 810 413). The transfer was registered on 5 December, 2016.

#### (16 - 1536)

Exploration Licence No. 8353, formerly held by OCHRE RESOURCES PTY LTD (ACN 112 833 351) has been transferred to TARAGO OPERATIONS PTY LTD (ACN 127 810 413). The transfer was registered on 5 December, 2016.

The Hon Anthony Roberts MP Minister for Industry, Resources and Energy

Notice is given that the following applications have been received:

# **REQUEST FOR TRANSFER APPLICATION**

#### (T16-1009)

Exploration Licence No. 8463, Emmerson Resources Ltd (ACN 117 086 745) and Kenex Pty Ltd (ACN 119 421 868), to Lachlan Resources Pty Ltd (ACN 610 889 882) and Kenex Pty Ltd (ACN 119 421 868) Counties of Gordon, Lincoln & Wellington, Map Sheet (8632 & 8633) area of 135 units. Application for Transfer was received on 10 November 2016.

#### (T16-1009)

Exploration Licence No. 8464, Emmerson Resources Ltd (ACN 117 086 745) and Kenex Pty Ltd (ACN 119 421 868), to Lachlan Resources Pty Ltd (ACN 610 889 882) and Kenex Pty Ltd (ACN 119 421 868) County of Cunningham & Kennedy, Map Sheet (8432) area of 23 units. Application for Transfer was received on 10 December 2016.

#### (04-0578)

Mineral Claim Converted to Lease No. 305, Rimfire Pacific Mining (ACN 006 911 744), to New Gold Fife Pty Ltd (ACN 615 248 149) County of Cunningham, Map Sheet (8332) area of 1.9 hectares. Application for Transfer was received on 10 December 2016.

# (04-0578)

Mineral Claim Converted to Lease No. 305, Rimfire Pacific Mining (ACN 006 911 744), to New Gold Fife Pty Ltd (ACN 615 248 149) County of Cunningham, Map Sheet (8332) area of 2 hectares. Application for Transfer was received on 10 December 2016.

#### (11-1997)

Exploration Licence No. 5534, Rimfire Pacific Mining (ACN 006 911 744), to New Gold Fife Pty Ltd (ACN 615 248 149) County of Cunningham & Kennedy, Map Sheet (8332 & 8432) area of 40 units. Application for Transfer was received on 10 December 2016.

#### (11-1997)

Exploration Licence No. 5565, Rimfire Pacific Mining (ACN 006 911 744), to New Gold Fife Pty Ltd (ACN 615 248 149) County of Cunningham, Map Sheet (8331 & 8341) area of 4 units. Application for Transfer was received on 10 December 2016.

# (11-1997)

Exploration Licence No. 6241, Rimfire Pacific Mining (ACN 006 911 744), to New Gold Fife Pty Ltd (ACN 615 248 149) County of Cunningham & Kennedy, Map Sheet (8332 & 8432) area of 15 units. Application for Transfer was received on 10 December 2016.

# (11-1997)

Exploration Licence No. 7058, Rimfire Pacific Mining (ACN 006 911 744), to New Gold Fife Pty Ltd (ACN 615 248 149) County of Cunningham & Kennedy, Map Sheet (8332 & 8432) area of 35 units. Application for Transfer was received on 10 December 2016.

# (11-1997)

Exploration Licence No. 7959, Rimfire Pacific Mining (ACN 006 911 744), to New Gold Fife Pty Ltd (ACN 615 248 149) County of Cunningham & Kennedy, Map Sheet (8332 & 8432) area of 7 units. Application for Transfer was received on 10 December 2016.

# (11-1997)

Exploration Licence No. 8401, Rimfire Pacific Mining (ACN 006 911 744), to New Gold Fife Pty Ltd (ACN 615 248 149) County of Cunningham & Kennedy, Map Sheet (8331, 8332, 8431 & 8432) area of 100 units. Application for Transfer was received on 10 December 2016.

The Hon Anthony Roberts MP Minister for Industry, Resources and Energy

# **Crown Lands Notices**

1300 886 235 www.crownland.nsw.gov.au

# **DUBBO OFFICE**

#### NOTICE OF PURPOSE OTHER THAN THE DECLARED PURPOSE PURSUANT TO SECTION 34A(2)(b) OF THE CROWN LANDS ACT 1989

PURSUANT to section 34A(2)(b) of the *Crown Lands Act 1989*, the Crown reserve(s) specified in Column 2 of the Schedule is to be used or occupied under a relevant interest granted for the purpose(s) specified in Column 1 of the Schedule where such use or occupation is other than the declared purpose of the reserve

The Hon NIALL BLAIR, MLC Minister for Lands and Water

SCHEDULE

| COLUMN 1   | COLUMN 2   |
|--|--|
| PARKING AREA; ROAD CONSTRUCTION;<br>AMENITIES BUILDING; RESTORATION OF<br>SITE; WALKWAY; ERECTION OF SIGNS | Reserve No. 73189<br>Public Purpose: Public Utility<br>Notified: 20 May 1949<br>File Reference: 16/07106                   |
|  | Reserve No. 81766<br>Public Purpose: Public Recreation<br>Notified: 10 July 1959<br>File Reference: 16/07106               |
|  | Reserve No. 89739<br>Public Purpose: Future Public Requirements<br>Notified: 27 February 1976<br>File Reference: 16/07106  |
| PARKING AREA; AMENITIES BUILDING;<br>ERECTION OF SIGNS   | Reserve No. 1011268<br>Public Purpose: Future Public Requirements<br>Notified: 3 February 2006<br>File Reference: 16/07106 |
|  | Reserve No. 56146<br>Public Purpose: Generally<br>Notified: 11 May 1923<br>File Reference: 16/07106                        |

# **GRAFTON OFFICE**

# NOTIFICATION OF CLOSING OF A ROAD

In pursuance of the provisions of the *Roads Act 1993*, the road hereunder described is closed and the lands comprised therein cease to be public road and the rights of passage and access that previously existed in relation to the road is extinguished. Upon closing, title to the land, comprising the former public road, vests in the body specified in the Schedule hereunder.

The Hon NIALL BLAIR, MLC Minister for Lands and Water

# DESCRIPTION

Parishes – Coolga, Jamison, Dewhurst; County – Jamison Land District – Narrabri; LGA – Narrabri, Walgett

Road Closed: Lot 1 DP 1225272, Lot 2 DP 1225296 File No: 16/00260

# SCHEDULE

On closing, the land within Lot 1 DP 1225272, Lot 2 DP 1225296 remains vested in the State of New South Wales as Crown land.

# NOTIFICATION OF CLOSING OF A ROAD

In pursuance of the provisions of the *Roads Act 1993*, the road hereunder described is closed and the lands comprised therein cease to be public road and the rights of passage and access that previously existed in relation to the road is extinguished. Upon closing, title to the land, comprising the former public road, vests in the body specified in the Schedule hereunder.

The Hon NIALL BLAIR, MLC Minister for Lands and Water

# DESCRIPTION

Parish – Clerk; County – Hardinge

Land District – Inverell; LGA – Armidale Regional

Road Closed: Lot 1 DP 1207266

File No: 14/10779

# SCHEDULE

On closing, the land within Lot 1 DP 1207266 remains vested in the State of New South Wales as Crown land.

# NOTIFICATION OF CLOSING OF A ROAD

In pursuance of the provisions of the *Roads Act 1993*, the road hereunder described is closed and the lands comprised therein cease to be public road and the rights of passage and access that previously existed in relation to the road is extinguished. Upon closing, title to the land, comprising the former public road, vests in the body specified in the Schedule hereunder.

The Hon NIALL BLAIR, MLC Minister for Lands and Water

# DESCRIPTION

Parishes – Nowendoc, Mukki; County – Hawes

Land District – Walcha; LGA – Walcha

Road Closed: Lot 1 DP 1225184 File No: 16/02060

# **SCHEDULE**

On closing, the land within Lot 1 DP 1225184 remains vested in the State of New South Wales as Crown land.

# NOTIFICATION OF CLOSING OF A ROAD

In pursuance of the provisions of the *Roads Act 1993*, the road hereunder described is closed and the lands comprised therein cease to be public road and the rights of passage and access that previously existed in relation to the road is extinguished. Upon closing, title to the land, comprising the former public road, vests in the body specified in the Schedule hereunder.

The Hon NIALL BLAIR, MLC Minister for Lands and Water

# DESCRIPTION

Parish – Bungowannah; County – Hume Land District – Albury; LGA – Greater Hume Shire

Road Closed: Lot 1 DP 1205637

File No: 14/07873

# SCHEDULE

On closing, that part of the land within Lot 1 DP1205637 which was formerly Crown road remains vested in the State of New South Wales as Crown Land.

On closing, that part of the land within Lot 1 DP1205637 which was formerly Council road becomes vested in the State of New South Wales as Crown land.

Council's reference: M0jl

# NOTIFICATION OF CLOSING OF A ROAD

In pursuance of the provisions of the *Roads Act 1993*, the road hereunder described is closed and the lands comprised therein cease to be public road and the rights of passage and access that previously existed in relation to the road is extinguished. Upon closing, title to the land, comprising the former public road, vests in the body specified in the Schedule hereunder.

The Hon NIALL BLAIR, MLC Minister for Lands and Water

# DESCRIPTION

Parish – Mullengandra; County – Goulburn Land District – Albury; LGA – Greater Hume

Road Closed: Lots 2-3 DP 1220536

File No: 14/07738

# **SCHEDULE**

On closing, the land within Lots 2-3 DP 1220536 remains vested in the State of New South Wales as Crown land.

# NOTIFICATION OF CLOSING OF A ROAD

In pursuance of the provisions of the *Roads Act 1993*, the road hereunder described is closed and the lands comprised therein cease to be public road and the rights of passage and access that previously existed in relation to the road is extinguished. Upon closing, title to the land, comprising the former public road, vests in the body specified in the Schedule hereunder.

The Hon NIALL BLAIR, MLC Minister for Lands and Water

# DESCRIPTION

Parish – Mimosa; County – Bourke

Land District – Wagga Wagga; LGA – Temora

Road Closed: Lot 2 DP 1217393

File No: 15/10565

# SCHEDULE

On closing, that part of the land within Lot 2 DP 1217393 which was formerly Crown road remains vested in the State of New South Wales as Crown land.

On closing, that part of the land within Lot 2 DP1217393 which was formerly Council road becomes vested in the State of New South Wales as Crown Land.

Council's reference: NO:NMB:L/01/01

# NOTIFICATION OF CLOSING OF A ROAD

In pursuance of the provisions of the *Roads Act 1993*, the road hereunder described is closed and the lands comprised therein cease to be public road and the rights of passage and access that previously existed in relation to the road is extinguished. Upon closing, title to the land, comprising the former public road, vests in the body specified in the Schedule hereunder.

Parish – Bolaira; County – Wallace Land District – Cooma; LGA – Snowy Monaro Regional

Road Closed: Lot 1 DP 1225385

File No: 16/04517

# **SCHEDULE**

On closing, the land within Lot 1 DP 1225385 remains vested in the State of New South Wales as Crown land.

# NOTIFICATION OF CLOSING OF A ROAD

In pursuance of the provisions of the *Roads Act 1993*, the road hereunder described is closed and the lands comprised therein cease to be public road and the rights of passage and access that previously existed in relation to the road is extinguished. Upon closing, title to the land, comprising the former public road, vests in the body specified in the Schedule hereunder.

The Hon NIALL BLAIR, MLC Minister for Lands and Water

# DESCRIPTION

Parish – Binjura; County – Beresford

Land District - Cooma; LGA - Snowy Monaro Regional

Road Closed: Lot 1 DP 1223696, Lot 1 DP 821703

File No: 16/04004

# SCHEDULE

On closing, the land within Lot 1 DP 1223696 and Lot 1 DP 821703 remains vested in the State of New South Wales as Crown land.

# NOTIFICATION OF CLOSING OF A ROAD

In pursuance of the provisions of the *Roads Act 1993*, the road hereunder described is closed and the lands comprised therein cease to be public road and the rights of passage and access that previously existed in relation to the road is extinguished. Upon closing, title to the land, comprising the former public road, vests in the body specified in the Schedule hereunder.

The Hon NIALL BLAIR, MLC Minister for Lands and Water

# DESCRIPTION

Parish – Terania; County – Rous

Land District – Lismore; LGA – Lismore

Road Closed: Lot 3 DP 1224623

File No: 16/04919

# **SCHEDULE**

On closing, the land within Lot 3 DP 1224623 remains vested in the State of New South Wales as Crown land.

# NOTIFICATION OF CLOSING OF A ROAD

In pursuance of the provisions of the *Roads Act 1993*, the road hereunder described is closed and the lands comprised therein cease to be public road and the rights of passage and access that previously existed in relation to the road is extinguished. Upon closing, title to the land, comprising the former public road, vests in the body specified in the Schedule hereunder.

Parish – Vicars; County – Burnett Land District – Warialda; LGA – Gwydir

Road Closed: Lot 1 DP 1222096 File No: 16/01693

**SCHEDULE** 

On closing, the land within Lot 1 DP 1222096 remains vested in the State of New South Wales as Crown land.

# NOTIFICATION OF CLOSING OF A ROAD

In pursuance of the provisions of the *Roads Act 1993*, the road hereunder described is closed and the lands comprised therein cease to be public road and the rights of passage and access that previously existed in relation to the road is extinguished. Upon closing, title to the land, comprising the former public road, vests in the body specified in the Schedule hereunder.

The Hon NIALL BLAIR, MLC Minister for Lands and Water

#### DESCRIPTION

Parish – West Coraki; County – Richmond Land District – Casino; LGA – Richmond Valley

Road Closed: Lot 1 DP 1225621

File No: 16/04942

# SCHEDULE

On closing, the land within Lot 1 DP 1225621 remains vested in the State of New South Wales as Crown land.

# NOTIFICATION OF CLOSING OF A ROAD

In pursuance of the provisions of the *Roads Act 1993*, the road hereunder described is closed and the lands comprised therein cease to be public road and the rights of passage and access that previously existed in relation to the road is extinguished. Upon closing, title to the land, comprising the former public road, vests in the body specified in the Schedule hereunder.

The Hon NIALL BLAIR, MLC Minister for Lands and Water

# DESCRIPTION

Parish – Mandamah; County – Bourke Land District – Temora Central; LGA – Temora

Road Closed: Lot 1 DP 1224907

File No: 16/05853

# **SCHEDULE**

On closing, the land within Lot 1 DP 1224907 remains vested in the State of New South Wales as Crown land.

# NOTIFICATION OF CLOSING OF A ROAD

In pursuance of the provisions of the *Roads Act 1993*, the road hereunder described is closed and the lands comprised therein cease to be public road and the rights of passage and access that previously existed in relation to the road is extinguished. Upon closing, title to the land, comprising the former public road, vests in the body specified in the Schedule hereunder.

Parish – Bexhill; County – Rous Land District – Lismore; LGA – Lismore

Road Closed: Lot 1 DP 1187889

File No: 07/3645

# **SCHEDULE**

On closing, the land within Lot 1 DP 1187889 remains vested in the State of New South Wales as Crown land.

# NOTICE OF PURPOSE OTHER THAN THE DECLARED PURPOSE PURSUANT TO SECTION 34A(2)(b) OF THE CROWN LANDS ACT 1989

PURSUANT to section 34A(2)(b) of the *Crown Lands Act 1989*, the Crown reserve(s) specified in Column 2 of the Schedule is to be used or occupied under a relevant interest granted for the purpose(s) specified in Column 1 of the Schedule where such use or occupation is other than the declared purpose of the reserve

The Hon NIALL BLAIR, MLC Minister for Lands and Water

# **SCHEDULE**

| COLUMN 1 | COLUMN 2   |
|----------|--|
| GRAZING  | Reserve No. 86626<br>Public Purpose: Rubbish Depot,                        |
|          | Sanitary Purposes<br>Notified: 9 February 1968<br>File Reference: 16/01625 |
|          | File Kelelelice. 10/01023  |

# **GRIFFITH OFFICE**

# NOTICE OF PURPOSE OTHER THAN THE DECLARED PURPOSE PURSUANT TO SECTION 34A(2)(b) OF THE CROWN LANDS ACT 1989

PURSUANT to section 34A(2)(b) of the *Crown Lands Act 1989*, the Crown reserve(s) specified in Column 2 of the Schedule is to be used or occupied under a relevant interest granted for the purpose(s) specified in Column 1 of the Schedule where such use or occupation is other than the declared purpose of the reserve

The Hon NIALL BLAIR, MLC Minister for Lands and Water

# **SCHEDULE**

| COLUMN 1 | COLUMN 2                                       |
|----------|--|
| GRAZING  | Reserve No. 1030008                            |
|          | Public Purpose: Environmental Protection,      |
|          | Public Recreation<br>Notified: 3 December 2010 |
|          | File Reference: 11/04877                       |
|          |  |

# HAY OFFICE

# NOTICE OF PURPOSE OTHER THAN THE DECLARED PURPOSE PURSUANT TO SECTION 34A(2)(b) OF THE CROWN LANDS ACT 1989

PURSUANT to section 34A(2)(b) of the *Crown Lands Act 1989*, the Crown reserve(s) specified in Column 2 of the Schedule is to be used or occupied under a relevant interest granted for the purpose(s) specified in Column 1 of the Schedule where such use or occupation is other than the declared purpose of the reserve

# SCHEDULE

| COLUMN 1 | COLUMN 2   |
|----------|--|
| GRAZING  | Reserve No. 756744<br>Public Purpose: Future Public Requirements<br>Notified: 29 June 2007<br>File Reference: 15/01116 |

# **MAITLAND OFFICE**

# NOTICE OF PURPOSE OTHER THAN THE DECLARED PURPOSE PURSUANT TO SECTION 34A(2)(b) OF THE CROWN LANDS ACT 1989

PURSUANT to section 34A(2)(b) of the *Crown Lands Act 1989*, the Crown reserve(s) specified in Column 2 of the Schedule is to be used or occupied under a relevant interest granted for the purpose(s) specified in Column 1 of the Schedule where such use or occupation is other than the declared purpose of the reserve

The Hon NIALL BLAIR, MLC Minister for Lands and Water

# **SCHEDULE**

| COLUMN 1                 | COLUMN 2   |
|--------------------------|--|
| ENVIRONMENTAL PROTECTION | Reserve No. 1012468<br>Public Purpose: Access and Public Requirements,<br>Tourism Purposes and Environmental and Heritage<br>Conservation<br>Notified: 15 September 2006<br>File Reference: 16/05179 |

# **MOREE OFFICE**

# **REVOCATION OF RESERVATION OF CROWN LAND**

Pursuant to section 90 of the *Crown Lands Act 1989*, the reservation of Crown land specified in Column 1 of the Schedule hereunder is revoked to the extent specified opposite thereto in Column 2 of the Schedule.

The Hon NIALL BLAIR, MLC Minister for Lands and Water

# **SCHEDULE**

| COLUMN 1  | COLUMN 2   |
|---|--|
| Land District: Narrabri<br>Local Government Area: Narrabri Shire Council<br>Locality: Wee Waa<br>Reserve No. 93940<br>Public Purpose: Future Public Requirements<br>Notified: 7 November 1980<br>File Reference: 16/02817 | The part being<br>Lot 256 DP 757125<br>Parish Wee Waa<br>County White<br>of an area of 32.78ha |

# NOTICE OF PURPOSE OTHER THAN THE DECLARED PURPOSE PURSUANT TO SECTION 34A(2)(b) OF THE CROWN LANDS ACT 1989

PURSUANT to section 34A(2)(b) of the *Crown Lands Act 1989*, the Crown reserve(s) specified in Column 2 of the Schedule is to be used or occupied under a relevant interest granted for the purpose(s) specified in Column 1 of the Schedule where such use or occupation is other than the declared purpose of the reserve

| SCHEDULE           |   |
|--------------------|---|
| COLUMN 1           | COLUMN 2  |
| IRRIGATION CHANNEL | Reserve No. 1425<br>Public Purpose: Travelling Stock<br>Notified: 19 May 1879<br>File Reference: 16/00563 |

SCHEDIII E

# SCHEDULE

| COLUMN 1 | COLUMN 2  |
|----------|---|
| GRAZING  | Reserve No. 62691<br>Public Purpose: Water,<br>Camping<br>Notified: 15 May 1931<br>File Reference: 13/09781 |
|          | Reserve No. 98156<br>Public Purpose: Access<br>Notified: 9 May 1986<br>File Reference: 13/09781             |
|          | Reserve No. 160000<br>Public Purpose: Access<br>Notified: 15 August 1986<br>File Reference: 13/09781        |

# **NEWCASTLE OFFICE**

# NOTIFICATION OF CLOSING OF A ROAD

In pursuance of the provisions of the *Roads Act 1993*, the road hereunder described is closed and the lands comprised therein cease to be public road and the rights of passage and access that previously existed in relation to the road is extinguished. Upon closing, title to the land, comprising the former public road, vests in the body specified in the Schedule hereunder.

The Hon NIALL BLAIR, MLC Minister for Lands and Water

# DESCRIPTION

Parish – Seaham; County – Durham Land District – Maitland; LGA – Port Stephens

Road Closed: Lot 1 DP 1223250 File No: 12/07100 RS

# SCHEDULE

On closing, the land within Lot 1 DP 1223250 remains vested in the State of New South Wales as Crown land.

# NOTIFICATION OF CLOSING OF A ROAD

In pursuance of the provisions of the *Roads Act 1993*, the road hereunder described is closed and the lands comprised therein cease to be public road and the rights of passage and access that previously existed in relation to the road is extinguished. Upon closing, title to the land, comprising the former public road, vests in the body specified in the Schedule hereunder.

Parish – Bracebridge; County – Bathurst Land District – Blayney; LGA – Cowra

Road Closed: Lot 1 DP 1216771 File No: 15/07662

# **SCHEDULE**

On closing, the land within Lot 1 DP 1216771 remains vested in the State of New South Wales as Crown land.

# NOTIFICATION OF CLOSING OF A ROAD

In pursuance of the provisions of the *Roads Act 1993*, the road hereunder described is closed and the lands comprised therein cease to be public road and the rights of passage and access that previously existed in relation to the road is extinguished. Upon closing, title to the land, comprising the former public road, vests in the body specified in the Schedule hereunder.

The Hon Niall Blair MLC Minister for Lands and Water

#### DESCRIPTION

Parish – Kinilibah; County – Bourke

Land District – Wagga Wagga; LGA – Coolamon

# **SCHEDULE**

On closing, the land within Lot 1 DP 1224970 remains vested in Coolamon Shire Council as operational land for the purposes of the *Local Government Act 1993*.

Council Reference: TK:MHP:R.09-10

File No: 16/06404

# NOTIFICATION OF CLOSING OF A ROAD

In pursuance of the provisions of the *Roads Act 1993*, the road hereunder described is closed and the lands comprised therein cease to be public road and the rights of passage and access that previously existed in relation to the road is extinguished. Upon closing, title to the land, comprising the former public road, vests in the body specified in the Schedule hereunder.

The Hon NIALL BLAIR, MLC Minister for Lands and Water

# DESCRIPTION

Parish – Merebene; County – Baradine

Land District – Coonabarabran; LGA – Warrumbungle

Road Closed: Lot 1 DP 1220182

File No: 09/01950

# SCHEDULE

On closing, the land within Lot 1 DP 1220182 remains vested in the State of New South Wales as Crown land.

# NOTIFICATION OF CLOSING OF A ROAD

In pursuance of the provisions of the *Roads Act 1993*, the road hereunder described is closed and the lands comprised therein cease to be public road and the rights of passage and access that previously existed in relation to the road is extinguished. Upon closing, title to the land, comprising the former public road, vests in the body specified in the Schedule hereunder.

Parishes – Tunnabidgee, Toolamanang; County – Wellington Land District – Mudgee; LGA – Mid-Western Regional

Road Closed: Lot 3 DP 1223283

File No: 14/05477

# **SCHEDULE**

On closing, the land within Lot 3 DP 1223283 remains vested in the State of New South Wales as Crown land.

# NOTIFICATION OF CLOSING OF A ROAD

In pursuance of the provisions of the *Roads Act 1993*, the road hereunder described is closed and the lands comprised therein cease to be public road and the rights of passage and access that previously existed in relation to the road is extinguished. Upon closing, title to the land, comprising the former public road, vests in the body specified in the Schedule hereunder.

The Hon Niall Blair MLC Minister for Lands and Water

#### DESCRIPTION

Parish – Attunga; County – Inglis

Land District – Tamworth; LGA – Tamworth Regional

Road Closed: Lot 1 DP1224869

File No: 15/11410

# SCHEDULE

On closing, the land within Lot 1 DP1224869 remains vested in Tamworth Regional Council as operational land for the purposes of the *Local Government Act 1993*.

Council Reference: RF707

# NOTIFICATION OF CLOSING OF A ROAD

In pursuance of the provisions of the *Roads Act 1993*, the road hereunder described is closed and the lands comprised therein cease to be public road and the rights of passage and access that previously existed in relation to the road is extinguished. Upon closing, title to the land, comprising the former public road, vests in the body specified in the Schedule hereunder.

The Hon Niall Blair MLC Minister for Lands and Water

# DESCRIPTION

Parish – St Luke; County – Cumberland

Land District – Metropolitan; LGA – Liverpool

Road Closed: Lot 1 DP1226910

File No: 15/07221

# **SCHEDULE**

On closing, the land within Lot 1 DP1226910 remains vested in Liverpool City Council as operational land for the purposes of the *Local Government Act 1993*.

Council Reference: 2015/0645-135766.2015

# NOTIFICATION OF CLOSING OF A ROAD

In pursuance of the provisions of the *Roads Act 1993*, the road hereunder described is closed and the lands comprised therein cease to be public road and the rights of passage and access that previously existed in relation to the road is extinguished. Upon closing, title to the land, comprising the former public road, vests in the body specified in the Schedule hereunder.

The Hon NIALL BLAIR, MLC Minister for Lands and Water

# DESCRIPTION

Parish – Terarra; County – Ashburnham Land District – Molong; LGA – Cabonne

Road Closed: Lot 1 DP 1225669

File No: 10/16017

# SCHEDULE

On closing, the land within Lot 1 DP 1225669 remains and becomes vested in the State of New South Wales as Crown land.

Council's reference: 10/16017

# NOTIFICATION OF CLOSING OF A ROAD

In pursuance of the provisions of the *Roads Act 1993*, the road hereunder described is closed and the lands comprised therein cease to be public road and the rights of passage and access that previously existed in relation to the road is extinguished. Upon closing, title to the land, comprising the former public road, vests in the body specified in the Schedule hereunder.

The Hon NIALL BLAIR, MLC Minister for Lands and Water

# DESCRIPTION

Parish – Duncan; County – Beresford

Land District – Cooma; LGA – Snowy Monaro Regional

Road Closed: Lot 1 DP 1218264

File No: 07/4560

# SCHEDULE

On closing, the land within Lot 1 DP 1218264 remains vested in the State of New South Wales as Crown land.

# **NOWRA OFFICE**

# NOTICE OF PURPOSE OTHER THAN THE DECLARED PURPOSE PURSUANT TO SECTION 34A(2)(b) OF THE CROWN LANDS ACT 1989

PURSUANT to section 34A(2)(b) of the *Crown Lands Act 1989*, the Crown reserve(s) specified in Column 2 of the Schedule is to be used or occupied under a relevant interest granted for the purpose(s) specified in Column 1 of the Schedule where such use or occupation is other than the declared purpose of the reserve

The Hon NIALL BLAIR, MLC Minister for Lands and Water

# SCHEDULE

| COLUMN 1                 | COLUMN 2   |
|--------------------------|--|
| CARAVAN AND CAMPING SITE | Reserve No. 87492<br>Public Purpose: Future Public Requirements<br>Notified: 7 November 1969<br>File Reference: 16/09357 |

# NOTIFICATION OF CLOSING OF A ROAD

In pursuance of the provisions of the *Roads Act 1993*, the road hereunder described is closed and the lands comprised therein cease to be public road and the rights of passage and access that previously existed in relation to the road is extinguished. Upon closing, title to the land, comprising the former public road, vests in the body specified in the Schedule hereunder.

The Hon NIALL BLAIR, MLC Minister for Lands and Water

# DESCRIPTION

Parish – Stubbo; County – Bligh Land District – Mudgee; LGA – Mid-Western Regional

Road Closed: Lot 1 DP 1218313 File No: DB06H52

# **SCHEDULE**

On closing, the land within Lot 1 DP 1218313 remains vested in the State of New South Wales as Crown land.

# NOTIFICATION OF CLOSING OF A ROAD

In pursuance of the provisions of the *Roads Act 1993*, the road hereunder described is closed and the lands comprised therein cease to be public road and the rights of passage and access that previously existed in relation to the road is extinguished. Upon closing, title to the land, comprising the former public road, vests in the body specified in the Schedule hereunder.

The Hon NIALL BLAIR, MLC Minister for Lands and Water

#### DESCRIPTION

Parish – Moruya; County – Dampier Land District – Moruya; LGA – Eurobodalla

Road Closed: Lot 1 DP 1224858 File No: 15/07297

# SCHEDULE

On closing, the land within Lot 1 DP 1224858 remains vested in the State of New South Wales as Crown land.

# NOTIFICATION OF CLOSING OF A ROAD

In pursuance of the provisions of the *Roads Act 1993*, the road hereunder described is closed and the lands comprised therein cease to be public road and the rights of passage and access that previously existed in relation to the road is extinguished. Upon closing, title to the land, comprising the former public road, vests in the body specified in the Schedule hereunder.

The Hon NIALL BLAIR, MLC Minister for Lands and Water

# DESCRIPTION

Parish – Coolringdon; County – Beresford

Land District - Cooma; LGA - Snowy Monaro Regional

Road Closed: Lot 1 DP 1187890

File No: GB07H373

# **SCHEDULE**

On closing, the land within Lot 1 DP 1187890 remains vested in the State of New South Wales as Crown land.

# NOTIFICATION OF CLOSING OF A ROAD

In pursuance of the provisions of the *Roads Act 1993*, the road hereunder described is closed and the lands comprised therein cease to be public road and the rights of passage and access that previously existed in relation to the road is extinguished. Upon closing, title to the land, comprising the former public road, vests in the body specified in the Schedule hereunder.

The Hon NIALL BLAIR, MLC Minister for Lands and Water

# DESCRIPTION

Parish – Bronte; County – Auckland Land District – Bega; LGA – Bega Valley

Road Closed: Lot 2 DP 1224463 File No: 12/06064

#### **SCHEDULE**

On closing, the land within Lot 2 DP 1224463 remains vested in the State of New South Wales as Crown land.

# NOTIFICATION OF CLOSING OF A ROAD

In pursuance of the provisions of the *Roads Act 1993*, the road hereunder described is closed and the lands comprised therein cease to be public road and the rights of passage and access that previously existed in relation to the road is extinguished. Upon closing, title to the land, comprising the former public road, vests in the body specified in the Schedule hereunder.

The Hon NIALL BLAIR, MLC Minister for Lands and Water

# DESCRIPTION

Parish – Frederick; County – Cumberland Land District – Windsor; LGA – Hornsby

Road Closed: Lot 1 DP 1149395

File No: Crown Land Ref: MN06H240. J Lucas, Solicitor Ref: 57958268

# SCHEDULE

On closing, the land within Lot 1 DP 1149395 remains vested in the State of New South Wales as Crown land.

# NOTICE OF PURPOSE OTHER THAN THE DECLARED PURPOSE PURSUANT TO SECTION 34A(2)(b) OF THE CROWN LANDS ACT 1989

PURSUANT to section 34A(2)(b) of the *Crown Lands Act 1989*, the Crown reserve(s) specified in Column 2 of the Schedule is to be used or occupied under a relevant interest granted for the purpose(s) specified in Column 1 of the Schedule where such use or occupation is other than the declared purpose of the reserve

The Hon NIALL BLAIR, MLC Minister for Lands and Water

# **SCHEDULE**

| COLUMN 1           | COLUMN 2  |
|--------------------|---|
| PIPELINE; PIPELINE | Reserve No. 1011949<br>Public Purpose: Access and Public Requirements,<br>Tourism Purposes and Environmental and Heritage<br>Conservation<br>Notified: 25 August 2006<br>File Reference: 14/00427 |

| COLUMN 1    | COLUMN 2  |
|-------------|---|
| BUFFER ZONE | Reserve No. 1011949                             |
|             | Public Purpose: Access and Public Requirements, |
|             | Tourism Purposes and Environmental and Heritage |
|             | Conservation                                    |
|             | Notified: 25 August 2006                        |
|             | File Reference: 14/00427                        |
|             | Reserve No. 56146                               |
|             | Public Purpose: Generally                       |
|             | Notified: 11 May 1923                           |
|             | File Reference: 16/07106                        |

# **ORANGE OFFICE**

# NOTICE OF PURPOSE OTHER THAN THE DECLARED PURPOSE PURSUANT TO SECTION 34A(2)(b) OF THE CROWN LANDS ACT 1989

PURSUANT to section 34A(2)(b) of the *Crown Lands Act 1989*, the Crown reserve(s) specified in Column 2 of the Schedule is to be used or occupied under a relevant interest granted for the purpose(s) specified in Column 1 of the Schedule where such use or occupation is other than the declared purpose of the reserve

The Hon NIALL BLAIR, MLC Minister for Lands and Water

# SCHEDULE

| COLUMN 1                                  | COLUMN 2   |
|---|--|
| ENVIRONMENTAL PROTECTION; STORAGE<br>AREA | Reserve No. 756905<br>Public Purpose: Future Public Requirements<br>Notified: 29 June 2007<br>File Reference: 16/03533 |

# **REVOCATION OF RESERVATION OF CROWN LAND**

Pursuant to section 90 of the *Crown Lands Act 1989*, the reservation of Crown land specified in Column 1 of the Schedule hereunder is revoked to the extent specified opposite thereto in Column 2 of the Schedule.

The Hon NIALL BLAIR, MLC Minister for Lands and Water

# SCHEDULE

| COLUMN 1   | COLUMN 2   |
|--|--|
| Land District: Parkes<br>Local Government Area: Parkes Shire Council<br>Locality: Parkes<br>Reserve No. 86164<br>Public Purpose: Quarry<br>Notified: 3 February 1967                   | The whole being<br>Lot 920 DP No 750152<br>Parish Currajong<br>County Ashburnham |
| Land District: Parkes<br>Local Government Area: Parkes Shire Council<br>Locality: Parkes<br>Reserve No. 750152<br>Public Purpose: Future Public Requirements<br>Notified: 29 June 2007 | The Part being<br>Lot 920 DP No 750152<br>Parish Currajong<br>County Ashburnham  |

File Reference: 14/05154

# SYDNEY METROPOLITAN OFFICE

#### ROADS ACT 1993

ORDER

Transfer of a Crown Road to Council

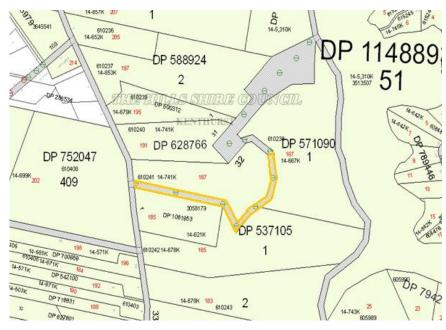
In pursuance of the provisions of Section 151, *Roads Act 1993*, the Crown public road specified in Schedule 1 is transferred to the Roads Authority specified in Schedule 2, as from the date of publication of this notice and from that date the road specified in Schedule 1 ceases to be a Crown public road.

THE HON NIALL BLAIR, MLC Minister for Lands and Water

# **SCHEDULE 1**

Land District – Windsor Local Government Area – The Hills Shire Parish – Nelson; County – Cumberland

Crown public road located off Pitt Town Road at Kenthurst as shown by orange outline on the diagram hereunder.



**SCHEDULE 2** 

Roads Authority: The Hills Shire Council File No: 13/12920

# **SCHEDULE 1**

# Land District – Penrith Local Government Area – Blue Mountains City Parish – Linden; County – Cook

Crown public road known as Bedford Road at Woodford as shown by orange outline on the diagram hereunder.



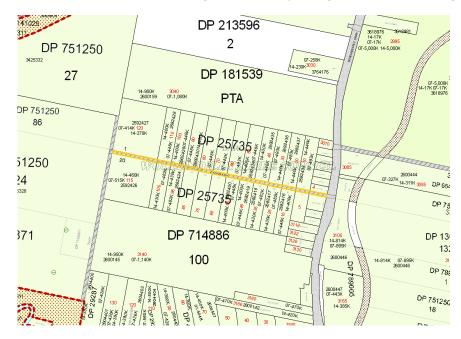
# **SCHEDULE 2**

Roads Authority: Blue Mountains City Council File No: 15/11256

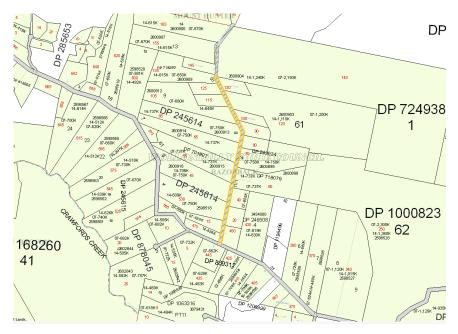
# **SCHEDULE 1**

Land District – Picton Local Government Area – Wollondilly Shire Parish – Bargo, Picton, Weromba, Warragamba County – Camden

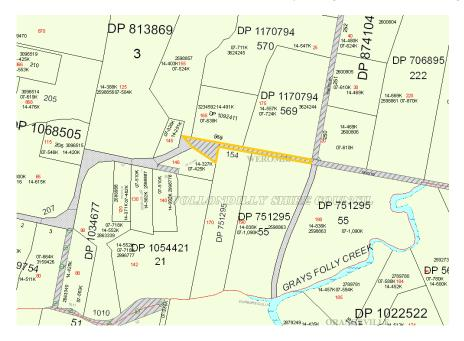
Crown public road known as Caloola Road at Bargo as shown by orange outline on the diagram hereunder.



Crown public road known as Rotherwood Road at Razorback as shown by orange outline on the diagram hereunder.



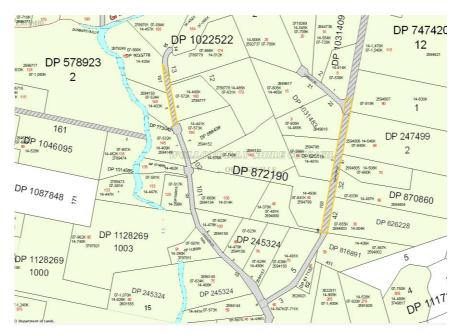
Crown public road known as News Road at Werombi as shown by orange outline on the diagram hereunder.



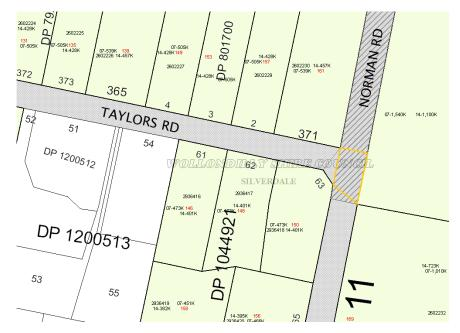
Crown public road known as Fallons Road at Orangeville as shown by orange outline on the diagram hereunder.



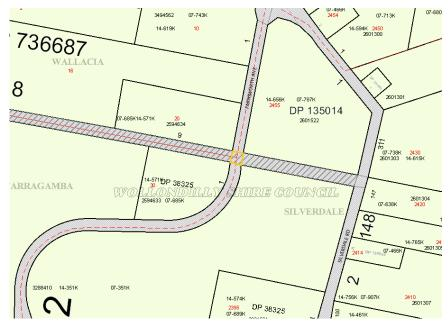
Crown public roads known as Frankum Drive and Eastview Drive at Orangeville as shown by orange outline on the diagram hereunder.



Crown public road known as Taylors Road at Silverdale as shown by orange outline on the diagram hereunder.



Crown public road known as Farnsworth Avenue at Silverdale as shown by orange outline on the diagram hereunder.



**SCHEDULE 2** 

Roads Authority: Wollondilly Shire Council

File No: 16/04630

# TAMWORTH OFFICE

# NOTIFICATION OF CLOSING OF A ROAD

In pursuance of the provisions of the *Roads Act 1993*, the road hereunder described is closed and the lands comprised therein cease to be public road and the rights of passage and access that previously existed in relation to the road is extinguished. Upon closing, title to the land, comprising the former public road, vests in the body specified in the Schedule hereunder.

Parish – Nundle; County – Parry Land District – Tamworth; LGA – Tamworth Regional

Road Closed: Lot 1 DP 1199403 File No: 09/07710

# SCHEDULE

On closing, the land within Lot 1 DP 1199403 remains vested in the State of New South Wales as Crown land.

# WESTERN REGION OFFICE

#### ADDITION TO A WESTERN LANDS LEASE

IT is hereby notified that in pursuance of Section 35C of the Western Lands Act 1901, the land particularised in Column 3, being the road closed in Column 4, has been added to the Western Lands Leases identified in Column 1.

The Hon Niall Blair, MLC Minister for Lands and Water

#### Description

Parishes – Varies Counties – Varies Land District – Varies LGA – Bourke & Cobar

| Column 1                   | Column 2    | Column 3              | Column 4      | Column 5                                 |
|----------------------------|-------------|-----------------------|---------------|--|
| Western Lands<br>Lease No. | Folio ID    | Area Addition<br>(ha) | Former WDR No | Total Area<br>following<br>Addition (ha) |
| 19                         | 1/1133646   | 65.7                  | 117           | 13321                                    |
| 172                        | 5758/768658 | 29.13                 | 20            | 4122                                     |
| 347                        | 4590/767754 | 141                   | 118           | 41270                                    |
| 455                        | 6214/769066 | 19.83                 | 9             | 2003                                     |
| 491                        | 5723/768623 | 42.49                 | 23            | 4100                                     |
| 537                        | 6029/768886 | 24.28                 | 10            | 4189                                     |
| 711                        | 4859/769151 | 56.65                 | 20            | 9608                                     |
| 1116                       | 5746/768646 | 25                    | 20            | 4254                                     |
| 1737                       | 2/790314    | 65.96                 | 10            | 4367                                     |
| 1918                       | 6019/768876 | 61.05                 | 135           | 5298                                     |
| 1920                       | 6270/769125 | 42                    | 138           | 4102                                     |
| 1954                       | 6209/769061 | 31                    | 138           | 4113                                     |
| 2027                       | 677/761720  | 6.919                 | 181           | 138.8                                    |
| 2074                       | 5776/768676 | 21                    | 23            | 4110                                     |
| 2549                       | 700/761206  | 41.48                 | 87            | 6504                                     |
| 2558                       | 577/761585  | 37                    | 128           | 6890                                     |
| 2720                       | 789/761932  | 72.14                 | 111, 181      | 12849                                    |
| 2721                       | 794/761960  | 38                    | 111           | 15542                                    |

| 2722 | 869/761872                   | 54.43 | 181      | 16845 |
|------|------------------------------|-------|----------|-------|
| 2737 | 780/761963                   | 20    | 118      | 13994 |
| 2742 | 6026/768883                  | 53.43 | 135, 138 | 4091  |
| 2784 | 844/761944                   | 19    | 117      | 17344 |
| 2828 | 796/761917                   | 12.14 | 23       | 15188 |
| 2846 | 950/761935                   | 67.17 | 85       | 6275  |
| 2911 | 6460/761931                  | 22    | 111      | 12855 |
| 2929 | 975/762195                   | 41.27 | 20       | 12218 |
| 2930 | 976/762175                   | 40.46 | 20       | 15290 |
| 3005 | 900/761906                   | 27    | 111      | 1468  |
| 3014 | 902/761906                   | 24.68 | 23       | 1494  |
| 3158 | 1075/762346                  | 71    | 126      | 24602 |
| 3160 | 1003/1175978                 | 99    | 126      | 25387 |
| 3164 | 1078/762382                  | 19.42 | 22       | 20814 |
| 3165 | 1079/762383                  | 56.15 | 22, 99   | 20417 |
| 3171 | 1142/762665                  | 31.49 | 181      | 25828 |
|      |                              |       |          |       |
| 3258 | 4306/764154 ,<br>1081/762385 | 78.9  | 22       | 21520 |
| 3289 | 1128/762533                  | 120   | 118      | 21388 |
| 3350 | 2/1061493                    | 74.63 | 135      | 8728  |
| 3571 | 1394/763061                  | 53.99 | 12, 178  | 10397 |
| 3592 | 1332/762938                  | 39.25 | 86       | 11098 |
| 3649 | 4399/767264                  | 17.36 | 179      | 22495 |
| 4022 | 4588/767752                  | 1     | 118      | 3270  |
| 4033 | 1878/763743                  | 32.37 | 22       | 16349 |
| 4036 | 6457/769299                  | 51.8  | 63       | 9192  |
| 4040 | 101/778074                   | 44.79 | 63, 99   | 6662  |
| 4042 | 1879/763744                  | 53    | 22       | 6870  |
| 4210 | 2030/763939                  | 20    | 126      | 2411  |
| 4212 | 2026/763935                  | 54.52 | 181      | 13721 |
| 4213 | 2025/763934                  | 36.46 | 181      | 5078  |
|      |                              |       |          |       |

| 2028/763937  | 22.86  | 181  | 8835  |
|--------------|--|--|---|
| 2046/763955  | 17   | 128  | 7161  |
| 2238/764208  | 40.4   | 20, 99   | 6844  |
| 6296/769152, | 75.64  | 63, 99   | 21841   |
| 2237/764207  |  |  |   |
| 2247/764506  | 18.13  | 135  | 7186  |
| 2243/764213  | 34.8   | 63   | 6442  |
| 2297/764509  | 72   | 126  | 21376   |
| 2339/764303  | 2.832  | 85   | 8071  |
| 2329/764293  | 40.87  | 85   | 3320  |
| 2344/764308  | 23.87  | 87   | 3107  |
| 2341/764305  | 34.39  | 85   | 3390  |
| 2340/764304  | 1.214  | 85   | 2040  |
| 2397/764360  | 30   | 118  | 4303  |
| 2327/764291  | 110.4  | 86   | 15303   |
| 6153/764563  | 107.6  | 20, 63   | 33308   |
| 6151/764563  | 32.37  | 63   | 12659   |
| 6152/764563  | 84.98  | 20   | 12864   |
| 3853/766296  | 71.62  | 63   | 11591   |
| 6371/765923  | 13   | 128  | 2507  |
| 3148/763758  | 17.4   | 12   | 3523  |
| 1880/763820  | 31.16  | 63   | 6113  |
| 3323/765579  | 20.23  | 86   | 3814  |
| 3512/765804  | 40.46  | 23   | 6242  |
| 3520/765813  | 5.665  | 87   | 13577   |
| 6372/765923  | 53   | 128  | 3491  |
| 3610/765962  | 58.27  | 81   | 21670   |
| 3710/766093  | 1.6  | 129  | 480   |
| 1286/762920  | 56.55  | 135  | 7205  |
| 3757/766170  | 76   | 110, 138   | 13366   |
| 3891/766364  | 65.54  | 4, 99  | 18941   |
|              | 2046/763955   2238/764208   6296/769152,   2237/764207   2247/764506   2243/764213   2243/764213   2297/764509   2339/764303   2329/764293   2344/764308   2341/764305   2340/764304   2397/764360   2397/764360   2397/764360   2397/764360   2397/764360   2397/764360   2397/764360   6153/764563   6151/764563   6152/764563   6152/764563   3853/766296   6371/765923   3148/763758   1880/763820   3512/765804   3520/765813   6372/765923   3610/765962   3710/766093   1286/762920   3757/766170 | 2046/763955   17     2238/764208   40.4     6296/769152,   75.64     2237/764207   75.64     2237/764207   34.8     2243/764213   34.8     2297/764509   72     2339/764303   2.832     2329/764293   40.87     2339/764308   23.87     2341/764308   23.87     2340/764304   1.214     2397/764360   30     2340/764304   1.214     2397/764360   30     2327/764291   110.4     6153/764563   107.6     6151/764563   32.37     6152/764563   84.98     3853/766296   71.62     6371/765923   13     3148/763758   17.4     1880/763820   31.16     3323/765579   20.23     3512/765813   5.665     6372/765923   53     3610/765962   58.27     3710/766093   1.6     1286/762920   56.55 | 2046/763955   17   128     2238/764208   40.4   20,99     6296/769152,   75.64   63,99     2237/764207   75.64   63     2247/764506   18.13   135     2247/764213   34.8   63     2297/764209   72   126     2339/764303   2.832   85     2329/764293   40.87   85     2340/764308   23.87   87     2341/764308   23.87   87     2340/764304   1.214   85     2397/764291   110.4   86     6153/764563   107.6   20,63     6151/764563   32.37   63     6152/764563   84.98   20     3853/766296   71.62   63     6371/765923   13   128     3148/763758   17.4   12     1880/763820   31.16   63     3323/765579   20.23   86     3512/765813   5.665   87     6372/765923 |

| 7904  | 3958/766431 | 65.56 | 87      | 10561 |
|-------|-------------|-------|---------|-------|
| 7907  | 3889/766362 | 93.59 | 4, 99   | 18344 |
| 8055  | 3977/766450 | 55    | 27      | 9227  |
| 8056  | 3895/766368 | 70    | 63      | 20463 |
| 8108  | 3951/766424 | 14.56 | 85      | 11520 |
| 8110  | 3893/766366 | 41.27 | 4       | 20075 |
| 8210  | 3894/766367 | 161.1 | 4, 63   | 17656 |
| 8275  | 4151/766656 | 31.97 | 23      | 11554 |
| 8287  | 2299/764511 | 35.66 | 181     | 16385 |
| 8299  | 3978/766451 | 72.43 | 27      | 11241 |
| 8356  | 3980/766453 | 116   | 27, 126 | 15240 |
| 8378  | 3979/766452 | 44.92 | 27      | 15204 |
| 12905 | 4928/43574  | 77.7  | 63      | 5158  |
| 13652 | 5159/720987 | 35.2  | 82      | 5592  |
| 13670 | 5148/722944 | 25    | 110     | 7597  |
| 13924 | 4776/767989 | 76.89 | 63      | 4371  |
| 14223 | 3715/766098 | 16    | 129     | 3279  |
| 16246 | 2/1133646   | 61.3  | 117     | 12415 |
|       |             |       |         |       |

File No.: 08/2056

# EXTENSION OF THE TERM OF A WESTERN LANDS LEASE

IT is hereby notified that in pursuance of the provisions of section 28B, Western Lands Act 1901, the term of the Western Lands Lease(s) specified in the Schedule has been extended as specified.

The lease(s) is subject to the provisions of the Western Lands Act 1901 and the Regulations thereunder.

The Hon NIALL BLAIR, M.L.C. Minister for Lands and Water

Administrative District – Walgett Parish – Wallangulla Shire – Walgett County – Finch

| M/L No  | WLL No.   Name of Lessee   File No.   Folio<br>Identifier   Area | Area       | Term of Lease |                    |                    |                    |
|---------|--|------------|---------------|--------------------|--------------------|--------------------|
| WEL NO. |  | 1 110 110. | Identifier    | Alea               | From               | То                 |
| 15016   | Ronald Norman<br>GOODWIN and<br>Sandra June<br>GOODWIN           | 07/5531    | 22/1073508    | 2533m <sup>2</sup> | 20 October<br>2008 | 19 October<br>2048 |

# Water Notices

# **STATE OWNED CORPORATIONS ACT 1989**

Direction to the Board of WaterNSW under section 20P

Notice of Reasons for giving the direction

To ensure that Broken Hill's chronic water shortages are addressed, a long term water supply solution is required. The Menindee Lakes is a highly inefficient water storage. The Broken Hill community requires access to two per cent of the water volume lost to evaporation every year. The Menindee Lakes are also an insecure source of water, as was demonstrated recently by record low inflows to the Menindee Lakes system.

Extensive analysis has shown that the preferred long term option for the project is the construction of a 270km long pipeline running from the Murray River along the Silver City Highway road easement to Broken Hill. Low salinity raw water would be delivered to the existing Mica Street Water Treatment Plant in Broken Hill. This direction requires that the infrastructure is constructed and operational before current water supplies are exhausted.

It is my view that the threat to Broken Hill's water supply constitutes an exceptional circumstance and hence that it is necessary for me to give a direction in the public interest in accordance with section 20P of the *State Owned Corporations Act 1989* to WaterNSW to undertake these works immediately. This direction will help ensure that the people of Broken Hill have an uninterrupted water supply in the long term. Without this direction Broken Hill's water supply cannot be reliably secured.

The Hon Niall Blair MLC Minister for Primary Industries Minister for Lands and Water

21.11.2016

# WATER MANAGEMENT ACT 2000

# RENEWAL AND AMENDMENT OF OPERATING LICENCE

NOTICE is given that, pursuant to sections 123 and 124 of the *Water Management Act 2000*, the Governor of New South Wales has, on 7 December 2016, renewed and amended the Operating Licence of Murrumbidgee Irrigation Limited for a period of ten years. The renewed operating licence commences on the day this notice is published in the NSW Government Gazette.

# **Other Government Notices**

# **ANTI-DISCRIMINATION ACT 1977**

EXEMPTION ORDER

Under the provisions of section 126 of the *Anti-Discrimination Act 1977* (NSW), an exemption is given from sections 8 and 51 of the *Anti Discrimination Act 1977* (NSW), to Australian Catholic University, to designate and recruit 15 positions for Aboriginal and Torres Strait Islander persons only.

This exemption will remain in force for 4years.

Dated this 29th day of November 2016

Elizabeth Wing Acting President Anti-Discrimination Board of NSW

# **ANTI-DISCRIMINATION ACT 1977**

EXEMPTION ORDER

Under the provisions of section 126 of the *Anti-Discrimination Act 1977* (NSW), an exemption is given from sections 8 and 51 of the *Anti Discrimination Act 1977* (NSW), to the University of Wollongong to conduct targeted recruitment programs for Aboriginal and Torres Strait Islander people as trainees in the School of Medicine – Graduate Medicine in the Faculty of Science Medicine and Health.

This exemption will remain in force for 10 years.

Dated this 14th day of December 2016

Elizabeth Wing Acting President Anti-Discrimination Board of NSW

# **ANTI-DISCRIMINATION ACT 1977**

EXEMPTION ORDER

Under the provisions of section 126 of the *Anti-Discrimination Act 1977* (NSW), an exemption is given to the Women's Housing Company from sections 51 and 25 of the *Anti Discrimination Act 1977* (NSW) to designate and recruit up to twenty five female staff member positions and appoint up to nine female directors.

This exemption will remain in force for 10 years.

Dated this 21st day of November 2016

Elizabeth Wing Acting President Anti-Discrimination Board of NSW

# ASSOCIATIONS INCORPORATION ACT 2009

Cancellation of incorporation pursuant to section 74

TAKE NOTICE that the incorporation of the following associations is cancelled by this notice pursuant to section 74 of the *Associations Incorporation Act 2009*.

| CASINO DISTRICT JUNIOR CRICKET ASSOCIATION INCORPORATED    | INC9890070 |
|--|------------|
| CONNEXIONS INCORPORATED                                    | INC9890618 |
| HELPLINES AUSTRALIA INCORPORATED                           | INC9878720 |
| KENDALL SERVICES & CITIZENS CLUB AMATEUR FISHING CLUB      | INC9884256 |
| INCORPORATED   |            |
| NORTH EAST RIVERINA RURAL COUNSELLING SERVICE INCORPORATED | Y1451145   |
| NSW NORTH COAST WEED ADVISORY COMMITTEE INCORPORATED       | Y2835703   |
| ROTARY ENTHUSIASTS OF NEW SOUTH WALES INCORPORATED         | INC9881159 |

# THE CHARITABLE PROFESSIONALS FOUNDATION INCORPORATED UKITOPIA ARTS COLLECTIVE INCORPORATED

INC9876852 INC9889909

Cancellation is effective as at the date of gazettal.

Dated this 14th day of December 2016.

Robyne Lunney Delegate of the Commissioner NSW Fair Trading

#### ASSOCIATIONS INCORPORATION ACT 2009

Cancellation of registration pursuant to section 80

TAKE NOTICE that MANLY-WARRINGAH-PITTWATER COMMUNITY TRANSPORT INC Y0424742 became registered under the *Corporations Act 2001* as EASYLINK COMMUNITY SERVICES LIMITED ACN 612 653 353, a company limited by guarantee, on the 20th day of JULY 2016, and accordingly its registration under the *Associations Incorporation Act 2009* is cancelled as of that date.

Robyne Lunney Delegate of the Commissioner, NSW Fair Trading

14th December 2016

# **COMPANION ANIMALS REGULATION 2008**

#### ORDER

Organisations approved by the Chief Executive, Local Government under clause 16(d) of the Companion Animals Regulation 2008

Pursuant to clause 16(d) of the *Companion Animals Regulation 2008*, the organisation listed in Schedule 1 is hereby approved, subject to the conditions contained in Schedule 2.

# SCHEDULE 1

| Name of organisation            | Address of organisation |
|---------------------------------|-------------------------|
| The World League for Protection | PO Box 211              |
| of Animals Inc.                 | GLADESVILLE NSW 2111    |

# **SCHEDULE 2**

- 1. The exemption under clause 16(d) of the *Companion Animals Regulation 2008* from the requirements of section 9 of the *Companion Animals Act 1998* only applies to an animal in the custody of an organisation listed in Schedule 1:
  - a) if the organisation is holding that animal for the sole purpose of re-housing the animal with a new owner; and
  - b) if the organisation maintains appropriate records that show compliance with the *Companion Animals* Act 1998, Companion Animals Regulation 2008 and the Guidelines for Approval to be an Organisation Exempt from Companion Animal Registration under clause 16(d) of the Companion Animals Regulation 2008; and
  - c) if the organisation maintains a register that is made available to the relevant local council and the Office of Local Government as requested. The Register must list the names of all carers involved in the rehoming of animals and the locations of all animals received under the exemption while in the custody of the organisation.
- 2. The exemption under clause 16(d) of the *Companion Animals Regulation 2008* from the requirements of section 9 of the *Companion Animals Act 1998* expires five years from the date of this order, unless revoked or varied at an earlier time.

Chris Duff Acting Manager, Performance Office of Local Government

Date: 13 December 2016

# **GEOGRAPHICAL NAMES ACT 1966**

PURSUANT to the provisions of Section 10 of the *Geographical Names Act 1966*, the Geographical Names Board has this day assigned the name listed hereunder as a geographical name.

*Nelson Bay Apex Park* for a reserve bounded by Laman Street, Victoria Parade and Teramby Road located in the locality of Nelson Bay.

The position and extent for this feature is recorded and shown within the Geographical Names Register of New South Wales. This information can be accessed through the Board's website at www.gnb.nsw.gov.au

NARELLE UNDERWOOD Chair Geographical Names Board PO Box 143 BATHURST NSW 2795

# **GEOGRAPHICAL NAMES ACT 1966**

PURSUANT to the provisions of Section 10 of the *Geographical Names Act 1966*, the Geographical Names Board has this day assigned the name listed hereunder as a geographical name.

Paul Jones Reserve for a reserve located at Blackall Street in the locality of Bulli.

The position and extent for this feature is recorded and shown within the Geographical Names Register of New South Wales. This information can be accessed through the Board's website at www.gnb.nsw.gov.au

NARELLE UNDERWOOD Chair Geographical Names Board PO Box 143 BATHURST NSW 2795

# **GEOGRAPHICAL NAMES ACT 1966**

Notice of Proposal to Create a New Locality in the Bourke Local Government Area

PURSUANT to the provisions of section 10 of the *Geographical Names Act 1966*, the Geographical Names Board hereby notifies that it has this day amended the locality boundaries of Enngonia to allow for the creation of Barringun in the Bourke Local Government Area as shown on map GNB3632-3.

The position and extent of these features are recorded and shown within the Geographical Names Register of New South Wales. This information can be accessed through the Board's website at www.gnb.nsw.gov.au

Narelle Underwood Chair Geographical Names Board PO Box 143 BATHURST NSW 2795

# LAND TAX MANAGEMENT ACT 1956 Land Tax, including Surcharge Land Tax, Returns for 2017 Tax Year

1. This Order is made under section 12(1) of the *Land Tax Management Act 1956*. The purpose of this Order is to advise persons who own land in New South Wales if and when they are required to lodge an initial return or a variation return in relation to the 2017 land tax year or an earlier tax year.

# Persons Who Must Lodge an Initial Return

- 2. The requirement to lodge an initial land tax return in 2017, as specified in this Order, applies to certain "persons" who are "owners" of land in New South Wales at midnight on 31 December 2016 (or any previous year if paragraph 6 applies). The reference to an "owner" includes a reference to a person who is an owner of land or is deemed to be an owner for land tax purposes by the *Land Tax Management Act 1956*. A "person" includes a company, a trustee, a beneficiary of a trust and a natural person.
- 3. Persons who own land in New South Wales at midnight on 31 December 2016 which is not exempt from land tax must lodge an initial return unless they were assessed and received a land tax notice of assessment for the 2016 land tax year.
- 4. Persons who are foreign persons for the purposes of surcharge land tax **and** who own residential land in New South Wales at midnight on 31 December 2016 which is not exempt from surcharge land tax must lodge an initial return.
- 5. Persons who have received a land tax notice of assessment for any land tax year prior to 2017 showing nil tax payable and who have subsequently acquired additional land or an additional interest in land and are the owners of land at midnight 31 December 2016 which is not exempt from land tax must lodge an initial return.
- 6. Persons who are liable to be assessed for land tax for any tax year prior to 2017 and have not previously lodged a return for that year, or have not received a land tax notice of assessment for that tax year must also lodge an initial return.
- 7. Persons who own land that has previously been exempt from land tax in any tax year prior to 2017 but is not exempt for the 2017 tax year must lodge an initial return.
- 8. Where land is subject to a trust, and the trustee has not previously lodged a land tax return, the trustee must lodge an initial return on behalf of the trust. If the trustee fails to lodge a return, or fails to provide the information specified on the form about the beneficiaries of the trust, the trust may be assessed as if it were a special trust.
- 9. A Land Tax Registration Form is an initial return for the purposes of section 12.

# Due Date for Lodgement of Initial Returns

- 10. Any person who is required by this Order to lodge an initial return must do so by 31 March 2017.
- 11. Penalty tax and interest may be imposed under the *Land Tax Management Act* 1956 and the *Taxation Administration Act* 1996 for failing to lodge a return by the due date.

# Persons Who Must Lodge a Variation Return

- 12. A variation return is required to be lodged by a person who receives an incorrect notice of assessment of land tax. Errors on the notice which may result in an incorrect notice of assessment of land tax may occur in the following circumstances:
  - (a) A foreign person who has not been correctly assessed for surcharge land tax;
  - (b) details of land owned by the person as shown on the notice are incorrect (including but not limited to inclusion of land disposed of prior to midnight on 31 December 2016; land acquired prior to midnight on 31 December 2016 that has not been included in the assessment; the percentage interest in land is incorrect for land that is jointly owned; land shown in an assessment is owned by the person in the capacity of trustee but is not shown as such; or an incorrect property description is shown);
  - (c) exempt land has been incorrectly assessed as liable for land tax;
  - (d) liable land has been incorrectly assessed as exempt;
  - (e) the calculation of tax is incorrect (being either too high or too low);
  - (f) a special trust has been incorrectly assessed as if it were a fixed trust;
  - (g) a fixed trust has been incorrectly assessed as if it were a special trust;
  - (h) the beneficiaries of a family unit trust have changed since 31 December 2005;
  - (i) the beneficial interests of the beneficiaries of a family unit trust have changed since 31 December 2005;
  - additional land has been acquired by a family unit trust, and the total liable land owned by the trust has a taxable value of more than \$1 million for the tax year during which the land was acquired;
  - (k) a group constituted under section 29 of the *Land Tax Management Act 1956* does not have a member classified as a concessional company;
  - a group constituted under section 29 of the Land Tax Management Act 1956 has more than one member classified and separately assessed as a concessional company (note that two or more companies can be correctly classified as joint concessional companies and jointly assessed as such);
  - (m) an error occurred in the calculation of the average value of a parcel of land.
- 13. A variation return is required to be lodged if the trustee of a trust that has an interest in land has not previously advised the Chief Commissioner of the existence of the trust, or if the trust has been incorrectly assessed as either a fixed trust when it is a special trust or as a special trust when it is a fixed trust.
- 14. A variation return disclosing details of the beneficiaries must be lodged by a trustee of a trust, other than a special trust, if the trustee has not previously advised the Chief Commissioner of the beneficiaries of the trust or the beneficial owners of land owned by the trust. If a trustee fails to comply with this requirement, the Chief Commissioner may classify the trust as a special trust.

# Due Date for Lodgement of Variation Returns

15. A variation return is required to be lodged by the first instalment date shown on the notice of assessment. If the notice of assessment shows that no tax is payable, the due date for lodgement of a variation return is 40 days after the "Issue Date" shown on the notice.

16. Penalty tax and interest may be imposed under the *Land Tax Management Act 1956* and the *Taxation Administration Act 1996* for failing to lodge a return by the due date.

#### Information about Surcharge Land Tax

- 17. For the purposes of surcharge land tax, a foreign person includes:
  - (a) an individual not ordinarily resident in Australia; or
  - (b) a corporation in which an individual not ordinarily resident in Australia, a foreign corporation or a foreign government holds a substantial interest; or
  - (C) a corporation in which 2 or more persons, each of whom is an individual not ordinarily resident in Australia, a foreign corporation or a foreign government, hold an aggregate substantial interest; or
  - (d) the trustee of a trust in which an individual not ordinarily resident in Australia, a foreign corporation or a foreign government holds a substantial interest; or
  - (e) the trustee of a trust in which 2 or more persons, each of whom is an individual not ordinarily resident in Australia, a foreign corporation or a foreign government, hold an aggregate substantial interest; or
  - (f) a foreign government; or
  - (g) a general partner of a limited partnership where:
    - i. an individual not ordinarily resident in Australia, a foreign corporation or a foreign government holds at least 20% in the limited partnership, or
    - ii. two or more persons each of whom is an individual not ordinarily resident in Australia, a foreign corporation or a foreign government, hold an aggregate interest of at least 40% in the limited partnership.

Australian Citizens are not foreign persons, irrespective of where they reside.

- 18. For the purposes of surcharge land tax, residential land means any of the following and does not include any land used for primary production:
  - (a) a parcel of land on which there are one or more dwellings, or a parcel of land on which there is a building under construction that, when completed, will constitute one or more dwellings, or
  - (b) a strata lot, if it is lawfully occupied as a separate dwelling, or suitable for lawful occupation as a separate dwelling, or
  - (c) a utility lot if its use is restricted to the owner or occupier of a strata lot
  - (d) a land use entitlement, if it entitles the holder to occupy a building, or part of a building, as a separate dwelling, or
  - (e) a parcel of vacant land that is zoned or otherwise designated for use for residential or principally for residential purposes.
- 19. A foreign person who jointly owns residential land may be liable for surcharge land tax on their proportionate interest in the jointly owned residential land.

#### How to Lodge a Return

20. A person, including an agent or trustee will satisfy the obligation to lodge an initial return, a variation return or a surcharge return by lodging a return form electronically via the Office of State Revenue website at <u>www.osr.nsw.gov.au</u>.

21. Relevant information may also be provided by telephone or by email. Contact details and business hours are published on the Office of State Revenue website.

#### **Other Matters**

- 22. In some cases lodging by webform will not be possible and a written return form may still be required.
- 23. Note also that under section 12(2) of the *Land Tax Management Act 1956*, the Chief Commissioner may require any person to lodge a return or a further return in circumstances other than those described in this Notice.
- 24. A requirement to lodge a return specified in this notice does not affect a requirement to lodge a return by an earlier date specified by the Chief Commissioner under section 12(2) of the Act or an earlier date specified in any previous Order made under section 12(1).

Land tax and surcharge information is available on the Office of State Revenue website at <u>www.osr.nsw.gov.au</u>

Stephen Brady Chief Commissioner of State Revenue 9 December 2016

# LORD HOWE ISLAND ACT 1953

Notice of Transfer of Perpetual Lease 1954/16

His Excellency the Governor, with the advice of the Executive Council, pursuant to section 23 (2) of the *Lord Howe Island Act 1953* has approved the transfer of part Perpetual Lease 1954/16 (Lot 812 DP1213759) from Janelle Mary MAKIITI to Lucy Heleen KUILMAN as joint tenant with Shane Jeffry DEACON.

Dated this 14th day of December 2016

General The Honourable DAVID HURLEY AC DSC (Ret'd) Governor of the State of NSW

By His Excellency's Command

Hon MARK SPEAKMAN SC, MP Minister for the Environment

# LORD HOWE ISLAND ACT 1953

Notice of Transfer of Perpetual Lease 1954/25

His Excellency the Governor, with the advice of the Executive Council, pursuant to section 23(2) of the *Lord Howe Island Act 1953* has approved the transfer of Perpetual Lease 1954/25 (Lot 31 DP757515) from the Estate of the late Patricia Dignam to Lindy Jennifer JEREMY as joint tenant with Robert David JEREMY.

Dated this 14th day of December 2016

General The Honourable DAVID HURLEY AC DSC (Ret'd) Governor of the State of NSW

By His Excellency's Command

Hon MARK SPEAKMAN SC, MP Minister for the Environment

# PARENTS AND CITIZENS ASSOCIATIONS INCORPORATION ACT 1976

Section 13 (4)

# NOTICE OF INCORPORATION OF PARENTS AND CITIZENS ASSOCIATIONS

The following associations are hereby incorporated under the *Parents and Citizens Associations Incorporation Act 1976.* 

 Kurri Kurri High School Michael Waterhouse General Counsel Department of Education

14 December 2016

# POISONS AND THERAPEUTIC GOODS REGULATION 2008

Clause 128B(3)

Order excluding a substance from the definition of designated non-ARTG product

I, Judith Mackson, Chief Pharmacist, a delegate of the Secretary, NSW Ministry of Health, pursuant to clause 128B(3) of the *Poisons and Therapeutic Goods Regulation 2008*, do hereby exclude the following substances from the definition of *designated non-ARTG product*:

- 1. Schedule 8 substances in therapeutic goods manufactured by a person who holds a licence required by the *Therapeutic Goods Act 1989* that authorises the manufacture of the goods, under a contract between the person and a private health facility licensed under the *Private Health Facilities Act 2007*, a public hospital or other public institution and that:
  - (a) otherwise meets the requirements of the class of therapeutic goods mentioned in column 2 of item 5 in Schedule 5A of the *Therapeutic Goods Regulation 1990*; and
  - (b) are compliant with the conditions mentioned in column 3 of item 5 in Schedule 5A of the *Therapeutic Goods Regulation 1990*.

# **Government Notices**

- 2. Schedule 8 substances that are compounded by a pharmacist in a public hospital pharmacy for the treatment of a patient of a public hospital.
- 3. Schedule 8 substances that are compounded by a pharmacist at a dispensary in a private health facility licensed under the *Private Health Facilities Act 2007* for the treatment of a patient who is receiving one of the following health services:
  - (a) chemotherapy (being parenteral treatments using one or more cytotoxic agents),
  - (b) emergency services or treatments relating to the care of patients injured in accidents, or those suffering from medical or other emergencies, through the provision of reception, resuscitation, medical and surgical treatment and use of life support systems,
  - (c) neonatal services (being the provision of care and treatment to a baby under the age of 28 days),
  - (d) medical services for the purpose of palliative care,
  - (e) surgical procedures performed on patients who are administered general, epidural or major regional anaesthetic or sedation resulting in more than conscious sedation, other than a surgical procedure carried out by a dentist.
- 4. The Schedule 8 substance cocaine that is compounded by a pharmacist for the treatment, via topical application, of a patient in a private health facility licensed under the *Private Health Facilities Act 2007*.

In accordance with the definition in Part 4A of the *Poisons and Therapeutic Goods Regulation 2008*, manufacture includes compound.

The Order issued by the Secretary pursuant to clause 128B(3) of the *Poisons and Therapeutic Goods Regulation* 2008 on 5 August 2016 is hereby revoked.

Signed, this 7th day of December 2016

Judith Mackson Delegate of the Secretary

(DELEGATION: PH608)

#### **PROFESSIONAL STANDARDS ACT 1994**

Notification pursuant to Section 32

NOTICE is given that the Minister has extended the period for which the South Australian Bar Association Inc. Scheme is in force to 30 June 2017, under section 32(2) of the *Professional Standards Act 1994*.

The Hon Victor Dominello MP Minister for Innovation and Better Regulation

# **PROFESSIONAL STANDARDS ACT 1994**

Notification pursuant to Section 32

NOTICE is given that the Minister has extended the period for which The Law Society of South Australia Limitation of Liability Scheme is in force to 30 June 2017, under section 32(2) of the *Professional Standards Act 1994*.

Hon VICTOR DOMINELLO, MP Minister for Innovation and Better Regulation

# STATUTORY AND OTHER OFFICES REMUNERATION TRIBUNAL REPORT AND DETERMINATION PURSUANT TO SECTION 14(2) OF THE ACT REPORT:

- On 9 November 2016 the Statutory and Other Offices Remuneration Tribunal (the Tribunal) received a direction from the Premier, the Hon Mike Baird MP, to make a determination in respect of the remuneration payable to the offices of the:
  - Chief Commissioner of the Law Enforcement and Conduct Commission
  - Full-time Commissioner for Integrity of the Law Enforcement and Conduct Commission
  - Full-time Commissioner for Oversight of the Law Enforcement and Conduct Commission
- The Premier advised that the Statutory and Other Office Remuneration Act 1975 (the SOOR Act) will be amended by Law Enforcement and Conduct Commission Bill 2016 (the LECC Bill) on assent to include these offices in Schedule 1. These are new positions and the Tribunal has not previously made determinations on the remuneration payable to these offices.
- The Chief Commissioner is a full-time office and the two Commissioners may be full-time or part-time offices. The Chief Commissioner and any full-time Commissioner are entitled to be paid remuneration in accordance with the SOOR Act.
  - 4. The establishment of the LECC is part of NSW Government's commitment to strengthen and improve the oversight of police complaints in NSW. The LECC will be a single, independent, accountable body exercising royal commission powers to detect, investigate, and expose serious misconduct within the NSW Police Force and the NSW Crime Commission. The LECC also independently monitors and reviews the investigation and complaints by the NSW Police Force and the NSW Crime Commission about the conduct of their officers. The LECC will work collaboratively with the NSW Police Force and the NSW Crime Commission about the conduct of their officers. The LECC will work collaboratively with the NSW Police Force and the NSW crime Commission to educate and promote prevention and elimination of officer misconduct, particularly through the identification of systematic issues that are likely to be conducive to the occurrence of officer misconduct and corruption.

- 5. These functions are currently undertaken by the Police Integrity Commission (PIC), the Ombudsman and the Inspector of the Crime Commission. The PIC and Inspector of the Crime Commission will be abolished and the Ombudsman's jurisdiction as it relates to police will be transferred to the LECC.
- 6. The functions of the LECC are outlined in Part 4 of the LECC Bill and include the following:
  - (a) the detection, investigation and exposure of conduct that is (or could be) serious misconduct or serious maladministration,
  - (b) the referral of misconduct matters relating to members of the NSW Police Force for police investigation and of misconduct matters relating to Crime Commission officers to the Crime Commission for Crime Commission investigation (unless the conduct concerned is (or could be) serious misconduct or serious maladministration and the Commission has decided to investigate the matter),
  - (c) the referral of misconduct matters for investigation or action by other appropriate authorities,
  - (d) the monitoring of the investigation or handling of misconduct matters referred by it to other authorities,
  - (e) working collaboratively with the NSW Police Force and Crime Commission with respect to educating Crime Commission officers and members of the NSW Police Force about officer misconduct and maladministration and supporting and promoting initiatives of those agencies directed at the prevention and elimination of officer misconduct and maladministration,
  - (f) assembling evidence and information that may be used in prosecuting criminal offences or dealing with disciplinary infringements and giving it to appropriate authorities,
  - (g) forming opinions and making recommendations in the exercise of its functions without making any findings of guilt about the commission of criminal offences (but which may be used as a ground for taking disciplinary proceedings),

- (h) exercising the functions that may be exercised by the Crime Commission under the *Criminal Assets Recovery Act 1990* in connection with matters arising during or in the course of the Law Enforcement Conduct Commission's investigations under the proposed Act,
- (i) inspecting records and reports to ensure the NSW Police Force and Crime Commission are complying with certain legislative requirements.
- 7. The LECC will exercise its functions independently of the Government and is not subject to the control or direction of the Minister. A Parliamentary Joint Committee has certain functions outlined in Part 10 of the LECC Bill to monitor and review the exercise by the LECC of its functions.
- 8. The appointment requirements as outlined in Section 18 of the LECC Bill require the Chief Commissioner to be a serving or retired judge of a superior court of record within Australia, and the two Commissioners to have special legal qualifications. This means the two Commissioners must be qualified to be appointed as a judge of a superior court of record. Under the *Supreme Court Act 1970* a person is qualified for appointment as a judge if the person holds or has held a judicial office in Australia or is an Australian lawyer of at least seven year's standing.
- 9. The Chief Commissioner is required to:
  - Provide for the independent detection, investigation and exposure of serious misconduct within the NSW Police Force and the Crime Commission
  - Provide for independent monitoring and review (including where necessary real time monitoring and review) of the investigation by the NSW Police Force and the Crime Commission of complaints about the conduct of their officers
  - Provide for collaboration with the NSW Police Force and the Crime Commission to educate and promote the prevention and elimination of officer misconduct.
- 10. The Commissioner for Integrity is responsible for the Integrity Division which specifically provides for the independent detection, investigation and exposure

of serious misconduct within the NSW Police Force and the NSW Crime Commission.

- 11. The Commissioner for Oversight is responsible for the Oversight Division which specifically provides for independent monitoring and review of the investigation by the NSW Police Force and the NSW Crime Commission of misconduct matters concerning the conduct of its members and or critical incidents.
- 12. In requesting the Tribunal to make this determination the Premier provided supporting information, including role descriptions, from the Hon Troy Grant MP (the Deputy Premier). In determining the remuneration for the Chief Commissioner and the two Commissioners the Tribunal has had regard to the supporting information, an independent work value assessment of the roles, and the remuneration paid to comparable roles (where relevant) in NSW and across Australia.
- 13. The Tribunal is of the view that the office of Chief Commissioner of the LECC should receive an annual salary of \$475,000 and the two Commissioners receive an annual salary of \$356,250.

# **DETERMINATION:**

Pursuant to section 14(2) of the *Statutory and Other Offices Remuneration Act 1975,* the Tribunal determines that the annual salary for members of the Law Enforcement Commission shall be as follows, with effect from the date of assent to the *Law Enforcement and Conduct Commission Bill 2016*:

| Public Office Holder   | Salary per<br>annum |
|--|---------------------|
| Chief Commissioner of the Law Enforcement and Conduct Commission                   | \$475,000           |
| Full-time Commissioner for Integrity of the Law Enforcement and Conduct Commission | \$356,250           |
| Full-time Commissioner for Oversight of the Law Enforcement and Conduct Commission | \$356,250           |

# Statutory and Other Offices Remuneration Tribunal

[Signed]

Richard Grellman 18 November 2016

# SUPERANNUATION ADMINISTRATION CORPORATION (PILLAR) (AUTHORISED TRANSACTION) ACT 2016

Completion Order – Pillar Authorised Transaction

I, Gladys Berejiklian, Treasurer of the State of New South Wales, pursuant to the *Superannuation Administration Corporation (Pillar) (Authorised Transaction) Act 2016* (the *Act*) designate 7 December 2016 as the date of the completion of the authorised transaction of Pillar's assets.

Dated this 7th day of December 2016

Executed by:

The Hon. Gladys Berejiklian Treasurer of the State of New South Wales

**Note**: clause 7 of Schedule 1 of the Act provides that if the Act provides for an event or other thing to occur on a particular day, that event or thing is taken to occur at the beginning of that day.

# SURVEYING AND SPATIAL INFORMATION ACT 2002

Restoration of Name to the Register of Surveyors

PURSUANT to the provisions of the *Surveying and Spatial Information Act 2002*, Section 10A (3), the undermentioned Land Surveyors have been restored to the Register of Surveyors.

| Name                       | Date of Original<br>Registration | Removal<br>Date   | Restoration<br>Date |
|----------------------------|----------------------------------|-------------------|---------------------|
| SANDERSON<br>Jeffrey Clive | 16 April 1991                    | 28 November 1997  | 06 December 2016    |
| MUTAPE<br>Richard          | 16 July 2012                     | 01 September 2013 | 06 December 2016    |

Narelle Underwood President

Michael Spiteri Registrar



# **PRACTICE NOTE SC CL 3**

# SUPREME COURT COMMON LAW DIVISION - ADMINISTRATIVE AND INDUSTRIAL LAW LIST

#### Commencement

1. This Practice Note was issued on 8 December 2016 and commences on 8 December 2016.

# Application

2. This Practice Note applies to proceedings in, or to be entered in, the Administrative and Industrial Law List (the List).

#### Introduction

- 3. The Court exercises statutory and supervisory jurisdiction by way of judicial review with respect to public bodies and officials and various tribunals either by way of appeal or by application. *Uniform Civil Procedure Rules 2005* (UCPR) Part 59 applies to judicial review proceedings in this Court. The Court also exercises jurisdiction with respect to those matters which were formerly dealt with by the Industrial Court, which are included in the List.
- 4. The purpose of this Practice Note is to explain the operation of the List.

#### Proceedings that are to be allocated to the List

- 5. There are three categories of case that are dealt with in the List:
  - statutory appeals (where the jurisdiction of the Court depends on an error of law, or a question of law), other than appeals from the Local or District Courts;
  - proceedings under s 69 of the Supreme Court Act 1970 (NSW): specifically challenges based on an error of law on the face of the record; or jurisdictional error ("administrative law matters"); and
  - matters under the *Industrial Relations Act 1996* (NSW) that were formerly dealt with by the Industrial Court (also known as the Industrial Commission in Court Session) ("industrial matters").

# **Commencing proceedings in the List**

6. Proceedings in administrative matters are generally commenced by summons.

Practice Note SC CL 3

- 7. In administrative matters, the words, "Administrative Law List" should be added immediately under the words, "Common Law Division" on the front page of the originating process and all other documents filed. In industrial matters, the words: "Administrative Law List Industrial" should be added immediately under the words, "Common Law Division" on the front page of the originating process and all other documents filed.
- 8. Upon commencement, administrative law proceedings are automatically entered in the List pursuant to UCPR r 45.3. If not so commenced, they may be transferred to that list pursuant to UCPR r 45.2.

# **Urgent applications**

9. Urgent applications, such as applications for ex-parte injunctions and/or leave to serve short notice of proceedings which on commencement will be appropriate for entry in the List, should be made to the Administrative and Industrial Law List Judge or, if he or she is not available, to the Common Law Duty Judge for that week. Depending on the urgency of the matter, the Judge who deals with the urgent application will normally make the proceedings returnable in the ordinary Directions List before the Registrar and will require a summons and affidavit to be filed and served.

# **Directions hearings**

10. When the proceedings come before the Court for directions, all parties should be represented by someone familiar with the case so that the Court can give directions to enable the case to be prepared for hearing. Such directions will typically include dates for the filing of affidavits, particulars and/or production of documents (if necessary) and the determination of any interlocutory issues, as well as directions for the filing of written submissions. Any timetable fixed should be adhered to so as to avoid unnecessary appearances in the Directions List and the costs occasioned with such appearances. If a party is in default in adhering to the timetable set and such default necessitates additional appearances in the Directions List, consideration may be given to ordering the party in default to pay the costs of the additional appearances.

# **PROCEDURE IN ADMINISTRATIVE MATTERS**

# Time limit for commencing proceedings in administrative matters

11. Proceedings by way of statutory appeal from an administrative tribunal pursuant to the provisions of the Act constituting the relevant tribunal are governed by UCPR Part 50. Such appeals must be instituted within 28 days: UCPR r 50.3. In such cases a statement of the grounds relied on must be served with the summons: UCPR r 50.4.

#### Parties in administrative matters

12. Unless there is a statutory provision to the contrary, the relevant tribunal, public body or official must be made a party to the proceedings and served with a copy of the summons. Where such tribunal or public body or official files a submitting appearance such tribunal, public body or official need not be represented at any directions hearing or substantive hearing and is automatically excused from further attendance: UCPR rr 6.10 and 6.11. If another party wishes to seek an order for costs against a submitting defendant, it must prior to such directions hearing, or within such further time as the Court may allow, give notice in writing to such submitting defendant setting out the grounds upon which such costs order will be sought: UCPR r 6.11.

# **Evidence in administrative matters**

# Statutory appeals concerning errors, or questions of law

13. In the case of statutory appeals concerning errors of law the parties are referred to UCPR r 50.14. Where there is no allegation of denial of procedural fairness, in the ordinary course (bearing in mind the limited nature of the appeal) the only evidence necessary is a copy of the reasons below, a copy of the transcript in the proceedings in the Court below and a copy of any exhibit or affidavit or other documents from the proceedings below "that the plaintiff wishes to be considered at the hearing of the appeal" (UCPR r 50.14(c)).

# Appeals limited to errors of law on the face of the record

14. In proceedings where the grounds of review are limited to errors of law on the face of the record (such as proceedings under s 69 of the *Supreme Court Act*), the evidentiary material should be limited to material that constitutes the "record": *Craig v State of South Australia* (1995) 184 CLR 163 at 180-183; [1995] HCA 58. Usually the record does not include the evidence that was adduced before the decision-maker or the transcript of the hearing, but does include the reasons, if any, of the "court or tribunal for its ultimate determination": s 69(4) of the *Supreme Court Act*.

# Appeals based on jurisdictional error

15. If a plaintiff contends that a decision or action is affected by jurisdictional error then that error should be identified as such in the summons. If reliance is sought to be placed on material beyond that which constitutes the record, the body of the affidavit to which such material is annexed or exhibited must identify the jurisdictional error alleged and the connection between the additional material and the alleged error.

# "No evidence" ground

16. Where the plaintiff relies on a "no evidence" ground, it is not necessary, in the absence of a direction to that effect, for the plaintiff to tender all the evidence before the decision maker in order to prove the absence of evidence to support a finding. Instead, in the summons, the plaintiff should identify with particularity the finding of the

Practice Note SC CL 3

tribunal or decision-maker which the plaintiff contends was not supported by any evidence.

17. At the first return date, the parties are to confer about a direction by which any evidence relied on by the defendant in support of the finding is to be adduced. Failing agreement, the parties are to raise the matter before the Court.

# Consequences of non-compliance

18. Failure to comply with these principles regarding the evidence to be adduced in such proceedings may result in special costs orders. The parties are referred to *Insurance Australia Ltd t/a NRMA Insurance v Milton (No 2)* [2016] NSWCA 173 at [7]-[12].

# PROCEDURE IN INDUSTRIAL MATTERS

#### **Originating process**

- 19. UCPR r 6.3 provides that statement of claim is required to commence the following proceedings under the *Industrial Relations Act*:
  - (1) a claim for an order under s 106 that a contract is unfair (UCPR r 6.3(i));
  - (2) proceedings to recover a civil penalty under s 357 (UCPR r 6.3(j)): and
  - a claim for remuneration or other amounts under Part 2 of Chapter 7 (UCPR r 6.3(k)).
- 20. The statement of claim for proceedings for a civil penalty under s 357 must be verified and state the matters set out in SCR, Sch J.
- 21. Applications under Chapter 5 of the *Industrial Relations Act* are to be commenced by summons: UCPR r 6.4(h1).
- 22. Proceedings under s 139 (for applications concerning contraventions of dispute orders) of the *Industrial Relations Act* require two summons: a commencement summons, which is filed, and a show cause summons (a draft of which is filed with the commencement summons): SCR, Sch J. A precedent of the show cause summons is available on the Supreme Court website. A supporting affidavit must be filed with the commencement summons. Where an application is urgent, the application is to be made before the Duty Judge or, by prior arrangement and subject to availability, before the Administrative and Industrial Law List Judge.

# Conciliation required for recovery proceedings under Part 2 of Chapter 7

23. As the Court is not to make an order under Part 2 of Chapter 7 of the *Industrial Relations Act* until the parties satisfy the Court that they have unsuccessfully attempted to settle the matter by a conciliation conducted by the Industrial Relations Commission (s 371 of the *Industrial Relations Act*), the parties are to approach the Commission for conciliation and attempt to settle the matter by conciliation. If they fail

#### Practice Note SC CL 3

to do so, the Court will refer the proceedings to the Commission for conciliation: UCPR, Part 20, Division 3A.

#### Costs of recovery proceedings under Part 2 of Chapter 7

24. Where proceedings under Part 2 of Chapter 7 that could have been commenced in the Local Court have been commenced in the Supreme Court, a costs order will not ordinarily be made unless the Court is persuaded that the commencement and continuation of the proceedings in this Court was warranted: UCPR 42.34(2)(b).

# T F BATHURST AC

Chief Justice of New South Wales 8 December 2016

#### **Related Information**

See also: Practice Note SC Gen 1 Supreme Court – Application of Practice Notes Practice Note SC Gen 4 Supreme Court – Affidavits Supreme Court Rules 1970 Supreme Court Act 1970 Uniform Civil Procedure Rules 2005

# **Amendment History**

8 December 2016: This Practice Note replaces the previous version of SC CL 3 that was issued on 16 July 2007.

16 July 2007: This Practice Note replaced the previous version of SC CL 3 that was issued and commenced on 9 July 2007.

9 July 2007: This Practice Note replaced the previous version of SC CL 3 that was issued and commenced on 17 August 2005.

17 August 2005: This Practice Note replaced Former Practice Note No.119.

# **COUNCIL NOTICES**

# MID-WESTERN REGIONAL COUNCIL

# LOCAL GOVERNMENT ACT 1993

Notice Pursuant to Section 715(1)(b)

Sale of Land for Unpaid Rates and Charges

NOTICE is hereby given to the persons named hereunder, that the Mid-Western Regional Council has resolved, in pursuance of Section 713(2) of the *Local Government Act 1993* to sell the land described hereunder, of which the persons named appear to Council to be the owners of the land or in which they appear to have an interest in the land on which the amount of rates and charges and interest stated in each case as at 6 October 2016 is payable, at public auction by First National Real Estate Mudgee, in First National Real Estate Mudgee Auction Room, 128 Church Street Mudgee 2850, on Friday, 7 April 2017, at 10.00 am.

| Owners or person<br>having interest in<br>land                                    | Description of Land   | Amount of rates<br>and charges<br>payable on the<br>land unpaid for<br>more than 5 years<br>from the date on<br>which they became<br>payable including<br>interest accrued | Amount of any<br>other rates<br>and charges<br>payable on the<br>land and unpaid<br>including<br>interest accrued | Total amount<br>of rates and<br>charges<br>(including<br>overdue rates<br>and charges)<br>payable on the<br>land |
|---|---|--|---|--|
| (a)   | (b)   | (c)<br>\$  | (d)<br>\$   | (e)<br>\$  |
| Henry Edward<br>WELLS<br>Right of Way<br>affecting the land                       | Lot 1 DP 1063906 Right<br>of Way<br>Right of Way 47A Lawson<br>Street MUDGEE NSW<br>2850                | 11,193.23  | 5,138.29  | 16,331.52  |
| John Frederick<br>THOMPSON  | Lot 2 DP 118541, Lot 4<br>DP 118541, Lot 3 Sec<br>18 DP 758501 31 Edwin<br>Street HARGRAVES NSW<br>2850 | 3,897.60   | 1,467.63  | 5,365.23   |
| Myles Hartte<br>LYONS<br>Book 562 Number<br>69 Right of Way<br>affecting the land | Lot 1 DP 1042118 Right<br>Of Way<br>2A Lewis Street<br>MUDGEE NSW 2850                                  | 11,181.18  | 4,087.60  | 15,268.78  |
| Alma Mary Nellie<br>GRAY  | Lot 21 DP 755797<br>369 Upper Turon Road<br>SOFALA NSW 2795   | 3,378.42   | 1,444.69  | 4,823.11   |
| William James<br>FRAPPELL   | Lot 19 DP 755797, Lot 20<br>DP 755797<br>381 Upper Turon Road<br>SOFALA NSW 2795                        | 3,378.43   | 1,444.68  | 4,823.11   |
| William BOOTH<br>Sidney Phillip<br>PADDISON                                       | Lot 171 DP 1163772<br>12B Dabee Street<br>RYLSTONE NSW 2849   | 9,039.72   | 3,392.64  | 12,432.36  |

If all rates and charges payable (including overdue rates and charges) are not paid to the Council or an arrangement satisfactory to the Council is not entered into by the rateable person before the time fixed for the sale, the Council will proceed with the sale.

Brad Cam, General Manager, Mid-Western Regional Council, 86 Market Street, Mudgee NSW 2850. [8938]

# NARRANDERA SHIRE COUNCIL

# LOCAL GOVERNMENT ACT 1993

#### Sale of Land for Unpaid Rates and Charges

NOTICE is hereby given to the Person(s) and Companies named hereunder that the Narrandera Shire Council, at its meeting on 19 July 2016, has resolved in pursuance of section 713 2 (a) of the *Local Government Act 1993*, to sell the land described hereunder of which the Person(s) or the Companies named appear to the Council to be the Registered Owner(s) or to have an interest in the land on which the amount of rates and charges stated in each case, as at 13 September 2016, is due:

| Registered Owner(s) and/<br>or Person(s) to have an<br>interest in the land | Description of subject<br>land  | Amount of rates<br>and charges<br>(including<br>extra charges)<br>overdue more<br>than five (5)<br>years | Amount of all<br>other rates<br>and charges<br>(including extra<br>charges) payable<br>and unpaid | Total Due   |
|---|---|--|---|-------------|
| (a)   | (b)   | (c)  | (d)   | (e)         |
| Michael HARMER<br>(Estate of the Late)                                      | Lot 90, DP 751716<br>Parish of Moombooldool<br>North, 675 Johns Road,<br>Barellan NSW 2665  | \$182.29   | \$1,402.85  | \$1,585.14  |
| John Francis MCINTOSH   | Lots 58 &59 DP 751672,<br>Parish of Barellan, 61<br>Old Narrandera Road,<br>Barellan NSW 2665   | \$391.39   | \$2,602.88  | \$2,994.27  |
| John Francis MCINTOSH   | Lot 4 DP 1096888,<br>Parish of Barellan,<br>60 Yapunyah Street,<br>Barellan NSW 2665  | \$202.87   | \$3,344.38  | \$3,547.25  |
| Dallas Allen LYONS<br>(Commonwealth Bank of<br>Australia as Mortgagee)      | Lot 5, Sec 10, DP<br>758757, Parish<br>of Narrandera, 35<br>Hankinson Street,<br>Narrandera NSW 2700                                  | \$1,972.35   | \$4,572.08  | \$6,544.43  |
| Dallas Allen LYONS<br>(Commonwealth Bank of<br>Australia as Mortgagee)      | Lot 6-7, Sec 10, DP<br>758757, Parish of<br>Narrandera, 25 Sugden<br>Street, Narrandera NSW<br>2700                                   | \$2,394.79   | \$8,104.36  | \$10,499.15 |
| Graham Richard GEPPERT<br>(National Australia Bank<br>Limited as Mortgagee) | Lot 2 DP 209730 Subject<br>to TLE, Parish of<br>Mimosa, Sturt Highway,<br>Sandigo NSW 2700  | \$2,445.43   | \$17,092.54   | \$19,537.97 |
| Graham Richard GEPPERT<br>(National Australia Bank<br>Limited as Mortgagee) | Lot 1 DP 43126 Lot<br>1, 31 (TLE) & 66-69<br>DP 754559 & Lot 2<br>DP 802754, Parish of<br>Mimosa, 87 Mimosa<br>Road, Boree Creek 2652 | \$7,067.74   | \$41,310.91   | \$48,378.65 |

In default of payment to the Narrandera Shire Council of the amount stated in Column (e) and any other rates and charges (including extra charges and costs associated with the process of sale by public auction) becoming due and payable after 13 September 2016, or an arrangement satisfactory to the Council for the payment of such rates and charges including any other rates and charges (including extra charges and costs associated with the process of sale by public auction) becoming due and payable after 13 September 2016, becoming due and payable after 13 September 2016, being entered into by the Registered Owner(s), interested Person(s) or Companies before the time fixed for the sale, the said land will be offered for sale by public auction by Ray White Real Estate Narrandera at the Narrandera Shire Council Chambers, 141 East Street, Narrandera NSW 2700, on Wednesday, 22 March 2017, commencing at 11:00 a.m.

Payments made to Council must be by way of legal tender and made such that funds received are irrevocably cleared to the Narrandera Shire Council by the time and date set for the auction. JUDY CHARLTON, Chief Executive Officer, Narrandera Shire Council, 141 East Street, Narrandera NSW 2700. [8939]

# **PRIVATE NOTICES**

# NOTICE OF INTENDED DISTRIBUTION

# Estate of MARY ELIZABETH MENKE

Victorian Grant Made 24 April 2015

Resealed New South Wales 23 December 2015

Any person having any claim upon the estate of MARY ELIZABETH MENKE, late of 26 Genoa Road, Mallacoota, in the State of Victoria, who died on 17 July 2014, must send particulars of the claim to the legal representative for the estate at care of Clarke Legal, Solicitors, Level 14, 31 Queen Street, Melbourne, Vic, 3000 within 30 days from publication of this notice. After that time, more than six months having passed from the date of death of the deceased, the legal representative intends to distribute the property in the estate having regard only to the claims of which the legal representative had notice at the time of distribution. [8940]

# NOTICE OF INTENDED DISTRIBUTION

Estate of GERARDUS FREDERIK MENKE

# Victorian Grant Made 24 April 2015

Any person having any claim upon the estate of GERARDUS FREDERIK MENKE, late of 26 Genoa Road, Mallacoota, in the State of Victoria, who died on 17 July 2014, must send particulars of the claim to the legal representative for the estate at care of Clarke Legal, Solicitors, Level 14, 31 Queen Street, Melbourne, Vic, 3000 within 30 days from publication of this notice. After that time, more than six months having passed from the date of death of the deceased, the legal representative intends to distribute the property in the estate having regard only to the claims of which the legal representative had notice at the time of distribution. [8941]

ISSN 2201-7534

**By Authority** Government Printer