

OF THE STATE OF NEW SOUTH WALES

Number 93 Friday, 30 May 2003

Published under authority by the Government Printing Service

# **LEGISLATION**

# **Proclamations**



# **Proclamation**

under the

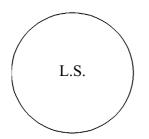
Home Building Legislation Amendment Act 2001 No 51

MARIE BASHIR, Governor

I, Professor Marie Bashir AC, Governor of the State of New South Wales, with the advice of the Executive Council, and in pursuance of section 2 of the *Home Building Legislation Amendment Act 2001*, do, by this my Proclamation, appoint 30 May 2003 as the day on which Schedule 6 [4], [7], [19], [20], [21] and [23] to that Act, and so much of Schedule 9 [2] to that Act as inserts clause 66 (3) and (4) into Schedule 4 to the *Home Building Act 1989*, commence.

Signed and sealed at Sydney, this 28th day of May 2003.

By Her Excellency's Command,



JOHN DELLA BOSCA, M.L.C., Minister for Commerce

GOD SAVE THE QUEEN!

### **Explanatory note**

The object of this Proclamation is to commence certain amendments to the *Home Building Act 1989* relating to insurance.

s03-248-p01.11 Page 1



# **Proclamation**

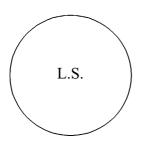
under the

Police Act 1990

MARIE BASHIR, Governor

I, Professor Marie Bashir AC, Governor of the State of New South Wales, with the advice of the Executive Council, and in pursuance of section 34 of the *Police Act 1990*, do, by this my Proclamation, amend Schedule 2 (NSW Police senior executive positions) to that Act as set out in Schedule 1 to this Proclamation.

Signed and sealed at Sydney, this 28th day of May 2003.



By Her Excellency's Command,

JOHN WATKINS, M.P., Minister for Police

GOD SAVE THE QUEEN!

s03-252-p01.09 Page 1

Proclamation

Schedule 1 Amendment of Schedule 2 (NSW Police senior executive positions) to

the Act

# Schedule 1 Amendment of Schedule 2 (NSW Police senior executive positions) to the Act

- [1] Omit "General Manager, Audit and Evaluation Services".
- [2] Omit "Commander, Counter Terrorist Co-ordination Command".

Insert instead "Assistant Commissioner, Counter Terrorist Co-ordination Command".

# Regulations



# Gaming Machines Amendment (Poker Machine Entitlements) Regulation 2003

under the

Gaming Machines Act 2001

Her Excellency the Governor, with the advice of the Executive Council, has made the following Regulation under the *Gaming Machines Act 2001*.

GRANT ANTHONY MCBRIDE, M.P., Minister for Gaming and Racing

### **Explanatory note**

Under section 15A (1) of the *Gaming Machines Act 2001*, a large-scale club (ie a registered club with more than 450 gaming machines on any of its premises) is required, before 2 April 2007, to reduce its allocated number of poker machine entitlements by 10% or to a number that does not exceed 450. The total number of poker machines entitlements concerned for each such club (along with the overall target number of 953) is specified in clause 8 of the *Gaming Machines Regulation 2002*.

In order to provide for the reduction of a large-scale club's target number of entitlements on an incremental basis, section 15A (2) (a) requires the club to transfer, before the end of each year leading up to 2 April 2007, a number of entitlements determined by the regulations in respect of that year. At present, clause 8 of the *Gaming Machines Regulation 2002* provides that, for each year, a 20% annual target must be achieved. If any of the entitlements comprising the 20% annual target in respect of a club are not transferred after the period of 3 months following the end of the year concerned, section 15A (2) (c) of the Act provides that those entitlements are immediately forfeited to the Liquor Administration Board.

The object of this Regulation is to exempt a large-scale club from being required to forfeit all of the poker machine entitlements that have not been transferred by the end of each such 3-month period provided the club:

- (a) removes from its premises the number of poker machines that corresponds to the club's 20% annual target, and
- (b) forfeits to the Board one-third of the club's 20% annual target.

s03-150-p01.35

Gaming Machines Amendment (Poker Machine Entitlements) Regulation 2003

Explanatory note

The exemption provided by this Regulation does not, however, affect the overall number of poker machine entitlements that a large-scale club is required to transfer before 2 April 2007.

This Regulation is made under the *Gaming Machines Act 2001*, including section 210 (4).

Gaming Machines Amendment (Poker Machine Entitlements) Regulation 2003

Clause 1

# Gaming Machines Amendment (Poker Machine Entitlements) Regulation 2003

under the

Gaming Machines Act 2001

## 1 Name of Regulation

This Regulation is the Gaming Machines Amendment (Poker Machine Entitlements) Regulation 2003.

### 2 Amendment of Gaming Machines Regulation 2002

The Gaming Machines Regulation 2002 is amended as set out in Schedule 1.

Gaming Machines Amendment (Poker Machine Entitlements) Regulation 2003

Schedule 1 Amendments

### Schedule 1 Amendments

(Clause 2)

# [1] Clause 8 Reduction of number of poker machine entitlements (large-scale clubs)

Omit clause 8 (4). Insert instead:

(4) The Board is, as soon as practicable after the end of each year of the 5-year period, to assess the number of poker machine entitlements that have been transferred in that year and determine whether the 20% annual target for that year has been achieved. The Board is to notify each large-scale club of the outcome of that determination.

### [2] Clause 8 (5)

Omit the subclause. Insert instead:

(5) If the 20% annual target is not achieved for the year concerned, the Board is, by notice in writing, to direct any one or more large-scale clubs to transfer a specified number of poker machine entitlements (as determined by the Board) in order for the 20% annual target to be achieved.

### [3] Clause 8 (7)

Insert after clause 8 (6):

(7) However, a large-scale club is not required to comply with a direction by the Board under subclause (5) if the club forfeits poker machine entitlements in accordance with the exemption provided under clause 8A.

### [4] Clause 8A

Insert after clause 8:

# 8A Exemption from requirement to forfeit annual target number of poker machine entitlements

(1) A large-scale club is, in respect of any year of the 5-year period referred to in section 15A of the Act, exempt from the operation of section 15A (2) (c) of the Act if, before the end of the period of 3 months immediately following the end of that year, the club:

Gaming Machines Amendment (Poker Machine Entitlements) Regulation 2003

Amendments Schedule 1

- (a) is given a direction by the Board under clause 8 (5) to transfer a specified number of poker machine entitlements, and
- (b) is authorised by the Board under Part 5 of the Act to dispose of the club's relevant number of approved poker machines for that year, and
- (c) removes the relevant number of approved poker machines from its relevant premises, and
- (d) forfeits to the Board the club's relevant number of poker machine entitlements for that year.
- (2) If such a large-scale club is authorised to dispose of the club's relevant number of approved poker machines, the SIA threshold for the large-scale club's relevant premises is decreased by the number of approved poker machines that are authorised to be disposed of.
- (3) If:
  - (a) a large-scale club forfeits the club's relevant number of poker machine entitlements as provided by this clause, and
  - (b) the club subsequently transfers poker machine entitlements in accordance with Division 2 of Part 3 of the Act,

each of the entitlements forfeited under this clause is, for the purposes of that subsequent transfer, taken to be one of the entitlements that the club is required to forfeit to the Board under section 20 (3) (b) of the Act.

- (4) Accordingly, a large-scale club is exempt from the operation of section 20 (3) (b) of the Act to the extent that the club is not required to forfeit poker machine entitlements from a transfer block under that section if those entitlements are, because of subclause (3), already taken to have been forfeited under this clause.
- (5) In this clause:

relevant number of approved poker machines, in relation to a large-scale club for a year, means the number of poker machines that corresponds to the specified number of poker machine entitlements determined by the Board in respect of the club for that year under clause 8 (5).

Gaming Machines Amendment (Poker Machine Entitlements) Regulation 2003

Schedule 1 Amendments

relevant number of poker machine entitlements, in relation to a large-scale club for a year, means the number of poker machine entitlements that represents one-third of the specified number determined by the Board in respect of the club for that year under clause 8 (5).



# Public Health Amendment (Fees and Interstate Medical Referees) Regulation 2003

under the

Public Health Act 1991

Her Excellency the Governor, with the advice of the Executive Council, has made the following Regulation under the *Public Health Act 1991*.

MORRIS IEMMA, M.P., Minister for Health

## **Explanatory note**

The objects of this Regulation are:

- (a) to increase certain fees payable under the *Public Health (Disposal of Bodies)*\*Regulation 2002 with respect to the exhumation of human remains and the use of crematory equipment, and
- (b) to increase certain fees payable under the *Public Health (Microbial Control)*\*Regulation 2000 with respect to the installation of certain warm-water systems, and
- (c) to enable cremation permits under Part 6 of the *Public Health (Disposal of Bodies) Regulation 2002* to be issued by interstate medical practitioners who have been appointed as medical referees by the Director-General of the Department of Health.

This Regulation is made under the *Public Health Act 1991*, including section 82 (the general power to make regulations).

s03-004-p01.18 Page 1

Clause 1

Public Health Amendment (Fees and Interstate Medical Referees) Regulation 2003

# Public Health Amendment (Fees and Interstate Medical Referees) Regulation 2003

under the

Public Health Act 1991

## 1 Name of Regulation

This Regulation is the *Public Health Amendment (Fees and Interstate Medical Referees) Regulation 2003.* 

### 2 Amendment of Public Health (Disposal of Bodies) Regulation 2002

The *Public Health (Disposal of Bodies) Regulation 2002* is amended as set out in Schedule 1.

### 3 Amendment of Public Health (Microbial Control) Regulation 2000

The *Public Health (Microbial Control) Regulation 2000* is amended by omitting "\$125" from clause 7 (2) and by inserting instead "\$130".

Public Health Amendment (Fees and Interstate Medical Referees) Regulation 2003

Amendment of Public Health (Disposal of Bodies) Regulation 2002

Schedule 1

# Schedule 1 Amendment of Public Health (Disposal of Bodies) Regulation 2002

(Clause 2)

[1] Clause 26 Application to exhume remains

Omit "\$245" from clause 26 (2) (c). Insert instead "\$255".

[2] Clause 42 Medical referees

Insert at the end of the clause:

, or

- (d) a person who is duly registered as a medical practitioner under the law in force in another State or Territory and who has been appointed by the Director-General as a medical referee for the purposes of clauses 39 and 41.
- [3] Clause 46 Fee for approval of equipment for a crematory

Omit "\$495" from clause 46 (1). Insert instead "\$505".

[4] Clause 46 (2)

Omit "\$245". Insert instead "\$255".



# Threatened Species Conservation Amendment (Little Penguin) Regulation 2003

under the

Threatened Species Conservation Act 1995

Her Excellency the Governor, with the advice of the Executive Council, has made the following Regulation under the *Threatened Species Conservation Act 1995*.

BOB DEBUS, M.P., Minister for the Environment

### Explanatory note

This Regulation relates to area A of the land declared by the Minister for the Environment to be the critical habitat of the endangered population of Little Penguin at North Sydney Harbour (as shown marked A on the Little Penguin critical habitat map published in Gazette No 263 of 20 December 2002 on page 10983). The object of this Regulation is to prohibit a person from:

- (a) anchoring or mooring a vessel in area A of the critical habitat during the Little Penguin breeding season (being the period from 1 July in any year until 28 February in the following year, inclusive), or anchoring or mooring a vessel outside that area during that season in such a way that the anchored or moored vessel enters area A, and
- (b) causing a vessel (other than a non-motorised tender) to enter or remain in area A of the critical habitat between sunset and sunrise during the Little Penguin breeding season.

This Regulation is made under the *Threatened Species Conservation Act 1995*, including sections 51 and 150.

s03-086-p03.43 Page 1

Clause 1

Threatened Species Conservation Amendment (Little Penguin) Regulation 2003

# Threatened Species Conservation Amendment (Little Penguin) Regulation 2003

under the

Threatened Species Conservation Act 1995

## 1 Name of Regulation

This Regulation is the *Threatened Species Conservation Amendment (Little Penguin) Regulation 2003.* 

### 2 Commencement

This Regulation commences on 1 July 2003.

### 3 Amendment of Threatened Species Conservation Regulation 2002

The *Threatened Species Conservation Regulation 2002* is amended as set out in Schedule 1.

Threatened Species Conservation Amendment (Little Penguin) Regulation 2003

Amendment Schedule 1

## Schedule 1 Amendment

(Clause 3)

#### Clause 7A

Insert after clause 7:

### 7A Anchoring, mooring and access by vessels

- (1) A person must not:
  - (a) anchor or moor a vessel in the Little Penguin critical habitat area A during the Little Penguin breeding season, or
  - (b) anchor or moor a vessel outside the Little Penguin critical habitat area A during the Little Penguin breeding season in such a way that the anchored or moored vessel enters the Little Penguin critical habitat area A, or
  - (c) cause a vessel (other than a non-motorised tender) to enter or remain in the Little Penguin critical habitat area A between sunset and sunrise during the Little Penguin breeding season.

Maximum penalty: 50 penalty units.

(2) In this clause:

*moor* a vessel includes attach a vessel to a mooring by any means.

**mooring** means any post, stake, pile, float, pontoon or any other object (other than the anchor of a vessel) secured by any direct or indirect means to the waters' bed or placed on the waters' bed for the purpose of attaching a vessel to the bed.

*tender* has the same meaning as it has in the *Boating (Safety Equipment) Regulation—N.S.W.* 

**vessel** includes a water craft of any description used or capable of being used as a means of transportation on water, including:

- (a) any non-displacement craft, and
- (b) a seaplane, but only while it is on water.

# Rules

### **LEGAL PROFESSION ACT 1987**

### **LEGAL PRACTITIONERS ADMISSION RULES 1994**

By decision of the Legal Practitioners Admission Board, the Legal Practitioners Admission Rules are amended as follows:

The Fourth Schedule is amended by inserting after "University of Western Sydney: Graduate Diploma in Legal Practice" the following: "(subject to completion of professional legal placement)".

Form 10 is replaced by the form 10 hereunder:

Form 11 is replaced by the form 11 hereunder:

# Legal Practitioners Admission Board

# Application for Admission as a legal practitioner

# Form 10: Use if you have not been admitted anywhere before

Board		NB. The contents of this application may be disclosed to Law admitting authorities and Law regulatory bodies
1	Ceremony	Scheduled admission ceremony preferred / /
App 2	olicant full name	surname given names
3	address	postcode
4	contact	home/mob. ( ) bus. ( ) e-mail ( )
5	Academic qualifications requirements  Read instructions on page 2 first	5.1 Completed the Board's examinations.  - student no.  - student
		- attach copy of Board's final exemption assessment letter
6	Practical training requirements	6.1 Course accredited by the Board course institution - attach original certificate
	Read instructions on page 2 first	6.2 Exemption from requirements - Rule 98(1)  - attach copy of the Board's letter granting the exemption and original certificate(s) showing satisfaction of conditions imposed (if any)
		6.3 Exemption from requirements - Rule 98(2)  - attach: copy of the Board's letter granting the exemption; undertaking required by Rule 98(2)(d); and original certificates showing satisfaction of conditions (if any)

7 D	$\alpha$	laration
/ 1/		iai aliuii

Read instructions on page 2 first

- 7.1 I have not been admitted, or been refused admission, as a lawyer in any jurisdiction in the world; and
- 7.2 The information I have given in this form is true and complete; and
- 7.3 I have never committed an act of bankruptcy or been found guilty of an indictable offence or tax offence; and
- 7.4 I have not done anything likely to affect adversely my good fame and character, and am not aware of any circumstance that might affect my fitness to be admitted as a legal practitioner.

If any of the above statements would not be a true statement for you to make, you must strike out the untrue statement(s) and attach to your application a signed disclosure providing full details of the matter(s).

Signature of applicant

date	

# Legal **Practitioners Admission**

# **Application for** Admission as a legal practitioner Form 11: Use if you have been admitted outside Australia and

Board		New Zealand but never in Australia or New Zealand			
		NB. The contents of this application may be disclosed to Law admitting authorities and Law regulatory bodies			
1	Ceremony	Scheduled admission ceremony preferred // /			
App 2	olicant full name address	surname given names			
	44	postcode			
4	contact	home/mob ( ) bus ( ) e-mail			
5	Where admitted				
	Read instructions on page 2 first	attach current original certificate of good standing (not more than 35 days old) from each admitting authority, showing your date of admission and showing that you are in good professional standing in the jurisdiction.			
6	Academic qualifications	6.1 Board exemption assessment and/or Board examinations Student-at-Law number (if applicable)			
	requirements  Read instructions on page 2 first	6.2 Law degree from a NSW university ☐ - give details  University degree date qualified  ■ attach original academic transcript showing completion of degree requirements			
		Law degree from another Australian university ☐ - give details  University degree date qualified      attach original academic transcript showing completion of degree requirements AND Dean's certificate in prescribed form  (4. Decord accounts in a consequence of a set of a set of a consequence of a set of a set of a consequence of a set of			
		6.4 Board exemption assessment and non-Board further studies   ■ attach copy of Board's final exemption assessment letter			
7	Practical training requirements	7.1 Course accredited by the Board			
	Read instructions on page 2 first	<ul> <li>7.2 Exemption from requirements - Rule 98(1) □</li> <li>• attach copy of the Board's letter granting the exemption and original certificate(s) showing satisfaction of conditions imposed (if any)</li> </ul>			

8	Declaration	8.1	r,		
	Read instructions on page 2 first	8.2			
		8.3	I am not, and have never been, the subject of a reference to any court or to any disciplinary body in respect of my conduct or practice as a lawyer; and		
		8.3 I have never committed an act of bankruptcy or been found guilty of an indictable offence or tax offence; and			guilty of an
8.4 I have not done anything likely to affect adversely my character, and am not aware of any circumstance that it to be admitted as a legal practitioner.					
		you i	any of the above statements would not be a true statement for you to make, a must strike out the untrue statement(s) and attach to your application a ned disclosure providing full details of the matter(s).		
Sign	nature of applicant		Ċ	date	

# **OFFICIAL NOTICES**

# **Appointments**

### STATE OWNED CORPORATIONS ACT 1989

Appointment

HER Excellency the Governor, with the advice of the Executive Council, pursuant to section 20K of the State Owned Corporations Act 1989, has appointed GREGORY FRANCIS ROBINSON as CHIEF EXECUTIVE OFFICER, SYDNEY WATER CORPORATION effective on and from 26 May 2003.

The Hon FRANK SARTOR, M.P., Minister for Energy and Utilities, Minister for Science and Medical Research, Minister Assisting the Minister for Health (Cancer), and Minister Assisting the Premier on the Arts

# **NSW Agriculture**

### **STOCK DISEASES ACT 1923**

### **PROCLAMATION 546**

Declaration of diseases for the purposes of the Stock Diseases Act 1923

### HER EXCELLENCY PROFESSOR MARIE BASHIR AC, Governor

- I, Professor MARIE BASHIR AC, Governor of the State of New South Wales with the advice of the Executive Council and:
  - i. pursuant to sections 3(2)(a) of the Stock Diseases Act 1923, revoke Proclamation No. 541 published in the Government Gazette No. 119 of 19 July 2002 at pages 5476-5477, and any Proclamation revived as a result of that revocation; and
  - ii. pursuant to section 4(1) of Act, declare that any disease mentioned in Column 1 of the Schedule, being a disease in stock, shall be a disease in respect of which the provisions of the Act or such of them as may be specified in Column 2 of the Schedule shall apply.

### **SCHEDULE**

# Diseases in stock recognised as endemic or sporadic

Column 1	Column 2
Anaplasmosis	
Anthrax	
Babesiosis (bovine)	
Cattle tick (Boophilus microplus)	
Chalk brood ( <i>Ascophaera apis</i> ) in honeybees	Only section 9
Chlamydiosis in birds other than poultry	Only section 9
Chlamydiosis in poultry	•
Egg drop syndrome (EDS 76)	Only section 9
Enzootic abortion of ewes	Only section 9
Enzootic bovine leucosis	
Equine herpesvirus abortion	Only section 9
Equine infectious anaemia	Only section 9
Equine viral arteritis	Only section 9
European foulbrood (Melissococcus pluton) in	
honeybees	Only section 9
Footrot in sheep and goats	
Infectious laryngotracheitis	Only section 9
Johne's disease	
Ovine brucellosis (Brucella ovis)	All provisions other than section 9
Porcine brucellosis (Brucella suis)	
Pullorum disease (Salmonella pullorum)	
Salmonella enteritidis infection in poultry	
Sheep ked	
Sheep lice	All provision other than sections 9 and 20B

Small hive beetle ( <i>Aethina tumida</i> )	Only section 9
Strangles	Only section 9
Trichomoniasis	
Tuberculosis	
Tularaemia	Only section 9

## Diseases in stock recognised as exotic

Column 1	Column 2
Bovine brucellosis ( <i>Brucella abortus</i> )	
Contagious agalactia	Only section 9
Duck virus enteritis (duck plague)	Only section 9
Duck virus hepatitis	Only section 9
Foot and mouth disease	
Louping ill	Only section 9
Malignant catarrhal fever	Only section 9
Newcastle disease	
Porcine cysticercosis	Only section 9
Rabies	Only section 23
Transmissible spongiform encephalopathies	
(including bovine spongiform encephalopathy and	
scrapie)	Only sections 20FB, 20J and 23
Trypanosomiasis	Only section 9

Signed and sealed at Sydney this 21st day of May 2003.

By Her Excellency's command

IAN MACDONALD MLC
NSW MINISTER FOR AGRICULTURE AND FISHERIES

GOD SAVE THE QUEEN!

### STOCK DISEASES ACT 1923

Notification No. 1726 – OJD

"Eajar" Quarantine Area – Cookardinia

I, IAN MACDONALD MLC, Minister for Agriculture and Fisheries, pursuant to section 10 of the Stock Diseases Act 1923 ('the Act'), declare the land described in the Schedule to be a quarantine area on account of the presence or suspected presence of Johne's disease in sheep, goats, and deer (other than fallow deer) ("the stock").

**Note:** It is an offence under section 20C(1)(c) of the Act to move any of the stock or cause or permit any of the stock to be moved out of a quarantine area, unless they are moved in accordance with a permit under section 7(6) or an order under section 8(1)(b) or when all of the conditions set out in section 20C(3) are satisfied.

The course of action to be taken by the owner or occupier of the land in the quarantine area or the owner or person in charge of the stock in the quarantine area shall be as ordered by an inspector.

### **SCHEDULE**

Owner: E.A.J.A.R. PTY. LTD.

Shire: Culcairn
County: Goulburn
Parish: Jerra Jerra

Land: Lots 1 and 2 in DP 134371, Lots 1, 2, 3 and 4 in DP 231475 and Lots

103, 122, 123, 124, 125, 126 and 132 in DP753344.

Dated this 17<sup>th</sup> day of May 2003.

IAN MACDONALD MLC
NSW MINISTER FOR AGRICULTURE AND FISHERIES

### **PLANT DISEASES ACT 1924**

### **PROCLAMATION P138**

Proclamation to regulate the importation, introduction and bringing into specified parts of New South Wales of certain fruit originating from or which has moved through other specified parts of New South Wales on account of an outbreak of Queensland fruit fly at Koonoomoo, Victoria.

### HER EXCELLENCY PROFESSOR MARIE BASHIR AC, Governor

- I, Professor MARIE BASHIR AC, Governor of the State of New South Wales, with the advice of the Executive Council:
- 1. In pursuance of section 4(1) of the Plant Diseases Act 1924 and being of the opinion that any host fruit from the suspension area is likely to introduce the pest Queensland fruit fly (*Bactrocera tryoni*) into the outer area, regulate the importation, introduction or bringing into the outer area of any host fruit originating from or which has moved through the suspension area.
- 2. Host fruit that originates from or that has moved through the suspension area must not be imported, introduced or brought into the outer area unless:
  - (a) the host fruit is in a commercial consignment of host fruit in a securely sealed container or bulk bin that:
    - is unopened and securely sealed while in transit through the suspension area, and
    - leaves the suspension area within 12 hours of its being brought into the suspension area; or
  - (b) the host fruit is accompanied by:
    - a Plant Health Certificate issued by an inspector, or
    - a Plant Health Assurance Certificate

that certifies that the host fruit has been treated in a manner approved by the Chief, Division of Plant Industries; or

- (c) the host fruit has been purchased from a retail outlet, but not from a market or stall, and is accompanied by a receipt or invoice from the retail outlet showing that it was purchased in the preceding 24 hours; or
- (d) the host fruit is moved in accordance with the written consent of the Chief, Division of Plant Industries.

### **Definitions**

In this Proclamation:

*Fruit* means the edible part of a plant derived from a flower;

*Host fruit* means fruit specified in Schedule 2;

*Outer area* means the part of New South Wales known as the New South Wales Fruit Fly Exclusion Zone, as declared in the Notification P36 published in *Government Gazette* No 13 of 31 January 1997 at page 321, other than the suspension area;

**Plant Health Assurance Certificate** means a Plant Health Assurance Certificate issued by a person authorised by the New South Wales Department of Agriculture to issue Plant Health Assurance Certificates;

*Plant Health Certificate* means a Plant Health Certificate issued by an authorised officer of the New South Wales Department of Agriculture; and

Suspension area means the part of New South Wales specified in Schedule 1.

### **SCHEDULE 1 - SUSPENSION AREA**

The part of New South Wales within a 15 kilometre radius of coordinates decimal degrees 35.52787 south and 145.34514 east. The part is represented in the map titled "Koonoomoo Fruit Fly Outbreak Suspension Area."

### **SCHEDULE 2 - HOST FRUIT**

All citrus fruit, pome fruit, stone fruit and tropical fruit (excepting pineapple).

The following berry fruit:

blackberry cape gooseberry raspberry blueberry Loganberry strawberry boysenberry Mulberry youngberry

The following other fruit:

abiu Kiwifruit or Chinese gooseberries

babaco Loquat Brasilian cherry Medlars capsicum Pepino Persimmon cashew apple cherimoya Pomegranate chilli (chillies) (sherry peppers) (tabasco) Prickly pear dates (fresh) Rollinia feijoa Santol Tamarillo fig granadilla **Tomato** 

grumichama (Brazilian) (Costa Rican) Walnuts (green) jujubes Wax jambu

Note. The New South Wales Department of Agriculture's reference is P138.

For further information contact the New South Wales Department of Agriculture on (02) 6391 3593.

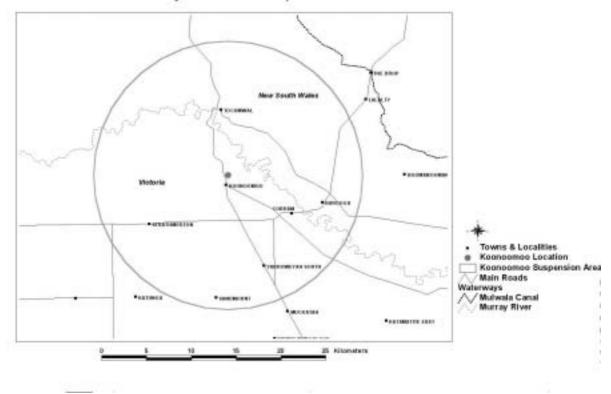
Signed and sealed at Sydney this 21<sup>st</sup> day of May 2003.

By Her Excellency's Command

IAN MACDONALD MLC
NSW MINISTER FOR AGRICULTURE AND FISHERIES

GOD SAVE THE QUEEN!

# Koonoomoo Fruit Fly Outbreak Suspension Area



### **PLANT DISEASES ACT 1924**

### **PROCLAMATION P139**

Proclamation to regulate the importation, introduction and bringing into specified parts of New South Wales of certain fruit originating from or which has moved through other specified parts of New South Wales on account of an outbreak of Queensland fruit fly at Barooga, New South Wales.

### HER EXCELLENCY PROFESSOR MARIE BASHIR AC, Governor

I, Professor MARIE BASHIR AC, Governor of the State of New South Wales, with the advice of the Executive Council in pursuance of section 4(1) of the Plant Diseases Act 1924 and being of the opinion that any host fruit from the outbreak area is likely to introduce the pest Queensland fruit fly (*Bactrocera tryoni*) into the suspension area and that any host fruit from the outbreak area and the suspension area is likely to introduce the pest Queensland fruit fly into the outer area:

- 1. (a) regulate the importation, introduction or bringing into the suspension area of any host fruit originating from or which has moved through the outbreak area; and
  - (b) regulate the importation, introduction or bringing into the outer area of any host fruit originating from or which has moved through the outbreak area or the suspension area.
- 2. Host fruit that originates from or that has moved through the outbreak area must not be imported, introduced or brought into the suspension area unless the movement complies with the conditions of clause 4.
- 3. Host fruit that originates from or that has moved through the outbreak area or suspension area must not be imported, introduced or brought into the outer area unless the movement complies with the conditions of clause 4.
- 4. The host fruit must be transported in a manner that prevents or otherwise controls infestation with Queensland fruit fly, and in compliance with one of the following conditions:
  - (a) the host fruit is in a commercial consignment of host fruit in a securely sealed container or bulk bin that:
    - is unopened and securely sealed while in transit through the outbreak area or suspension area, and
    - leaves the outbreak area or suspension area within 12 hours of its being brought into the outbreak area or suspension area; or
  - (b) the host fruit is accompanied by:
    - a Plant Health Certificate issued by an inspector, or
    - a Plant Health Assurance Certificate

that certifies that the host fruit has been treated in a manner approved by the Chief, Division of Plant Industries: or

- (c) the host fruit has been purchased from a retail outlet, but not from a market or stall, and is accompanied by a receipt or invoice from the retail outlet showing that it was purchased in the preceding 24 hours; or
- (d) the host fruit is moved in accordance with the written consent of the Chief, Division of Plant Industries.

#### **Definitions**

In this Proclamation:

*Fruit* means the edible part of a plant derived from a flower;

Host fruit means fruit specified in Schedule 3;

*Outer area* means the part of New South Wales known as the New South Wales Fruit Fly Exclusion Zone, as declared in the Notification P36 published in *Government Gazette* No 13 of 31 January 1997 at page 321, other than the suspension area;

**Plant Health Assurance Certificate** means a Plant Health Assurance Certificate issued by a person authorised by the New South Wales Department of Agriculture to issue Plant Health Assurance Certificates;

*Plant Health Certificate* means a Plant Health Certificate issued by an authorised officer of the New South Wales Department of Agriculture; and

*Outbreak area* means the part of New South Wales specified in Schedule 1.

Suspension area means the part of New South Wales specified in Schedule 2.

### SCHEDULE 1 - OUTBREAK AREA

The part of New South Wales within a 1.5 kilometre radius of coordinates decimal degrees 35,910557 south and 145,687643 east.

### **SCHEDULE 2 - SUSPENSION AREA**

The part of New South Wales and Victoria, other than the outbreak area, within a 15 kilometre radius of coordinates decimal degrees 35.910557 south and 145.687643 east.

### **SCHEDULE 3 - HOST FRUIT**

All citrus fruit, pome fruit, stone fruit and tropical fruit (excepting pineapple).

The following berry fruit:

Blackberry cape gooseberry raspberry blueberry Loganberry strawberry boysenberry Mulberry youngberry

The following other fruit:

abiu kiwifruit or Chinese gooseberries

babaco loquat
Brasilian cherry medlars
capsicum pepino
cashew apple persimmon
cherimoya pomegranate

chilli (chillies) (sherry peppers) (tabasco) prickly pear dates (fresh) rollinia feijoa santol fig tamarillo granadilla tomato

grumichama (Brazilian) (Costa Rican) walnuts (green) jujubes wax jambu

Note. The New South Wales Department of Agriculture's reference is P139.

For further information contact the New South Wales Department of Agriculture on (02) 6391 3593.

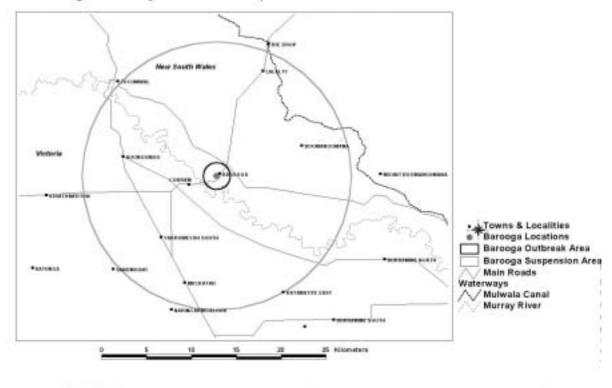
Signed and sealed at Sydney this 21<sup>st</sup> day of May 2003.

By Her Excellency's Command

IAN MACDONALD MLC
NSW MINISTER FOR AGRICULTURE AND FISHERIES

GOD SAVE THE QUEEN!

# Barooga Fruit Fly Outbreak Suspension Area



# **Department of Lands**

### **GOULBURN OFFICE**

## **Department of Lands**

159 Auburn Street (PO Box 748), Goulburn, NSW 2580 Phone: (02) 4828 6725 Fax: (02) 4828 6730

### APPOINTMENT OF RESERVE TRUST AS TRUSTEE OF A RESERVE

PURSUANT to section 92 (1) of the Crown Lands Act 1989, the reserve trust specified in Column 1 of the Schedule hereunder is appointed as trustee of the reserve specified opposite thereto in Column 2 of the Schedule.

TONY KELLY, M.L.C., Minister Assisting the Minister for Natural Resources (Lands)

#### **SCHEDULE**

#### COLUMN 1

#### COLUMN 2

Alison Hone Reserve Trust. F

Reserve No.: 130024.

Public Purpose: Environmental

protection.

Notified: 25 March 1988. File No.: GB03 R 55/1.

# REVOCATION OF DEDICATION OF CROWN LAND FOR A PUBLIC PURPOSE

PURSUANT to section 84 of the Crown Lands Act 1989, the dedication of Crown Land specified in Column 1 of the Schedule hereunder is revoked to the extent specified opposite thereto in Column 2 of the Schedule.

TONY KELLY, M.L.C.,

The whole being Lot 7008, DP

No. 96218, Parish Collector,

County Argyle, of an area of

Minister Assisting the Minister for Natural Resources (Lands)

### **SCHEDULE**

### COLUMN 1

### COLUMN 2

28.329 hectares.

Land District: Goulburn.
Local Government Area:
Gunning Shire Council.
Locality: Collector.
Dedication No.: 530020.

Public Purpose: Racecourse. Notified: 2 November 1945. File No.: GB01 R 14/1.

Note: If revoked, it is intended to re-reserve the land for public receation and tourist facilities and services.

### DISSOLUTION OF RESERVE TRUST

PURSUANT to section 92 (3) of the Crown Lands Act 1989, the reserve trust specified in Column 1 of the Schedule hereunder, which was established in respect of the reserve specified opposite thereto in Column 2 of the Schedule, is dissolved.

TONY KELLY, M.L.C., Minister Assisting the Minister for Natural Resources (Lands)

#### **SCHEDULE**

#### COLUMN 1

#### COLUMN 2

Collector Racecourse Trust.

Dedication No.: 530020. Public Purpose: Racecourse. Notified: 2 November 1945. File No.: GB01 R 14/1.

### RESERVATION OF CROWN LAND

PURSUANT to section 87 of the Crown Lands Act 1989, the Crown Land specified in Column 1 of the Schedule hereunder is reserved as specified opposite thereto in Column 2 of the Schedule.

TONY KELLY, M.L.C.,

Minister Assisting the Minister for Natural Resources (Lands)

### **SCHEDULE**

#### COLUMN 1

Land District: Goulburn. Local Government Area: Gunning Shire Council. Locality: Collector.

Locality: Collector. Lot 7008, DP 96218 and Lot 189, DP 750008. Parish: Collector.

County: Argyle. Area: 88.5 hectares. File No.: GB03 R 57.

### COLUMN 2

Reserve No.: 1004628. Public Purpose: Public recreation, environmental protection, tourists facilities and services.

### ESTABLISHMENT OF RESERVE TRUST

PURSUANT to section 92 (1) of the Crown Lands Act 1989, the reserve trust specified in Column 1 of the Schedule hereunder is established under the name stated in that Column and is appointed as trustee of the reserve specified opposite thereto in Column 2 of the Schedule.

Tony Kelly, M.L.C., Minister Assisting the Minister for Natural Resources (Lands)

### **SCHEDULE**

### COLUMN 1

### COLUMN 2

Collector Bushrangers Reserve Trust. Reserve No. 1004628 at Collector, notified this day for the purposes of public recreation, environmental protection, tourist facilities and services.

facilities and services. File No.: GB03 R 57.

### **GRAFTON OFFICE**

### **Department of Lands**

## 76 Victoria Street (Locked Bag 10), Grafton, NSW 2460

Phone: (02) 6640 2000 Fax: (02) 6640 2035

### PLAN OF MANAGEMENT FOR A CROWN RESERVE UNDER DIVISION 6 OF PART 5 OF THE CROWN LANDS ACT 1989 AND CROWN LANDS REGULATION 2000

DRAFT plans of management have been prepared for the Crown reserves described hereunder, which are under the trusteeship of the Yamba Sports Complex Trust (R98072), Yamba Oval Trust (R82747) and the Honeyman Park Trust (R95748).

Inspection of the draft plans can be made at:

- Department of Lands, 76 Victoria Street, Grafton, NSW 2460;
- Maclean Shire Council,
   River Street, Maclean, NSW 2463;
- Clarence Regional Library, Cnr Duke and Micalo Streets, Iluka, NSW 2466;
- 4. Clarence Regional Library, 9 Stanley Street, Maclean, NSW 2463; and
- 5. Clarence Regional Library, Wooli Street, Yamba, NSW 2464,

during normal business hours.

Representations are invited from the public on the draft plans. These may be made in writing for a period of 42 days commencing from 2 June 2003 and should be sent to the Land Access Manager, North Coast, Department of Lands, Locked Bag 10, Grafton, NSW 2460.

TONY KELLY, M.L.C., Minister Assisting the Minister for Natural Resources (Lands)

### Description of Reserves

Land District – Grafton; Parish – Yamba; Local Government Area – Maclean; County – Clarence.

Reserve 95748 (Honeyman Park), notified in the *Government Gazette* of 18 December 1981.

Reserve Purpose: Public recreation and Bush Fire Brigade purposes.

Location: Wooloweyah, comprising Lots 7013 and 7014, DP 751395.

File No.: GF90 R 46.

Reserve 82747 (Yamba Oval), notified in the *Government Gazette* of 12 August 1960.

Reserve Purpose: Public recreation.

Location: Yamba, comprising Lots 3, 4 and 5, section 14, DP 759130; Lots 1-10, section 15, DP 759130.

File No.: GF02 R 58.

Reserve 98072 (Yamba Sports Complex), notified in the *Government Gazette* of 14 February 1986.

Reserve Purpose: Public recreation.

Location: Yamba, comprising Lot 193, DP 721130.

File No.: GF89 R 60.

### **ROADS ACT 1993**

#### **ORDER**

### Transfer of a Crown Road to a Council

IN pursuance of the provisions of section 151 of the Roads Act 1993, the Crown public road specified in Schedule 1 is transferred to the Roads Authority specified in Schedule 2, hereunder, as from the date of publication of this notice and as from that date the road specified in Schedule 1 cease to be Crown public road.

TONY KELLY, M.L.C., Minister Assisting the Minister for Natural Resources (Lands)

#### SCHEDULE1

The Crown public road shown by black colour on the diagram hereunder at Taloumbi, Parish Gulmarrad, County Clarence.



Not to scale Diagrammatic representation only

### SCHEDULE2

Roads Authority: Maclean Shire Council.

File No.: GF03 H 48.

Councils Reference: P02023.

#### NOTIFICATION OF CLOSING OF PUBLIC ROAD

IN pursuance of the provisions of the Roads Act 1993, the road hereunder described is closed and the land comprised therein ceases to be a public road and the rights of passage and access that previously existed in relation to the road are extinguished.

Tony Kelly, M.L.C., Minister Assisting the Minister for Natural Resources (Lands)

### Description

Land District - Murwillumbah; Shire - Tweed.

Road Closed: Lot 1, DP 1052422, at Reserve Creek, Parish Cudgen, County Rous.

File No.: GF02 H 221.

Note: On closing, the land within Lot 1 remains vested in the State of New South Wales as Crown Land.

### APPOINTMENT OF ADMINISTRATOR TO MANAGE A RESERVE TRUST

PURSUANT to section 117, Crown Lands Act 1989, the person specified in Column 1 of the Schedules hereunder is appointed as administrator for the term also specified in Column 1, of the reserve trust specified opposite thereto in Column 2, which is trustee of the reserve referred to in Column 3 of the Schedules.

### TONY KELLY, M.L.C.,

Minister Assisting the Minister for Natural Resources (Lands)

### SCHEDULE1

COLUMN 1	COLUMN 2	COLUMN 3
Gloria Caval	Glenreagh Public	Reserve No.: 81867.
HYATT.	Recreation	Public Purpose: Public
	Reserve Trust.	recreation.
		Notified: 21 August 1959
		File No.: GF81 R 110.

For a term commencing the date of this notice and expiring 29 November 2003.

### SCHEDULE2

COLUMN 1	COLUMN 2	COLUMN 3
Karen Gladys HEMBROW.	Cedar Point (R.63033) Reserve Trust.	Reserve No.: 63033. Public Purpose: Public recreation.
		Notified: 13 November

1931. File No.: GF02 R 29.

For a term commencing 1 June 2003 and expiring 30 November 2003.

### SCHEDULE3

COLUMNI	COLUMN 2	COLUMNS
Karen Gladys	Fairy Mount	Reserve No.: 69277.
HEMBROW.	(R.69277)	Public Purpose: Public
	Reserve Trust.	recreation.
		Notified: 7 June 1940.
		File No.: GF02 R 29.

For a term commencing 1 June 2003 and expiring 30 November 2003.

### SCHEDULE4

SCIEDULE4				
COLUMN 1	COLUMN 2	COLUMN 3		
Karen Gladys HEMBROW.	Kyogle (R.87232)	Reserve No.: 87232. Public Purpose: Public		
	Reserve Trust.	recreation. Notified: 20 June 1969. File No.: GF02 R 29.		

For a term commencing 1 June 2003 and expiring 30 November 2003.

### SCHEDULE5

COLUMN 1	COLUMN 2	COLUMN 3
Karen Gladys	Kyogle	Reserve No.: 69556.
HEMBROW.	Recreation Area (R.69556)	Public Purpose: Public recreation.
	Reserve Trust.	Notified: 27 September 1940.
		File No : GF02 R 29

For a term commencing 1 June 2003 and expiring 30 November 2003.

#### SCHEDULE6

COLUMN 1	COLUMN 2	COLUMN 3
Karen Gladys	OLD Bonalbo	Reserve No.: 86567.
HEMBROW.	(R.86567) Reserve Trust.	Public Purpose: Public recreation.
		Notified: 22 December
		1967.
		File No.: GF02 R 29.

For a term commencing 1 June 2003 and expiring 30 November 2003.

#### SCHEDULE7

COLUMN 1	COLUMN 2	COLUMN 3
Karen Gladys	Wadeville	Reserve No.: 91046.
HEMBROW.	(R.91046)	Public Purpose: Public
	Reserve Trust.	recreation.
		Notified: 24 February
		1978.
		File No.: GF02 R 29.

For a term commencing 1 June 2003 and expiring 30 November 2003.

### SCHEDULE8

COLUMN 1	COLUMN 2	COLUMN 3
Karen Gladys	Wiangaree	Reserve No.: 57843.
HEMBROW.	(R.57843)	Public Purpose: Public
	Reserve Trust.	recreation.
		Notified: 13 March 1925.
		File No.: GF02 R 29.

For a term commencing 1 June 2003 and expiring 30 November 2003.

### SCHEDULE9

COLUMN 1	COLUMN 2	COLUMN 3
Karen Gladys	Bean Creek Falls	Reserve No.: 86624.
HEMBROW.	(R.86624)	Public Purpose: Public
	Reserve Trust.	recreation.
		Notified: 9 February 1968.
		File No.: GF02 R 29.

For a term commencing 1 June 2003 and expiring 30 November 2003.

### **MAITLAND OFFICE**

### **Department of Lands**

## Cnr Newcastle Road & Banks Street (PO Box 6), East Maitland, NSW 2323 Phone: (02) 4934 2280 Fax: (02) 4934 2252

#### RESERVATION OF CROWN LAND

# PURSUANT to section 87 of the Crown Lands Act 1989, the Crown Land specified in Column 1 of the Schedule hereunder

is reserved as specified opposite thereto in Column 2 of the Schedule.

TONY KELLY, M.L.C., Minister Assisting the Minister for Natural Resources (Lands)

Reserve No.: 1004588.

Public Purpose: Public recreation.

### **SCHEDULE**

#### COLUMN 1

### COLUMN 2

Land District: Newcastle. Local Government Area: Port Stephens Council.

Locality: Salamander Bay. Lot 260, DP No. 753204,

Parish Tomaree, County Gloucester; Lot Pt 374, DP No. 753204,

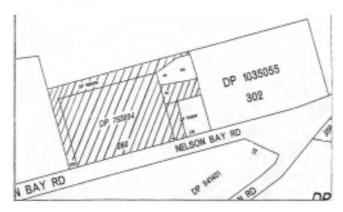
County Gloucester; Lot Pt 302, DP No. 1035055,

Parish Tomaree, County Gloucester.

Parish Tomaree,

Area: 6.043 hectares. File No.: MD99 R 1/1.

Notes: The area reserved is indicated by hatching on the diagram hereunder, the effected parts of reserves 85898 for local government purposes, R81883 for rubbish and night soil depot and R72017 for future public requirements are hereby automatically revoked.



#### ESTABLISHMENT OF RESERVE TRUST

PURSUANT to section 92 (1) of the Crown Lands Act 1989, the reserve trust specified in Column 1 of the Schedule hereunder is established under the name stated in that Column and is appointed as trustee of the reserve specified opposite thereto in Column 2 of the Schedule.

TONY KELLY, M.L.C., Minister Assisting the Minister for Natural Resources (Lands)

### **SCHEDULE**

### COLUMN 1

### **COLUMN 2**

Tomaree Sports Complex Trust.

Reserve No.: 1004588.

Public Purpose: Public recreation.
Notified: This day

Notified: This day. File No.: MD99 R 1/1.

### APPOINTMENT OF CORPORATION TO MANAGE RESERVE TRUST

PURSUANT to section 95 of the Crown Lands Act 1989, the corporation specified in Column 1 of the Schedule hereunder is appointed to manage the affairs of the reserve trust specified opposite thereto in Column 2, which is trustee of the reserve referred to in Column 3 of the Schedule.

TONY KELLY, M.L.C.,

Minister Assisting the Minister for Natural Resources (Lands)

## **SCHEDULE**

### **COLUMN 1**

### COLUMN 2

Port Stephens Council.

Tomaree Sports Complex Trust. Reserve No.: 1004588. Public Purpose: Public

COLUMN3

recreation. Notified: This day. File No.: MD99 R 1/1.

For a term commencing this day.

### **MOREE OFFICE**

## **Department of Lands**

Frome Street (PO Box 388), Moree, NSW 2400

Phone: (02) 6752 5055 Fax: (02) 6752 1707

### NOTIFICATION OF CLOSING OF A ROAD

IN pursuance of the provisions of the Roads Act 1993, the roads hereunder described are closed and the lands comprised therein ceases to be public road and the rights of passage and access that previously existed in relation to these roads are extinguished.

TONY KELLY, M.L.C., Minister Assisting the Minister for Natural Resources (Lands)

### Descriptions

Land District - Warialda; Council - Yallaroi Shire.

Lots 1, 2, 3 and 4 in DP 1049383, Parish of Gravesend, County of Burnett (not being land under the Real Property Act).

File No.: ME01 H 12.

Note: Upon closure the above mentioned land remains vested in the Yallaroi Shire Council as operational

Land District - Moree; Council - Moree Plains Shire.

Lot 20 in DP 1052470, Village of Gurley, Parish of Burranbah, County of Courallie (not being land under the Real Property Act).

File No.: ME02 H 106.

Note: Upon closure the above mentioned lands remain vested in the Moree Plains Shire Council as community land.

### **NOWRA OFFICE**

# **Department of Lands**

5 O'Keefe Avenue (PO Box 309), Nowra, NSW 2541 Phone: (02) 4428 6900 Fax: (02) 4428 6988

### **ROADS ACT 1993**

**ORDER** 

Transfer of a Crown Road to a Council

IN pursuance of the provisions of section 151, Roads Act 1993, the Crown road specified in Schedule 1 is transferred to the Roads Authority specified in Schedule 2, hereunder, as from the date of publication of this notice and as from that date the road specified in Schedule 1 cease to be a Crown road.

TONY KELLY, M.L.C., Minister Assisting the Minister for Natural Resources (Lands)

### SCHEDULE1

Description

Land District – Nowra; Council – Shoalhaven City; Parish – Currambene; County – StVincent.

The Crown public road, 20.115 metres wide at Myola and known as Catherine Street, commencing at and adjoining Lot 35, DP 22792, extending in a southerly direction to Lot 101, DP 755928.

File No.: NA03 H 24.

### SCHEDULE2

Roads Authority: Shoalhaven City Council.

### **ORANGE OFFICE**

### **Department of Lands**

### 92 Kite Street (PO Box 2146), Orange NSW 2800

Phone: (02) 6393 4300 Fax: (02) 6362 3896

### APPOINTMENT OF RESERVE TRUST AS TRUSTEE OF A RESERVE

PURSUANT to section 92 (1) of the Crown Lands Act 1989, the reserve trust specified in Column 1 of the Schedule hereunder is appointed as trustee of the reserve specified opposite thereto in Column 2 of the Schedule.

TONY KELLY, M.L.C.,

Minister Assisting the Minister for Natural Resources (Lands)

### **SCHEDULE**

### COLUMN 1

Cowra Shire Trust.

### **COLUMN 2**

Reserve No.: 80696. Public Purpose: Rubbish depot and night soil depot. Notified: 23 May 1958.

File No.: OE80 R 2/3.

### DRAFT ASSESSMENT OF LAND AT CLARENCE AND NEWNES JUNCTION UNDER PART 3 OF THE CROWN LANDS ACT 1989 AND CROWN LANDS REGULATIONS 2000

A DRAFT Land Assessment has been prepared for Crown Land situated at Clarence and Newnes Junction being land described hereunder.

Inspection of this Draft Assessment can be made at the Orange Office of Land NSW, Department of Land and Water Conservation, Cnr. Kite and Anson Streets, Orange 2800 (PO Box 2146) and City of Lithgow Council Chambers, during normal business hours.

Representations are invited from the public on the Draft Assessment. These may be made in writing for a period of 28 days commencing from 31 May 2003, and should be addressed to Louise Harcombe, Resource Compliance Unit, Orange, at the above address.

TONY KELLY, M.L.C., Minister assisting the Minister for Natural Resources (Lands)

### Description

Parishes – Clywdd, Marrangaroo and Lett; County – Cook; Land District and Shire – Lithgow.

Reserve 190027 for public recreation, notified 3 January 1987 (Folio 527), being addition gazetted 3 July 1987 (Folio 3801), Lot 53, DP 751631.

Reserve 140 for village, notified 14 February 1883, over Lot 7024, DP 751631.

Reserve 40760 for village, notified 8 August 1906, over Lot 7025, DP 1020663, Lot 7026, DP 1020663, Lot 56, DP 751631, Lots 24 and 25, DP 751631 and Lot 7028, DP 751631.

Reserve 46357 for village purposes, notified 1 March 1911, over Lot 7005, DP 1020664.

Reserve 49 for public purposes, notified 22 March 1878, over Lot 7012, DP 1020651.

Reserve 16775 for railway, notified 26 November 1892, being Lot 167, DP 751650.

Unreserved Crown Land within Lot 168, DP 821851, Lot 1, DP 712937, Lot 7017, DP 751650, Lots 46 and 47, DP 751631, that part of Lot 61, DP 751655, not within Extractive Licence 313799 or Newnes State Forest, unnumbered Crown parcel west of Lot 7024, DP 751631 and the land within Lot 7003, DP 751631, excluding that area covered by Extractive Licence 313799, with the exception of Lot 7028, DP 751631, which is discussed in this investigation.

Note: Lot 7003 also contains a smaller area being R57 for trigonometrical purposes, and is included in the assessment.

File No.: OE99 R 51.

### ESTABLISHMENT OF RESERVE TRUST

PURSUANT to section 92 (1) of the Crown Lands Act 1989, the reserve trust specified in Column 1 of the Schedule hereunder is established under the name stated in that Column and is appointed as trustee of the reserve specified opposite thereto in Column 2 of the Schedule.

TONY KELLY, M.L.C., Minister Assisting the Minister for Natural Resources (Lands)

### **SCHEDULE**

### COLUMN 1

Gooloogong Recreation Reserve Trust.

### **COLUMN 2**

Reserve No.: 84323.
Public Purpose: Public recreation.
Notified: 0 A yearst 1062

Notified: 9 August 1963. File No.: OE81 H 915.

### SYDNEY METROPOLITAN OFFICE

### **Department of Lands**

Level 12, Macquarie Tower, 10 Valentine Avenue, Parramatta 2150 (PO Box 3935), Parramatta, NSW 2124

Phone: (02) 9895 7657 Fax: (02) 9895 6227

### NOTIFICATION OF CLOSING OF ROAD

IN pursuance of the provisions of the Roads Act 1993, the road hereunder specified is closed and the road ceases to be public road and the rights of passage and access that previously existed in relation to the road are extinguished.

TONY KELLY, M.L.C., Minister Assisting the Minister for Natural Resources (Lands)

### Descriptions

Land District - Penrith; L.G.A. - Blacktown.

Lot 100, DP 1050498 at Minchinbury, Parish Melville, County Cumberland.

File No.: MN02 H 216.

Note: On closing, title for the land in Lot 100 remains vested in Blacktown City Council as operational land.

### RESERVATION OF CROWN LAND

PURSUANT to section 87 of the Crown Lands Act 1989, the Crown Land specified in Column 1 of the Schedule hereunder is reserved as specified opposite thereto in Column 2 of the Schedule.

TONY KELLY, M.L.C., Minister Assisting the Minister for Natural Resources (Lands)

### **SCHEDULE**

### COLUMN 1

### COLUMN 2

Reserve No.: 1004608.

Public Purpose: Public recreation

and environmental protection.

Land District: Metropolitan.
Local Government Area:

Mosman Council. Locality: Mosman. Lots 7177 and 875, DP 752067.

Parish: Willoughby. County: Cumberland. Area: 6.708 hectares. File No.: MN03 R 4/1.

Note: Reserves 70340 and 87592 are hereby revoked.

### ESTABLISHMENT OF RESERVE TRUST

PURSUANT to section 92 (1) of the Crown Lands Act 1989, the reserve trust specified in Column 1 of the Schedule hereunder is established under the name stated in that Column and is appointed as trustee of the reserve specified opposite thereto in Column 2 of the Schedule.

TONY KELLY, M.L.C., Minister Assisting the Minister for Natural Resources (Lands)

#### **SCHEDULE**

COLUMN 1 COLUMN 2

Rawson Park (R1004608)

Reserve Trust.

Reserve No.: 1004608. Public Purpose: Public recreation and environmental protection.

Notified: This day. File No.: MN03R4/1.

### APPOINTMENT OF CORPORATION TO MANAGE RESERVE TRUST

PURSUANT to section 95 of the Crown Lands Act 1989, the corporation specified in Column 1 of the Schedule hereunder is appointed to manage the affairs of the reserve trust specified opposite thereto in Column 2, which is trustee of the reserve referred to in Column 3 of the Schedule.

TONY KELLY, M.L.C.,

Minister Assisting the Minister for Natural Resources (Lands)

### **SCHEDULE**

COLUMN1 COLU

COLUMN 2

Mosman Council. Rawson Park (R1004608) Reserve Trust. COLUMN 3
Reserve No.: 1004608.
Public Purpose: Public

recreation and environmental protection. Notified: This day. File No.: MN03 R 4/1.

For a term commencing this day.

### DISSOLUTION OF RESERVE TRUST

PURSUANT to section 92 (3) of the Crown Lands Act 1989, the reserve trust specified in Column 1 of the Schedule hereunder, which was established in respect of the reserve specified opposite thereto in Column 2 of the Schedule, is dissolved.

TONY KELLY, M.L.C., Minister Assisting the Minister for Natural Resources (Lands)

### **SCHEDULE**

### COLUMN 1

Rawson Park (R53879 and R70340) Reserve Trust.

### **COLUMN 2**

Reserve No.: 53879.
Public Purpose: Public recreation.

Notified: 1 April 1920.

Reserve No.: 70340.

Public Purpose: Public recreation

addition.

Notified: 10 October 1941. File No.: MN03 R 4/1.

### ASSIGNMENT OF NAME TO A RESERVE TRUST

PURSUANT to paragraph 4 (3) of Schedule 8 of the Crown Lands Act 1989, the name specified in Column 1 of the Schedule is assigned to the reserve trust constituted as trustee for the reserve specified in Column 2 of the Schedule.

TONY KELLY, M.L.C., Minister Assisting the Minister for Natural Resources (Lands)

### **SCHEDULE**

### COLUMN 1

### COLUMN 2

Cromer Park (R89291) Reserve Trust. Reserve No. 89291 at Cromer, notified for the purpose of public recreation on 11 October 1974. File No.: MN79 R 43.

### TAREE OFFICE

### **Department of Lands**

102-112 Victoria Street (PO Box 440), Taree, NSW 2430 Phone: (02) 6552 2788 Fax: (02) 6552 2816

### ,

### ASSIGNMENT OF NAME TO A RESERVE TRUST

PURSUANT to Clause 4 (3) of Schedule 8 to the Crown Lands Act 1989, the name specified in Column 1 of the Schedule hereunder is assigned to the reserve trust constituted as trustee of the reserve specified opposite thereto in Column 2 of the Schedule.

TONY KELLY, M.L.C., Minister Assisting the Minister for Natural Resources (Lands)

### **SCHEDULE**

### COLUMN 1

### **COLUMN 2**

Forster Caravan Park Reserve (R.79681) Trust. Reserve No.: 79681. Public Purpose: Public recreation.

Notified: 28 June 1957. File No.: TE80 R 245.

### NOTIFICATION OF CLOSING OF PUBLIC ROAD

IN pursuance of the provisions of the Roads Act 1993, the road hereunder described is closed and the land comprised therein ceases to be a public road and the rights of passage and access that previously existed in relation to the road are extinguished.

ANTHONY BERNARD KELLY, M.L.C., Minister Assisting the Minister for Natural Resources (Lands)

### Description

Land District – Taree; Local Government Area – Great Lakes.

Road closed: Lot 1, DP 1052175 at Bunyah, Parish of Curreeki, County of Gloucester.

Lot 1 is subject to right of carriageway and easements as shown on the plan.

File No.: TE02 H 98.

Note: On closing, the land within Lot 1 remains vested in the State of New South Wales as Crown Land.

### **Department of Mineral Resources**

NOTICE is given that the following application has been received:

### **EXPLORATION LICENCE APPLICATION**

(C02-0592)

No. 2110, DEPARTMENT OF MINERAL RESOURCES, area of 2590 square kilometres, for Group 9, dated 16 May, 2003. (Orange Mining Division).

The Honourable KERRY HICKEY M.P., Minister for Mineral Resources

NOTICE is given that the following applications have been granted:

### **EXPLORATION LICENCE APPLICATIONS**

(T02-0436)

No. 2007, now Exploration Licence No. 6076, HERRESHOFF HOLDINGS PTY LTD (ACN 102 346 627), Counties of Ashburnham and Wellington, Map Sheet (8631), area of 96 units, for Group 2, dated 8 May, 2003, for a term until 7 May, 2005.

### (T02-0437)

No. 2008, now Exploration Licence No. 6077, HERRESHOFF HOLDINGS PTY LTD (ACN 102 346 627), County of Roxburgh, Map Sheet (8831, 8832, 8931, 8932), area of 50 units, for Group 2, dated 8 May, 2003, for a term until 7 May, 2005.

### (T02-0441)

No. 2012, now Exploration Licence No. 6078, HERRESHOFF HOLDINGS PTY LTD (ACN 102 346 627), Counties of Ashburnham, Gordon and Wellington, Map Sheet (8631, 8632), area of 74 units, for Group 2, dated 8 May, 2003, for a term until 7 May, 2005.

### (T02-0442)

No. 2013, now Exploration Licence No. 6079, HERRESHOFF HOLDINGS PTY LTD (ACN 102 346 627), Counties of Phillip and Wellington, Map Sheet (8832), area of 19 units, for Group 2, dated 8 May, 2003, for a term until 7 May, 2005.

### (T02-0458)

No. 2028, now Exploration Licence No. 6081, ADANAK EXPLORATIONS PTY LIMITED (ACN 001 955 513), County of Georgiana, Map Sheet (8729), area of 8 units, for Group 1, dated 19 May, 2003, for a term until 18 May, 2005.

### (T02-0459)

No. 2029, now Exploration Licence No. 6082, ADANAK EXPLORATIONS PTY LIMITED (ACN 001 955 513), County of Georgiana, Map Sheet (8729), area of 20 units, for Group 1, dated 19 May, 2003, for a term until 18 May, 2005.

The Honourable KERRY HICKEY M.P., Minister for Mineral Resources NOTICE is given that the following application has been refused:

### **EXPLORATION LICENCE APPLICATION**

(T02-0069)

No. 1910, KING EAGLE RESOURCES PTY LIMITED (ACN 094888687), County of Rous, Map Sheet (9540). Refusal took effect on 13 May, 2003.

The Honourable KERRY HICKEY M.P., Minister for Mineral Resources

NOTICE is given that the following applications for renewal have been received:

(T99-0037)

Exploration Licence No. 5597, COMPASS RESOURCES N.L. (ACN 010 536 820), area of 5 units. Application for renewal received 20 May, 2003.

(T01-0101)

Exploration Licence No. 5871, PASMINCO AUSTRALIA LIMITED (ACN 004 074 962), area of 6 units. Application for renewal received 23 May, 2003.

(T95-0222)

Mining Lease No. 204 (Act 1973), GOLDRAP PTY LTD (ACN 059 731 636), area of 28.33 hectares. Application for renewal received 19 May, 2003.

(T90-0141)

Mining Purposes Lease No. 99 (Act 1973), STEVEN JOHN RAINES and ELAINE RAINES, area of 1.883 hectares. Application for renewal received 19 May, 2003.

The Honourable KERRY HICKEY M.P., Minister for Mineral Resources

### **RENEWAL OF CERTAIN AUTHORITIES**

NOTICE is given that the following authorities have been renewed:

(T80-1331)

Exploration Licence No. 1590, BARRICK AUSTRALIA LIMITED (ACN 007 857 598) and AURIONGOLD EXPLORATION PTY LIMITED (ACN 067 813 932), Counties of Bland and Gipps, Map Sheet (8330), area of 24 units, for a further term until 12 March, 2005. Renewal effective on and from 21 May, 2003.

(T85-0345)

Exploration Licence No. 2743, PERILYA BROKEN HILL LIMITED (ACN 099 761 289), Counties of Menindee and Yancowinna, Map Sheet (7133), area of 68 units, for a further term until 6 November, 2004. Renewal effective on and from 14 May, 2003.

#### (T97-1088)

Exploration Licence No. 5265, PETER JAMES MORTON and SUZANNE ESTHER MORTON, County of Caira, Map Sheet (7629), area of 1 unit, for a further term until 31 March, 2005. Renewal effective on and from 14 May, 2003.

### (T97-1198)

Exploration Licence No. 5325, LANCE EDWARD HOWLEY, County of Caira, Map Sheet (7628), area of 4 units, for a further term until 21 July, 2004. Renewal effective on and from 14 May, 2003.

### (C97-2009)

Exploration Licence No. 5430, MT ARTHUR COAL PTY LIMITED (ACN 000 181 902), County of Durham, Map Sheet (9033), area of 78 hectares, for a further term until 20 January, 2005. Renewal effective on and from 19 May, 2003.

### (T98-1062)

Exploration Licence No. 5534, RIMFIRE PACIFIC MINING NL (ACN 006 911 744), Counties of Cunningham and Kennedy, Map Sheet (8332, 8432), area of 40 units, for a further term until 22 October, 2004. Renewal effective on and from 21 May, 2003.

### (T00-0076)

Exploration Licence No. 5792, AURIONGOLD EXPLORATION PTY LIMITED (ACN 067 813 932), County of Bland, Map Sheet (8329, 8429, 8430), area of 105 units, for a further term until 8 November, 2004. Renewal effective on and from 21 May, 2003.

### (T00-0005)

Exploration Licence No. 5797, AURIONGOLD EXPLORATION PTY LIMITED (ACN 067 813 932), County of Bland, Map Sheet (8329, 8330, 8429), area of 84 units, for a further term until 11 December, 2004. Renewal effective on and from 21 May, 2003.

### (T00-0093)

Exploration Licence No. 5800, NORTH MINING LIMITED (ACN 000 081 434), Counties of Kennedy and Narromine, Map Sheet (8432, 8532), area of 85 units, for a further term until 7 January, 2005. Renewal effective on and from 21 May, 2003.

### (T00-0169)

Exploration Licence No. 5818, BROKEN HILL OPERATIONS PTY LTD (ACN 054 920 893), County of Yancowinna, Map Sheet (7134, 7234), area of 10 units, for a further term until 7 March, 2005. Renewal effective on and from 14 May, 2003.

#### (T66-1849)

Exploration (Prospecting) Licence No. 2364, PERILYA BROKEN HILL LIMITED (ACN 099 761 289), County of Yancowinna, Map Sheet (7233), area of 1 unit, for a further term until 7 March, 2005. Renewal effective on and from 14 May, 2003.

### (T66-1136)

Exploration (Prospecting) Licence No. 2379, PERILYA BROKEN HILL LIMITED (ACN 099 761 289), County of Yancowinna, Map Sheet (7133, 7233), area of 22 units, for a further term until 7 March, 2005. Renewal effective on and from 14 May, 2003.

### (T68-4556)

Exploration (Prospecting) Licence No. 3365, PERILYA BROKEN HILL LIMITED (ACN 099 761 289), County of Yancowinna, Map Sheet (7233), area of 2 units, for a further term until 7 March, 2005. Renewal effective on and from 14 May, 2003.

### (T68-4788)

Exploration (Prospecting) Licence No. 3661, PERILYA BROKEN HILL LIMITED (ACN 099 761 289), County of Yancowinna, Map Sheet (7133), area of 1 unit, for a further term until 7 March, 2005. Renewal effective on and from 14 May, 2003.

The Honourable KERRY HICKEY M.P., Minister for Mineral Resources

### CANCELLATION OF AUTHORITY AT REQUEST OF HOLDERS

NOTICE is given that the following authority has been cancelled:

### (T98-1242)

Exploration Licence No. 5633, BLACK RANGE METALS (SYERSTON) PTY LTD (ACN 008 755 155), County of Flinders and County of Kennedy, Map Sheet (8333), area of 52 units. Cancellation took effect on 21 May, 2003.

The Honourable KERRY HICKEY M.P., Minister for Mineral Resources

### **Department of Sustainable Natural Resources**

### WATER ACT 1912

Notice Under Section 22B of the Water Act 1912 Lifting of Restrictions — Unregulated Catchments

NOTICE is hereby given that the Department of Sustainable Natural Resources has CANCELLED the notification of restrictions of rights held under Part 2 of the Water Act 1912, in respect of:

- · Tenterfield Creek Catchment
- Mole River Catchment

Restrictions were applied to the above Catchments on 2 December 2002.

RANDALL HART, Regional Director, Barwon Region.

### WATER ACT 1912

APPLICATIONS for licences under Part 2 of the Water Act 1912, being within a proclaimed (declared) local area under section 5 (4) of the Act.

Applications for licences under section 10 of Part 2 of the Water Act 1912, have been received as follows:

Lachlan River Valley

ACN 077 324 460 PTY LIMITED for a pump on Goobang Creek on Reserve 2050, Lot 7008/752080, Parish Condobolin, County Cunningham, for water supply for stock purposes and for irrigation 81.00 hectares (new licence — increase in pumping capacity — no increase in allocation — no increase in area — replacing existing entitlement) (Reference: 70SL090893) (GA2:512496).

GRACEWOOD AUSTRALIA PTY LIMITED for 2 pumps on the Belubula River on Lot 2/155553, Parish of Collett, County of Ashburnham, for water supply for stock purposes and irrigation of 220.85 hectares (vegetables) (new licence — increase in allocation — combining existing entitlement with additional entitlement obtained by way of permanent transfer scheme) (Reference: 70SL090900) (GA2:512497).

LILA PARK PASTORAL PTY LIMITED for 2 pumps on the Lachlan River on Lot 1/407088, Parish of Bomobbin, County of Cunningham, for water supply for augmentation of Bomobbin Creek and stock purposes and for irrigation of 324.00 hectares (winter cereal, oilseeds and pulses) (new licence — amalgamation of existing entitlements — increase in pump size — no increase in area or allocation) (Reference: 70SL090901) (GA2:512500).

Written Objections specifying grounds thereof, may be made by any statutory authority or local occupier within the proclaimed local area whose interests may be effected must be lodged with the Department within twenty-eight (28) days of the date of this publication as prescribed by the Act.

DAVID THOMAS, Senior Natural Resource Officer, Central West Region.

Department of Sustainable Natural Resources, PO Box 136, Forbes, NSW 2871. Telephone: (02) 6852 1222.

### WATER ACT 1912

APPLICATIONS for licences under Part 5 of the Water Act 1912, as amended, have been received as follows:

Murrumbidgee Valley

TUMBARUMBA BLUEBERRY PRODUCERS PTY LIMITED for a bore on Lot 8, DP 264328, Parish of Courabyra, County of Wynyard, for a water supply for farming and the irrigation of 10 hectares (blueberries) (new licence) (Reference: 40BL189494).

RAKSHAS PTY LIMITED for a bore on Lot 13, DP 754569, Parish of Wauberrima, County of Mitchell, for a water supply for the irrigation of 441 hectares (lucerne, winter crops, pastures and corn) (new licence — no additional entitlement — to share entitlement with existing licence) (Reference: 40BL189501).

Written submissions of support or objections with grounds stating how your interest may be affected must be lodged before 27 June, 2003 as prescribed by the Act.

S. F. WEBB, Resource Access Manager, Murrumbidgee Region.

Department of Sustainable Natural Resources, PO Box 156, Leeton, NSW 2705.

#### WATER ACT 1912

Notice of Withdrawal of Pumping Restrictions Under Section 22B of the Water Act 1912

Wingecarribee River

THE Department of Land and Water Conservation advises that PUMPING RESTRICTIONS under section 22B of the Water Act 1912, relating to the abovementioned watercourse with respect to the taking of water therefrom for irrigation purposes hereby gives notice to all holders of permits, authorities and licences under Part 2 of the Water Act 1912, that pumping restrictions are now CANCELLED.

Dated this 26th day of May 2003.

M. EL-CHAMY, Resource Access Manager, Sydney/South Coast Region.

### WATER ACT 1912

Notice of Withdrawal of Pumping Restrictions Under Section 22B of the Water Act 1912

Georges, Cooks and Parramatta River Catchments and Minor Coastal Catchments on the Eastern Seaboard between and including Narrabeen Lake through to Kurnell

THE Department of Land and Water Conservation advises that PUMPING RESTRICTIONS under section 22B of the Water Act 1912, relating to the abovementioned watercourse with respect to the taking of water therefrom for irrigation purposes hereby gives notice to all holders of permits, authorities and licences under Part 2 of the Water Act 1912, that pumping restrictions are now CANCELLED.

Dated this 26th day of May 2003.

M. EL-CHAMY, Resource Access Manager, Sydney/South Coast Region.

### **Department of Urban and Transport Planning**



# Ballina Local Environmental Plan 1987 (Amendment No 79)

under the

**Environmental Planning and Assessment Act 1979** 

I, the Minister Assisting the Minister for Infrastructure and Planning (Planning Administration), make the following local environmental plan under the *Environmental Planning and Assessment Act 1979*. (G99/00109/PC)

DIANE BEAMER, M.P., Minister Assisting the Minister for Infrastructure and Planning (Planning Administration)

e03-045-p01.09 Page 1

Ballina Local Environmental Plan 1987 (Amendment No 79)

# Ballina Local Environmental Plan 1987 (Amendment No 79)

under the

**Environmental Planning and Assessment Act 1979** 

### 1 Name of plan

This plan is Ballina Local Environmental Plan 1987 (Amendment No 79).

### 2 Aims of plan

This plan aims to give effect to recent changes to a development control plan relating to exempt and complying development in the local government area of Ballina.

### 3 Land to which plan applies

This plan applies to all land within the local government area of Ballina under *Ballina Local Environmental Plan 1987*.

### 4 Amendment of Ballina Local Environmental Plan 1987

Ballina Local Environmental Plan 1987 is amended by inserting at the end of clause 35 (5) the following words:

Development Control Plan No 7—Exempt and Complying Development (Amendment No 3) (23 January 2003)



# **Cessnock Local Environmental Plan 1989 (Amendment No 79)**

under the

Environmental Planning and Assessment Act 1979

I, the Minister Assisting the Minister for Infrastructure and Planning (Planning Administration), make the following local environmental plan under the *Environmental Planning and Assessment Act 1979*. (N98/00312/S69)

DIANE BEAMER, M.P., Minister Assisting the Minister for Infrastructure and Planning (Planning Administration)

e02-260-p02.43 Page 1

Cessnock Local Environmental Plan 1989 (Amendment No 79)

# Cessnock Local Environmental Plan 1989 (Amendment No 79)

under the

**Environmental Planning and Assessment Act 1979** 

### 1 Name of plan

This plan is Cessnock Local Environmental Plan 1989 (Amendment No 79.

### 2 Aims of plan

This plan aims to:

- (a) to reclassify certain land from community land to operational land under the *Local Government Act 1993*, and
- (b) to provide for the classification or reclassification of public land as community land under *Cessnock Local Environmental Plan 1989* for the purposes of that Act, and
- (c) to reclassify certain land from operational land to community land under that Act, and
- (d) to rezone certain land from Zone No 2 (a) Residential "A" to Zone No 6 (a) Open Space under Cessnock Local Environmental Plan 1989, and to rezone certain other land from Zone No 6 (a) Open Space to Zone No 2 (a) Residential "A" under that plan, and
- (e) to correct an error in the numbering of an item in Schedule 5 to that plan.

### 3 Land to which plan applies

- (1) The amendments made by this plan apply to land situated in the City of Cessnock, being:
  - (a) to the extent the amendments implement the aim referred to in clause 2 (a), Lot 80, DP 15069, Church Street, Cessnock, Lot 12, Section 8, DP 979187, Second Street, Weston, and Lots 1–4, Section B, DP 157, and Lot B, DP 913498, High Street, Greta, and

Cessnock Local Environmental Plan 1989 (Amendment No 79)

Clause 4

- (b) to the extent the amendments implement the aim referred to in clause 2 (c), Lot 78, DP 15069, Church Street, Cessnock, and
- (c) to the extent the amendments implement the aim referred to in clause 2 (d), Lots 78 and 80, DP 15069, Church Street, Cessnock,

as shown edged heavy black on Sheets 1–4 of the map marked "Cessnock Local Environmental Plan 1989 (Amendment No 79)" deposited in the office of the Cessnock City Council.

(2) The amendments made by this plan that implement the aim referred to in clause 2 (b) apply to all of the land to which *Cessnock Local Environmental Plan 1989* applies.

### 4 Amendment of Cessnock Local Environmental Plan 1989

Cessnock Local Environmental Plan 1989 is amended as set out in Schedule 1.

Cessnock Local Environmental Plan 1989 (Amendment No 79)

Schedule 1 Amendments

### Schedule 1 Amendments

(Clause 4)

### [1] Clause 5 Definitions

Insert in appropriate order in the definition of *the map* in clause 5 (1):

Cessnock Local Environmental Plan 1989 (Amendment No 79)—Sheets 1 and 2

### [2] Clause 47A Classification and reclassification of land

Insert after clause 47A (6):

(7) The public land described in Part 4 of Schedule 6 is classified, or reclassified, as community land for the purposes of the *Local Government Act 1993*.

### [3] Schedule 5 Development for certain additional purposes

Omit "17" where secondly occurring as an item number.

Insert instead "18".

### [4] Schedule 6 Classification and reclassification of public land

Omit the matter relating to Lots 78 and 79, DP 15069, Church Street, under the heading "Cessnock" in Part 1.

Insert instead:

Church Street — Lot 79, DP 15069, as shown edged heavy black

(except for its boundary with Lot 78 in that DP) on Sheet 5 of the map marked "Cessnock Local Environmental Plan 1989 (Amendment No 49)".

Cessnock Local Environmental Plan 1989 (Amendment No 79)

Amendments Schedule 1

### [5] Schedule 6, Part 2

Insert in alphabetical order of locality the following matter:

### Cessnock

Church Street — Lot 80, DP 15069, as shown edged heavy black on

Sheet 1 of the map marked "Cessnock Local Environmental Plan 1989 (Amendment No 79)".

Greta

High Street — Lots 1–4, Section B, DP 157 and Lot B, DP

913498, as shown edged heavy black on Sheet 4 of the map marked "Cessnock Local Environmental

Plan 1989 (Amendment No 79)".

Weston

Second Street — Lot 12, Section 8, DP 979187, as shown edged

heavy black on Sheet 3 of the map marked "Cessnock Local Environmental Plan 1989

(Amendment No 79)".

### [6] Schedule 6, Part 4

Insert at the end of the Schedule:

### Part 4

### Cessnock

Church Street — Lot 78, DP 15069, as shown edged heavy black

(except for its boundary with Lot 79 in that DP) on Sheet 5 of the map marked "Cessnock Local Environmental Plan 1989 (Amendment No 49)".



# Cessnock Local Environmental Plan 1989 (Amendment No 91)

under the

Environmental Planning and Assessment Act 1979

I, the Minister Assisting the Minister for Infrastructure and Planning (Planning Administration), make the following local environmental plan under the *Environmental Planning and Assessment Act 1979*. (N02/00233/S69)

DIANE BEAMER, M.P., Minister Assisting the Minister for Infrastructure and Planning (Planning Administration)

e02-301-p01.09 Page 1

Cessnock Local Environmental Plan 1989 (Amendment No 91)

# Cessnock Local Environmental Plan 1989 (Amendment No 91)

under the

**Environmental Planning and Assessment Act 1979** 

### 1 Name of plan

This plan is Cessnock Local Environmental Plan 1989 (Amendment No 91).

### 2 Aims of plan

This plan aims:

- (a) to reclassify the land to which this plan applies from community land to operational land within the meaning of the *Local Government Act 1993*, and
- (b) to rezone the land from Zone No 6 (a) (the Open Space Zone) to Zone No 3 (c) (the Centre Support Zone) under *Cessnock Local Environmental Plan 1989* (the 1989 plan), and
- (c) to correct a typographical error in a provision of the 1989 plan.

### 3 Land to which plan applies

This plan applies to Lot 1, DP 184220, part Lot 23, DP 939901 and Lots 1 and 2, DP 251810, Darwin Street, Cessnock, as shown edged heavy black on the map marked "Cessnock Local Environmental Plan 1989 (Amendment No 91)" deposited in the office of Cessnock City Council.

### 4 Amendment of Cessnock Local Environmental Plan 1989

Cessnock Local Environmental Plan 1989 is amended as set out in Schedule 1.

Cessnock Local Environmental Plan 1989 (Amendment No 91)

Amendments Schedule 1

### Schedule 1 Amendments

(Clause 4)

[1] Clause 5 Definitions

Insert in appropriate order in the definition of *the map* in clause 5 (1): Cessnock Local Environmental Plan 1989 (Amendment No 91)

- [2] Clause 47A Classification and reclassification of public land
  Omit "Schedule 2" from clause 47A (6). Insert instead "Schedule 6".
- [3] Schedule 6 Classification and reclassification of public land
  Insert in alphabetical order of locality in Part 2 of the Schedule:

Cessnock

Darwin Street — Lot 1, DP 184220, part Lot 23, DP 939901 and
Lots 1 and 2, DP 251810, as shown edged heavy
black on the map marked "Cessnock Local
Environmental Plan 1989 (Amendment No 91)".



# Goulburn Local Environmental Plan 1990 (Amendment No 12)

under the

**Environmental Planning and Assessment Act 1979** 

I, the Minister Assisting the Minister for Infrastructure and Planning (Planning Administration), make the following local environmental plan under the *Environmental Planning and Assessment Act 1979*. (Q02/00322/PC)

DIANE BEAMER, M.P., Minister Assisting the Minister for Infrastructure and Planning (Planning Administration)

e02-401-p01.09 Page 1

Goulburn Local Environmental Plan 1990 (Amendment No 12)

# Goulburn Local Environmental Plan 1990 (Amendment No 12)

under the

**Environmental Planning and Assessment Act 1979** 

### 1 Name of plan

This plan is Goulburn Local Environmental Plan 1990 (Amendment No 12).

### 2 Aims of plan

This plan aims:

- (a) to omit clause 44 of *Goulburn Local Environmental Plan* 1990 (the 1990 plan) which relates to the advertising of certain development in Zones Nos 1 (c), 1 (d), 2, 4, 5, 6 and 7 under the 1990 plan and to allow instead for a development control plan to detail the notification requirements for local development, and
- (b) to consequentially amend clause 34 (1) of the 1990 plan to provide for the advertising of certain heritage development applications, and
- (c) to omit clause 39 (4) of the 1990 plan which is now an unnecessary provision.

### 3 Land to which plan applies

This plan applies to all land within the City of Goulburn under the provisions of *Goulburn Local Environmental Plan 1990*.

### 4 Amendment of Goulburn Local Environmental Plan 1990

Goulburn Local Environmental Plan 1990 is amended as set out in Schedule 1.

Goulburn Local Environmental Plan 1990 (Amendment No 12)

Amendments Schedule 1

### **Schedule 1 Amendments**

(Clause 4)

### [1] Clause 34 Advertisements and notifications

Omit clause 34 (1). Insert instead:

- (1) Except as provided by this clause, sections 79 and 79C of the Act (which provide for the giving of notice, and for the making and consideration of submissions, about proposed development) apply to and in respect of:
  - (a) the demolition of a building or work that is a heritage item, and
  - (b) the demolition of a building or work within a heritage conservation area, and
  - (c) the use of a building or land referred to in clause 35 (1) for the purpose which, but for that clause, would be prohibited under this plan,

in the same way as those provisions apply to designated development.

### [2] Clause 39 Hazardous industry or activity

Omit clause 39 (4).

### [3] Clause 44 Development required to be advertised

Omit the clause.



# **Greater Taree Local Environmental Plan 1995 (Amendment No 48)**

under the

**Environmental Planning and Assessment Act 1979** 

I, the Minister Assisting the Minister for Infrastructure and Planning (Planning Administration), make the following local environmental plan under the *Environmental Planning and Assessment Act 1979*. (G02/00030/S69)

DIANE BEAMER, M.P., Minister Assisting the Minister for Infrastructure and Planning (Planning Administration)

e02-316-p01.11 Page 1

Greater Taree Local Environmental Plan 1995 (Amendment No 48)

# **Greater Taree Local Environmental Plan 1995** (Amendment No 48)

under the

Environmental Planning and Assessment Act 1979

### 1 Name of plan

This plan is Greater Taree Local Environmental Plan 1995 (Amendment No 48).

### 2 Aims of plan

This plan aims to rezone the various parts of the land to which this plan applies to the following zones under *Greater Taree Local Environmental Plan 1995*:

- (a) Rural Residential 1 (c1)—to cater for rational rural residential expansion within the Hallidays Point region in accordance with the Hallidays Point Development Strategy adopted by the Greater Taree City Council and held in the Office of the Council,
- (b) Environmental Protection Habitat 7 (a)—in recognition of the significance of certain parts of the land for its environmental value.

### 3 Land to which plan applies

This plan applies to Lot 131, DP 753146, Tallwood Drive, Rainbow Flat, being land shown edged heavy black on the map marked "Greater Taree Local Environmental Plan 1995 (Amendment No 48)" held in the office of the Greater Taree City Council.

### 4 Amendment of Greater Taree Local Environmental Plan 1995

Greater Taree Local Environmental Plan 1995 is amended as set out in Schedule 1.

Greater Taree Local Environmental Plan 1995 (Amendment No 48)

Amendments Schedule 1

### Schedule 1 Amendments

(Clause 4)

### [1] Clause 4 Definitions

Insert in appropriate order in the definition of *the map* in clause 4 (1): Greater Taree Local Environmental Plan 1995 (Amendment No 48)

### [2] Schedule 5 Development for certain additional purposes

Insert at the end of the Schedule:

Lot 131 DP 753146 Tallwood Drive, Rainbow Flat Subdivision of land to create approximately 35 rural residential cluster allotments each having an area of not less than 2700m² on land zoned 1 (c1), but only if the Council is satisfied that, after the subdivision, trees within 20 metres of the Tallwood Drive frontage will not be removed without the written approval of the Council.



# Maclean Local Environmental Plan 2001 (Amendment No 9)

under the

**Environmental Planning and Assessment Act 1979** 

I, the Minister Assisting the Minister for Infrastructure and Planning (Planning Administration), make the following local environmental plan under the *Environmental Planning and Assessment Act 1979*. (G02/00186/S69)

DIANE BEAMER, M.P., Minister Assisting the Minister for Infrastructure and Planning (Planning Administration)

e03-110-p01.09 Page 1

Maclean Local Environmental Plan 2001 (Amendment No 9)

# Maclean Local Environmental Plan 2001 (Amendment No 9)

under the

**Environmental Planning and Assessment Act 1979** 

### 1 Name of plan

This plan is Maclean Local Environmental Plan 2001 (Amendment No 9).

### 2 Aims of plan

This plan aims to allow, with the consent of Maclean Shire Council, the carrying out of development for the purpose of offices for a community-based non-profit organisation on the land to which this plan applies.

### 3 Land to which plan applies

This plan applies to Lot 1, DP 317367, being land known as 3 Wharf Street, Maclean, as shown edged heavy black and lettered "26" on the map marked "Maclean Local Environmental Plan 2001 (Amendment No 9)" deposited in the office of Maclean Shire Council.

### 4 Amendment of Maclean Local Environmental Plan 2001

Maclean Local Environmental Plan 2001 is amended as set out in Schedule 1.

Maclean Local Environmental Plan 2001 (Amendment No 9)

Amendments Schedule 1

### Schedule 1 Amendments

(Clause 4)

# [1] Clause 22 Development for certain additional purposes permitted on specific land

Omit "map marked 'Maclean Local Environmental Plan 2001 (Schedule 2 properties)".

Insert instead "Schedule 2 properties map".

### [2] Clause 22 (2)

Insert at the end of clause 22:

(2) In this clause:

**Schedule 2 properties map** means the map marked "Maclean Local Environmental Plan 2001 (Schedule 2 properties)", as amended by the maps (or specified sheets of maps) marked as follows:

Maclean Local Environmental Plan 2001 (Amendment No 9)

### [3] Schedule 2 Additional development

Insert in appropriate order under the headings "Map reference", "Land" and "Development for the purpose of the following:":

26 Lot 1, DP 317367, 3 Wharf Offices for a community-based Street, Maclean non-profit organisation



## Ryde Local Environmental Plan No 130

under the

**Environmental Planning and Assessment Act 1979** 

I, the Minister Assisting the Minister for Infrastructure and Planning (Planning Administration), make the following local environmental plan under the *Environmental Planning and Assessment Act 1979*. (S02/01357/S69)

DIANE BEAMER, M.P., Minister Assisting the Minister for Infrastructure and Planning (Planning Administration)

e03-021-p01.09 Page 1

Ryde Local Environmental Plan No 130

### Ryde Local Environmental Plan No 130

under the

**Environmental Planning and Assessment Act 1979** 

### 1 Name of plan

This plan is *Ryde Local Environmental Plan No 130*.

### 2 Aims of plan

This plan aims to rezone the land to which this plan applies from Special Uses "A" (Ambulance Station) to Residential "A" under the *Ryde Planning Scheme Ordinance*.

### 3 Land to which plan applies

This plan applies to land situated in the City of Ryde, being Lot 10, DP 13050, and known as 323 Blaxland Road, Ryde, as shown coloured light scarlet on the map marked "Ryde Local Environmental Plan No 130" deposited in the office of the Council of the City of Ryde.

### 4 Amendment of Ryde Planning Scheme Ordinance

The *Ryde Planning Scheme Ordinance* is amended by inserting in appropriate order in the definition of *scheme map* in clause 3 (1) the following words:

Ryde Local Environmental Plan No 130



# **Tumut Local Environmental Plan 1990** (Amendment No 22)

under the

**Environmental Planning and Assessment Act 1979** 

I, the Minister Assisting the Minister for Infrastructure and Planning (Planning Administration), make the following local environmental plan under the *Environmental Planning and Assessment Act 1979*. (Q00/00023/PC)

DIANE BEAMER, M.P., Minister Assisting the Minister for Infrastructure and Planning (Planning Administration)

e02-299-p01.09 Page 1

Tumut Local Environmental Plan 1990 (Amendment No 22)

# Tumut Local Environmental Plan 1990 (Amendment No 22)

under the

**Environmental Planning and Assessment Act 1979** 

### 1 Name of plan

This plan is Tumut Local Environmental Plan 1990 (Amendment No 22).

### 2 Aims of plan

This plan aims to amend *Tumut Local Environmental Plan 1990* (the 1990 plan):

- (a) to rezone the land to which this plan applies from the Rural (Future Urban) Zone to the Residential (Medium Density) Zone under the 1990 plan, and
- (b) to allow, with the consent of Tumut Shire Council, the carrying out of development on the land for the purpose of one general store, provided the Council is satisfied that the proposed development will provide for adequate on-site parking and landscaping.

### 3 Land to which plan applies

This plan applies to land in the local government area of Tumut, being Lots 259–262, DP 757252 and part of the Tumut Bush Common, bounded by Quandong and Simpson Streets, Currawong Road and the Tumut Bush Common, Tumut, as shown edged heavy black on the map marked "Tumut Local Environmental Plan 1990 (Amendment No 22)" deposited in the office of Tumut Shire Council.

### 4 Amendment of Tumut Local Environmental Plan 1990

Tumut Local Environmental Plan 1990 is amended as set out in Schedule 1.

Tumut Local Environmental Plan 1990 (Amendment No 22)

Amendments Schedule 1

### Schedule 1 Amendments

(Clause 4)

### [1] Clause 5 Definitions

Insert in appropriate order in the definition of *the map* in clause 5 (1): Tumut Local Environmental Plan 1990 (Amendment No 22)

### [2] Schedule 2 Development for certain additional purposes

Insert at the end of the Schedule in Columns 1, 2 and 3, respectively:

Lots 259–262, DP 757252 and part of the Tumut Bush Common, bounded by Quandong and Simpson Streets, Currawong Road and the Tumut Bush Common, Tumut, as shown edged heavy black on the map marked "Tumut Local Environmental Plan 1990 (Amendment No 22)".

One general store.

Adequate on-site parking and landscaping to the satisfaction of the Council.



# Wyong Local Environmental Plan 1991 (Amendment No 142)

under the

Environmental Planning and Assessment Act 1979

I, the Minister Assisting the Minister for Infrastructure and Planning (Planning Administration), make the following local environmental plan under the *Environmental Planning and Assessment Act 1979*. (N99/00140/S69)

DIANE BEAMER, M.P., Minister Assisting the Minister for Infrastructure and Planning (Planning Administration)

e99-639-p01.09 Page 1

Wyong Local Environmental Plan 1991 (Amendment No 142)

# Wyong Local Environmental Plan 1991 (Amendment No 142)

under the

**Environmental Planning and Assessment Act 1979** 

### 1 Name of plan

This plan is Wyong Local Environmental Plan 1991 (Amendment No 142).

### 2 Aims of plan

This plan aims to rezone the land to which this plan applies from Special Uses Power Station to partly the Residential Zone and partly the Conservation Zone under *Wyong Local Environmental Plan 1991*.

### 3 Land to which plan applies

This plan applies to land situated in the local government area of Wyong, being Lots 1–3 and 6–64, DP 31853 and Lots 3–6, DP 235806, Highview Avenue, San Remo, as shown edged heavy black on the map marked "Wyong Local Environmental Plan 1991 (Amendment No 142)" deposited in the office of Wyong Shire Council.

### 4 Amendment of Wyong Local Environmental Plan 1991

Wyong Local Environmental Plan 1991 is amended by inserting in appropriate order in the definition of *the map* in clause 7 (1) the following words:

Wyong Local Environmental Plan 1991 (Amendment No 142)

### **Roads and Traffic Authority**

### **ROADS ACT 1993**

## LAND ACQUISITION (JUST TERMS COMPENSATION) ACT 1991

Notice of Compulsory Acquisition of Land at Moree in the Moree Plains Shire Council area.

THE Roads and Traffic Authority of New South Wales by its delegate declares, with the approval of Her Excellency the Governor, that the land described in the Schedule below is acquired by compulsory process under the provisions of the Land Acquisition (Just Terms Compensation) Act 1991 for the purposes of the Roads Act 1993.

D J Lorschy Manager, Statutory Processes Roads and Traffic Authority of New South Wales

### **SCHEDULE**

ALL that piece or parcel of land situated in the Moree Plains Shire Council area, Parish of Moree and County of Courallie, shown as Lot D Deposited Plan 363918, being the whole of the land in Certificate of Title D/363918.

The land is said to be in the possession of the NSW Police Service.

(RTA Papers 3M1998; RO 17/291.5308)

### **ROADS ACT 1993**

## LAND ACQUISITION (JUST TERMS COMPENSATION) ACT 1991

Notice of Compulsory Acquisition of Land at Myall Plains Creek in the Coonabarabran Shire Council area.

THE Roads and Traffic Authority of New South Wales by its delegate declares, with the approval of Her Excellency the Governor, that the land described in the Schedule below is acquired by compulsory process under the provisions of the Land Acquisition (Just Terms Compensation) Act 1991 for the purposes of the Roads Act 1993.

D J Lorschy Manager, Statutory Processes Roads and Traffic Authority of New South Wales

### **SCHEDULE**

ALL that piece or parcel of Council public road situated in the Coonabarabran Shire Council area, Parish of Orandelbinia, County of Gowen, shown as Lot 2 Deposited Plan 1048695.

(RTA Papers FPP 3M1797; RO 98.161)

### **ROADS ACT 1993**

## LAND ACQUISITION (JUST TERMS COMPENSATION) ACT 1991

Notice of Compulsory Acquisition of Land at Coopernook in the Greater Taree City Council area

THE Roads and Traffic Authority of New South Wales by its delegate declares, with the approval of Her Excellency the Governor, that the land described in the schedule below is acquired by compulsory process under the provisions of the Land Acquisition (Just Terms Compensation) Act 1991 for the purposes of the Roads Act 1993.

D J Lorschy Manager, Statutory Processes Roads and Traffic Authority of New South Wales

#### **SCHEDULE**

ALL that piece or parcel of land situated in the Greater Taree City Council area, Parish of Harrington and County of Macquarie, shown as Lot 101 Deposited Plan 1044355, being part of the land in Certificate of Title 371/257129.

The land is said to be in the possession of the Crown and Alison Margaret Lee Gosling (perpetual lessee).

(RTA Papers FPP 3M2008; RO 10/426.1784)

### **ROADS ACT 1993**

## LAND ACQUISITION (JUST TERMS COMPENSATION) ACT 1991

Notice of Compulsory Acquisition of Land at Kings Plains in the Blayney Shire Council area.

THE Roads and Traffic Authority of New South Wales by its delegate declares, with the approval of Her Excellency the Governor, that the land described in the Schedule below is acquired by compulsory process under the provisions of the Land Acquisition (Just Terms Compensation) Act 1991 for the purposes of the Roads Act 1993.

D J Lorschy Manager, Statutory Processes Roads and Traffic Authority of New South Wales

### SCHEDULE

ALL those pieces or parcels of Council public road situated in the Blayney Shire Council area, Parish of Torrens and County of Bathurst, shown as Lot 6 Deposited Plan 1040434 and Lot 3 Deposited Plan 1041697.

(RTA Papers FPP 3M1817; RO 6/43.1181)

### **ROADS ACT 1993**

## LAND ACQUISITION (JUST TERMS COMPENSATION) ACT 1991

Notice of Compulsory Acquisition of Land at Bombo in the Kiama Municipal Council area.

THE Roads and Traffic Authority of New South Wales by its delegate declares, with the approval of Her Excellency the Governor, that the land described in the Schedule below is acquired by compulsory process under the provisions of the Land Acquisition (Just Terms Compensation) Act 1991 for the purposes of the Roads Act 1993.

D J Lorschy Manager, Statutory Processes Roads and Traffic Authority of New South Wales

### **SCHEDULE**

ALL that piece or parcel of land situated in the Kiama Municipal Council area, Parish of Kiama and County of Camden, shown as Lot 56 Deposited Plan 1042667, being part of Railway land confirmed by notification in the Government Gazette of 9 June 1885 on page 3629.

The land is said to be in the possession of the State Rail Authority of New South Wales.

(RTA Papers 3M1594; RO 1/236.1390)

### **ROADS ACT 1993**

### Section 10

Notice of Dedication of Land as Public Road at Gordon in the Ku-Ring-Gai Council area

THE Roads and Traffic Authority of New South Wales dedicates the land described in the schedule below as public road under section 10 of the Roads Act 1993.

D J Lorschy Manager, Statutory Processes, Roads and Traffic Authority of New South Wales.

### **SCHEDULE**

ALL those pieces or parcels of land situated in the Ku-Ring-Gai Council area, Parish of Gordon and County of Cumberland, shown as Lots 22 to 27 inclusive Deposited Plan 712122.

(RTA Papers: 238.11430)

### ROADS ACT 1993

## LAND ACQUISITION (JUST TERMS COMPENSATION) ACT 1991

Notice of Compulsory Acquisition and Dedication as Public Road of Land at South Bowenfels in the Lithgow City Council area.

THE Roads and Traffic Authority of New South Wales by its delegate declares, with the approval of Her Excellency the Governor, that the land described in the Schedule below is acquired by compulsory process under the provisions of the Land Acquisition (Just Terms Compensation) Act 1991 for the purposes of the Roads Act 1993 and further dedicates the land as Public Road under Section 10 of the Public Roads Act 1993.

D J Lorschy Manager Statutory Processes Roads and Traffic Authority of New South Wales

### **SCHEDULE**

ALL that piece or parcel of land situated in the Lithgow City Council area, Parish of Lett and County of Cook, shown as Lot 4 Deposited Plan 1044978, being part of the land in Certificate of Title 32/816452

The land is said to be in the possession of Lithgow City Council.

(RTA Papers FPP 2M4617; RO 5/258.51)

#### **ROADS ACT 1993**

## LAND ACQUISITION (JUST TERMS COMPENSATION) ACT 1991

Notice of Compulsory Acquisition of Land at Vineyard in the Hawkesbury City Council area.

THE Roads and Traffic Authority of New South Wales by its delegate declares, with the approval of Her Excellency the Governor, that the land described in the Schedule below is acquired by compulsory process under the provisions of the Land Acquisition (Just Terms Compensation) Act 1991 for the purposes of the Roads Act 1993.

D J Lorschy Manager, Statutory Processes Roads and Traffic Authority of New South Wales

#### **SCHEDULE**

ALL those pieces or parcels of land situated in the Hawkesbury City Council area, Parish of St Matthew and County of Cumberland, shown as Lots 3 and 4 Deposited Plan 1042607, being respectively part of the land in Addition to Reserve No 34345 for Public Recreation notified in Government Gazette No 169 of 31 December 1965 on page 4421 and part of the land in Reserve No 34345 for Public Recreation notified in Government Gazette of 3 May 1902 on page 3332.

The land is said to be in the possession of the Crown and Hawkesbury City Council (reserve trustee).

(RTA Papers FPP 2M5283; RO 91.12079)

### **ROADS ACT 1993**

Order - Section 31

Fixing or Varying of Levels of part of the Oxley Highway west of Gilgandra in the Warren Shire Council area

The Roads and Traffic Authority of New South Wales, by this Order under section 31 of the Roads Act 1993, fixes or varies the levels of part of State Highway No 11 – Oxley Highway between 36.16 km to 37.608 km west of Gilgandra, as shown on Roads and Traffic Authority Plan No 0011.478.RC.0838.

PJ Dearden Roads and Traffic Authority of New South Wales Project Services Manager 51-55 Currajong Street Parkes NSW 2870

(RTA Papers FPP 478.5357; RO 11/478.1252)

### **ROADS ACT 1993**

## LAND ACQUISITION (JUST TERMS COMPENSATION) ACT 1991

Notice of Compulsory Acquisition of Land at Darling Harbour in the Sydney City Council area.

THE Roads and Traffic Authority of New South Wales by its delegate declares, with the approval of Her Excellency the Governor, that the land described in the Schedule below is acquired by compulsory process under the provisions of the Land Acquisition (Just Terms Compensation) Act 1991 for the purposes of the Roads Act 1993.

D J Lorschy Manager, Statutory Processes Roads and Traffic Authority of New South Wales

### **SCHEDULE**

The part of Lot 51 Deposited Plan 1009561 below a horizontal plane at 11.0 metres AHD.

(RTA Papers FPP 3M2430)

### **ROADS ACT 1993**

### LAND ACQUISITION (JUST TERMS COMPENSATION) ACT 1991

Notice of Compulsory Acquisition of Land at Artarmon in the Willoughby City Council area.

THE Roads and Traffic Authority of New South Wales by its delegate declares, with the approval of Her Excellency the Governor, that the land described in the Schedule below is acquired by compulsory process under the provisions of the Land Acquisition (Just Terms Compensation) Act 1991 for the purposes of the Roads Act 1993.

D J Lorschy Manager, Statutory Processes Roads and Traffic Authority of New South Wales

### **SCHEDULE**

ALL that piece or parcel of Crown land situated in the Willoughby City Council area, Parish of Willoughby and County of Cumberland, shown as Lot 51 Deposited Plan 1050018, being part of the land in Reserve 31309 from Sale for Public Recreation notified in Government Gazette of 11 August 1900 on page 6294.

(RTA Papers FPP 3M1947; RO 490.11059)

#### **ROADS ACT 1993**

### LAND ACQUISITION (JUST TERMS COMPENSATION) ACT 1991

Notice of Compulsory Acquisition of Land at Shortland in the Newcastle City Council area

THE Roads and Traffic Authority of New South Wales by its delegate declares, with the approval of Her Excellency the Governor, that the land described in the Schedule below is acquired by compulsory process under the provisions of the Land Acquisition (Just Terms Compensation) Act 1991 for the purposes of the Roads Act 1993.

D J Lorschy Manager, Statutory Processes Roads and Traffic Authority of New South Wales

### **SCHEDULE**

ALL those pieces or parcels of land situated in the Newcastle City Council area, Parish of Newcastle and County of Northumberland, shown as Lots 5, 7 and 8 Deposited Plan 1043133, being parts of the land in Certificate of Title 12/594894;

excluding from the compulsory acquisition of Lot 5: the easement for water supply pipeline 7.62 wide and variable width created by Transfer E77669 and shown designated (Q) on sheet 2 of Deposited Plan 1043133; and

the easement for transmission line 91.44 wide and variable width created by Conveyance No. 33 Book 3126 and shown designated (K) on sheet 2 of Deposited Plan 1043133; and

excluding from the compulsory acquisition of Lots 5 and 8; the easements for railway purposes (transmission lines) 20.115 wide and 10.06 wide and variable width created by Notices of Resumption Nos. D449105 and F335450 respectively and shown designated (H) and (J) respectively on sheet 2 of Deposited Plan 1043133; and

the right of carriageway variable width created by Deposited Plan 504894 and shown designated (M) on sheet 2 of Deposited Plan 1043133.

The land is said to be in the possession of Newcastle City Council.

(RTA Papers 23/325.1472)

## **ROADS ACT 1993**

# Notice under Clause 17 of the Road Transport (Mass, Loading and Access)

# **Regulation 1996**

Campbelltown City Council, in pursuance of Division 2 of Part 3 of the *Road Transport (Mass, Loading and Access) Regulation 1996*, by this Notice, specify the routes and areas on or in which B-Doubles may be used subject to any requirements or conditions set out in the Schedule.

Paul Tosi 22 May 2003 General Manager

Campbelltown City Council

(by delegation from the Minister for Roads)

#### 1. Citation

This Notice may be cited as the Campbelltown City Council B-Doubles Notice No. 2/2003.

# 2. Commencement

This Notice takes effect from the date of Gazettal.

#### 3. Effect

This Notice remains in force until 1 July 2005, unless it is amended or repealed earlier.

# 4. Application

This Notice applies to B-Doubles which comply with Schedule 1 to the Road Transport (Mass, Loading and Access) Regulation 1996 and Schedule 4 to the Road Transport (Vehicle Registration) Regulation 1998.

#### 5. Routes

# **B-Double routes within Campbelltown City Council**

# 19 metre -Double Routes where the mass exceeds 50 tonnes within Campbelltown City Council

Type	Road	Starting Point	Finishing Point
19	Gilchrist Drive, Ambarvale	Narellan Road	Therry Road

# Roads Act 1993

# Notice under Clause 17 of the Road Transport (Mass, Loading and Access) Regulation, 1996

Queanbeyan City Council, in pursuance of Division 2 of Part 3 of the *Road Transport* (Mass, Loading and Access) Regulation 1996, by this Notice, specify the routes and areas on or in which B-Doubles may be used subject to any requirements or conditions set out in the Schedule.

Hugh A Percy General Manager Queanbeyan City Council (by delegation from the Minister for Roads)

# **Schedule**

## 1. Citation

This Notice may be cited as the Queanbeyan City Council B-Doubles Notice No 1/2003.

# 2. Commencement

This Notice takes effect from the date of gazettal.

# 3. Effect

This Notice remains in force until 31 December 2008 unless it is amended or repealed earlier.

# 4. Application

4.1 This Notice applies to B-Doubles which comply with Schedule 1 to the Road Transport (Mass, Loading and Access) regulation 1996 and Schedule 4 to the Road Transport (Vehicle Registration) Regulation 1998.

# 5. Routes

**B-Double routes within the Oueanbeyan City Council** 

Туре	Rd No	Road Name	Starting point	Finishing point	Conditions
25	000	Thurralilly St, Queanbeyan	Bungendore Rd (MR51)	Faunce St	
25	000	Faunce St, Queanbeyan	Thurralilly St	Aurora Ave	
25	000	Aurora Ave, Queanbeyan	Yass Rd (MR52)	Faunce St	

# Roads Act 1993

# Notice under Clause 17 of the Road Transport (Mass, Loading and Access) Regulation, 1996

Queanbeyan City Council, in pursuance of Division 2 of Part 3 of the *Road Transport (Mass, Loading and Access) Regulation 1996*, by this Notice, specify the routes and areas on or in which B-Doubles may be used subject to any requirements or conditions set out in the Schedule.

Hugh A Percy	
General Manager	
Queanbeyan City Council	
(by delegation from the Minister for Roads)	

# **Schedule**

#### 1. Citation

This Notice may be cited as the Queanbeyan City Council 19 Metre B-Double Notice No 1/2003.

#### 2. Commencement

This Notice takes effect from the date of gazettal.

#### 3. Effect

This Notice remains in force until 31 December 2008 unless it is amended or repealed earlier.

#### 4. Application

This Notice applies to those 19 metre B-Doubles whose gross weight exceeds 50 tonnes and which comply with Schedule 1 to the Road Transport (Mass, Loading and Access) regulation 1996 and Schedule 4 to the Road Transport (Vehicle Registration) Regulation 1998.

# 5. Routes

19 metre B-Double routes where gross weight exceeds 50 tonnes within the Queanbeyan City Council

Туре	Rd No	Road Name	Starting point	Finishing point	Conditions
19	000	Crawford St, Queanbeyan	Monaro St (MR51)	Morisset St	Travel permitted only during the following hours:  Mon-Wed: midnight to 8 a.m. and 6 p.m. to- midnight Thurs: midnight to 8 a.m. and 10 pm. to midnight Fri-Sat: midnight to 8 a.m. and 7 pm. to midnight Sun: midnight to 8 a.m. and midday to midnight
19	000	Morisset St, Queanbeyan	Crawford St	Collett St	Travel permitted only during the following hours:  Mon-Wed: midnight to 8 a.m. and 6 p.m. to- midnight Thurs: midnight to 8 a.m. and 10 pm. to midnight Fri-Sat: midnight to 8 a.m. and 7 pm. to midnight Sun: midnight to 8 a.m. and midday to midnight

# **Other Notices**

#### **ABORIGINAL LAND RIGHTS ACT 1983**

Notification of the Constitution of a Regional Aboriginal Land Council Area

PURSUANT to the power vested in me by section 85 (1) of the Aboriginal Land Rights Act 1983, I hereby constitute the area described in text below as the Central Coast Regional Aboriginal Land Council Area.

> The Hon. ANDREW REFESHAUGE, M.P., Minister for Aboriginal Affairs

# CENTRAL COAST REGIONAL ABORIGINAL LAND COUNCILAREA

Commencing at the junction of the generally northern boundary of the County of Fitzroy with the shore of the South Pacific Ocean: and bounded thence by that boundary, the generally western and part of the generally southern boundaries of that parish generally westerly, generally southerly and easterly to The Coast Range; by that range generally southerly to the generally southern boundary of the Parish of Waihou; by part of that boundary generally westerly, part of the generally north eastern and the generally southern boundaries of the Parish of Tallawudjah generally south easterly and generally westerly, part of the generally eastern boundary of the Parish of Towallum generally southerly, part of the generally northeastern and the generally western boundary of the Parish of Gundar generally northwesterly and generally southerly, the generally western boundaries of the Parishes of Ucombe and Stewart generally southerly, part of the generally southeastern boundaries of Counties of Fitzroy and Clarke generally south-westerly to the Apsley River; by that river and Tia River upwards to the generally northern boundary of the Parish of Shelving, County of Vernon; by that boundary and the generally eastern boundary of that parish generally easterly and generally southerly, part of the generally north-western boundary of the County of Hawes generally south-westerly, the generally northern and the generally eastern boundaries of the Parish of Parkes generally easterly and generally southerly to the Barnard River; by that river upwards to the generally eastern boundary of the Parish of Schofield; by that boundary generally southerly, part of the generally western boundary of the County of Hawes generally southerly, the generally western boundary of the County of Gloucester generally southerly, the generally northwestern and part of the generally south-western boundaries of the Parish of Boonabilla, County of Durham generally southwesterly and generally south-easterly, the generally western, the generally southern and part of the generally eastern boundaries of the Parish of Carrow generally southerly, generally easterly and northerly, the generally northeastern and the generally eastern boundaries of the Parish of Glendon generally south-easterly and generally southerly, part of the generally northern and the generally eastern boundaries of the Parish of Tangorin and part of the generally western, the generally southern and part of the generally eastern boundaries of the Parish of Tyraman generally easterly, generally southerly, generally easterly and generally northerly to Paterson River; by that river downwards to the western boundary of the Parish of Barford; by that boundary northerly, the generally northern and part of the generally eastern boundaries of that parish generally easterly and generally southerly and part of the generally northern boundary of the Parish of Uffington generally easterly to Clarence Town Road; by that road generally southerly to the western prolongation of the generally northern boundary of the Parish of Wilmot, County of Gloucester; by that prolongation and part of that boundary easterly to the road from Clarence Town to Limeburners Creek; by that road southeasterly and generally easterly, Bucketts Way generally southwesterly and Pacific Highway generally easterly to the left bank of Karuah River; by that bank downwards to the northern shore of Port Stephens; by that shore generally southeasterly and the right bank of Myall River upwards to the bridge crossing Myall River from Tea Gardens to Hawks Nest; by that bridge north-easterly to the western boundary of Lot 1, D.P. 546852; by part of that boundary, the northern boundary of that lot and its prolongation northerly and easterly to Kingfisher Ave; by that avenue easterly, Mungo Brush Road southerly, Sanderling Avenue and its prolongation easterly to the shore of the South Pacific Ocean; by that shore generally northeasterly to the point of commencement.

#### **ABORIGINAL LAND RIGHTS ACT 1983**

Notification of the Constitution of a Regional Aboriginal Land Council Area

PURSUANT to the power vested in me by section 85 (1) of the Aboriginal Land Rights Act 1983, I hereby constitute the area described in text below as the Sydney and Newcastle Regional Aboriginal Land Council Area.

> The Hon. ANDREW REFESHAUGE, M.P., Minister for Aboriginal Affairs

# SYDNEYAND NEWCASTLE REGIONALABORIGINAL LAND COUNCILAREA

Commencing at the junction of the generally northern boundary of the City of Wollongong with the shore of the South Pacific Ocean; and bounded thence by part of that boundary generally westerly to the Illawarra Railway; by that railway generally northerly to Georges River; by that river and Salt Pan Creek upward to the East Hills Railway; by that railway westerly to Davies Road; by that road generally north-westerly, Fairford Road northerly, Canterbury Road north-easterly, Warren Avenue northwesterly, the south-western prolongation of Homedale Road and that road north-easterly, Stacey Street South and Stacey Street North generally northerly, Hume Highway generally south-westerly, Joseph Street northerly, Bridge Street and its prolongation north-westerly, Olympic Drive generally north-westerly, Boorea Street north-westerly, Percy Street north-easterly, Parramatta Road, north-westerly, Silverwater Road generally northerly, Victoria Road generally westerly, James Ruse Drive generally northerly and northwesterly to Darling Mills Creek; by that creek and Excelsior Creek upwards to the southwestern prolongation of Highs Road; by that prolongation and road north-easterly, Castle Hill Road westerly, David Road generally northerly, New Line Road generally north-westerly, Hastings Road southwesterly, Old Northern Road generally northerly to the Vehicular Ferry Crossing at Wisemans Ferry; by that

crossing north-easterly to the Hawkesbury River; by that river, Colo River and Wollembi Creek upwards to the generally northern boundary of the Parish of Wollembi, County of Hunter; by that boundary generally easterly, the generally south-western boundary of the Parish of Weeney generally north-westerly, the generally southern boundary of the Parish of Putty generally easterly to Macdonald River; by that river upwards to the generally southern boundary of the Parish of Burton, County of Northumberland; by that boundary and the generally southern boundary of the Parish of Werong generally easterly, the generally western boundary of the Parish of Yango generally northerly Wollombi Brook; by that brook downwards to the generally southern boundary of the Parish of Broke; by that boundary and the generally southeastern boundary of that parish generally easterly and generally northeasterly, the generally south-eastern and the generally eastern boundaries of the Parish of Ovingham generally northeasterly and generally northerly and part of the northern boundary of the Parish of Rothbury easterly to Black Creek; by that creek and Hunter River, downwards to the generally eastern boundary of the Parish of Marwood, County of Durham; by that boundary generally northerly, part of the generally southern boundary of the Parish of Tangorin generally easterly, part of the generally western and the generally southern and part of the generally eastern boundaries of the Parish of Tyraman generally southerly, generally easterly and generally northerly to Paterson River, aforesaid, by that river downwards to the western boundary of the Parish of Barford; by that boundary northerly and the generally northern boundary of that parish generally easterly, and part of the generally northern boundary of the Parish of Uffington generally easterly to Clarence Town Road; by that road generally southerly to the western prolongation of the generally northern boundary of the Parish of Wilmot, County of Gloucester; by that prolongation and part of that boundary easterly to the road from Clarence Town to Limeburners Creek; by that road southeasterly and generally easterly, Bucketts Way generally southwesterly and Pacific Highway generally easterly to the left bank of Karuah River; by that bank downwards to the northern shore of Port Stephens; by that shore generally southeasterly and the right bank of Myall River upwards to the bridge crossing Myall River from Tea Gardens to Hawks Nest; by that bridge north-easterly to the western boundary of Lot 1, D.P. 546852; by part of that boundary, the northern boundary of that lot and its prolongation northerly and easterly to Kingfisher Ave; by that avenue easterly, Mungo Brush Road southerly, Sanderling Avenue and its prolongation easterly to the shore of the South Pacific Ocean, and by that shore generally south-westerly to the point of commencement.

#### **CHARITABLE TRUSTS ACT 1993**

Order under section 12 proposed Cy-Pres Scheme relating to the Kelso King Endowment Fund

ON 12 March 1924, a declaration of trust created the Kelso King Endowment Fund ('the Trust'). The Trust was created to provide financial assistance to members and families of the staff (including former staff members of at least ten years' service) of Mercantile Mutual Insurance Company Limited, now known as ING Australia.

Following a restructure, ING Australia Pty Ltd has ceased to be the primary employer of the Group's employees, who

are currently employed either by ING Corporate Services Pty Ltd, ING Administration Pty Ltd, or QBE Mercantile Mutual Ltd, and therefore no current employees of the ING Group are eligible to benefit from the Trust. The Trustees have requested that the class of beneficiaries of the Kelso King Endowment Fund be changed to extend to staff members (including former staff members of at least ten years' service) of the companies associated with the ING Group, and their families. The Trustees have also asked that the means of nominating the Trustees be changed.

I have formed the view that the Kelso King Endowment Fund is a Trust for charitable purposes, and have approved a recommendation that the Attorney General establish a cypres scheme pursuant to section 12(1)(a) of the *Charitable Trusts Act* 1993. The scheme is to allow the class of beneficiaries to be changed to extend to staff members (including former staff members of at least ten years' service) of the abovementioned companies associated with the ING Group, and their families. I have also approved the application for amendment of the Trust Deed.

Therefore, pursuant to section 12 of the *Charitable Trusts Act* 1993, I hereby order that the class of beneficiaries of the Kelso King Endowment Fund be changed to extend to staff members (including former staff members of at least ten years' service) of the abovementioned companies associated with the ING Group and their families, and that the provisions in the Trust Deed with regard to nominating Trustees be changed, such order to take effect 21 days after its publication in the Government Gazette, in accordance with section 16(2) of the *Charitable Trusts Act* 1993.

Date of Order 21 May 2003.

M. G. SEXTON, SC, Solicitor General under delegation from the Attorney General

#### **ASSOCIATIONS INCORPORATATION ACT 1984**

Transfer of Incorporation Pursuant to Section 47 (4)(a)

TAKE NOTICE that the company "Riverina Healing Home Limited" formerly registered under the provisions of the Corporations Act 2001 is now incorporated under the Associations Incorporation Act 1984 as "Shalom Healing Home Inc" effective 27 May 2003.

R. DONNELLY, Delegate of the Director-General Department of Fair Trading

#### **ASSOCIATIONS INCORPORATION ACT 1984**

Transfer of Incorporation Pursuant to Section 48(4)(a)

TAKE NOTICE that the "Society of Mountain Artists Cooperative Ltd", formerly registered under the provisions of the Co-operatives Act 1992, is now incorporated under the Associations Incorporation Act 1984 as "Society of Mountain Artists Incorporated" effective 27 May 2003 and has been removed from the Register of Co-operatives as of that date.

R. DONNELLY, Delegate of Commissioner Office of Fair Trading

#### **CHARITABLE TRUSTS ACT 1993**

Order under section 12 Variation to Cy-Pres Scheme Relating to the YMCA of Sydney

On 17 October 1997, an Order under section 12 of the Charitable Trusts Act 1993 was published in NSW Government Gazette No. 112. The Order referred to a fundraising campaign conducted by the YMCA of Sydney for the specific purpose of the construction of a leisure center at Pymble. The YMCA subsequently decided not to proceed with the project, and a cy pres scheme was established to enable a specific amount to be allocated for the purchase of gymnastic equipment for the St Ives YMCA.

Further funds have augmented the original amount donated to the specified fund which is, consequently, the basis of an application for the variation of the existing scheme.

I have approved a recommendation that the Attorney General vary the existing cy-pres scheme pursuant to section 17(2) of the Charitable Trusts Act 1993. The variation is to apply the money to the St Ives YMCA for the purchase of gymnastic equipment.

Therefore, pursuant to section 12 of the Charitable Trusts Act 1993, I hereby order that the cy pres scheme presently in effect be varied to apply the money to the St Ives YMCA for the purchase of gymnastic equipment, such Order to take effect 21 days after its publication in the Government Gazette, in accordance with section 16(2) of the Charitable Trusts Act 1993.

Date of Order 22 May 2003.

M. G. SEXTON, SC, Solicitor General, under delegation from the Attorney General

# **CHARITABLE TRUSTS ACT 1993**

Order under section 12 proposed Cy-Pres Scheme relating to the estate of the late Owen Arthur Crooks

OWEN ARTHUR CROOKS in his Will dated 12 February 1991, directed that a one-eleventh share of the residue of his estate be given to:

'The Trustees for the time being of the Fair Havens Fund for the purposes of establishing or assisting in the maintenance of a nursing home for Christian Scientists in NSW'.

The Fair Havens Fund was established to receive donations towards the establishment and support of homes for aged Christian Scientists. The Fair Havens Association for Christian Scientists Incorporated ('the Fair Havens Association') came into existence when the Fair Havens Fund separated from the NSW Nursing Service and Welfare Association for Christian Scientists in 1982. It incorporated in 1994 and became known as the Fair Havens Association for Christian Scientists. This body operates the Fair Havens Retirement Village which, for religious and legislative reasons, has not established and has no intention of establishing or maintaining a nursing home for Christian Scientists in NSW. Similarly, the NSW Nursing Services for Christian Scientists Limited, which provides funds for nurses trained under Christian Science teachings to provide specific services (known as 'benevolence'), has no intention of establishing or assisting in the maintenance of a nursing home.

I have formed the view that the gift to the Fair Havens Fund in the testator's Will is a gift for charitable purposes and have approved a recommendation that the Attorney General establish a cy-pres scheme pursuant to section 12(1)(a) of the *Charitable Trusts Act* 1993. The scheme is to apply the money for the benefit of the NSW Nursing Services for Christian Scientists Limited for the provision of nursing services to Christian Scientists aged 55 years and over.

Therefore, pursuant to section 12 of the *Charitable Trusts Act* 1993, I hereby order that the gift to the Fair Havens Fund be amended cy-pres to give it effect for the benefit of the NSW Nursing Services for Christian Scientists Limited in accordance with the terms of the testator's Will, such order to take effect 21 days after its publication in the Government Gazette, in accordance with section 16(2) of the *Charitable Trusts Act* 1993.

Date of Order 21 May 2003.

M. G. SEXTON, SC, Solicitor General under delegation from the Attorney General

#### **CHARITABLE TRUSTS ACT 1993**

Order under section 12 proposed Cy-Pres Scheme relating to the George Munster Award

FOLLOWING George Munster's death in 1984, his widow, daughter and friends decided to commemorate his life and his contribution to journalism by instituting an annual journalism award known as the 'George Munster Award'. A trust was established to administer the award, which has been made annually since 1986.

The purpose of the current Trust is to encourage specific qualities of journalism, namely independence, integrity, accuracy and lucidity. However, the Trust Deed limits the possible beneficiary of the Trust to 'freelance journalist', as defined. Given changes to work practices since the establishment of the Trust, this restriction no longer provides a suitable and effective method of using the Trust Fund having regard to the intention of the Trust.

I have formed the view that the George Munster Award is a Trust for charitable purposes, and have approved a recommendation that the Attorney General establish a cypres scheme pursuant to section 12(1)(a) of the *Charitable Trusts Act* 1993. The scheme is to amend the Trust Deed to open entry to the award to all journalists and not solely 'freelance journalists'. The purpose of the Award will remain that of encouraging the qualities of independence, integrity, accuracy and lucidity in journalism.

Therefore, pursuant to section 12 of the *Charitable Trusts Act* 1993, I hereby order that the Trust Deed established to administer the George Munster Award be varied to permit the award to be applied to all journalists and not solely to 'freelance journalists', such order to take effect 21 days after its publication in the Government Gazette, in accordance with section 16(2) of the *Charitable Trusts Act* 1993.

Date of Order 21 May 2003.

M. G. SEXTON, SC, Solicitor General under delegation from the Attorney General

#### **ENVIRONMENT PROTECTION AUTHORITY**

Declaration of remediation site

Section 21 of the Contaminated Land Management Act 1997

Declaration Number 21031

THE Environment Protection Authority (EPA) declares the following land to be a remediation site under the Contaminated Land Management Act 1997 ("the Act"):

#### 1. Land to which this declaration applies ("the site")

Lot B DP363443 Lot C DP380252 Lot D DP380252

known as Australian Chemical Refiners (ACR), 85-107 Alfred Road, Chipping Norton.

# 2. Nature of the substances causing the contamination

Contaminants, in soil and groundwater, include total petroleum hydrocarbons (C6 to C36 range and including benzene, toluene, ethyl benzene and xylene), and a range of volatile chlorinated hydrocarbons including carbon tetrachloride, chloroform, tetrachloroethane and its degradation products, trichloroethene and its degradation products, polycyclic aromatic hydrocarbons (PAHs), heavy metals and total phenolics.

#### 3. Nature of harm that the substances may cause

The EPA has determined that the land to which this declaration applies is contaminated in such a way as to present a significant risk of harm because:

- Dissolved phase and separate phase hydrocarbon contamination has degraded the quality of the groundwater at the site;
- The concentrations of benzene in groundwater, a known human carcinogen, exceed the applicable criteria for the protection of human health;
- Volatile chlorinated hydrocarbons in particular trichloroethane, trichloroethene, and dichloroethene are present in groundwater in concentrations significantly exceeding recognised water quality guideline values and these compounds may degrade to vinyl chloride, a known human carcinogen; and
- There is a potential for off site migration of petroleum and chlorinated hydrocarbons contamination through groundwater flow.
- The contaminated groundwater has the potential to impact on the adjacent residential land resulting in the increase of risk to human health and is expected to ultimately discharge into the near-by Lake Moore wetland system and can potentially impact on the wetland system.

#### 4. Further action under the Act

The making of this declaration does not prevent the carrying out of a voluntary remediation of the site and any person may submit a voluntary remediation proposal for the site to the EPA. If the proposal satisfies the requirements of s.26 of the Act, the EPA may agree not to issue a remediation order to the person or persons bringing the proposal.

#### 5. Submissions invited

The EPA advises that the public may make written submissions to the EPA on:

Whether the EPA should issue a remediation order in relation to the site or

Any other matter concerning the site.

Submissions should be made in writing to:

A/Director Contaminated Sites Environment Protection Authority PO Box A290 SYDNEY SOUTH NSW 1232

or faxed to: 02 9995 5999 by not later than 20 June 2003.

> CAROLYN STRANGE, A/Director Contaminated Sites Environment Protection Authority (by delegation)

Date: 30 May 2003.

#### NOTE:

#### Remediation order may follow

If remediation of the site or part of the site is required, the EPA may issue a remediation order under Section 23 of the Act.

#### Variation/Revocation

This declaration remains in force until it is otherwise varied or revoked. A declaration may only be revoked when the EPA does not have reasonable grounds to believe that land is contaminated in such as way as to present a significant risk of harm (Section 44 of the Act).

# Information recorded by the EPA

Section 58 of the Act requires the EPA to maintain a public record. A copy of this remediation declaration will be included in the public record.

#### Information recorded by councils

Section 59 of the Act requires the EPA to give a copy of this declaration to the relevant local council. The council is then required to note on its planning certificate issued pursuant to Section 149 (2) of the Environmental Planning and Assessment Act that the land is currently within a declaration area. The EPA is required to notify council as soon as practicable when the declaration is no longer in force and the notation on the s.149 (2) certificate can be removed.

# FIRE BRIGADES ACT 1989

Order under Section 5 (2)

I, PROFESSOR MARIE BASHIR, A.C., Governor of the State of New South Wales, with the advice of the Executive Council and in pursuance of section 5 (2) of the Fire Brigades Act 1989, do, by this my Order, vary the Order published in *Government Gazette* No. 26 of 19 March 1993 (Forbes) and reconstitute the Fire District as per the following Schedule and declare that the provisions of the Fire Brigades Act shall apply to the area described in the Schedule.

Signed at Sydney, this fourteenth day of May 2003.

By Her Excellency's Command,

TONY KELLY, M.L.C., Minister for Emergency Services

#### **SCHEDULE**

In this schedule, a reference to a local government area is a reference to that area with boundaries as at the date of publication of the Order in the Gazette.

#### **Forbes Fire District**

Comprising the existing Fire District in the Shire of Forbes with additions and deletions as delineated on Map No. 294/03/1 kept in the office of the NSW Fire Brigades.

#### **GEOGRAPHICAL NAMES ACT 1966**

Notice of Assignment of Geographical Names and Boundaries for Localities in Great Lakes Council Area

Notice of Assignment of Cultural Features

Notice of Name Discontinued

PURSUANT to the provisions of section 10 of the Geographical Names Act 1966, the Geographical Names Board has this day assigned the names and boundaries of the following localities in Great Lakes Council area, to be used as the address, as shown on map GNB3767:

Allworth, Blueys Beach, Bombah Point, Boolambayte, Boomerang Beach, Booral, Booti Booti, Bulahdelah, Bundabah, Bungwahl, Bunyah, Carrington, Coolongolook, Coomba Bay, Coomba Park, Crawford River, Darawank, Elizabeth Beach, Failford, Forster, Girvan, Green Point, Hawks Nest, Karuah, Limeburners Creek, Markwell, Mayers Flat, Minimbah, Monkerai, Mungo Brush, Myall Lake, Nabiac, Nerong, Nooroo, North Arm Cove, Pindimar, Sandbar, Seal Rocks, Shallow Bay, Smiths Lake, Stroud, Stroud Road, Tahlee, Tarbuck Bay, Tea Gardens, Terreel, The Branch, Tiona, Topi Topi, Tuncurry, Upper Karuah River, Upper Myall, Violet Hill, Wallingat, Wallis Lake, Wards River, Warranulla, Washpool, Weismantels, Whoota, Willina, Wootton and Yagon.

SUBSEQUENT to the determination of names and boundaries for localities within Great Lakes Council area, the following names are assigned or reassigned and designated or redesignated as follows:

**Town:** Bulahdelah, Forster, Hawks Nest, Tea Gardens, Tuncurry.

Village: Allworth, Booral, Boomerang Beach, Boolambayte, Blueys Beach, Bundabah, Bungwahl, Coolongolook, Coomba Park, Elizabeth Beach, Karuah, Nabiac, North Arm Cove, Seal Rocks, Stroud, Stroud Road, Tarbuck Bay, Green Point, Smiths Lake, Wards River, Wootton.

**Urban Place**: Forster Heights, Forster Keys, Limekilns, North Pindimar, Pipers Bay, Shearwater, South Pindimar.

Rural Place: Allworth Park, Brambles Green, Bullock Flat, Burraduc, Cellito, Cherry Tree, Clareval, Coomba, Double Wharf, Gnahpeang, Johnsons Creek, Kataway, Legges Camp, Limestone, Middle Camp, Monkey Jacket, Nerong Waterholes, Nugra, Red Gums, Red Hill, Rosenthal, Strangers Corner, Tamboy, Tattersalls, Telegherry, Tickerabil, Upper Bunyah, Upper Monkerai, Wallingat, Winda Woppa, Yarric.

The position and the extent for these features are recorded and shown within the Geographical Names Register of New South Wales. This information can be accessed through the Board's web site at www.gnb.nsw.gov.au.

PURSUANT to the provisions of section 14 of the Geographical Names Act 1966, the name Pacific Palms, designation Village, assigned 26 November 1982, is Discontinued.

The District, Pacific Palms, assigned 26 November 1982 remains unchanged in the Geographical Names Register.

WARWICK WATKINS, Chairperson

Geographical Names Board PO Box 143 Bathurst NSW 2795

### **GEOGRAPHICAL NAMES ACT 1966**

PURSUANT to the provisions of section 10 of the Geographical Names Act 1966, the Geographical Names Board has this day assigned the geographical names listed hereunder.

Assigned Name: Venus Tor Designation: Butte

L.G.A.: Blue Mountains City Council

Parish: Grose
County: Cook
L.P.I. Map: Mount Wilson
1:100,000 Map: Katoomba 8930
Reference: GNB 4932

Assigned Name: Gwandalan Lions Park

Designation: Reserve

L.G.A.: Wyong Shire Council

Parish: Wallarah
County: Northumberland
L.P.I. Map: Catherine Hill Bay
1:100,000 Map: Lake Macquarie 9231

Reference: GNB 4939

Assigned Name: Mahogany Creek Reserve

Designation: Reserve

L.G.A.: Shoalhaven City Council
Parish: Bunberra
County: Camden
L.P.I. Map: Berry
1:100,000 Map: Kiama 9028

Reference: GNB 4935 Assigned Name: Donnelly Creek

Designation: Gully L.G.A.: Hornsby Shire Council

Parish: South Colah
County: Cumberland
L.P.I. Map: Hornsby
1:100,000 Map: Sydney 9130
Reference: GNB 4941

Assigned Name: Jack Shanahan Park

Designation: Reserve

L.G.A.: Marrickville Council
Parish: Petersham
County: Cumberland
L.P.I. Map: Botany Bay
1:100,000 Map: Sydney 9130
Reference: GNG 4944

Assigned Name: Theresa Lane Park

Designation: Reserve

L.G.A.: Mudgee Shire Council

Parish: Guntawang
County: Phillip
L.P.I. Map: Gulgong
1:100,000 Map: Gulgong 8833
Reference: GNB 4943

Assigned Name: Bluey Frame Park

Designation: Reserve

L.G.A.: Cessnock City Council

Parish: Heddon
County: Northumberland
L.P.I. Map: Cessnock
1:100,000 Map: Cessnock 9132
Reference: GNB 4934

Assigned Name: Mount Druitt Rotary Park

Designation: Reserve

L.G.A.: Blacktown City Council

Parish: Rooty Hill
County: Cumberland
L.P.I. Map: Prospect
1:100,000 Map: Penrith 9030
Reference: GNB 4940

Assigned Name: Jim Rutherford Sportsground

Designation: Reserve

L.G.A.: Bombala Council
Parish: Burnima
County: Wellesley
L.P.I. Map: Cathcart
1:100,000 Map: Bombala 8724

1:100,000 Map: Bombala 8724 Reference: GNB 4938

The position and the extent for these features are recorded and shown within the Geographical Names Register of New South Wales. This information can be accessed through the Board's Web Site at www.gnb.nsw.gov.au

WARWICK WATKINS, Chairperson

Geographical Names Board PO Box 143 Bathurst NSW 2795

# **LOCAL GOVERNMENT ACT 1993**

#### ORDER

I, TONY KELLY MLC, Minister for Local Government, in pursuance of section 516 (1A) of the Local Government Act 1993, do by this Order determine that for the purpose of the definitions of "boarding house" and "lodging house" in that section the maximum tariffs that a boarding house or lodging house may charge tariff-paying occupants are:

- (a) Where full board and lodging is provided \$226 per week for single accommodation, or \$377 per week for family or shared accommodation,
- (b) Where less than full board and lodging is provided \$151 per week for single accommodation, or \$251 per week for family or shared accommodation.

Dated this 22nd day of May 2003.

The Hon. TONY KELLY, M.L.C., Minister for Local Government

### **LOTTERIES AND ART UNIONS ACT 1901**

#### **ORDER**

I, Grant McBride, Minister for Gaming and Racing, in pursuance of paragraph (b) of the definition of "prescribed event" in section 4D(1) of the Lotteries and Art Unions Act 1901, make the Order set forth hereunder.

Signed at Sydney, this 15th day of May, 2003.

GRANT MCBRIDE, M.P., Minister for Gaming and Racing The Lotteries and Art Unions (Sweeps and Calcuttas) Order 1994 is amended by inserting in alphabetical order in Part 8 of the Table to clause 2 the following matter:

Park Beach Proton Singles Park Beach Bowling Club Limited

#### **EXPLANATORY NOTE**

The objects of the Order are to specify the Park Beach Proton Singles conducted by the Park Beach Bowling Club Limited as an event in relation to which sweeps and calcuttas may be conducted in accordance with section 4D of the Lotteries and Art Unions Act 1901.

#### PARLIAMENTARY REMUNERATION ACT 1989

PURSUANT to section 11(2) of the Parliamentary Remuneration Act 1989, I direct that the date for completion by the Parliamentary Remuneration Tribunal of the 2003 Annual Determination of the additional entitlements of Members of the Parliament of New South Wales be extended to on or before 30 June 2003.

Dated 19 May 2003.

(Justice) F. L. WRIGHT, President, Industrial Relations Commission of New South Wales

#### PESTICIDES ACT 1999

Notice under Section 48 (4)

NOTICE is hereby given, pursuant to section 48 (4) of the Pesticides Act 1999, that I have granted an Aircraft (Pesticide Applicator) Licence, particulars of which are stated in the Schedule.

ALAN RITCHIE, Manager Dangerous Goods Environment Protection Authority by delegation

#### **SCHEDULE**

#### Aircraft (Pesticide Applicator) Licence

Name and address of

Date of Granting of Licence

Licensee

COMBINED AIRWORK 23 May 2003

PTY LTD HANGAR

34 GRIFFITH AERODROME

GRIFFITH NSW 2680

#### PIPELINES ACT 1967

Horsley Park to Plumpton Gas Pipeline Licence No. 3

Notification of Grant of Variation No.1 to Licence Area

IT is hereby notified that, pursuant to section 19 of the Pipelines Act 1967 Her Excellency the Governor, with the advice of the Executive Council, has approved of a grant to AGL Gas Networks Ltd (ACN 003 004 322) of Variation No. 1 to Horsley Park to Plumpton Gas Pipeline, Pipeline Licence No. 3. The grant varies the Licence Area to include the lands specified in the Schedule.

#### **SCHEDULE**

The piece or parcel of land described as "Item 1" in the instrument annexed to Deposited Plan DP 1044968 lodged at the office of Land and Property Information NSW, Sydney.

Signed at Sydney, this 21st day of May, 2003.

FRANK SARTOR, M.P., Minister for Energy and Utilities

#### **PIPELINES ACT 1967**

Notification of Vesting of Easements

Horsley Park to Plumpton Gas Pipeline - Licence No. 3

HER Excellency the Governor with the advice of the Executive Council, pursuant to the provisions of sections 21 and 61 of the *Pipelines Act 1967*, hereby declares that the easements over the lands described in Schedule 1 are vested in AGL Gas Networks Ltd (ACN 003 004 322) for the purposes of and incidental to the construction and operation of a pipeline subject to the restrictions as to user set out in Schedule 2.

Signed at Sydney, this 21st day of May, 2003.

Professor MARIE BASHIR, AC, Governor

By Her Excellency's Command

FRANK SARTOR, M.P., Minister for Energy and Utilities

#### SCHEDULE 1

Lands affected by Easements for Pipeline Licence No. 3

The pieces or parcels of land described as "Item 1" in the instrument annexed to Deposited Plan DP 1044968 lodged at the office of Land and Property Information NSW, Sydney.

#### SCHEDULE 2

#### Restrictions as to User

Without affecting the generality of any requirement imposed by the Pipelines Act or regulations thereunder, the owner or occupier of land over which there is an easement for pipeline must not within the easement, except with the prior consent in writing of the person in whom the easement is vested:

- (a) Excavate (including blasting), drill or dig.
- (b) Erect, place or permit to be erected or placed any building, structure (including fence posts), plant, apparatus or equipment, earthworks, utility services or other improvements whether permanent or temporary on, over or under the land.
- (c) Alter or disturb existing levels, contours or gradients.
- (d) Plant or cultivate any tree within 3 metres of the pipeline or any apparatus or works.
- (e) Place on or use any part of the land for the transport, carriage or support of any heavy object, vehicle or implement, which could in any way cause or be likely to cause damage to the pipeline.

(f) Undertake any other activity that represents a danger to the pipeline or is a danger to the operation of the pipeline or its apparatus or works including signs, vent pipes and cathodic protection systems including anode beds and electrolysis test points.

#### LOCAL GOVERNMENT ACT 1993

Referral of Proposal to transfer portions of the area of Yarrowlumla Shire to Yass Shire and Queanbeyan City Council, and dissolve the area of Yarrowlumla, to the Local Government Boundaries Commission

I, the Hon Tony Kelly MLC, Minister for Local Government, in pursuance of sections 218E(1) and 218F(1) of the Local Government Act 1993, have made and hereby refer a boundary alteration proposal to transfer portions of the Area of Yarrowlumla Shire to Yass Shire and Queanbeyan City Council, and dissolve the Area of Yarrowlumla, to the Local Government Boundaries Commission.

The boundary alteration proposal proposes to transfer the eastern portion of the Yarrowlumla local government area to the Queanbeyan local government area, the western portion of the Yarrowlumla local government area to the Yass local government area, and for the dissolution of the Yarrowlumla local government area, as described in the attached document titled 'Proposal to Transfer the Areas of Yarrowlumla Shire to Yass Shire and Queanbeyan City Council'.

I request the Local Government Boundaries Commission to examine and report on the proposal in accordance with the Act, having regard to the factors provided by section 263 (3) as follows:

- (a) the financial advantages or disadvantages (including the economies or diseconomies of scale) of any relevant proposal to the residents and ratepayers of the areas concerned,
- (b) the community of interest and geographic cohesion in the existing areas and in any proposed new area,
- (c) the existing historical and traditional values in the existing areas and the impact of change on them,
- (d) the attitude of the residents and ratepayers of the areas concerned,
- (e) the requirements of the area concerned in relation to elected representation for residents and ratepayers at the local level, the desirable and appropriate relationship between elected representatives and ratepayers and residents and such other matters as it considers relevant in relation to the past and future patterns of elected representation for that area,
- (e1) the impact of any relevant proposal on the ability of the councils of the areas concerned to provide adequate, equitable and appropriate services and facilities,
- (e2) the impact of any relevant proposal on the employment of the staff by the councils of the areas concerned,
- (e3) the impact of any relevant proposal on rural communities in the areas concerned,
- (e4) in the case of a proposal for the amalgamation of two or more areas, the desirability (or otherwise) of dividing the resulting area or areas into wards,
- (e5) in the case of a proposal for the amalgamation of two or more areas, the need to ensure that the opinions of each of the diverse communities of the resulting area or areas are effectively represented,
- (f) such other factors as it considers relevant to the provision of efficient and effective local government in the existing and proposed new areas.

The Local Government Boundaries Commission may not hold an inquiry on this proposal.

The Hon TONY KELLY, M.L.C., Minister for Local Government

Date: 27 May 2003.

# PROPOSAL TO TRANSFER THE AREAS OF YARROWLUMLA SHIRE TO YASS SHIRE AND QUEANBEYAN CITY COUNCIL

SCHEDULE A Area to be transferred from Yarrowlumla Shire to Yass Shire

Area about 1115.85 square kilometres. That area of Yarrowlumla Shire lying to the north-west and west of the Australian Capital Territory.

SCHEDULE B Area to be transferred from Yarrowlumla Shire to Queanbeyan City Council

Area about 1861.00 square kilometres. That area of Yarrowlumla Shire lying to the east of the Australian Capital Territory and the City of Queanbeyan.

SCHEDULE C Yass Shire (as altered)

Area about 4532.84 square kilometres: Commencing on the Yass River at the southeastern corner of Portion 53, Parish of Talagandra, County of Murray: and bounded thence by part of the generally southern boundary of that Parish generally westerly to the southern corner of Portion Part 215, Parish of Goorooyarroo; by the generally southwestern boundary of that portion generally north westerly to again the generally southern boundary of the Parish of Talagandra; by part of that boundary and the generally southern boundary of that parish and the Parish of Bedulluck generally westerly to the boundary between the State of New South Wales and the Australian Capital Territory; by that boundary generally south-westerly and generally southerly to the generally south-eastern boundary of the Parish of Cooleman, County of Cowley; by that boundary generally south-westerly to Gurrangorambla Range; by that range and Fiery Range generally north-westerly and generally northerly to the generally western boundary of the Parish of Cromwell, County of Buccleuch; by part of that boundary generally northerly, the generally south-eastern and the generally western boundaries of the Parish of Napier generally south-westerly and generally northerly, the generally western boundary of the Parishes of Weejasper and West Goodradigbee generally northerly to the Murrumbidgee River; by that river downwards to the generally western boundary of the Parish of Talmo, County of Harden; by part of that boundary generally northerly, the western, southern and eastern boundaries of Lot A, D.P. 358100 southerly, easterly and northerly, again the generally western boundary of the Parish of Talmo generally northerly to the north-western corner of Portion 96; by the southernmost western boundary of Portion 347, Parish of Bookham and the former generally western boundary of that Parish generally northerly to the road forming part of the western boundary of Portion 344; by that road, part of the generally western boundary of that Parish and part of the generally western boundary of the Parish of Mylora generally northerly to the north- western corner of Portion 201; by part of the northern boundary of that Portion easterly to its intersection with a line along the western boundary of Portion 189; by that line and that boundary, and part of the southern and the western boundaries of Portion 80, northerly, westerly and again northerly to Jugiong Creek; by that creek downwards to the generally western boundary of the Parish of Mylora; by part of that boundary northerly, the southern, the western and part of the northern boundaries of Lot 102, D.P. 753618 westerly, northerly and easterly, the generally western and generally northwestern boundaries of the Parish of Binalong generally northerly and generally north-

easterly the generally south-western and generally northern boundaries of the Parish of Eubindal generally north-westerly and generally easterly to the Boorowa River; by that river upwards to the south-western corner of Portion 99, Parish of Taunton, County of King; by the southern boundary of that portion and Portion 124 and a line along the eastern boundary of the said Portion 124 easterly and northerly to the south-western boundary of Portion 235; by part of that boundary and part of the northern boundary of that portion north-westerly and easterly to a line along the westernmost boundary of Portion 25; by boundaries of that portion northerly, easterly, southerly, again easterly and again southerly to the south-western corner of Portion 9; by the southern and part of the eastern boundary of that portion easterly and northerly to a line along the northern boundary of Portions 161, 133, 147 and 156; by that line easterly to a line along the eastern boundary of Portion 146; by that line northerly to the southern boundary of Portion 234; by boundaries of that portion westerly, northerly and easterly to the southernmost south-eastern corner of Portion 216; by the generally south-eastern boundary of that portion and Portion 213 generally north-easterly; by a line northeasterly to the southernmost corner of Portion 317, Parish of Olney; by the generally southern boundaries of that portion and Portions 150, 315, 314, 311 and 310 generally easterly to the western boundary of Portion 184; by part of that boundary and the southern boundary of that portion and a line along the western and southern boundary of Portion 202, southerly, easterly, again southerly and again easterly to the watershed dividing the tributaries of Pudman Creek from the headwaters of Kangiara and Crosby Creeks; by that watershed generally south-easterly to the westernmost corner of Portion 48, Parish of Crosby; by a line along the generally north-eastern boundary of Portions 287, 263, 262, 233 and 213, and a line along the generally northern boundary of Portions 260, 261, 252 and 92 generally south-easterly and generally easterly to the north-eastern corner of the said Portion 92; by the easternmost boundary of that portion, and the eastern boundary of Portions 50 and 68, southerly to the south-eastern corner of the said Portion 68; by a line southerly to the easternmost north-eastern corner of Portion 288; by a line along the easternmost eastern boundary of the said Portion 288 and the eastern boundary of Portions 290, 271 and 73 southerly to the Boorowa River; by that river upwards to the western boundary of Portion 123, Parish of Blakney; by a line along part of that boundary and the generally western boundary of Portion 13 generally southerly to the northern boundary of Portion 186, Parish of Bango; by part of that boundary and part of the eastern boundary of that portion easterly and southerly to Thieves Creek; by that creek downwards and Blakney Creek upwards to the north-eastern corner of Portion 32; by part of the eastern boundary of that portion and a line along the northern boundary of Portions 88, 46, 103 and 105 southerly and easterly to the north-eastern comer of the said Portion 105; by a line along the eastern boundary of that portion and Portion 59 southerly to the Mundoonen Range: by that range generally south-easterly to its intersection with a line along the northernmost northern boundary of Lot 4, D.P. 587632; by that line westerly to the northernmost north-eastern corner of that lot; by the northernmost eastern and the southernmost northern boundaries of that lot southerly and easterly to the said Mundoonen Range; by that range generally south-easterly to the southernmost corner of Portion 210, Parish of Mundoonen; by a line due east to the western boundary of Portion 190, Parish of Nelanglo, by a line along that boundary and the western boundary of Portions 175, 156 and 87 southerly to the south-western corner of the said Portion 87; by part of the southern boundary of that portion and the western boundary of Portion 66, easterly and southerly to the northern boundary of Portion 85; by part of that boundary, the western and part of the southern boundary of that portion westerly, southerly and easterly to the north-western corner of Portion 12; by the western

boundary of that portion and Portion 11 southerly to the Yass River; and by that river upwards to the point of commencement.

# SCHEDULE D City of Queanbeyan (as altered)

Area about 1913.49 square kilometres: Commencing at the confluence of Tinderry Creek and Queanbeyan River: and bounded thence by that river upwards to Ballinafad Creek; by that creek upwards to the western prolongation of the southern boundary of Portion 205, Parish of Bullongong, County of Murray; by that prolongation and boundary and part of the eastern boundary of that portion easterly and northerly to a point approximately 110 metres south of the north-eastern corner of that portion; by a line easterly to the western boundary of Portion 113; by part of that boundary generally southerly to the generally northern boundary of the Parish of Jindera; by part of that boundary generally easterly and the generally eastern boundaries of the Parishes of Ballallaba, Thurrallilly and Butmaroo generally northerly to the generally southern boundary of the Parish of Currandooly; by the Great Dividing Range generally northerly to the southern boundary of Portion 31, Parish of Fairy Meadow; by part of that boundary, the western and part of the northern boundaries of that portion westerly and northerly to the Great Dividing Range; again by that range generally north-westerly to the southern boundary of Portion 34; by part of that boundary and the southern boundary of Portion 196 westerly, part of the generally eastern boundary of Portion 52 generally northerly and part of the southern boundary of Portion 179 westerly to the generally eastern boundary of the Parish of Currandooly; by part of that boundary and part of the generally northern boundary of that parish generally northerly and westerly to Butmaroo Creek; by a line northwesterly to the intersection of the southern prolongation of the western boundary of Portion 15, Parish of Currawong, County of Argyle and the northern boundary of Portion 13, Parish of Lake George, County of Murray; by part of that boundary westerly to the northern prolongation of the westernmost eastern boundary of Portion 158, Parish of Bywong; by that prolongation and part of that boundary southerly to the eastern prolongation of the southernmost southern boundary of Portion 94, Parish of Purrorumba; by that prolongation westerly to the generally southern boundary of the parish; by part of that boundary generally westerly to Yass River; by that river upwards to the generally southern boundary of the Parish of Talagandra; by part of that boundary generally westerly to the southern corner of Portion Pt 215, Parish of Goorooyarroo; by the generally south-western boundary of that portion generally north-westerly to the generally southern boundary of the Parish of Talagandra; again by part of that boundary and the generally southern boundary of the Parish of Bedulluck generally westerly to the boundary between the State of New South Wales and the Australian Capital Territory; by that boundary generally south-easterly,---generally south-westerly and generally southerly to the source of a south-western branch of Gap Creek; by that branch of that creek, Gap Creek and Murrumbidgee River, aforesaid, downwards and Michelago Creek upwards to its source in the Tinderry Mountains; by a western tributary of Tinderry Creek and Tinderry Creek, aforesaid, downwards to the point of commencement

# **TENDERS**

# Department of Commerce SUPPLIES AND SERVICES FOR THE PUBLIC SERVICE

TENDERS for the undermentioned Period Contracts, Supplies and Services, required for the use of the Public Service, will be received by the Department of Commerce, Level 3, McKell Building, 2-24 Rawson Place, Sydney NSW 2000, until 9.30 am on the dates shown below:

9.30 am on the	dates shown below:			
	30 May 2003			
036/657	HIRE OF VEHICLES WITH DRIVERS. DOCUMENTS: \$110.00 PER SET			
	4 June 2003			
S03/00046 (909)	CLEANING GOVERNMENT OFFICES AT PENRITH. CATEGORY C. INSPECTION DATE & TIME: 09/05/2003 @ 11:00 AM SHARP. AREA: 2600 Appx. SQ. METERS. DOCUMENTS: \$27.50 PER SET			
0300086	BIOLOGICAL SAMPLES IDENTIFICATION SERVICES FOR NSW DLWC. DOCUMENTS: \$110.00 PER SET			
0203130	FACILITATION OF PAYMENT OF NSW GOVERNMENT 'BACK-TO-SCHOOLALLOWANCE'. DOCUMENTS: \$110.00 PER SET			
IT/2965	SCANNING AND INDEXING OF REGISTRATIONS OF DEATHS AND MARRIAGES. DOCUMENTS: $\$220.00\mathrm{PER}$ SET			
	5 June 2003			
IT 03/2968	PROVISION OF PORTABLE ELECTRONIC FINGERPRINTING DEVICES. DOCUMENTS: \$110.00 PER SET			
	11 June 2003			
034/904	INTRAVENOUS & IRRIGATING SOLUTIONS. DOCUMENTS: \$110.00 PER SET			
0300115	PHOTOGRAPHIC SERVICES. DOCUMENTS: \$110.00 PER SET			
0301156	RELOCATION OF VARIOUS SYDNEY BASED NSW POLICE OFFICE SITES. DOCUMENTS: \$110.00 PER SET			
	18 June 2003			
0300428	FOOTWEAR AND GLOVES. DOCUMENTS: \$110.00 PER SET			
S03/00064 (6047)	CLEANING CONTRACT BLIGH HOUSE. CATEGORY A. INSPECTION DATE & TIME: 02/06/2003 @ 10:00 AM SHARP. AREA: Approx.10852 SQ. METERS. DOCUMENTS: \$55.00 PER SET			
036/604	DISPOSAL OF MOTOR VEHICLES IN REGIONAL AREAS & HEAVY VEHICLES. DOCUMENTS: NO CHARGE			
16 July 2003				

# TENDER DOCUMENT FEE

Tender documents for inspection and purchase, and application forms for Expression of Interest are available at the address above. Where charges apply for tender documents, they are not refundable, cheques and credit cards (Bankcard, Mastercard and Visa) only are acceptable, payable to Department of Public Works and Services. NO CASH payments will be accepted. Documents can be Express Posted on request at an extra cost. Non attendance of mandatory site meetings will render tenders informal.

Further Information is available on the Internet (http://www.dpws.nsw.gov.au/tenders).

HAZMAT SUPPORT VEHICLES. DOCUMENTS: \$110.00 PER SET

0301029

# PRIVATE ADVERTISEMENTS

# **COUNCIL NOTICES**

#### LISMORE CITY COUNCIL

Roads Act 1993, Section 10

Notice of Dedication of Land as Public Road – Girards Hill in the Lismore City Council Area

THE Lismore City Council dedicates the land described in the Schedule below as public road under section 10 of the Roads Act 1993. P. O'SULLIVAN, General Manager, Lismore City Council, PO Box 23A, Lismore, NSW 2480.

# **SCHEDULE**

The parcel of land situated in the Lismore City Council areas shown as Lot 2, Deposited Plan 544201 at Girrards Hill, Parish of Lismore, County of Rous. The above lot comprises the whole of the land in the correspondingly number Certificate of Title. [0401]

#### LIVERPOOL CITY COUNCIL

Roads Act 1993, Section 10

NOTICE is hereby given that The Council of the City of Liverpool dedicates the lands described in the Schedule below as Public Road under Section 10 of the Roads Act 1993. GENERAL MANAGER, The Council of the City of Liverpool, Locked Bag 7064, Liverpool BC NSW 1871.

#### **SCHEDULE**

All that piece or parcel of land known as Lot 210 in DP 1022233 in The Council of the City of Liverpool, Parish of St Luke, County of Cumberland, and as described in Folio Identifier 210/1022233.

# PARRAMATTA CITY COUNCIL

Roads Act 1993

Dedication of Land as Public Road

NOTICE is hereby given that the Parramatta City Council in accordance with a resolution of Council on 28 April 2003, Minute No. 6743, dedicates the land described in the schedule below as public road under Section 10 of the Roads Act 1993. T. BARNES, General Manager, Parramatta City Council.

#### **SCHEDULE**

All that piece or parcel of land known as Jubilee Lane at Harris Park in the Parramatta City Council area, Parish of St John and County of Cumberland shown as Lot 35 in Deposited Plan 255.

#### SOUTH SYDNEY CITY COUNCIL

Roads Act 1993 Part 4, Division 1

Proposed Closure And Sale Of Part Of Oxley Lane, Centennial Park

PUBLIC notice is hereby given that South Sydney City Council has received a request for the closure and subsequent sale to an adjoining land owner of part of Oxley Lane adjacent to No. 48A and No. 50 Oxley Lane, Centennial Park.

Full particulars of the proposal are shown on Plan No. S6-280/210A which is available at Council's Administrative Offices at 280 Elizabeth Street, Surry Hills. Any objections to the abovementioned proposal may be lodged with Council in writing within thirty days of the date hereof. (Council Papers 2028206). MICHAEL WHITTAKER, General Manager.

#### SUTHERLAND SHIRE COUNCIL

Roads Act 1993, Roads (General) Regulation 1994

Renaming of Road – Resolution Drive Caringbah to Northumberland Road Caringbah

NOTICE is hereby given that Sutherland Shire Council, has pursuant to Division 2 of the Roads (General) Regulation, notified the proponents by way of advertisement and written correspondence, for a period not less than one (1) month, of the intention to rename Resolution Drive Caringbah to Northumberland Road Caringbah. Having received no objection after giving due consideration to all submissions, Council has resolved to proceed with the road naming effective from Friday 30th May 2003. J. W. RAYNER, General Manager, Sutherland Shire Council, PO Box 17, Sutherland.

#### PARRAMATTA CITY COUNCIL

Sale Of Land For Overdue Rates Section 713 Local Government Act 1993

NOTICE is hereby given to the persons named hereunder that the Council of the City Of Parramatta has resolved in pursuance of Sections 713 & 715 of the Local Government Act 1993 to sell the land described hereunder of which the persons named appear to be the owners or in which they appear to have an interest and on which the amount of rates stated as at the 19th December 2002 is due:

Owner(s) or person(s) having interest in the land	Description of subject land	Amount of rates and charges (including extra charges) overdue for more than five (5) years (\$)	Amount of all other rates and charges (including extra charges) payable and unpaid (\$)	Total (\$)
(a)	(b)	(c)	(d)	(e)
Miss Denise Margaret Pulis	Lots 6 & 19 SP 4079 known as 6/12 Early Street Parramatta	, 1,523.86	6,129.61	7,653.47
Mr Z Mulahmetovic	Lot 15 DP 19298 known as 8 King Street, Parramatta	275.93	6,984.26	7,260.19
Focavo Pty Ltd	Lot 5 DP 731156 known as 12A Strickland Road, Guildford	1,477.96	3,465.85	4,943.81

In default of payment to the Council of the amount stated in column (e) above and any other rates (including extra charges) becoming due and payable after publication of this notice, or an arrangement satisfactory to the Council for the payment of all such rates being entered into by the rateable person, before the time fixed for sale, the said land will be offered for sale by public auction by Raine & Horne Parramatta at the Parramatta Heritage Centre, 346A Church Street Parramatta on Wednesday, 3 September 2003 at 7:00 pm.

If any person claims an interest in the property, the subject of this Notice, they should forward to Mr R Wenzel of Council's Rates & Property Section (Phone 02-9806 5431) details of their claim for consideration by Council. Dated at Parramatta 19 May 2003. Terry Barnes, General Manager, Administration Building, 30 Darcy Street, Parramatta NSW 2150. Postal address: PO Box 32, Parramatta NSW 2124.

#### TWEED LISMORE RURAL LANDS PROTECTION BOARD

79 Conway Street, Lismore

Sale of Land for Overdue Rates

Rural Lands Protection Act 1998 Schedule 5

NOTICE is hereby given to the person named hereunder that the Tweed Lismore Rural Lands Protection Board has resolved in pursuance of Schedule 5 of the abovenamed Act to sell the land described hereunder, of which the person named is the owner, and on which the amount of rates stated in each case, as at 30 October is due:

Owner(s) or person(s) having interest in the land	Description of subject land	Amount of rates and charges (including extra charges) overdue for more than five (5) years (\$)	Amount of all other rates and charges (including extra charges) payable and unpaid (\$)	Total (\$)
(a)	(b)	(c)	(d)	(e)
Russell Preston	Lots 389 and 390 in DP 755687	960.99	715.71	1,676

In default of payment to the Board of the amount shown in column (e) and any other rates (including extra charges) becoming due and payable after publication of this notice, or of any arrangement, satisfactory to the Board for the payment of all such rates (including extra charges) being entered into by the owner, before the time fixed for sale, the said land will be sold by public auction by Ian Weir & Son Pty Limited at 74 Woodlark Street, Lismore on 5 September 2003 at 11.00 a.m. R. L. TIMBRELL, Administrative Officer.

#### **QUEANBEYAN CITY COUNCIL**

## SALE OF LAND FOR OVERDUE RATES

#### LOCAL GOVERNMENT ACT 1993

NOTICE is hereby given to the persons named hereunder that the Council of the City of Queanbeyan has resolved in pursuance of Section 713 of the Local Government Act 1993 to sell the land described hereunder (of which the persons named appear to be the owners or in which they appear to have an interest) and on which the amount of rates and charges stated in each as at 8th May 2003 is due:

Owner or person having an interest in the land	Description of the Land (Lot, Section Deposit Plan and Street address)	Amount of rates & charges overdue more than 5 years	Interest accrued on amount in Column (c)	rates &	Interest accrued on amount in column (e)	Total
(a)	(b)	(c)	(d)	(e)	(f)	(g)
F & SP Cleary ANZ Banking Group Ltd	3 Nimmitabel Place Qbyn. Lot 351 DP 249086	\$723.84	\$65.15	\$8,501.44	\$1,729.58	\$11,020.01
JM Galvin Westpac Banking Corporation	16 Malcolm Road Qbyn. Lot 50 DP 239927	\$1,541.25	\$138.71	\$7,045.14	\$1,006.20	\$9,731.30
DA & JA Sealey Permanent Trustee Company Ltd NSW Land & Housing Corporation	19 Malcolm Road Qbyn. Lot 37 DP 239927	\$4,995.78	\$833.91	\$8,176.88	\$713.76	\$14,720.33
KW Crane & MJ Walls National Bank of Australia Ltd	14 Fairmont Crescent Qbyn. Lot 74 DP 13887	\$373.13	\$33.58	\$7,419.06	\$449.18	\$8,274.95
R Paunoska National Bank of Australia Ltd	5 Kennedy Ave Jrba. Lot 90 DP 811146	\$4,360.91	\$1,100.89	\$8,895.21	\$1,539.31	\$15,896.32
DM Smith Police Department Employees Credit Union	5/28 Bungendore Rd Qbyn. Lot 5 SP 31618	\$196.64	\$17.70	\$5,269.41	\$150.39	\$5,634.14
JL Madden State Bank of NSW Ltd Home Purchase Assistance Authority	6/80 Collett St Qbyn. Lot 6 SP 21724	\$903.41	\$223.41	\$4,480.88	\$886.73	\$6,494.43
G & L Lasker National Bank of Australia Ltd	6 Taylor Place Qbyn. Lot 3 DP 826945	\$2,460.68	\$221.46	\$10,955.89	\$1,384.07	\$15,022.10
PJ & WR Zagorowski Westpac Banking Corporation	64 Emery Crescent Qbyn. Lot 193 DP 771021	\$867.25	\$78.05	\$7,551.32	\$1,249.85	\$9,746.47
KL & LC Lyons Bendigo Bank Ltd	54 Fergus Street Qbyn. Lot 7 DP 36504	\$1,275.70	\$114.81	\$7,001.39	\$830.91	\$9,222.81
CT Keough Westpac Banking Corporation	57/22 Mowatt St. Qbyn. Lot 57 SP 11207	\$1,531.29	\$137.81	\$4,783.10	\$1,638.09	\$8,090.29

Owner or person having an interest in the land	Description of the Land (Lot, Section Deposit Plan and Street address)	Amount of rates & charges overdue more than 5 years	Interest accrued on amount in Column (c)	rates &	Interest accrued on amount in column (e)	Total
(a)	(b)	(c)	(d)	(e)	(f)	(g)
CK Hawkins Defence Housing Authority ANZ Banking Group Ltd Masterton Homes Pty Ltd & LNH Nominees Pty Ltd Reliance Financial Services Pty Ltd	7 Patrick Brick Ct. Qbyn. Lot 11 DP 270063	\$1,653.52	\$148.81	\$6,268.90	\$1,945.67	\$10,016.90
CJ Conrick National Bank of Australia Ltd	11/34 Uriarra Road Qbyn. Lot 11 SP 4390	\$112.71	\$10.14	\$4,692.83	\$886.04	\$5,701.72
F Chabi Commonwealth Bank of Australia Ltd	165 Uriarra Road Qbyn. Lot 23 DP 568688	\$6,050.56	\$2,388.92	\$8,555.62	\$2,632.08	\$19,627.18
Kelvin Nominees P/L Westpac Banking Corporation	9 High Street Qbyn. Lot 11 DP 747172	\$6,225.26	\$1,130.62	\$7,902.30	\$4,905.15	\$20,163.33

Total \$169,362.28

In default of payment to the Council of the amount stated in column (g) above and any other rates (including extra charges) becoming due and payable after publication of this notice, or any arrangement satisfactory to the Council for payment of such rates being entered into by the rateable person before the time fixed for the sale, the said land will be offered for sale by Public Auction at Queanbeyan City Council Chambers, 253 Crawford Street, Queanbeyan on Saturday 13th September 2003 commencing at 10.00 am. HUGH A PERCY, General Manager.

[0405]

#### **ESTATE NOTICES**

NOTICE of intended distribution of estate.—Any person having any claim upon the estate of IRIS ADELAIDE HOWARD, late of Parkdale Nursing Home, Waverley, in the State of New South Wales, who died on 2nd March 2003, must send particulars of his/her claim to the Executor, Nola Grace O'Callaghan, c.o. Simpson & Co., Solicitors, 103A Anzac Parade, Kensington, within one (1) calendar month from publication of this notice. After that time the executor may distribute the assets of the estate having regard only to the claims of which at the time of distribution the executor has notice. Probate was granted in New South Wales on 15th May 2003. SIMPSON & CO., Solicitors, 103A Anzac Parade, Kensington NSW 2033, tel.: (02) 9662 4381.

NOTICE of intended distribution of estate.—Any person having any claim upon the estate of ALISON MARGERY HELPS, late of Wollstonecraft and formerly of Hillston, in the State of New South Wales, who died on 23rd August 2002, must send particulars of his/her claim to the Executors, James Gerard Helps, Richard Gerard Helps and Judith Ellen Mailler, three of the executors to whom probate was granted, Deacons, 1 Alfred Street, Sydney, within 30 days from publication of this notice. Roslyn Alison Patterson, the other executor nominated in the Will, renounced probate. After 30 days the estate may be conveyed and distributed having regard only to the claims of which at the time of conveyance or distribution the executors have notice. Probate was granted in New South Wales on 5th May 2003. DEACONS, 1 Alfred Street, Circular Quay, Sydney NSW 2000 (DX 368, Sydney), tel.: (02) 9330 8184. [0403]

# **COMPANY NOTICES**

NOTICE of final meeting of members and creditors.—CONFERENCE CUP (AUSTRALIA) PTY LIMITED A.C.N. 002 711 122.—Notice is hereby given that the final meeting of members and creditors of the abovenamed company will be held pursuant to section 509 of the Corporations Act, 2001, at the offices of Nationwide Tax & Professional Services, 1 Kempsey Street, Blacktown 2148 on Monday, 30th June 2003 at 10.00 a.m. for the purpose of laying before the meeting an account showing how the winding up has been conducted and the property of the company has been disposed of and giving any explanation thereof. Dated this 30th May 2003. DAVID J. DOBERER, Liquidator, Nationwide Tax & Professional Services, 1 Kempsey Street, Blacktown, NSW 2148, tel.: (02) 9672 3043.

NOTICE of meeting of members.—SEMPLE HOLDINGS PTY LIMITED (In Liquidation) A.C.N. 000 737 593.— Notice is hereby given that pursuant to section 509(2) of the Corporations Act, 1989, the final meeting of the above named company will be held at 1st Floor, 25 Bolton Street, Newcastle on 30th June 2003 for the purpose of laying before the meeting the liquidator's final account and report and giving explanation thereof. Dated this 27th May 2003. GARRICK JOHN SEMPLE. [0408]

### **OTHER NOTICES**

NOTICE of sale of land.—In the District Court of New South Wales. Plaint no. 175 of 2002. Judgment Creditor: Thomas Lawton. Judgment Debtors: Keith Blair and Margaret Blair trading as Stress Free Holidays. On 19th July 2003 at 11.00 am all the right title and interest (if any) of the judgment debtor in the land at 7 River Street, Chinderah, in the State of New South Wales, being lot 1 in Deposited Plan 851348 will be sold under a writ of execution (unless the writ is previously satisfied) by public auction at 110 Marine Parade, Kingscliff. Dated 20th May 2003. C. J. STEWART, Sheriff's Officer, Court House, Murwillumbah, NSW 2484.

Authorised to be printed R. J. MILLIGAN, Government Printer.

ISSN 0155-6320