

# Government Gazette

OF THE STATE OF NEW SOUTH WALES

### Number 41

Friday, 9 March 2007

Published under authority by Government Advertising

# LEGISLATION

# **Proclamations**



New South Wales

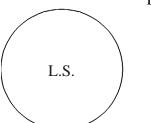
# **Proclamation**

under the

Crimes Amendment (Apprehended Violence) Act 2006 No 73

MARIE BASHIR, Governor

I, Professor Marie Bashir AC, CVO, Governor of the State of New South Wales, with the advice of the Executive Council, and in pursuance of section 2 of the *Crimes Amendment (Apprehended Violence) Act 2006*, do, by this my Proclamation, appoint 12 March 2007 as the day on which that Act (except Schedule 3.17) commences. Signed and sealed at Sydney, this 28th day of February 2007.



By Her Excellency's Command,

BOB DEBUS, M.P., Attorney General

GOD SAVE THE QUEEN!

### Explanatory note

The object of this Proclamation is to commence the *Crimes Amendment (Apprehended Violence) Act 2006* except for Schedule 3.17 which contains amendments to the *Victims Support and Rehabilitation Act 1996*. The amendments contained in Schedule 3.17 have been rendered unnecessary by amendments included in the *Victims Support and Rehabilitation Amendment Act 2006*.



New South Wales

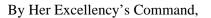
# **Proclamation**

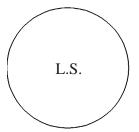
under the

Victims Support and Rehabilitation Amendment Act 2006 No 127

MARIE BASHIR, Governor.

I, Professor Marie Bashir AC, CVO, Governor of the State of New South Wales, with the advice of the Executive Council, and in pursuance of section 2 of the *Victims Support and Rehabilitation Amendment Act 2006*, do, by this my Proclamation, appoint 12 March 2007 as the day on which Schedule 3 to that Act commences. Signed and sealed at Sydney, this 28th day of February 2007.





BOB DEBUS, M.P., Attorney General

GOD SAVE THE QUEEN!

#### **Explanatory note**

The object of this Proclamation is to commence Schedule 3 to the Victims Support and Rehabilitation Amendment Act 2006 which contains amendments to the Victims Support and Rehabilitation Act 1996 that are consequential on the enactment of the Crimes Amendment (Apprehended Violence) Act 2006.

s07-070-06.p01



New South Wales

# Anglican Church of Australia (St Andrew's Coolah Community Cultural Centre Committee) Order 2007

under the

Anglican Church of Australia (Bodies Corporate) Act 1938

MARIE BASHIR, Governor

I, Professor Marie Bashir AC, CVO, Governor of the State of New South Wales, with the advice of the Executive Council, and in pursuance of section 4 of the *Anglican Church of Australia (Bodies Corporate) Act 1938*, make the following Order. Dated, this 7th day of March 2007.

By Her Excellency's Command,

BOB DEBUS, M.P., Attorney General

#### **Explanatory note**

Section 4 of the Anglican Church of Australia (Bodies Corporate) Act 1938 provides that persons who, for the time being, are members of an unincorporated body that is constituted by an ordinance of the Synod of a diocese for the purposes of managing, governing or controlling an institution or organisation of the Anglican Church of Australia, or of dealing with any church trust property, may be the subject of a declaration by an ordinance of the Synod that it is expedient to constitute them as a body corporate. Once the ordinance making the declaration is passed, the Governor may, by order published in the Gazette, declare the members of the unincorporated body to be a body corporate.

The object of this Order is to declare that the members of the St Andrew's Coolah Community Cultural Centre Committee are a body corporate known as "St Andrew's Coolah Community Cultural Centre Committee". The relevant ordinances are the *St Andrew's Coolah Community Cultural Centre Ordinance 2006* and the *St Andrew's Coolah Community Cultural Centre Committee Incorporation Ordinance 2006*.

This Order is made under section 4 of the Anglican Church of Australia (Bodies Corporate) Act 1938.

s07-073-22.p01

Clause 1 Anglican Church of Australia (St Andrew's Coolah Community Cultural Clause 1 Centre Committee) Order 2007

### Anglican Church of Australia (St Andrew's Coolah Community Cultural Centre Committee) Order 2007

under the

Anglican Church of Australia (Bodies Corporate) Act 1938

#### 1 Name of Order

This Order is the Anglican Church of Australia (St Andrew's Coolah Community Cultural Centre Committee) Order 2007.

#### 2 St Andrew's Coolah Community Cultural Centre Committee

It is declared that the persons who for the time being are the members of the body known as the St Andrew's Coolah Community Cultural Centre Committee constituted under the *St Andrew's Coolah Community Cultural Centre Ordinance 2006* are a body corporate under the name "St Andrew's Coolah Community Cultural Centre Committee".

# **OFFICIAL NOTICES** Appointments

#### CENTENNIAL PARK AND MOORE PARK TRUST ACT 1983

Appointment of Trustee

HER Excellency the Governor, on the recommendation of the Minister and with the advice of the Executive Council, in pursuance to section 7 (1) (a) of the Centennial Park and Moore Park Trust Act 1983, has appointed the following person as a member of the Centennial Park and Moore Park Trust for a period of four years commencing on and from the date of the Governor's approval to 21 April 2011:

The Honourable Justice Annabelle BENNETT, A.O.

SANDRA NORI, M.P., Minister for Tourism and Sport and Recreation, Minister for Women and Minister Assisting the Minister for State Development

#### FAIR TRADING ACT 1987

Fair Trading Safety Committee Appointment of Executive Officer

IN accordance with section 24 of the Fair Trading Act 1987, I hereby appoint the following person as the current Executive Officer of the Products Safety Committee:

Mr Stephen Lionel HUTCHISON.

This Ex Officio appointment has an open expiry date under the provisions of Schedule 4 of the Fair Trading Act 1987.

Dated this 21st day of February 2007.

DIANE BEAMER, M.P., Minister for Fair Trading

#### ROYAL BOTANIC GARDENS AND DOMAIN TRUST ACT 1980

Royal Botanic Gardens and Domain Trust Reappointment

HER Excellency the Governor, with the advice of the Executive Council, in pursuance of section 6 of the Royal Botanic Gardens and Domain Trust Act 1980, has approved the reappointment of Mr Greg MARTIN as a member and Chairman of the Royal Botanic Gardens and Domain Trust from 1 July 2007 to 30 June 2011.

BOB DEBUS, M.P., Minister of the Environment

### **Department of Lands**

#### ARMIDALE OFFICE 108 Faulkner Street (PO Box 199A), Armidale NSW 2350 Phone: (02) 6772 5488 Fax (02) 6771 5348

#### **ROADS ACT 1993**

#### ORDER

#### Transfer of a Crown road to a Council

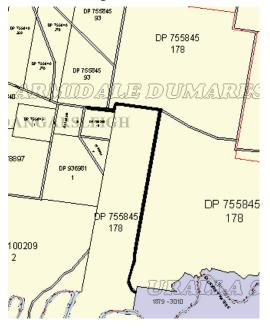
IN pursuance of the provisions of section 151, Roads Act 1993, the Crown public roads specified in each schedule 1 are transferred to the Roads Authority specified in the corresponding schedule 2 hereunder, as from the date of publication of this notice and as from that date, the roads specified in each schedule 1, cease to be Crown public roads.

TONY KELLY, M.L.C., Minister for Lands.

#### SCHEDULE 1

#### Parish – Tiverton; County – Sandon Land District – Armidale; L.G.A – Armidale Dumaresq

The Crown road known as Dangars Falls Road as shown shaded black on the diagram hereunder.



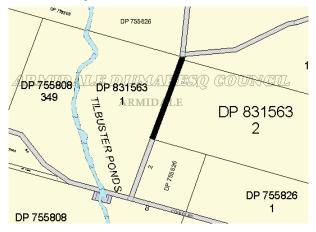
#### **SCHEDULE 2**

Roads Authority: Armidale Dumaresq Council File No.: AE07 H 18 : W396417 Councils Reference: Alan Harvey

#### SCHEDULE 1

Parish – Gara; County – Sandon Land District – Armidale; L.G.A – Armidale Dumaresq

The Crown road known as Hillards Road as shown shaded black on the diagram hereunder.



#### SCHEDULE 2

Roads Authority: Armidale Dumaresq Council File No.: AE07 H 18 : W396416 Councils Reference: Alan Harvey

#### **SCHEDULE 1**

Parish and Town – Inverell; County – Gough Land District and L.G.A – Inverell

The Crown road known as Armstrong Street as shown shaded black on the diagram hereunder.



#### **SCHEDULE 2**

Roads Authority: Inverell Shire Council File No.: AE07 H 18 : W396418 Councils Reference: S29.2.2 GB:rjm

#### DUBBO OFFICE 142 Brisbane Street (PO Box 865), Dubbo NSW 2830 Phone: (02) 6841 5200 Fax: (02) 6841 5231

#### **ROADS ACT 1993**

#### ORDER

#### Transfer of a Crown Road to a Council

IN pursuance of the provisions of section 151, Roads Act 1993, the Crown road specified in Schedule 1 is transferred to the Roads Authority specified in Schedule 2, hereunder, as from the date of publication of this notice and as from that date , the road specified in Schedule 1 ceases to be a Crown road.

TONY KELLY, M.L.C., Minister for Lands

#### **SCHEDULE 1**

The Crown Public Road east of Lots 84, 59, 30, 65, 83 and 113, DP 755416 and north of Lots 30, 52 and 65, DP 755416, Parish of Botobolar, County of Phillip.

#### SCHEDULE 2

Road Authority: Mid-Western Shire Council. File Ref.: W390985. Council's Reference: GG P1856211.

#### ROADS ACT 1993

#### ORDER

#### Transfer of a Crown Road to a Council

IN pursuance of the provisions of section 151, Roads Act 1993, the Crown road specified in Schedule 1 is transferred to the Roads Authority specified in Schedule 2, hereunder, as from the date of publication of this notice and as from that date , the road specified in Schedule 1 ceases to be a Crown road.

TONY KELLY, M.L.C., Minister for Lands

#### SCHEDULE 1

The Crown Public Road south of Lot 78, DP 755427 and the section of Crown Road running east-west through Lot 78, DP 755427, Parish of Derale, County of Phillip.

#### SCHEDULE 2

Road Authority: Mid-Western Shire Council. File Ref.: W390986. Council's Reference: GG P1856211.

#### AUTHORISATION OF AN ADDITIONAL PURPOSE TO A RESERVATION

PURSUANT to section 121A of the Crown Lands Act 1989, the purpose specified in Column 1 of the Schedule hereunder, is authorised as an additional purpose to the reserve referred to in Column 2 of the Schedule.

TONY KELLY, M.L.C., Minister for Lands

#### **SCHEDULE**

COLUMN 2

COLUMN 1 Additional Purpose: Rural Services.

Reserve No.: 50521. Public Purpose: Experimental farm. Notified: 10 February 1915. File No.: DB84 R 97.

#### ROADS ACT 1993

#### ORDER

#### Transfer of a Crown Road to a Council

IN pursuance of the provisions of section 151, Roads Act 1993, the Crown road specified in Schedule 1 is transferred to the Roads Authority specified in Schedule 2, hereunder, as from the date of publication of this notice and as from that date, the road specified in Schedule 1 ceases to be a Crown road.

TONY KELLY, M.L.C., Minister for Lands

#### **SCHEDULE 1**

The Crown Public Road west of Lot 191 in DP 753242, Parish of Neurea County of Gordon.

#### **SCHEDULE 2**

Road Authority: Wellington Shire Council. File No.: DB06 H 91. Council's Reference: Doc. No. 201820.

#### **GOULBURN OFFICE** 159 Auburn Street (PO Box 748), Goulburn NSW 2580 Phone: (02) 4824 3700 Fax: (02) 4822 4287

#### NOTIFICATION OF CLOSING OF A ROAD

IN pursuance of the provisions of the Roads Act 1993, the road hereunder described is closed and the land comprised therein ceases to be public road and the rights of passage and access that previously existed in relation to the road are extinguished. Upon closing, title to the land, comprising the former public road, vests in the body specified in the Schedule hereunder.

> TONY KELLY, M.L.C., Minister for Lands

Description

**SCHEDULE** 

Parish – Yarralaw; County – Argyle; Land District - Goulburn; L.G.A. - Goulburn Mulwaree.

Lot 1, DP 1106343 (not being land under the Real Property Act).

File No.: GB05 H 51:JK.

Note: On closing, the title for the land in Lot 1, DP 1106343 remains vested in the State of New South Wales as Crown Land.

#### **GRAFTON OFFICE** 76 Victoria Street (Locked Bag 10), Grafton NSW 2460 Phone: (02) 6640 3400 Fax: (02) 6642 5375

#### APPOINTMENT OF ADMINISTRATOR TO MANAGE A RESERVE TRUST

PURSUANT to section 117, Crown Lands Act 1989, the person specified in Column 1 of the Schedules hereunder, is appointed as administrator for the term also specified thereunder, of the reserve trust specified opposite thereto in Column 2, which is trustee of the reserve referred to in Column 3 of the Schedules.

> TONY KELLY, M.L.C., Minister for Lands

> > COLUMN 3

#### **SCHEDULE 1**

COLUMN 1 Karen Gladys HEMBROW.

COLUMN 2 Cedar Point (R63033) Reserve Trust.

Reserve No.: 63033. Public Purpose: Public recreation. Notified: 13 November 1931 File No.: GF05 R 81.

COLUMN 1 Karen Gladys HEMBROW.

Fairy Mount (R69277)

Reserve Trust.

COLUMN 2

Reserve No.: 69277. Public Purpose: Public recreation. Notified: 7 June 1940. File No.: GF89 R 32.

COLUMN 3

#### Term of Office

**SCHEDULE 2** 

For a term commencing 29 March 2007 and expiring 28 September 2007.

#### **SCHEDULE 3**

COLUMN I Karen Gladys HEMBROW. COLUMN 2 COLUMN 3 Kyogle (R87232) Reserve No.: 87232. Reserve Trust. Public Purpose: Public recreation. Notified: 20 June 1969. File No.: GF04 R 42.

Term of Office

For a term commencing 29 March 2007 and expiring 28 September 2007.

Term of Office

For a term commencing 29 March 2007 and expiring 28 September 2007.

1719

#### **SCHEDULE 4**

COLUMN 1 Karen Gladys HEMBROW.

Bean Creek Falls (R86624) Reserve Trust.

COLUMN 2

COLUMN 3 Reserve No.: 86624. Public Purpose: Public recreation. Notified: 9 February 1968. File No.: GF05 R 82.

#### Term of Office

For a term commencing 29 March 2007 and expiring 28 September 2007.

#### **SCHEDULE 5**

COLUMN 1	
David Kerr	

COLUMN 2 COLUMN 3

McPHERSON.

Camp Wollumbin Reserve No.: 89580. Reserve Trust. Public Purpose: Boy Scouts. Notified: 5 September 1975. Reserve No.: 83495. Public Purpose: Public recreation. Notified: 6 October 1961. File No.: GF93 R 42.

#### Term of Office

For a term commencing 24 March 2007 and expiring 23 September 2007.

#### **SCHEDULE 6**

COLUMN 1	COLUMN 2	COLUMN 3
Lachlan Francis McLEOD.	Corindi Beach Reserve Trust.	Reserve No.: 55008. Public Purpose: Public recreation. Notified: 9 December 1921.
		Reserve No.: 87400. Public Purpose: Parking. Notified: 26 September 1969.
		Reserve No.: 87401. Public Purpose: Public recreation. Notified: 26 September 1969.

Term of Office

File No.: GF04 R 44.

For a term commencing 1 March 2007 and expiring 31 August 2007.

#### COLUMN 1 Phillip Thomas FOGARTY.

COLUMN 3 Reserve No.: 69040. Public Purpose: Future Reserve Trust. public requirements. Notified: 23 February 1940. Reserve No.: 83057.

Public Purpose: Future public requirements. Notified: 24 February 1961. File No.: GF04 R 20.

#### Term of Office

**SCHEDULE 7** 

COLUMN 2

Lakes Road

For a term commencing 11 March 2007 and expiring 10 September 2007.

#### **DECLARATION OF LAND TO BE CROWN LAND**

PURSUANT to section 138 of the Crown Lands Act 1989, the land described in the Schedule hereunder, is declared land that may be dealt with as if it were Crown Land within the meaning of that Act.

> TONY KELLY, M.L.C., Minister for Lands

#### **SCHEDULE**

Land District – Lismore; Local Government Area – Richmond Valley; Parish – Riley; County – Richmond.

Lot 540 in Deposited Plan 821656 of 1.429 hectares at Woodburn.

File No.: GF07 R 8.

Note: It is intended to add this land to Reserve 1012192 for the public purpose of access and public requirements, rural services, tourism purposes and environmental and heritage conservation.

#### **OFFICIAL NOTICES**

#### GRIFFITH OFFICE 2nd Floor, Griffith City Plaza, 120–130 Banna Avenue (PO Box 1030), Griffith NSW 2680 Phone: (02) 6962 7522 Fax: (02) 6962 5670

COLUMN 1

Trust.

Kurrajong Waratah Reserve

#### **DISSOLUTION OF RESERVE TRUST**

PURSUANT to section 92 (3) of the Crown Lands Act 1989, the reserve trust specified in Column 1 of the Schedule hereunder, which was established in respect of the reserve specified opposite thereto in Column 2 of the Schedule, is dissolved.

#### TONY KELLY, M.L.C., Minister for Lands

#### SCHEDULE 1

#### COLUMN 1

Allambie Residence Reserve Trust. COLUMN 2 Reserve No.: 96763. Public Purpose: Hostel for school children. Notified: 21 October 1983. File No.: LN93 R 1/1.

#### SCHEDULE 2

COLUMN 2

#### COLUMN 1

Cypress Centre (Narrandera) Incorporated (R91311) Reserve Trust. Reserve No.: 91311. Public Purpose: Charitable organisations. Notified: 1 December 1978. File No.: GH90 R 9.

#### APPOINTMENT OF RESERVE TRUST AS TRUSTEE OF A RESERVE

PURSUANT to section 92 (1) of the Crown Lands Act 1989, the reserve trust specified in Column 1 of the Schedule hereunder, is appointed as trustee of the reserve specified opposite thereto in Column 2 of the Schedule.

TONY KELLY, M.L.C., Minister for Lands

#### SCHEDULE

#### COLUMN 2

Reserve No.: 91311.
Public Purpose: Charitable organisations.
Notified: 1 December 1978.
Reserve No.: 96763.
Public Purpose: Hostel for school children.
Notified: 21 October 1983.
File No.: GH93 R 2/1.

1720

#### HAY OFFICE 126 Lachlan Street (PO Box 182), Hay NSW 2711 Phone: (02) 6993 1306 Fax: (02) 6993 1135

#### **ROADS ACT 1993**

#### ORDER

#### Transfer of a Crown Road to a Council

IN pursuance of the provisions of section 151, Roads Act 1993, the Crown public roads specified in each schedule 1 are transferred to the Roads Authority specified in the corresponding schedule 2 hereunder, as from the date of publication of this notice and as from that date, the roads specified in each schedule 1, cease to be Crown public roads.

#### TONY KELLY, MLC., Minister for Lands

#### SCHEDULE 1

#### PART A

#### Parish and Town – North Deniliquin; County – Townsend Town, Land District and Local Government Area – Deniliquin

Victoria Street from Flood Street to April Street. April Street from Coonambidgal Creek to Hay Road. Smart Street from Fitzroy Street to Augustus Street. Robinson Street from Hay Road to the southern corner of Allotment 2, Section 115. Browning Street from Fitzroy Street to Augustus Street. Augustus Street from Browning Street to Wanderer Street. Charles Street from Browning Street to Wanderer Street. Hyde Street from River Street to Augustus Street. Augustus Street from River Street to Coborro Street. Yarra Street from Fitzroy Street to Augustus Street. Yarra Street from Fitzroy Street from Yarra Street to Coborro Street. Jones Avenue south west of portion 143 (Transfer includes intersections and splayed corners).

#### PART B

#### Parish – South Deniliquin; County Townsend Town, Land District and Local Government Area – Deniliquin

Boundary Street from Riverview Drive to Wakool Road. Riverview Drive from Hope Street to Ochtertyre Street. Parkinson Street from Wakool Road to Gough Street. Capper Street from Gough Street to Harfleur Street. Wyatt Street from Sloane Street to Harfleur Street. Burton Street from Ochtertyre Street to Harfleur Street. Undedicated parts of Burton Street between Harfleur Street and the Edward River. Decimus Street from Poictiers Street to Maher Street. Fowler Street from Ochtertyre Street to Sloane Street. Perth Street south west of Lot 11, DP 1049148 and Lot 2, DP 612692. Hope Street from Capper Street to Blackett Street. Gough Street from Parkinson Street to Capper Street. Henry Street from Reserve 95477 to Blackett Street. Sloane Street from Blackett Street to Wyatt Street. Harfleur Street from Wyatt Street to Decimus Street. Wood Street from Decimus Street to Fowler Street. George Street from Butler Street to the Edward Rvier. Undedicated parts of Kelly and Jane Streets between Ochtertyre Street and Stewart Street. Stewart Street from Ochtertyre to Sloane Street. Lanes within Sections 103, 104, 201, 99, 100, 101, 197, 198, 199 and 49, Sloane Street from Napier Street to Railway land. Wellington Street from Sloane Street to Henry Street. Packenham Street from Henry Street to Aljoes Creek. Ricemill Road from the southern corner of Portion 381 to Wirraway Drive. Calimo Street from Macauley Street to Old Racecourse Road. McCrabb Road from Old Racecourse Road to Kelly Drive. Leetham Road east of portion 305. Part Wirraway Drive east of portion 364. Part Henry Street south west of portion 166. Carew Street from Henry Street to Aljoes Creek. (Transfer includes all intersections and splayed corners).

Roads Authority: Deniliquin Council File No.: HY05 H 95 Council's Reference 6.2.22 David Kerslake

#### NOWRA OFFICE 5 O'Keefe Avenue (PO Box 309), Nowra NSW 2541 Phone: (02) 4428 6900 Fax: (02) 4428 6988

#### NOTIFICATION OF CLOSING OF ROAD

IN pursuance of the provisions of the Roads Act, 1993, the road hereunder specified is closed and the road ceases to be public road and the rights of passage and access that previously existed in relation to the road are extinguished.

> TONY KELLY, M.L.C., Minister for Lands.

Land District – Kiama; LGA – Wollongong

Lot 502, DP 1079122 at Kembla Grange, Parish Wollongong and County Camden, NA04 H 278.

Note: On closing, the land remains vested in Wollongong City Council as "Operational land" (Council Ref: 28.15.01.023 RMC).

NEW SOUTH WALES GOVERNMENT GAZETTE No. 41

#### SYDNEY METROPOLITAN OFFICE Level 12, Macquarie Tower, 10 Valentine Avenue, Parramatta 2150 (PO Box 3935, Parramatta NSW 2124) Phone: (02) 8836 5300 Fax: (02) 8836 5365

#### **ROOKWOOD NECROPOLIS ACT 1901**

IN pursuance of the provisions of the Rookwood Necropolis Act 1901, with regard to the appointment of members to the Joint Committee of Necropolis Trustees, Kevin Morgan, the nominee of the New South Wales Crematorium Company Limited, is hereby appointed to that committee for a term expiring 30 June 2007. MN90 R 1

> TONY KELLY, MLC., Minister for Lands

#### NOTIFICATION OF CLOSING OF ROADS

IN pursuance of the provisions of the Roads Act 1993, the roads hereunder specified are closed and the roads cease to be public road and the rights of passage and access that previously existed in relation to the road are extinguished.

TONY KELLY, MLC., Minister for Lands

#### Descriptions

Land District – Metropolitan; L.G.A. – Baulkham Hills

Lot 1, DP 1108644 at Carlingford, Parish Field of Mars (Sheet 2), County Cumberland. MN05 H 50

- Notes: (1) On closing, title for the land in lot 1 remains vested in Baulkham Hills Shire Council as operational land.
  - (2) The road is closed subject to the easement for services variable width as shown in DP 1108644.

#### Descriptions

Land District – Metropolitan; L.G.A. – Bankstown

Lot 1, DP 1089286 at Yagoona, Parish Bankstown (Sheet 1), County Cumberland. MN04 H 63

Note: On closing, title for the land in lot 1 remains vested in Bankstown City Council as operational land.

#### APPOINTMENT OF TRUST BOARD MEMBERS

PURSUANT to the provisions of the Rookwood Necropolis Act 1901 and Crown Lands Act 1989, the persons whose names are specified in Column 1 of the Schedule hereunder are appointed, for the terms of office specified in that Column, as members of the trust board for the reserve trust specified opposite thereto in Column 2, which has been established and appointed as trustee of the reserve referred to opposite thereto in Column 3 of the Schedule.

> TONY KELLY, MLC., Minister for Lands

#### SCHEDULE

COLUMN 1 COLUMN 2 Hassan AYOUBI Muslim Cemetery M Souhail Trust, Necropolis **JABBOURI** Wasim RAZA Mohamad Saadallah TURK Abraham ZOABI Michael Mohamad **KAHLA** Mohamad ZRAIKA Ex-officio; the person for the time being holding the office of Director, Sydney Turkish Islamic **Funeral Service** (presently Ergun GENEL)

COLUMN 3

The part of the Rookwood Necropolis dedicated 2 December 1887 and set apart as the Muslim Cemetery by *Government Gazette* of 11 August 1978 (D500904).

#### TERM OF OFFICE

For a term commencing 1 January 2007 and expiring 30 June 2008. File No.: MN87 R 41

#### ADDITION TO RESERVED CROWN LAND

PURSUANT to section 88 of the Crown Lands Act 1989, the Crown land specified in Column 1 of the Schedule hereunder is added to the reserved land specified thereto in Column 2 of the Schedule.

> TONY KELLY, MLC., Minister for Lands

#### SCHEDULE

COLUMN 1

Land District: Metropolitan Local Government Area: Warringah Council Locality: North Narrabeen Lot 7194, DP 1108761# Parish: Manly Cove County: Cumberland Area: 1.198ha File Ref.: MN90 R 70/1 COLUMN 2 Reserve No. 61854

Public Purpose: Public recreation Notified: 9 May 1930 Lot 7068, DP 752046# Parish: Narrabeen County: Cumberland New Area: 2.208ha

Disclaimer: #Please note that the above Lot numbers marked # are for Departmental use only.

# WAGGA WAGGA OFFICE

Corner Johnston and Tarcutta Streets (PO Box 60), Wagga Wagga NSW 2650 Phone: (02) 6937 2700 Fax: (02) 6921 1851

#### APPOINTMENT OF TRUST BOARD MEMBERS

PURSUANT to section 93 of the Crown Lands Act 1989, the persons whose names are specified in Column 1 of the Schedule hereunder are appointed, for the terms of office specified thereunder, as members of the trust board for the reserve trust specified opposite thereto in Column 2, which has been established and appointed as trustee of the reserve referred to opposite thereto in Column 3 of the Schedule.

> TONY KELLY, M.L.C., Minister for Lands

#### **SCHEDULE**

#### COLUMN I

(re-appointment),

Marilyn Joy

MASTERS (re-appointment),

LAMPREY (re-appointment), Lindsay MORPHETT

Trevor Donald

(re-appointment),

Paul Leslie MORPHETT (re-appointment).

COLUMN 2 Paul Andrew Gumly Gumly CONLAN Recreation Reserve Trust. (new member) Martha Ann LAMPREY (re-appointment), Bruce Oliver GORHAM

Reserve No.: 80531. Public Purpose: Public recreation Notified: 3 April 1958. File No.: WA81 R 77/2.

COLUMN 3

#### **APPOINTMENT OF RESERVE TRUST AS** TRUSTEE OF A RESERVE

PURSUANT to section 92 (1) of the Crown Lands Act 1989, the reserve trust specified in Column 1 of the Schedules hereunder, is appointed as trustee of the reserve specified opposite thereto in Column 2 of the Schedules.

> TONY KELLY. M.L.C., Minister for Lands

#### SCHEDULE 1

#### COLUMN 1

Corowa Shire Council Crown Reserve No.: 1013208. Reserves Reserve Trust.

COLUMN 2

Public Purpose: Heritage purposes. Notified: This day. File No.: WA07 R 3.

#### **SCHEDULE 2**

#### COLUMN 1

Cootamundra Shire Council Crown Reserves Reserve Trust.

COLUMN 2 Reserve No.: 17880. Public Purpose: Sewage farm. Notified: 3 June 1893.

File No.: WA88 R 10.

#### **REVOCATION OF APPOINTMENT OF RESERVE TRUST**

PURSUANT to section 92 (3) (c) of the Crown Lands Act 1989, the appointment of the reserve trusts specified in Column 1 of the Schedules hereunder, as trustees of the reserves, specified opposite thereto in Column 2 of the Schedules, are revoked.

> TONY KELLY, M.L.C., Minister for Lands

#### SCHEDULE 1

#### COLUMN 1

COLUMN 1

Trust.

Tumbarumba Shire Council Crown Reserves Reserve Trust

Cootamundra Shire Council

Crown Reserves Reserve

Reserve No.: 96905. Public Purpose: Public recreation.

COLUMN 2

Notified: 5 August 1983. File No.: WA83 R 17/2.

#### **SCHEDULE 2**

#### COLUMN 2

Reserve No.: 88379. Public Purpose: Public recreation. Notified: 15 October 1971. File No.: WA96 R 2.

#### Term of Office For a term commencing the 1 August 2007 and expiring

31 July 2012.

#### **RESERVATION OF CROWN LAND**

PURSUANT to section 87 of the Crown Lands Act 1989, the Crown Land specified in Column 1 of the Schedule hereunder, is reserved as specified opposite thereto in Column 2 of the Schedule.

> TONY KELLY, M.L.C., Minister for Lands

#### **SCHEDULE**

#### COLUMN 1

Land District: Corowa. L.G.A.: Corowa Shire Council. Locality: Mulwala. Lot 374, DP No. 704991, Parish Mulwala, County Denison. Area: About 6028 square metres. File No.: WA07 R 3.

#### COLUMN 2

Reserve No.: 1013208. Public Purpose: Heritage purposes.

#### ADDITION TO RESERVED CROWN LAND

PURSUANT to section 88 of the Crown Lands Act 1989, the Crown Land specified in Column 1 of the Schedule hereunder, is added to the reserved land specified opposite thereto in Column 2 of the Schedule.

> TONY KELLY, M.L.C., Minister for Lands

#### **SCHEDULE**

#### COLUMN 1

Land District: Wagga Wagga. L.G.A.: Coolamon Shire Council. Locality: Coolamon. Lot 44, DP No. 750846, Parish Kindra, County Bourke. Area: 2.328 hectares. File No.: WA02 R 2.

COLUMN 2 Reserve No.: 1003288. Public Purpose: Public recreation. Notified: 10 May 2002. Lot 315, DP No. 725031, Parish Kindra, County Bourke; Lot 320, DP No. 1034246, Parish Kindra, County Bourke; Lot 321, DP No. 1034246, Parish Kindra, County Bourke. New Area: 41.85 hectares.

#### APPOINTMENT OF LOCAL AUTHORITY TO MANGE THE AFFAIRS OF A COMMON TRUST

PURSUANT to section 7 of the Commons Management Act 1989, the local authority in Column 1 of the Schedule hereunder, is hereby appointed to manage the affairs of the Common Trust in Column 2 for the term shown hereunder.

> TONY KELLY, M.L.C., Minister for Lands

#### **SCHEDULE**

COLUMN 1

COLUMN 2

Tumut Shire Council.

Tumut River Common Trust.

For a term commencing 1 January 2006 and expiring 31 December 2008. File No.: WA82 R 8.

#### **ERRATUM**

IN the Government Gazette dated 24 November 2006 (Folio 9921) the notice under the heading "Appointment of Trust Board Members" is hereby deleted and the notice hereunder is inserted in its place. WA80 R 191

#### **APPOINTMENT OF TRUST BOARD MEMBERS**

PURSUANT to section 93 of the Crown Lands Act 1989, the persons whose names are specified in Column 1 of the Schedule hereunder are appointed, for the terms of office specified in that Column, as members of the trust board for the reserve trust specified opposite thereto in Column 2, which has been established and appointed as trustee of the reserve referred to opposite thereto in Column 3 of the Schedule.

> TONY KELLY, M.L.C., Minister for Lands

COLUMN 1 The person for the Temora time being holding Showground the office of Trust Trust Representative Temora Trotting Club Ltd (ex-officio member) The person for the time being holding the office of Trust Representative Temora Trotting Club Ltd (ex-officio member) The person for the time being holding the office of Trust Representative Temora Trotting Club Ltd (ex-officio member) The person for the time being holding the office of Trust Representative Temora Show Society (ex-officio member) The person for the time being holding the office of Trust Representative Temora Show Society (ex-officio member) The person for the time being holding the office of Trust Representative, Temora Canine All Breeds Kennel Club (ex-officio member) The person for the time being holding the office of Trust Representative, Temora Pony Club (ex-officio member) Ken SMITH (new member) Leslie Lionel HARMER (re-appointment) William George PRESTON (re-appointment) Douglas James SUTTON (re-appointment) For a term commencing the date of this notice and expiring 18 July 2011.

#### **SCHEDULE**

COLUMN 2 COLUMN 3

> Dedication No. 620071 Public Purpose: Showground Notified: 10 September 1886 File Reference: WA80 R 191

#### ADDITION TO RESERVED CROWN LAND

PURSUANT to section 88 of the Crown Lands Act 1989, the Crown land specified in Column 1 of the Schedule hereunder is added to the reserved land specified opposite thereto in Column 2 of the Schedule.

> TONY KELLY, M.L.C., Minister for Lands

#### **SCHEDULE**

COLUMN 2

Reserve No.: 1011448

Public Purpose: Future

All Crown land in the

Eastern and Central

Notified: 31 March 2006

Divisions of the State that

part of any holding as 31

March 2006 and any other

Crown Land that has been

added since that date.

were not within a reserve or

public requirements

#### COLUMN 1

Land District: Albury LGA: Albury City Council Locality: Glenroy Lot 1151, DP 728300 Parish Albury, County Goulburn

Land District: Gundagai LGA: Gundagai Shire Council Locality: Burra Creek Lots 91 & 92, DP 751419 Parish Mitta Mitta, County Clarendon

Land District: Tumbarumba LGA: Tumbarumba Shire Council Locality: Tumbarumba Lot 715, DP 755892 Parish Tumbarumba. County Selwyn

Land District: Tumut LGA: Tumut Shire Council Locality: Argalong Lot 7010, DP 750981# Parish Cooleman, County Buccleuch

Locality: Brungle Lots 1 & 2, Sec 20, DP 758169 Lot 359, DP 726224 Parish Brungle, County Buccleuch Land District: Urana LGA: Urana Shire Council Locality: Urana Lot 1 Sec 8, DP 759023 Lots 1 to PT7 Sec 9, DP 759023 Parish Urana,

County Urana

Area: 22.76ha

File: WA07 R 2

Disclaimer: Please note that the above Lot number marked # is for Departmental use only.

#### **APPOINTMENT OF TRUST BOARD MEMBERS**

PURSUANT to section 93 of the Crown Lands Act 1989, the persons whose names are specified in Column 1 of the Schedule hereunder are appointed, for the terms of office specified in that Column, as members of the trust board for the reserve trust specified opposite thereto in Column 2, which has been established and appointed as trustee of the reserve referred to opposite thereto in Column 3 of the Schedule.

> TONY KELLY, M.L.C., Minister for Lands

#### **SCHEDULE**

COLUMN 1 Graeme John HATTY (new member) Gordon David JONES (new member) Rupert RICHARDSON (new member) John Curtis STEELE (new member) David George HENDERSON (new member) Roger Lindsav HAMBLIN (new member) Lyle J. McPHERSON (new member)

COLUMN 2 Matong Crown Reserves Trust

COLUMN 3

Reserve No. 1001387 Public Purpose: Community Purposes Notified: 21 August 1998 Reserve No. 91480 Public Purpose: Public Hall Notified: 10 August 1979 Reserve No. 31133 Public Purpose: Public Recreation Notified: 7 July 1900

File Reference: WA06 R 3

For a term commencing the date of this notice and expiring 1 March 2012.

#### **REVOCATION OF APPOINTMENT OF RESERVE TRUST**

PURSUANT to section 92 (3) (c) of the Crown Lands Act 1989, the appointment of the reserve trust specified in Column 1 of the Schedule hereunder, as trustee of the reserve(s), or part(s) of the reserve(s), specified opposite thereto in Column 2 of the Schedule, is revoked.

> TONY KELLY, M.L.C., Minister for Lands

#### **SCHEDULE**

COLUMN 1 Junee Shire Council

Trust

Crown Reserves Reserve

COLUMN 2 Reserve No. 83163 Public Purpose: Public Recreation Notified: 5 May 1961

File Reference: WA88 R 36

#### APPOINTMENT OF RESERVE TRUST AS **TRUSTEE OF A RESERVE**

PURSUANT to section 92 (1) of the Crown Lands Act 1989, the reserve trust specified in Column 1 of the Schedule hereunder is appointed as trustee of the reserve specified opposite thereto in Column 2 of the Schedule.

> TONY KELLY, M.L.C., Minister for Lands

#### **SCHEDULE**

COLUMN 1 Junee Reefs Public Hall Trust Reserve No. 83163

#### COLUMN 2

Public Purpose: Public Recreation Notified: 5 May 1961 File Reference: WA80 R 67

#### APPOINTMENT OF RESERVE TRUST AS TRUSTEE OF A RESERVE

PURSUANT to section 92 (1) of the Crown Lands Act 1989, the reserve trust specified in Column 1 of the Schedule hereunder is appointed as trustee of the reserve specified opposite thereto in Column 2 of the Schedule.

TONY KELLY, M.L.C., Minister for Lands

#### SCHEDULE

COLUMN 1

Junee Shire Council Crown Reserves Reserve Trust COLUMN 2 Reserve No. 2533 Public Purpose: Pu

Public Purpose: Public buildings public recreation Notified: 20 February 1882 File Reference: WA06 R 6

#### REVOCATION OF RESERVATION OF CROWN LAND

PURSUANT to section 90 of the Crown Lands Act 1989, the reservation of Crown land specified in Column 1 of the Schedule hereunder is revoked to the extent specified opposite thereto in Column 2 of the Schedule.

TONY KELLY, M.L.C., Minister for Lands

#### SCHEDULE

#### COLUMN 1

COLUMN 2 The whole being Lot 7057, DP 1029396 #, Parish South Wagga Wagga, County Wynyard of an area of 12.9ha COLUMN 1

#### Land District: Wagga Wagga LGA: Wagga Wagga City Council Locality: San Isidore Lot 305, DP 757249, Parish South Wagga Wagga,

Parish South Wagga Wagga, County Wynyard Lot 7057, DP 1029396 #, Parish South Wagga Wagga, County Wynyard Area: About 25.35ha File Reference: WA03 R 20

# is for Departmental use only.

COLUMN 2

SCHEDULE

Reserve No. 1005428 Public Purpose: Environmental Protection

#### **DISSOLUTION OF RESERVE TRUST**

Disclaimer: Please note that the above Lot number marked

PURSUANT to section 92 (3) of the Crown Lands Act 1989, the reserve trust specified in Column 1 of the Schedule hereunder, which was established in respect of the reserve specified opposite thereto in Column 2 of the Schedule, is dissolved.

TONY KELLY, M.L.C., Minister for Lands

#### **SCHEDULE**

COLUMN 2

COLUMN 1 Matong Public Hall Trust

Reserve No. 1001387 Public Purpose: Community Purposes Notified: 21 August 1998 Reserve No. 91480 Public Purpose: Public Hall Notified: 10 August 1979 File Reference: WA80 R 173

#### DISSOLUTION OF RESERVE TRUST

PURSUANT to section 92 (3) of the Crown Lands Act 1989, the reserve trust specified in Column 1 of the Schedule hereunder, which was established in respect of the reserve specified opposite thereto in Column 2 of the Schedule, is dissolved.

TONY KELLY, M.L.C., Minister for Lands

#### SCHEDULE

COLUMN 2

Matong Recreation Reserve Trust

COLUMN 1

Reserve No. 31133 Public Purpose: Public Recreation Notified: 7 July 1900 File Reference: WA82 R 99

Land District: Wagga WaggaThe wholLGA: Wagga Wagga CityDP 10293CouncilWagga WLocality: South Wagga WaggaWynyardReserve No. 54218of an areaPublic Purpose: QuarryNotified: 15 October 1920File Reference: WA03 R 20File

Notes: It is intended to reserve this land for Environmental Protection following revocation

Disclaimer: Please note that the above Lot number marked # is for Departmental use only.

#### **RESERVATION OF CROWN LAND**

PURSUANT to section 87 of the Crown Lands Act 1989, the Crown land specified in Column 1 of the schedule hereunder is reserved as specified opposite thereto in Column 2 of the Schedule.

> TONY KELLY, M.L.C., Minister for Lands

#### ESTABLISHMENT OF RESERVE TRUST

PURSUANT to section 92 (1) of the Crown Lands Act 1989, the reserve trust specified in Column 1 of the Schedule hereunder is established under the name stated in that Column and is appointed as trustee of the reserve specified opposite thereto in Column 2 of the Schedule.

TONY KELLY, M.L.C., Minister for Lands

#### SCHEDULE

COLUMN 1

Matong Crown Reserves Trust COLUMN 2 Reserve No. 1001387 Public Purpose: Community Purposes Notified: 21 August 1998 Reserve No. 91480 Public Purpose: Public Hall Notified: 10 August 1979 Reserve No. 31133 Public Purpose: Public Recreation Notified: 7 July 1900 File Reference: WA06 R 3

#### NOTIFICATION OF CLOSING OF A ROAD

IN pursuance of the provisions of the Roads Act 1993, the road hereunder specified is closed, the road ceases to be a public road and the rights of passage and access that previously existed in relation to the road are extinguished.

> TONY KELLY, M.L.C., Minister for Lands

#### Description

Parish – Albury; County - Goulburn Land District – Albury; City - Albury

Lot 2 in DP 1107017 at Albury. File No WA05 H 135

Note: On closing, the land within the former Council public road will remain vested in the Council of the City of Albury as operational land.

#### WESTERN DIVISION OFFICE 45 Wingewarra Street (PO Box 1840), Dubbo NSW 2830 Phone: (02) 6883 3000 Fax: (02) 6883 3099

#### **GRANTING OF A WESTERN LANDS LEASE**

IT is hereby notified that under the provisions of section 28A of the Western Lands Act 1901, the Western Lands Lease of the land specified has been granted to the undermentioned persons.

The lease is subject to the provisions of the Western Lands Act 1901 and the Regulations thereunder and to the special conditions, provisions, exceptions, covenants and reservations set out hereunder.

The land is to be used only for the purpose for which the lease is granted.

All amounts due and payable to the Crown *must* be paid to the Department of Lands by the due date.

IAN MACDONALD, M.L.C., Minister for Natural Resources

Administrative District – Wentworth; Shire – Wentworth; Parish – Cliffs; County – Wentworth.

Western Lands Lease 14810 was granted to Gol Gol Public School Endowment Block Incorporated, comprising of Lot 51, DP 756936 (Folio Identifier 51/756936) of 4.881 hectares at Gol Gol, for the purpose of "Horticulture" for a term in perpetuity commencing 5 April 2006.

Papers: WLL 14810.

#### CONDITIONS AND RESERVATIONS ATTACHED TO WESTERN LANDS LEASE 14810.

- (1) In the conditions annexed to the lease, the expression "the Minister" means the Minister administering the Western Lands Act 1901, and any power, authority, duty or function conferred or imposed upon the Minister by or under those conditions may be exercised or performed either by the Minister or by such officers of the Department of Natural Resources as the Minister may from time to time approve.
- (2) In these conditions and reservations the expression "the Commissioner" means the Commissioner charged with the administration of the Western Lands Act 1901 ("the Act") in accordance with section 4(2) of the Act.
- (3) (a) For the purposes of this clause the term Lessor shall include Her Majesty the Queen Her Heirs and Successors the Minister and the agents servants employees and contractors of the Lessor Her Majesty Her Majesty's Heirs and Successors and the Minister.
  - (b) The lessee covenants with the Lessor to indemnify and keep indemnified the Lessor from and against all claims for injury loss or damage suffered by any person or body using or being in or upon the Premises or any adjoining land or premises of the Lessor arising out of the Holder's use of the Premises and against all liabilities for costs charges and expenses incurred by the Lessor in respect of the claim of any such person or body except to the extent that any such claims and demands arise wholly from any negligence or wilful act or omission on the part of the Lessor.

- (c) The indemnity contained in this clause applies notwithstanding that this Lease authorised or required the lessee to undertake or perform the activity giving rise to any claim for injury loss or damage.
- (d) The lessee expressly agrees that the obligations of the Holder under this clause shall continue after the expiration or sooner determination of this Lease in respect of any act deed matter or thing occurring before such expiration or determination.
- (4) The rent of the lease shall be assessed in accordance with Part 6 of the Western Lands Act 1901.
- (5) The rent shall be due and payable annually in advance on 1 July in each year.
- (6) (a) "GST" means any tax on goods and/or services, including any value-added tax, broad-based consumption tax or other similar tax introduced in Australia.
  "GST law" includes any Act, order, ruling or regulation, which imposes or otherwise deals with the administration or imposition of a GST in Australia.
  - (b) Notwithstanding any other provision of this Agreement:
    - (i) If a GST applies to any supply made by either party under or in connection with this Agreement, the consideration provided or to be provided for that supply will be increased by an amount equal to the GST liability properly incurred by the party making the supply.
    - (ii) If the imposition of a GST or any subsequent change in the GST law is accompanied by or undertaken in connection with the abolition of or reduction in any existing taxes, duties or statutory charges (in this clause "taxes"), the consideration payable by the recipient of the supply made under this Agreement will be reduced by the actual costs of the party making the supply that are reduced directly or indirectly as a consequence of the abolition of or reduction in taxes.
- (7) The lessee shall pay all rates and taxes assessed on or in respect of the land leased during the currency of the lease.
- (8) The lessee shall hold and use the land leased bona fide for the lessee's own exclusive benefit and shall not transfer, convey or assign the land or any portion thereof without having first obtained the written consent of the Minister.
- (9) The lessee shall not enter into a sublease of the land leased unless the sublease specifies the purpose for which the land may be used under the sublease, and it is a purpose which is consistent with the purpose for which the land may be used under this lease.
- (10) If the lessee enters into a sublease of the land leased, the lessee must notify the Commissioner of the granting of the sublease within 28 days after it is granted.

- (11) The land leased shall be used only for the purpose of Horticulture.
- (12) The lessee shall maintain and keep in reasonable repair all improvements on the land leased during the currency of the lease and shall permit the Minister or the Commissioner or any person authorised by the Minister or the Commissioner at all times to enter upon and examine the whole or any part of the land leased and the buildings or other improvements thereon.
- (13) All minerals within the meaning of the Mining Act 1992, and all other metals, gemstones and semiprecious stones, which may be in, under or upon the land leased are reserved to the Crown and the lessee shall permit any person duly authorised in that behalf to enter upon the land leased and search, work, win and remove all or any minerals, metals, gemstones and semiprecious stones in, under or upon the land leased.
- (14) Mining operations may be carried on, upon and in the lands below the land leased and upon and in the lands adjoining the land leased and the lands below those lands and metals and minerals may be removed therefrom and the Crown and any lessee or lessees under any Mining Act or Acts shall not be subject to any proceedings by way of injunction or otherwise in respect of or be liable for any damage occasioned by the letting down, subsidence or lateral movement of the land leased or any part thereof or otherwise by reason of the following acts and matters, that is to say, by reason of the Crown or any person on behalf of the Crown or any lessee or lessees, having worked now or hereafter working any mines or having carried on or now or hereafter carrying on mining operations or having searched for, worked, won or removed or now or hereafter searching for, working, winning or removing any metals or minerals under, in or from the lands lying beneath the land leased or any part thereof, or on, in, under or from any other lands situated laterally to the land leased or any part thereof or the lands lying beneath those lands, and whether on or below the surface of those other lands and by reason of those acts and matters or in the course thereof the Crown reserves the liberty and authority for the Crown, any person on behalf of the Crown and any lessee or lessees from time to time to let down without payment of any compensation any part of the land leased or of the surface thereof.
- (15) The lessee shall comply with the provisions of the Local Government Act 1993, and of the ordinances made thereunder.
- (16) The lessee shall comply with the provisions of the Water Management Act 2000 and any regulations made in pursuance of that Act.
- (17) The lessee shall not erect or permit any person to erect any buildings or extend any existing buildings on the land leased except to the satisfaction of the Commissioner.
- (18) The lessee shall ensure that the land leased is kept in a neat and tidy condition to the satisfaction of the Commissioner and not permit refuse to accumulate on the land.
- (19) Upon termination or forfeiture of the lease the Commissioner may direct that the former lessee shall remove any structure or material from the land at his

own cost and without compensation. Where such a direction has been given the former lessee shall leave the land in a clean and tidy condition free from rubbish and debris.

- (20) The lessee shall, within 1 year from the date of commencement of the lease or such further period as the Commissioner may allow, enclose the land leased, either separately or conjointly with other lands held in the same interest, with a suitable fence to the satisfaction of the Commissioner.
- (21) The lessee shall not obstruct or interfere with any reserves, roads or tracks on the land leased, or the lawful use thereof by any person.
- (22) The lessee shall erect gates on roads within the land leased when and where directed by the Commissioner for public use and shall maintain those gates together with approaches thereto in good order to the satisfaction of the Commissioner.
- (23) The right is reserved to the public of free access to, and passage along, the bank of any watercourse adjoining the land leased and the lessee shall not obstruct access or passage by any member of the public to or along the bank.
- (24) Any part of a reserve for travelling stock, camping or water supply within the land leased shall, during the whole currency of the lease, be open to the use of bona fide travellers, travelling stock, teamsters and carriers without interference or annoyance by the lessee and the lessee shall post in a conspicuous place on the reserve a notice board indicating for public information the purpose of such reserve and, in fencing the land leased, the lessee shall provide gates and other facilities for the entrance and exit of travelling stock, teamsters and others. The notice board, gates and facilities shall be erected and maintained to the satisfaction of the Commissioner. The lessee shall not overstock, wholly or in part, the areas leased within the reserve, the decision as to overstocking resting with the Commissioner.
- (25) The Crown shall not be responsible to the lessee or the lessee's successors in title for provision of access to the land leased.
- (26) The lessee shall comply with the provisions of the Native Vegetation Act 2003 and any regulations made in pursuance of that Act.
- (27) Notwithstanding any other condition annexed to the lease, the lessee shall, in removing timber for the purpose of building, fencing or firewood, comply with the routine agricultural management activities listed in the Native Vegetation Act 2003.
- (28) The lessee shall not interfere with the timber on any of the land leased which is within a State forest, timber reserve or flora reserve unless authorisation has been obtained under the provisions of the Forestry Act 1916 and shall not prevent any person or persons duly authorised in that behalf from taking timber on the land leased. The lessee shall not have any property right in the timber on the land leased and shall not ringbark, kill, destroy or permit the killing or destruction of any timber unless authorised under the Forestry Act 1916 or unless approval has been issued in accordance with the Native Vegetation Act 2003, but the lessee may take

9 March 2007

such timber as the lessee may reasonably require for use on the land leased, or on any contiguous land held in the same interest, for building, fencing or firewood.

- (29) The lessee shall take all necessary steps to protect the land leased from bush fire.
- (30) The lessee shall, as the Commissioner may from time to time direct, foster and cultivate on the land leased such edible shrubs and plants as the Commissioner may consider can be advantageously and successfully cultivated.
- (31) Whenever so directed by the Commissioner, the lessee shall, on such part or parts of the land leased as shall be specified in the direction, carry out agricultural practices, or refrain from agricultural practices, of such types and for such periods as the Commissioner may in the direction specify.
- (32) The lessee shall not overstock, or permit or allow to be overstocked, the land leased and the decision of the Commissioner as to what constitutes overstocking shall be final and the lessee shall comply with any directions of the Commissioner to prevent or discontinue overstocking.
- (33) The lessee shall, if the Commissioner so directs, prevent the use by stock of any part of the land leased for such periods as the Commissioner considers necessary to permit of the natural reseeding and regeneration of vegetation and, for that purpose, the lessee shall erect within the time appointed by the Commissioner such fencing as the Commissioner may consider necessary.
- (34) The lessee shall furnish such returns and statements as the Commissioner may from time to time require on any matter connected with the land leased or any other land (whether within or outside the Western Division) in which the lessee has an interest.
- (35) The lessee shall, within such time as may be specified by the Commissioner take such steps and measures as the Commissioner shall direct to destroy vermin and such animals and weeds as may, under any Act, from time to time be declared (by declaration covering the land leased) noxious in the Gazette and shall keep the land free of such vermin and noxious animals and weeds during the currency of the lease to the satisfaction of the Commissioner.
- (36) The lessee shall not remove or permit any person to remove gravel, stone, clay, shells or other material for the purpose of sale from the land leased unless the lessee or the person is the holder of a quarry license under regulations made under the Crown Lands Act 1989 or, in respect of land in a State forest, unless the lessee or the person is the holder of a forest materials licence under the Forestry Act 1916, and has obtained the special authority of the Minister to operate on the land, but the lessee may, with the approval of the Commissioner, take from the land such gravel, stone, clay, shells or other material for building and other purposes upon the land as may be required by the lessee.
- (37) The lessee shall comply with the provisions of the Protection of the Environment Operations Act 1997 particularly in relation to disposal of tailwaters or

waters which may be contaminated with fertiliser, herbicide or pesticide or similar chemicals.

- (38) The lessee shall not clear any native vegetation within the area shown cross- hatched on the diagram hereunder unless written approval has been granted by the local Catchment Management Authority.
- (39) The lessee shall ensure that cultivation and associated activities do not interfere with any road formation within the allowable area.
- (40) Incised drainage lines, other than man made structures, which carry water after storms shall be left uncultivated in the channels and for a distance of 20 metres on either side of the banks of the channels except when the Western Lands Commissioner specifies otherwise.
- (41) The lessee shall undertake any fuel management and/or provision of fire trail access in accordance with fire mitigation measures to the satisfaction of the local bushfire authority.
- (42) Aboriginal Sites are protected under the National Parks and Wildlife Act 1974, and are extremely vulnerable to many kinds of agricultural development.

Should any Aboriginal archaeological relics or sites be uncovered during the proposed works, work is to cease immediately. The lessee must consider the requirements of the National Parks and Wildlife Act 1974 with regard to Aboriginal relics. Under Section 90 it is an offence to damage or destroy relics without prior consent of the Director-General of the National Parks and Wildlife Service (NPWS). If a site is discovered the lessee should contact the Manager, Cultural Heritage Unit, National Parks and Wildlife Services on Phone (02) 6883 5324 OR AT 58-62 Wingewarra St, Dubbo.

- (43) The lessee shall establish windbreaks at his/her own expense, as may be ordered by the Western Lands Commissioner to provide adequate protection of the soil.
- (44) The lessee shall ensure that stubble and other crop residue is retained on the soil surface and shall not be burnt, except with the approval of the Western Lands Commissioner or his delegate. Where such approval is granted and stubble burning is carried out with the approval as per requirements of the NSW Rural Fire Services.
- (45) The lessee shall undertake any appropriate measures, at his/her own expense, ordered by the Commissioner to rehabilitate any degraded cultivated areas.
- (46) Irrigation water is not to be permanently transferred from the lease without the prior permission of the Western Lands Commissioner.
- (47) Disposal of tailwater into creeks and rivers is controlled by the Environment Protection Authority under the Clean Waters Act. Before disposing of any tailwater or water which may be contaminated with fertiliser, herbicide or pesticide the Environment Protection Authority must be contacted.

#### 1731

#### **ERRATUM**

IN the New South Wales Government Gazette of 3 November 2006, Folio 9457, under the heading "Addition to Reserved Crown Land", the Schedule is amended to read as follows:

> TONY KELLY, M.L.C., Minister for Lands

#### **SCHEDULE**

#### COLUMN 1

Administrative District: Walgett. Local Government Area: Walgett.

#### COLUMN 2

Crown Land reserved for future public requirements by notification in the New South Wales Government Gazette of 31 March 2006 as Reserve No. 1011448.

#### ASSIGNMENT OF NAME TO A RESERVE TRUST

PURSUANT to clause 4 (3) of Schedule 8 to the Crown Lands Act 1989, the name specified in Column 1 of the Schedule hereunder is assigned to the reserve trust constituted as trustee of the reserve specified opposite thereto in Column 2 of the Schedule.

> TONY KELLY, M.L.C., Minister for Lands

#### **SCHEDULE**

COLUMN 1 Wentworth Aviation Purposes Reserve Trust

COLUMN 1

Philip John

(new member),

(new member),

O'HALLORAN

(re-appointment), Anthony Francis O'HALLORAN

(re-appointment).

Timothy Raymond

Peter Joseph

JACKSON

PIPPIN

### COLUMN 2

Reserve No. 96481 Public Purpose: Aviation Purposes Notified: 3 December 1982 File Reference: WL86R51/3

#### APPOINTMENT OF TRUST BOARD MEMBERS

PURSUANT to section 93 of the Crown Lands Act 1989, the persons whose names are specified in Column 1 of the Schedules hereunder, are appointed for the terms of office specified thereunder, as members of the trust board for the reserve trust specified opposite thereto in Column 2, which has been established and appointed as trustee of the reserve referred to opposite thereto in Column 3 of the Schedules.

TONY KELLY, M.L.C.,
Minister for Lands

#### SCHEDULE 1

COLUMN 2

Homebush

Recreation

Reserve.

COLUMN 3

Reserve No.: 97957. Public Purpose: Public recreation. Notified: 18 October 1985. File No.: WL90 R 33/2.

#### Term of Office

For a term commencing the date of this notice and expiring 26 December 2011.

#### **SCHEDULE 2** COLUMN 1 COLUMN 2 COLUMN 3 Adam Ivanhoe Public Reserve No.: 85525. HUTCHINSON Hall Reserve Public Purpose: Hall. Notified: 5 November 1965. (new member), Trust. File No.: WL96 R 78/1. Fay Lorraine LINNETT (new member), Clive Maxwell LINNETT (re-appointment), Janice Ann LONGFELLOW (re-appointment), Raymond John LONGFELLOW (re-appointment).

Term of Office

For a term commencing the date of this notice and expiring 28 June 2011.

Locality: Walgett. Parish: Kigwigil. County: Finch. Lot 1952, DP 763834, Area: 1579 hectares, File No,: WL06 R 17.

#### ESTABLISHMENT OF RESERVE TRUST

PURSUANT to section 92 (1) of the Crown Lands Act 1989, the reserve trust specified in Column 1 of the Schedule hereunder is established under the name stated in that Column and is appointed as trustee of the reserve specified opposite thereto in Column 2 of the Schedule.

> TONY KELLY, M.L.C., Minister for Lands

#### **SCHEDULE**

COLUMN 1 White Cliffs Filtration Plant Reserve Trust

#### COLUMN 2

Reserve No. 26552 Public Purpose: Public **Buildings** Notified: 18 September 1897 File Ref.: WL06 R 20/1

#### APPOINTMENT OF CORPORATION TO MANAGE **RESERVE TRUST**

PURSUANT to section 95 of the Crown Lands Act 1989, the corporation specified in Column 1 of the Schedule hereunder is appointed to manage the affairs of the reserve trust specified opposite thereto in Column 2, which is trustee of the reserve referred to in Column 3 of the Schedule.

> TONY KELLY, M.L.C., Minister for Lands

#### **SCHEDULE**

COLUMN 1 Central Darling Shire Council

COLUMN 2 White Cliffs Filtration Plant Reserve Trust

COLUMN 3 Reserve No. 26552 Public Purpose: Public Buildings Notified: 18 September 1897 File Reference: WL06 R 20/1

**NEW SOUTH WALES GOVERNMENT GAZETTE No. 41** 

#### ALTERATION OF PURPOSE/CONDITIONS OF A WESTERN LANDS LEASE

IT is hereby notified that in pursuance of the provisions of Section 18J, Western Lands Act 1901, the purpose and conditions of the undermentioned Western Lands Lease have been altered as shown.

IAN MACDONALD, M.L.C., Minister for Natural Resources

Administrative District and Shire – Balranald Parishes – Koorakee, Maniette, Tittara and Werimble County – Taila

The purpose/conditions of Western Lands Lease 5054, being the land contained within Folio Identifier 6527/769343 has been altered from "Grazing" to "Grazing and Conservation" effective from 28 February 2007.

As a consequence of the alteration of purpose/conditions rent will be assessed annually in line with the Western Lands Act 1901 and Regulations.

The lease conditions have been altered by the inclusion of the special conditions following.

#### SPECIAL CONDITIONS ATTACHED TO WESTERN LANDS LEASE 5054

1. The lessee shall erect and maintain a domestic stockproof standard fence surrounding the area of 8498 ha shown hatched in diagram 1 hereunder and ensure the areas remain ungrazed by both domestic stock and feral animals.

2. The lessee shall not clear any vegetation or remove any timber within the areas shown hatched on the diagram hereunder unless written approval has been granted by either the Commissioner or the Minister.

3. The lessee shall manage the areas shown hatched on the diagram hereunder in accordance with best management practices specified in the document known as Sunnyside Station Property Vegetation Plan (Case No 647).

4. The Special Conditions above may be revoked, upon application by the lessee, when the Property Vegetation Plan (Case No 647) expires on the 3 May 2016.

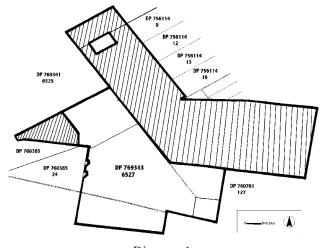


Diagram 1. Illustration defining the area affected by the change of lease purpose on Western Lands Lease 5054.

#### GRANTING OF A WESTERN LANDS LEASE

IT is hereby notified that under the provisions of Section 28A of the Western Lands Act 1901, the Western Lands Lease of the land specified has been granted to the undermentioned persons.

The lease is subject to the provisions of the Western Lands Act 1901 and the Regulations thereunder and to the special conditions, provisions, exceptions, covenants and reservations set out hereunder.

The land is to be used only for the purpose for which the lease is granted.

All amounts due and payable to the Crown must be paid to the Department of Lands by the due date.

IAN MACDONALD, M.L.C., Minister for Natural Resources

Administrative District – Broken Hill Shire – Unincorporated Parish – Bray, County – Yancowinna

Western Lands Lease 14591 was granted to Gillian Mary NELSON, comprising Lot 6431, DP 767294 (folio identifier 6431/767294) of 16.39 hectares at Silverton, for the purpose of "Accommodation Paddock" for a term of 20 years commencing 1 March 2007 and expiring 28 February 2027. Papers: WLL 14591

#### CONDITIONS AND RESERVATIONS ATTACHED TO WESTERN LANDS LEASE 14591

- (1) In the conditions annexed to the lease, the expression "the Minister" means the Minister administering the Western Lands Act 1901, and any power, authority, duty or function conferred or imposed upon the Minister by or under those conditions may be exercised or performed either by the Minister or by such officers of the Department of Infrastructure, Planning and Natural Resources as the Minister may from time to time approve.
- (2) In these conditions and reservations the expression "the Commissioner" means the Commissioner charged with the administration of the Western Lands Act 1901 ("the Act") in accordance with section 4 (2) of the Act.
- (3) (a) For the purposes of this clause the term Lessor shall include Her Majesty the Queen Her Heirs and Successors the Minister and the agents servants employees and contractors of the Lessor Her Majesty Her Majesty's Heirs and Successors and the Minister.
  - (b) The lessee covenants with the Lessor to indemnify and keep indemnified the Lessor from and against all claims for injury loss or damage suffered by any person or body using or being in or upon the Premises or any adjoining land or premises of the Lessor arising out of the Holder's use of the Premises and against all liabilities for costs charges and expenses incurred by the Lessor in respect of the claim of any such person or body except to the extent that any such claims and demands arise wholly from any negligence or wilful act or omission on the part of the Lessor.

- (c) The indemnity contained in this clause applies notwithstanding that this Lease authorised or required the lessee to undertake or perform the activity giving rise to any claim for injury loss or damage.
- (d) The lessee expressly agrees that the obligations of the Holder under this clause shall continue after the expiration or sooner determination of this Lease in respect of any act deed matter or thing occurring before such expiration or determination.
- (4) The rent of the lease shall be assessed in accordance with Part 6 of the Western Lands Act 1901.
- (5) The rent shall be due and payable annually in advance on 1 July in each year.
- (6) (a) "GST" means any tax on goods and/or services, including any value-added tax, broad-based consumption tax or other similar tax introduced in Australia.
   "GST law" includes any Act, order, ruling or

regulation, which imposes or otherwise deals with the administration or imposition of a GST in Australia.

- (b) Notwithstanding any other provision of this Agreement:
  - (i) If a GST applies to any supply made by either party under or in connection with this Agreement, the consideration provided or to be provided for that supply will be increased by an amount equal to the GST liability properly incurred by the party making the supply.
  - (ii) If the imposition of a GST or any subsequent change in the GST law is accompanied by or undertaken in connection with the abolition of or reduction in any existing taxes, duties or statutory charges (in this clause "taxes"), the consideration payable by the recipient of the supply made under this Agreement will be reduced by the actual costs of the party making the supply that are reduced directly or indirectly as a consequence of the abolition of or reduction in taxes.
- (7) The lessee shall pay all rates and taxes assessed on or in respect of the land leased during the currency of the lease.
- (8) The lessee shall hold and use the land leased bona fide for the lessee's own exclusive benefit and shall not transfer, convey or assign the land or any portion thereof without having first obtained the written consent of the Minister.
- (9) The lessee shall not enter into a sublease of the land leased unless the sublease specifies the purpose for which the land may be used under the sublease, and it is a purpose which is consistent with the purpose for which the land may be used under this lease.
- (10) If the lessee enters into a sublease of the land leased, the lessee must notify the Commissioner of the granting of the sublease within 28 days after it is granted.
- (11) The land leased shall be used only for the purpose of Accommodation Paddock.

- (12) The lessee shall maintain and keep in reasonable repair all improvements on the land leased during the currency of the lease and shall permit the Minister or the Commissioner or any person authorised by the Minister or the Commissioner at all times to enter upon and examine the whole or any part of the land leased and the buildings or other improvements thereon.
- (13) All minerals within the meaning of the Mining Act 1992, and all other metals, gemstones and semiprecious stones, which may be in, under or upon the land leased are reserved to the Crown and the lessee shall permit any person duly authorised in that behalf to enter upon the land leased and search, work, win and remove all or any minerals, metals, gemstones and semiprecious stones in, under or upon the land leased.
- (14) Mining operations may be carried on, upon and in the lands below the land leased and upon and in the lands adjoining the land leased and the lands below those lands and metals and minerals may be removed therefrom and the Crown and any lessee or lessees under any Mining Act or Acts shall not be subject to any proceedings by way of injunction or otherwise in respect of or be liable for any damage occasioned by the letting down, subsidence or lateral movement of the land leased or any part thereof or otherwise by reason of the following acts and matters, that is to say, by reason of the Crown or any person on behalf of the Crown or any lessee or lessees, having worked now or hereafter working any mines or having carried on or now or hereafter carrying on mining operations or having searched for, worked, won or removed or now or hereafter searching for, working, winning or removing any metals or minerals under, in or from the lands lying beneath the land leased or any part thereof, or on, in, under or from any other lands situated laterally to the land leased or any part thereof or the lands lying beneath those lands, and whether on or below the surface of those other lands and by reason of those acts and matters or in the course thereof the Crown reserves the liberty and authority for the Crown, any person on behalf of the Crown and any lessee or lessees from time to time to let down without payment of any compensation any part of the land leased or of the surface thereof.
- (15) The lessee shall comply with the provisions of the Local Government Act 1993, and of the ordinances made thereunder.
- (16) The lessee shall ensure that the land leased is kept in a neat and tidy condition to the satisfaction of the Commissioner and not permit refuse to accumulate on the land.
- (17) Upon termination or forfeiture of the lease the Commissioner may direct that the former lessee shall remove any structure or material from the land at his own cost and without compensation. Where such a direction has been given the former lessee shall leave the land in a clean and tidy condition free from rubbish and debris.
- (18) The lessee shall, within 1 year from the date of commencement of the lease or such further period as the Commissioner may allow, enclose the land leased, either separately or conjointly with other lands held in the same interest, with a suitable fence to the satisfaction of the Commissioner.

- (19) The lessee shall not obstruct or interfere with any reserves, roads or tracks on the land leased, or the lawful use thereof by any person.
- (20) The lessee shall erect gates on roads within the land leased when and where directed by the Commissioner for public use and shall maintain those gates together with approaches thereto in good order to the satisfaction of the Commissioner.
- (21) The right is reserved to the public of free access to, and passage along, the bank of any watercourse adjoining the land leased and the lessee shall not obstruct access or passage by any member of the public to or along the bank.
- (22) Any part of a reserve for travelling stock, camping or water supply within the land leased shall, during the whole currency of the lease, be open to the use of bona fide travellers, travelling stock, teamsters and carriers without interference or annoyance by the lessee and the lessee shall post in a conspicuous place on the reserve a notice board indicating for public information the purpose of such reserve and, in fencing the land leased, the lessee shall provide gates and other facilities for the entrance and exit of travelling stock, teamsters and others. The notice board, gates and facilities shall be erected and maintained to the satisfaction of the Commissioner. The lessee shall not overstock, wholly or in part, the areas leased within the reserve, the decision as to overstocking resting with the Commissioner.
- (23) The Crown shall not be responsible to the lessee or the lessee's successors in title for provision of access to the land leased.
- (24) The lessee shall comply with requirements of section 18DB of the Western Lands Act 1901 which provides that, except in the circumstances referred to in subsection (4) of that section, any native vegetation on the land the subject of the lease, and any part of the land that is protected land, must not be cleared except in accordance with the Native Vegetation Conservation Act 1997.
- (25) The lessee shall comply with requirements of section 18DA of the Western Lands Act 1901 which provides that except in circumstances referred to in subsection (3) of that section, cultivation of the land leased or occupied may not be carried out unless the written consent of the Department has first been obtained and any condition to which the consent is subject under sub section (6) is complied with.
- (26) Notwithstanding any other condition annexed to the lease, the lessee shall, in removing timber for the purpose of building, fencing or firewood, carefully preserve all timber, scrub, vegetative cover and any regeneration thereof (except noxious plants and those "woody weeds" specified in Clause 28(1) and parts 9 and 13 in Schedule 4 of the Regulations) on the following parts of the land leased:
  - (a) between the banks of, and within strips at least 20 metres wide along each bank of, any creek or defined watercourse;
  - (b) within strips at least 30 metres wide on each side of the centre line of any depression, the sides of which have slopes in excess of 1 (vertically)

in 4 (horizontally), that is, approximately 14 degrees;

- (c) where the slopes are steeper than 1 (vertically) in 3 (horizontally), that is, approximately 18 degrees;
- (d) within strips not less than 60 metres wide along the tops of any ranges and main ridges;
- (e) not in contravention of section 21CA of the Soil Conservation Act 1938.
   In addition to the foregoing requirements of this

In addition to the foregoing requirements of this condition, the lessee shall preserve on so much of the land leased as is not the subject of a clearing licence (where possible, in well distributed clumps or strips) not less than an average of 30 established trees per hectare, together with any other timber, vegetative cover or any regeneration thereof which may, from time to time, be determined by the Commissioner to be useful or necessary for soil conservation or erosion mitigation purposes or for shade and shelter.

- (27) The lessee shall not interfere with the timber on any of the land leased which is within a State forest, timber reserve or flora reserve unless authorisation has been obtained under the provisions of the Forestry Act 1916 and shall not prevent any person or persons duly authorised in that behalf from taking timber on the land leased. The lessee shall not have any property right in the timber on the land leased and shall not ringbark, kill, destroy or permit the killing or destruction of any timber unless authorised under the Forestry Act 1916 or unless a clearing licence has been issued pursuant to section 18DB of the Western Lands Act 1901, but the lessee may take such timber as the lessee may reasonably require for use on the land leased, or on any contiguous land held in the same interest, for building, fencing or firewood.
- (28) The lessee shall take all necessary steps to protect the land leased from bush fire.
- (29) The lessee shall, as the Commissioner may from time to time direct, foster and cultivate on the land leased such edible shrubs and plants as the Commissioner may consider can be advantageously and successfully cultivated.
- (30) Whenever so directed by the Commissioner, the lessee shall, on such part or parts of the land leased as shall be specified in the direction, carry out agricultural practices, or refrain from agricultural practices, of such types and for such periods as the Commissioner may in the direction specify.
- (31) The lessee shall not overstock, or permit or allow to be overstocked, the land leased and the decision of the Commissioner as to what constitutes overstocking shall be final and the lessee shall comply with any directions of the Commissioner to prevent or discontinue overstocking.
- (32) The lessee shall, if the Commissioner so directs, prevent the use by stock of any part of the land leased for such periods as the Commissioner considers necessary to permit of the natural reseeding and regeneration of vegetation and, for that purpose, the lessee shall erect within the time appointed by the Commissioner such fencing as the Commissioner may consider necessary.

- (33) The lessee shall furnish such returns and statements as the Commissioner may from time to time require on any matter connected with the land leased or any other land (whether within or outside the Western Division) in which the lessee has an interest.
- (34) The lessee shall, within such time as may be specified by the Commissioner take such steps and measures as the Commissioner shall direct to destroy vermin and such animals and weeds as may, under any Act, from time to time be declared (by declaration covering the land leased) noxious in the Gazette and shall keep the land free of such vermin and noxious animals and weeds during the currency of the lease to the satisfaction of the Commissioner.
- (35) The lessee shall not remove or permit any person to remove gravel, stone, clay, shells or other material for the purpose of sale from the land leased unless the lessee or the person is the holder of a quarry license under regulations made under the Crown Lands Act 1989 or, in respect of land in a State forest, unless the lessee or the person is the holder of a forest materials licence under the Forestry Act 1916, and has obtained the special authority of the Minister to operate on the land, but the lessee may, with the approval of the Commissioner, take from the land such gravel, stone, clay, shells or other material for building and other purposes upon the land as may be required by the lessee.
- (36) The lessee shall comply with the provisions of the Protection of the Environment Operations Act 1997.

### **Department of Natural Resources**

#### WATER MANAGEMENT ACT 2000

HUNTER VALLEY ENERGY COAL LIMITED has submitted an application for a Water Supply Works approval under section 92 of the Water Management Act 2000, in the Hunter Regulated River Water Source.

The applciation is for a new Pumping Plant with a capacity of 200 litres per second (upgrade of existing works), at Lot 2//387021 in the Parish of Brougham, County of Durham.

Any inquiries regarding the above should be directed to the undersigned on (02) 4904 2578.

Written and signed objections (fax or e-mail is not acceptable), specifying the grounds for the objection, must be lodged with the Department before close of business on the 28 March 2007. Please quote the application number 678 on all correspondence.

BRUCE WESTBROOK, Licensing Officer

Department of Natural Resources, PO Box 2213, Dangar NSW 2309.

#### WATER ACT 1912

APPLICATIONS for licences under section 10 of Part 2 of the Water Act 1912, have been received as follows:

Mouhamad EL-CHEIKH and Mona EL-CHEIKH for a pump on an unnamed watercourse on Lot 1//748583, Parish of Popran, County of Northumberland, for irrigation of 12 hectares (orchard and vegetables) (split of existing licence 20SL040071) (Reference: 20SL061716).

Duncan James OVERTON for a pump on the Williams River on Lot 24//6253, Parish of Fosterton, County of Gloucester, for irrigation of 13.5 hectares (improved pasture) (to combine and replace existing licence 20SL024821 following permanent water transfer from 20SL060398) (Reference: 20SL061701).

Douglas Noel ASHCROFT for a pump on Howes Lagoon on Lot 1//995999, Parish of Maitland, County of Northumberland, for irrigation of 12 hectares (lucerne) (new licence – existing pumping restrictions will apply) (Reference: 20SL061706).

Michelle Mai COCKBAIN for a dam on an unnamed watercourse on Lot 131//1041937, Parish of Butterwick, County of Durham, for conservation of water for stock and domestic purposes (new licence) (Reference: 20SL061713).

Any inquiries regarding the above should be directed to Brian McDougall (02) 4904 2546.

Written objections specifying grounds thereof must be lodged with the Department within 28 days of the date of this publication as prescribed by the Act.

> ESTELLE AVERY, A/Team Leader, Water Access, Licensing North

Department of Natural Resources, PO Box 2213, Dangar NSW 2309.

#### WATER ACT 1912

AN application for a licence under Part 2 of the Water Act 1912, being within a proclaimed (declared) local area under section 5(4) of the Act.

An application for a licence under section 10 of Part 2 of the Water Act 1912, has been received as follows:

#### Lachlan River Valley

Elaine PEARCE for an 80mm centrifugal pump on the Belubula River, on Lot 21, DP 750368, Parish of Canowindra, County of Bathurst, for water supply for stock, domestic and irrigation purposes, 40.50 hectares (lucerne) (replacement licence – change of purpose, additional purpose to include stock and domestic, increase in entitlement for stock and domestic purposes only) (Reference: 70SL091098) (GA2:524321).

Written Objections specifying grounds thereof, may be made by any statutory authority or local occupier within the proclaimed local area whose interests may be effected must be lodged with the Department within 28 days of the date of this publication as prescribed by the Act.

> VIV RUSSELL, Manager, Licensing Unit, Compliance and Licensing Division

Department of Natural Resources, PO Box 136, Forbes NSW 2871 Tel.: (02) 6850 2800.

#### WATER ACT 1912

APPLICATIONS under Part 2, within proclaimed (declared) local areas under section 5 (4) of the Water Act 1912.

Applications for licences under section 10 for works within a proclaimed (declared) local area as generally described hereunder have been received from:

#### Macquarie River Valley

Peter Bryan ECCLESTON and Lucy Finette Taylor ECCLESTON for a pump on an unnamed watercourse, easement within Lot 4, DP 1013666, Parish of Anson, County of Bathurst, for water supply for stock and domestic purposes (new licence) (Reference: 80SL96261).

James Richard FLEMING for a pump on the Macquarie River, Crown Land fronting Lot 2, DP 794007, Parish of Forbes, County of Wellington, for water supply for stock purposes (new licence) (Reference: 80SL96262).

YUULONG PTY LIMITED for a pump on the Macquarie River, easement within Lot 220, DP 753233, Parish of Dubbo, County of Gordon, for water supply for stock and domestic purposes (new licence) (Reference: 80SL96263).

GA2:310231.

Any inquiries regarding the above should be directed to the undersigned (telephone: 6884 2560).

Written objections to the applications specifying grounds thereof, may be made by any statutory authority or local occupier within the proclaimed local (declared) area and must be lodged with the Departments Regional Office at Dubbo, within twenty-eight (28) days as prescribed by the Act.

> MELISSA ORR, Water Access Officer

Department of Natural Resources, PO Box 717, Dubbo NSW 2830.

#### WATER ACT 1912

AN application for a licence under Part 2 of the Water Act 1912, being within a proclaimed (declared) local area under section 5(4) of the Act.

An application for a licence under section 10 of Part 2 of the Water Act 1912, has been received as follows:

#### Namoi River Valley

John Winston THOMAS and Narelle Kaye THOMAS for a pump on the Peel River on Lot 11, DP 753851, Parish of Woolomol, County of Inglis, for irrigation of 10 hectares (60 megalitres) (pastures and lucerne) (new licence – subdivision of existing entitlement) (Local Office Reference: 90SL100926) (GA2:527905).

Written objections specifying grounds thereof may be made by any statutory authority or local occupier within the proclaimed local area, whose interests may be effected, must be lodged with the Department within 28 days of the date of this publication as prescribed by the Act.

> PETER CUELL, Acting Licensing Manager, Tamworth, Licensing North

Department of Natural Resources, PO Box 550, Tamworth NSW 2340.

#### WATER ACT 1912

APPLICATIONS for a new licence under section 10 of the Water Act 1912, as amended, has been received from:

C. A. C. H. RURAL HOLDINGS PTY LIMITED for a pump on the Wilsons River on Lot 26, DP 755728, Parish of North Codrington, County of Rous, for water supply for irrigation of 102 hectares (689 megalitres) (subdivision and amalgamation of existing licences – no increase in authorised area or entitlement) (Reference: 6324287) (GA2:476233).

C. A. C. H. RURAL HOLDINGS PTY LIMITED for a pump on the Wilsons River on Lot 26, DP 755728, Parish of North Codrington, County of Rous, for water supply for irrigation of 5 hectares (20 megalitres) (subdivision of existing licence – no increase in authorised area or entitlement) (Reference: 6324285) (GA2:476230).

C. A. C. H. RURAL HOLDINGS PTY LIMITED for a pump on the Wilsons River on Lot 26, DP 755728, Parish of North Codrington, County of Rous, for water supply for irrigation of 46.5 hectares (313 megalitres) (subdivision of existing licence – no increase in authorised area or entitlement) (Reference: 6324284) (GA2:476231).

C. A. C. H. RURAL HOLDINGS PTY LIMITED for a pump on the Wilsons River on Lot 26, DP 755728, Parish of North Codrington, County of Rous, for water supply for irrigation of 126 hectares (795 megalitres) (subdivision and amalgamation of existing licences – no increase in authorised area or entitlement) (Reference: 6324288) (GA2:476232).

Bede Peter James MAINEY and Trudy Joy MAINEY for a pump on the Macleay River on Lot 392, DP 701897, Parish of Kullatine, County of Dudley, for irrigation of 24 hectares (94 megalitres) (new licence – increase in authorised area, entitlement by way of permanent transfer and amalgamation with existing licence) (Reference: 6324289).

Brendan Francis O'BRIEN and Linda Susan O'BRIEN for a pump on the Macleay River on Lot 23, DP 793645, Parish of Kullatine, County of Dudley, for irrigation of 6 hectares (21 megalitres) (new licence – increase in authorised area, entitlement by way of permanent transfer) (Reference: 6324290).

Any enquiries regarding the above should be directed to the undersigned (telephone: [02] 6641 6500).

Written objections specifying the grounds thereof must be lodged within the 28 days of this publication as prescribed by the Act.

D. MILLING, Manager, Licensing (North)

Department of Natural Resources, Locked Bag 10, Grafton NSW 2460.

#### WATER ACT 1912

AN application for a licence under section 10 of Part 2 of the Water Act 1912, as amended, has been received as follows:

Frank Raymond IRVING for a pump on Brogo River, being Road Reserve 34506-1603, Parish of Brogo, County of Auckland, for farming (dairy washdown) and the irrigation of 40.0 hectares (replacement licence – replacing 10SL47655 due to a change of pump site – no increase in area or entitlement – not subject to the Brogo River embargo) (Reference: 10SL56746) (GA2:509174).

Written objections specifying grounds thereof must be lodged with the Department within 28 days of the date of this publication as prescribed by the Act.

> WAYNE RYAN, Natural Resource Project Officer, South Coast Region

Department of Natural Resources, PO Box 309, Nowra NSW 2541 Tel.: 4429 4442.

# **Department of Planning**



Armidale Local Environmental Plan 1988 (Amendment No 29)

under the

Environmental Planning and Assessment Act 1979

I, the Minister for Planning, make the following local environmental plan under the *Environmental Planning and Assessment Act 1979*. (TAM6364285/S69)

FRANK SARTOR, M.P., Minister for Planning

e06-010-16.p02

Clause 1 Armidale Local Environmental Plan 1988 (Amendment No 29)

# Armidale Local Environmental Plan 1988 (Amendment No 29)

under the

Environmental Planning and Assessment Act 1979

#### 1 Name of plan

This plan is Armidale Local Environmental Plan 1988 (Amendment No 29).

#### 2 Aims of plan

This plan aims to permit, with the consent of Armidale Dumaresq Council, development for the purposes of high technology industry, medical centres, professional consulting offices and technologists' consulting rooms and offices on Lot 2, DP 826910, 82 Glen Innes Road, Armidale.

#### 3 Land to which plan applies

This plan applies to Lot 2, DP 826910, 82 Glen Innes Road, Armidale.

#### 4 Amendment of Armidale Local Environmental Plan 1988

Armidale Local Environmental Plan 1988 is amended by inserting the following in appropriate numerical order in Schedule 2:

11. 82 Glen Innes Road,<br/>Armidale, being Lot 2,<br/>DP 826910.Development for the<br/>purposes of high technology<br/>industry, medical centres,<br/>professional consulting<br/>offices and technologists'<br/>consulting rooms and offices.



New South Wales

# Byron Local Environmental Plan 1988 (Amendment No 127)

under the

Environmental Planning and Assessment Act 1979

I, the Minister for Planning, make the following local environmental plan under the *Environmental Planning and Assessment Act 1979*. (GRA6323767/PC)

FRANK SARTOR, M.P., Minister for Planning

e06-203-09.p01

Clause 1 Byron Local Environmental Plan 1988 (Amendment No 127)

# Byron Local Environmental Plan 1988 (Amendment No 127)

under the

Environmental Planning and Assessment Act 1979

#### 1 Name of plan

This plan is Byron Local Environmental Plan 1988 (Amendment No 127).

#### 2 Aims of plan

- (1) This plan aims to amend Schedules 8 and 13 to *Byron Local Environmental Plan 1988* to allow, with the consent of Byron Shire Council, community title subdivision of the land to which this plan applies in accordance with the *Community Land Development Act 1989*, being land approved for multiple occupancy development into rural residential lots and common property.
- (2) This plan also effects minor law revision.

#### 3 Land to which plan applies

This plan applies to the following land in the local government area of Byron:

- (a) Lot 2, DP 606347, Natural Lane, Broken Head,
- (b) Lot 1, DP 815904, Friday Hut Road, Coorabell,
- (c) Lot 1, DP 748585, Prestons Lane, Tyagarah,
- (d) Lot 3, DP 592005, Picadilly Hill Road, Coopers Shoot,
- (e) Lot 5, DP 703261, Goonengerry Mill Road, Goonengerry,
- (f) Lot 10, DP 1044645, Wanganui Road, Huonbrook,
- (g) Lot 2, DP 606791, The Pocket Road, The Pocket,
- (h) Lot 2, DP 630987, Fowlers Lane, Bangalow,
- (i) parts of Lots 1 and 2, DP 1018475, Teak Road, Federal, as shown edged heavy black on the map marked "Byron Local Environmental Plan 1988 (Amendment No 127)" deposited in the office of Byron Shire Council.

Byron Local Environmental Plan 1988 (Amendment No 127)

Clause 4

4 Amendment of Byron Local Environmental Plan 1988

Byron Local Environmental Plan 1988 is amended as set out in Schedule 1.

Byron Local Environmental Plan 1988 (Amendment No 127)

Schedule 1 Amendments

#### Schedule 1 Amendments

(Clause 4)

#### [1] Clause 5 Definitions

Insert "(c)" before "a reference to land within" in clause 5 (2).

#### [2] Clause 5 (2)

Insert "and" after "the purpose" and "of the council" wherever occurring.

#### [3] Clause 5 (2) (e)

Insert at the end of clause 5 (2) (d):

, and

(e) a reference to a report, study, strategy or plan referred to in clause 2A (2) is a reference to such a report, study, strategy or plan in force from time to time and deposited in the office of the council.

#### [4] Schedule 8 Land referred to in clause 29

Insert in appropriate order:

- 55 Lot 2, DP 606347, Natural Lane, Broken Head, for the purpose of a rural community title settlement that complies with the provisions of the *Byron Rural Settlement Strategy 1998*, as in force at the commencement of *Byron Local Environmental Plan 1988 (Amendment No 127)*, but only if:
  - (a) the council is satisfied that:
    - (i) the land is to be subdivided under the *Community Land Development Act 1989* to create a neighbourhood scheme under which a maximum of 6 neighbourhood lots and one lot that is neighbourhood property are created, and
    - (ii) the neighbourhood lots are to be developed for rural residential purposes, and no more than one dwelling is to be erected on each of the neighbourhood lots, and
    - (iii) the neighbourhood property is to be developed for the purpose of agriculture, environmental repair and ancillary utilities or community facilities, and

1744

Byron Local Environmental Plan 1988 (Amendment No 127)

Amendments

Schedule 1

- (iv) no part of the neighbourhood property is to be developed (including by further subdivision) for the purpose of holiday cabins or rural tourist facilities, and
- (v) development of the land is in accordance with a neighbourhood management statement that includes provisions for environmental management and enhancement, and
- (b) the provisions for environmental management and enhancement to be included in the neighbourhood management statement address the following:
  - (i) the aims and objectives of environmental rehabilitation as they relate to flora and fauna communities and habitats,
  - (ii) the objectives and provisions of the *Byron Biodiversity Conservation Strategy 2004*, and
- (c) the provisions for environmental management and enhancement to be included in the neighbourhood management statement require the following:
  - (i) all plantings to be undertaken in priority areas for environmental repair to ensure the expansion of the following:
    - (A) wildlife corridors and connecting areas between vegetation remnants,
    - (B) existing vegetation remnants,
    - (C) habitats for threatened species and plant communities,
    - (D) riparian areas adjoining watercourses,
  - (ii) all plantings to be based on locally sourced species, and
- (d) the provisions for environmental management and enhancement to be included in the neighbourhood management statement include the following:
  - (i) a detailed planting strategy incorporating the following:
    - (A) planting site preparation,
    - (B) specific locations,
    - (C) spacing and density,
    - (D) a species list,
    - (E) mature heights of tree and shrub species to be planted,

#### Byron Local Environmental Plan 1988 (Amendment No 127)

Schedule 1 Amendments

- (F) establishment of planting areas,
- (G) expected completion date for planting activities,
- (H) a weed maintenance program,
- (ii) a detailed regeneration and rehabilitation strategy incorporating the following:
  - (A) areas for regeneration and rehabilitation work,
  - (B) the activities proposed in each area,
  - (C) priority areas and timeframes for implementation in those areas.

# [5] Schedule 13 Community title subdivision of multiple occupancy development

Insert after item 6 under the headings "Item", "Land" and "Description of development", respectively:

7	Lot 1, DP 815904, Friday Hut Road, Coorabell	Neighbourhood scheme creating 3 neighbourhood lots ranging in size from 0.4 to 0.8 hectare, with no more than one dwelling to be erected on each lot, and one lot of neighbourhood property.
8	Lot 1, DP 748585, Prestons Lane, Tyagarah	Neighbourhood scheme creating 11 neighbourhood lots ranging in size from 0.25 to 0.5 hectare, with no more than one dwelling to be erected on each lot, and one lot of neighbourhood property.
9	Lot 3, DP 592005, Picadilly Hill Road, Coopers Shoot	Neighbourhood scheme creating 4 neighbourhood lots ranging in size from 0.6 to 2.7 hectares, with no more than one dwelling to be erected on each lot, and one lot of neighbourhood property.
10	Lot 5, DP 703261, Goonengerry Mill Road, Goonengerry	Neighbourhood scheme creating 7 neighbourhood lots ranging in size from 0.6 to 2.5 hectares, with no more than one dwelling to be erected on each lot, and one lot of neighbourhood property.
11	Lot 10, DP 1044645, Wanganui Road, Huonbrook	Neighbourhood scheme creating 4 neighbourhood lots ranging in size from 0.5 to 1.0 hectare, with no more than one dwelling to be erected on each lot, and one lot of neighbourhood property.

Byron Local Environmental Plan 1988 (Amendment No 127)

Amendmen	ts	Schedule 1
12	Lot 2, DP 606791, The Pocket Road, The Pocket	Neighbourhood scheme creating 3 neighbourhood lots ranging in size from 0.4 to 0.8 hectare, with no more than one dwelling to be erected on each lot, and one lot of neighbourhood property.
13	Lot 2, DP 630987, Fowlers Lane, Bangalow	Neighbourhood scheme creating 4 neighbourhood lots ranging in size from 0.8 to 3.6 hectares, with no more than one dwelling to be erected on each lot, and one lot of neighbourhood property.
14	Parts of Lots 1 and 2, DP 1018475, Teak Road, Federal, as shown edged heavy black on the map marked "Byron Local Environmental Plan 1988 (Amendment No 127)"	Neighbourhood scheme creating 9 neighbourhood lots ranging in size from 0.3 to 0.9 hectare, with no more than one dwelling to be erected on each lot, and one lot of neighbourhood property.

# **Department of Primary Industries**

## FISHERIES MANAGEMENT ACT 1994 FISHERIES MANAGEMENT (AQUACULTURE) REGULATION 2002

Clause 37 (3) – Notice of Granting of Class 1 Aquaculture Lease

THE Minister has granted the following Class 1 Aquaculture Lease:

AL05/021 within the estuary of the Crookhaven River, having an area of 1.0252 hectares to Edward ALLEN, Shirley ALLEN, Brian ALLEN and Barry ALLEN of Greenwell Point NSW, for a term of 15 years expiring on 14 December 2021.

AL05/001 within the estuary of the Clyde River, having an area of 1.6833 hectares to Andrew KASKOUTAS and Maria KASKOUTAS of Batemans Bay NSW, for a term of 15 years expiring on 15 December 2021.

Clause 39 (4) – Notice of Aquaculture Lease Renewal

THE Minister has renewed the following Class 1 Aquaculture Leases:

OL77/101 within the estuary of the Hawkesbury River, having an area 0.7853 hectares to AGLIGN PTY LTD as Trustee for Mattamatta Oysters Trust of Brooklyn NSW, for a term of 15 years expiring on 10 October 2022.

OL75/152 within the estuary of the Macleay River, having an area of 1.9615 hectares to Greg TUNNINGLEY and Jodie TUNNINGLEY of South West Rocks NSW, for a term of 15 years expiring on 30 June 2022.

OL76/071 within the estuary of the Macleay River, having an area of 0.5723 hectares to Greg TUNNINGLEY and Jodie Tunningley of South West Rocks NSW, for a term of 15 years expiring on 30 June 2022.

OL77/107 within the estuary of the Clyde River, having an area 1.6381 hectares to Rodney ELLIOT of Batemans Bay NSW, for a term of 15 years expiring on 10 December 2021.

OL86/178 within the estuary of the Macleay River, having an area 1.9823 hectares to John ELFORD of Arakoon NSW, for a term of 15 years expiring on 8 July 2021.

AL00/036 within the estuary of Port Stephens, having an area 8.8244 hectares to PORT STEPHENS PEARLS PTY LTD of Soldiers Point NSW, for a term of one (1) year expiring on 31 December 2007.

OL75/129 within the estuary of the Hawkesbury River, having an area 5.7057 hectares to Peter BARCLAY of Forster NSW, for a term of 15 years expiring on 25 July 2021.

OL75/132 within the estuary of the Hawkesbury River, having an area 0.8351 hectares to Peter BARCLAY of Forster NSW, for a term of 15 years expiring on 25 July 2021.

OL76/022 within the estuary of Brisbane Water, having an area 0.2811 hectares to Allan FERGUSON and Judith FERGUSON of Empire Bay NSW, for a term of 15 years expiring on 26 January 2022.

OL75/203 within the estuary of the Conjola River, having an area 2.2683 hectares to RSM BIRD CAMERON PARTNERS, Appointed Administrator, of Canberra ACT, for a term of 15 years expiring on 5 July 2021. OL76/008 within the estuary of the Conjola River, having an area 1.0857 hectares to RSM BIRD CAMERON PARTNERS, Appointed Administrator, of Canberra ACT, for a term of 15 years expiring on 3 November 2021.

OL57/321 within the estuary of the Clyde River, having an area of 0.4789 hectares to Stephen Michael SHEA of Braidwood NSW, for a term of 15 years expiring on 17 October 2021.

BILL TALBOT, Director, Fisheries Conservation and Aquaculture Branch, Agriculture, Fisheries and Regional Relations Division, NSW Department of Primary Industries

#### MINERAL RESOURCES

NOTICE is given that the following applications have been received:

# EXPLORATION LICENCE APPLICATIONS

#### (07-130)

No. 3026, CLANCY EXPLORATION PTY LTD (ACN 105 578 756), area of 3 units, for Group 1, dated 22 February 2007. (Orange Mining Division).

### (07-131)

No. 3027, CENTRAL WEST GOLD NL (ACN 003 078 591), area of 6 units, for Group 1, dated 22 February 2007. (Cobar Mining Division).

#### (07-132)

No. 3028, MINOTAUR OPERATIONS PTY LTD (ACN 108 925 284), area of 55 units, for Group 1, dated 23 February 2007. (Broken Hill Mining Division).

#### (07-133)

No. 3029, NOAH RESOURCES NL (ACN 118 913 232), area of 72 units, for Group 1, dated 23 February 2007. (Wagga Wagga Mining Division).

#### (07-134)

No. 3030, NOAH RESOURCES NL (ACN 118 913 232), area of 65 units, for Group 1, dated 23 February 2007. (Wagga Wagga Mining Division).

#### (07-135)

No. 3031, NOAH RESOURCES NL (ACN 118 913 232), area of 32 units, for Group 1, dated 23 February 2007. (Wagga Wagga Mining Division).

#### (07-136)

No. 3032, CTK CONSTRUCTIONS PTY LTD (ACN 001 889 836), area of 5 units, for Group 2, dated 24 February 2007. (Coffs Harbour Mining Division).

## (07-138)

No. 3033, James Albert William HALL and Alfred BOUQUET, area of 1 units, for Group 1, dated 22 February 2007. (Armidale Mining Division).

## (07-139)

No. 3034, ROBERTS CONSULTING PTY LTD (ACN 105 435 050), area of 43 units, for Group 1, dated 1 March 2007. (Orange Mining Division).

## (07-140)

No. 3035, CLUFF MINERALS (AUST) PTY LTD (ACN 002 091 330), area of 100 units, for Group 1, dated 2 March 2007. (Orange Mining Division).

#### (07-141)

No. 3036, CLUFF MINERALS (AUST) PTY LTD (ACN 002 091 330), area of 100 units, for Group 1, dated 2 March 2007. (Orange Mining Division).

#### (07-142)

No. 3037, CLUFF MINERALS (AUST) PTY LTD (ACN 002 091 330), area of 99 units, for Group 1, dated 2 March 2007. (Inverell Mining Division).

#### (07-143)

No. 3038, CENTRAL WEST GOLD NL (ACN 003 078 591), area of 6 units, for Group 1, dated 2 March 2007. (Cobar Mining Division).

#### (07-144)

No. 3039, CLANCY EXPLORATION PTY LTD (ACN 105 578 756), area of 84 units, for Group 1, dated 6 March 2007. (Orange Mining Division).

#### MINING LEASE APPLICATION

#### (07-1369)

No. 301, THE WALLERAWANG COLLIERIES LTD (ACN 000 001 436), area of about 2500 square metres, to mine for coal, dated 23 February 2007. (Orange Mining Division).

IAN MACDONALD, M.L.C., Minister for Mineral Resources

NOTICE is given that the following applications have been granted:

#### **EXPLORATION LICENCE APPLICATIONS**

#### (06-83)

No. 2666, now Exploration Licence No. 6717, OROYA MINING LIMITED (ACN 009 146 794), County of Auckland, Map Sheet (8823), area of 98 units, for Group 1, dated 7 February 2007, for a term until 6 February 2009.

#### (06-104)

No. 2684, now Exploration Licence No. 6718, PROTO RESOURCES AND INVESTMENTS LTD (ACN 108 507 517), County of Tongowoko, Map Sheet (7239, 7339), area of 79 units, for Group 1, dated 7 February 2007, for a term until 6 February 2009.

#### (06-146)

No. 2723, now Exploration Licence No. 6697, DEFIANCE RESOURCES LTD (ACN 119 700 220), County of Kennedy, Map Sheet (8432), area of 30 units, for Group 1, dated 10 January 2007, for a term until 9 January 2009.

#### (06-4088)

No. 2794, now Exploration Licence No. 6699, STANNUM PTY LTD (ACN 121 771 695), Counties of Blaxland and Cunningham, Map Sheet (8132, 8232), area of 51 units, for Group 1, dated 10 January 2007, for a term until 9 January 2009.

#### (06-4116)

No. 2822, now Exploration Licence No. 6710, PLATSEARCH NL (ACN 003 254 395), County of Robinson, Map Sheet (8035, 8135), area of 91 units, for Group 1, dated 1 February 2007, for a term until 31 January 2009.

#### (06-4118)

No. 2824, now Exploration Licence No. 6711, PLATSEARCH NL (ACN 003 254 395), Counties of Canbelego and Cowper, Map Sheet (8135, 8136), area of 100 units, for Group 1, dated 1 February 2007, for a term until 31 January 2009.

#### (06-4172)

No. 2875, now Exploration Licence No. 6712, FOUR POINTS EXPLORATION LIMITED (ACN 101 168 343), Counties of Fitzgerald and Ularara, Map Sheet (7538, 7637, 7638), area of 80 units, for Group 6, dated 1 February 2007, for a term until 31 January 2009.

#### MINERAL CLAIM APPLICATION

(05-276)

Orange No. 85, now Mineral Claim No. 316 (Act 1992) George Noel RAWLINSON, Parish of Lewis, County of Wellington, area of about 2 hectares, to mine for gold, dated 14 February 2007, for a term until 13 February 2012.

> IAN MACDONALD, M.L.C., Minister for Mineral Resources

NOTICE is given that the following applications have been refused:

## EXPLORATION LICENCE APPLICATIONS

(04-654)

No. 2466, Mark Andrew ROCHE, Map Sheet (). Refusal took effect on 26 February 2007.

#### (06-234)

No. 2752, Kenneth DAWSON, County of Gough, Map Sheet (9138). Refusal took effect on 27 February 2007.

IAN MACDONALD, M.L.C., Minister for Mineral Resources

NOTICE is given that the following applications have been withdrawn:

#### **EXPLORATION LICENCE APPLICATIONS**

(06-4837)

No. 2793, NORTHERN ENERGY CORPORATION LIMITED (ACN 081 244 395) and RENISON COAL PTY LTD (ACN 100 163 942), County of Arrawatta, Map Sheet (9139). Withdrawal took effect on 27 February 2007.

#### (06-4202)

No. 2906, RIMFIRE AUSTRALIA PTY LTD (ACN 121 382 554), County of Kilfera and County of Waljeers, Map Sheet (7730). Withdrawal took effect on 22 February 2007.

IAN MACDONALD, M.L.C., Minister for Mineral Resources NOTICE is given that the following applications for renewal have been received:

#### (C93-2116)

Exploration Licence No. 4574, MARUBENI THERMAL COAL PTY LTD (ACN 061 468 620), ANGLO COAL (DARTBROOK) PTY LTD (ACN 000 012 813) and SSANGYONG RESOURCES PTY LIMITED (ACN 071 744 986), area of 1336 hectares. Application for renewal received 6 March 2007.

#### (T98-1169)

Exploration Licence No. 5563, COMPASS RESOURCES NL (ACN 010 536 820), area of 3 units. Application for renewal received 23 February 2007.

#### (T98-1166)

Exploration Licence No. 5565, RIMFIRE PACIFIC MINING NL (ACN 006 911 744), area of 18 units. Application for renewal received 22 February 2007.

#### (T03-0070)

Exploration Licence No. 6212, LONGREACH OIL LIMITED (ACN 000 131 797) and HOT ROCK ENERGY PTY LTD (ACN 069 284 733), area of 490 units. Application for renewal received 1 March 2007.

#### (04-657)

Exploration Licence No. 6395, TRIAKO RESOURCES LIMITED (ACN 008 498 119), area of 40 units. Application for renewal received 15 February 2007.

#### (04-633)

Exploration Licence No. 6396, CENTRAL WEST GOLD NL (ACN 003 078 591), area of 12 units. Application for renewal received 26 February 2007.

#### (04-634)

Exploration Licence No. 6397, INCO RESOURCES (AUSTRALIA) PTY LTD (ACN 096 361 876), area of 161 units. Application for renewal received 27 February 2007.

#### (04-635)

Exploration Licence No. 6398, INCO RESOURCES (AUSTRALIA) PTY LTD (ACN 096 361 876), area of 14 units. Application for renewal received 27 February 2007.

#### (04-636)

Exploration Licence No. 6399, INCO RESOURCES (AUSTRALIA) PTY LTD (ACN 096 361 876), area of 198 units. Application for renewal received 27 February 2007.

#### (04-648)

Exploration Licence No. 6401, PEAK GOLD MINES PTY LIMITED (ACN 001 533 777), area of 26 units. Application for renewal received 1 March 2007.

#### (04-620)

Exploration Licence No. 6402, PEAK GOLD MINES PTY LIMITED (ACN 001 533 777), area of 44 units. Application for renewal received 1 March 2007.

#### (07-9999)

Coal Lease No. 378 (Act 1973), CUMNOCK NO. 1 COLLIERY PTY LIMITED (ACN 051 932 122), area of 1188 hectares. Application for renewal received 22 February 2007.

#### (07-9999)

Mining Lease No. 1393 (Act 1992), CUMNOCK NO. 1 COLLIERY PTY LIMITED (ACN 051 932 122), area of 753 hectares. Application for renewal received 22 February 2007.

IAN MACDONALD, M.L.C., Minister for Mineral Resources

## **RENEWAL OF CERTAIN AUTHORITIES**

NOTICE is given that the following authorities have been renewed:

#### (06-6998)

Exploration Licence No. 5542, ILUKA RESOURCES LIMITED (ACN 008 675 018), County of Wentworth, Map Sheet (7230), area of 12 units, for a further term until 29 November 2008. Renewal effective on and from 26 February 2007.

#### (06-7006)

Exploration Licence No. 5544, ILUKA RESOURCES LIMITED (ACN 008 675 018), County of Wentworth, Map Sheet (7330), area of 66 units, for a further term until 29 November 2007. Renewal effective on and from 26 February 2007.

#### (06-6935)

Exploration Licence No. 5795, EAGLEHAWK GEOLOGICAL CONSULTING PTY LTD (ACN 061 324 454) and WESTERN PLAINS RESOURCES LTD (ACN 109 426 502), County of Yancowinna, Map Sheet (7233), area of 25 units, for a further term until 29 November 2008. Renewal effective on and from 26 February 2007.

#### (T02-0083)

Exploration Licence No. 6025, LFB RESOURCES NL (ACN 073 478 574), Counties of Ashburnham and Wellington, Map Sheet (8631, 8731), area of 71 units, for a further term until 20 November 2008. Renewal effective on and from 21 February 2007.

#### (T03-0021)

Exploration Licence No. 6318, Raymond Noel Ronald ANDREWS and Joseph Roy TERP, Counties of Hawes and Vernon, Map Sheet (9235, 9335), area of 14 units, for a further term until 18 October 2008. Renewal effective on and from 26 February 2007.

#### (04-559)

Exploration Licence No. 6357, COBAR OPERATIONS PTY LTD (ACN 103 555 853), County of Robinson, Map Sheet (8034, 8035), area of 50 units, for a further term until 19 December 2007. Renewal effective on and from 21 February 2007.

#### (C00-1100)

Consolidated Coal Lease No. 707 (Act 1973), LAKECOAL PTY LTD (ACN 094 084 787) and CATHERINE HILL RESOURCES PTY LIMITED (ACN 063 050 680), Parish of Wallarah, County of Northumberland, Map Sheet (9231-4-S), area of 1056 hectares, for a further term until 30 December 2023. Renewal effective on and from 8 February 2007.

#### 9 March 2007

## (C03-0066)

Mineral Lease No. 1308 (Act 1906), LAKECOAL PTY LTD (ACN 094 084 787) and CATHERINE HILL RESOURCES PTY LIMITED (ACN 063 050 680), Parish of Wallarah, County of Northumberland, Map Sheet (9231-4-S), area of 8.094 hectares, for a further term until 4 May, 2022. Renewal effective on and from 8 February, 2007.

#### IAN MACDONALD MLC, Minister for Mineral Resources

#### **REFUSAL OF APPLICATIONS FOR RENEWAL**

NOTICE is given that the applications for renewal in respect of the following authorities have been refused:

#### (T02-0029)

Exploration Licence No. 5974, TEMPLAR RESOURCES LIMITED (ACN 085 644 944), County of Kennedy, Map Sheet (8432), area of 42 units. The authority ceased to have effect on 15 February, 2007.

#### (04-601)

Exploration Licence No. 6348, GLEN JAMES NEIL, County of Canbelego, Map Sheet (8235), area of 9 units. The authority ceased to have effect on 2 March, 2007.

> IAN MACDONALD MLC, Minister for Mineral Resources

#### WITHDRAWAL OF APPLICATIONS FOR RENEWAL

NOTICE is given that the applications for renewal in respect of the following authorities have been withdrawn:

#### (T96-1166)

Mineral Claim No. 205 (Act 1992), RHONDA LORRAINE MCCASKILL, Parish of Hogarth, County of Fitzgerald, Map Sheet (7537-2-S), area of 2 hectares. The authority ceased to have effect on 20 February, 2007.

#### (T97-1223)

Mineral Claim No. 211 (Act 1992), GRAHAM WARD, , Map Sheet (7537-2-S), area of 2 hectares. The authority ceased to have effect on 20 February, 2007.

#### (T97-1224)

Mineral Claim No. 212 (Act 1992), JILL WARD, , Map Sheet (7537-2-S), area of 2 hectares. The authority ceased to have effect on 20 February, 2007.

IAN MACDONALD MLC, Minister for Mineral Resources

#### CANCELLATION OF AUTHORITIES AT REQUEST OF HOLDERS

NOTICE is given that the following authorities have been cancelled:

#### (T03-0092)

Exploration Licence No. 6142, NEWCREST OPERATIONS LIMITED (ACN 009 221 505) AND AURIONGOLD EXPLORATION PTY LIMITED (ACN 067 813 932), County of Narromine, Map Sheet (8433, 8533), area of 153 units. Cancellation took effect on 1 March, 2007.

#### (05-264)

Exploration Licence No. 6527, PM PROSPECTING PTY LTD (ACN 116 293 184), County of Canbelego and County of Robinson, Map Sheet (8135), area of 154 units. Cancellation took effect on 20 February, 2007.

IAN MACDONALD MLC, Minister for Mineral Resources.

#### TRANSFERS

#### (T99-0050)

Exploration Licence No. 5674, formerly held by AUSTRALIAN GEOSCIENTISTS PTY LTD (ACN 010 860 625) has been transferred to SILVER MINES LIMITED (ACN 107 452 942). The transfer was registered on 26 February, 2007.

#### (T02-0064)

Exploration Licence No. 5937, formerly held by MORNING STAR GOLD N.L. (ACN 003 312 721) has been transferred to SILVER MINES LIMITED (ACN 107 452 942). The transfer was registered on 26 February, 2007.

#### (T02-0429)

Exploration Licence No. 6114, formerly held by MORNING STAR GOLD N.L. (ACN 003 312 721) AND CENTRAL WEST GOLD NL (ACN 003 078 591) has been transferred to SILVER MINES LIMITED (ACN 107 452 942). The transfer was registered on 26 February, 2007.

#### (T03-0862)

Exploration Licence No. 6239, formerly held by MORNING STAR GOLD N.L. (ACN 003 312 721) has been transferred to SILVER MINES LIMITED (ACN 107 452 942). The transfer was registered on 26 February, 2007.

#### (04-656)

Exploration Licence No. 6465, formerly held by ANDROMEDA VENTURES LTD (ACN 101 667 672) has been transferred to SCORPIO RESOURCES PTY LTD (ACN 109 158 769). The transfer was registered on 23 February, 2007.

#### (05-214)

Exploration Licence No. 6506, formerly held by JONATHAN CHARLES DOWNES has been transferred to IRONBARK GOLD LIMITED (ACN 118 751 027). The transfer was registered on 21 February, 2007.

#### (05-269)

Exploration Licence No. 6512, formerly held by CENTRAL WEST GOLD NL (ACN 003 078 591) has been transferred to SILVER MINES LIMITED (ACN 107 452 942). The transfer was registered on 26 February, 2007.

#### (06-101)

Exploration Licence No. 6575, formerly held by MEGAN RUTH ROBERTS has been transferred to IRONBARK GOLD LIMITED (ACN 118 751 027). The transfer was registered on 22 February, 2007.

#### (06-96)

Exploration Licence No. 6576, formerly held by KATRINA PETA DOWNES has been transferred to IRONBARK GOLD LIMITED (ACN 118 751 027). The transfer was registered on 21 February, 2007.

> IAN MACDONALD MLC, Minister for Mineral Resources

# COAL MINE HEALTH AND SAFETY ACT 2002

Appointment of Members

I, IAN MACDONALD MLC, Minister for Mineral Resources, appoint Robert Charles GIBBONS and John Barry McKENDRY as members to the Coal Competence Board pursuant to section 132 (1) (d) of the Coal Mine Health and Safety Act 2002 effective this day for a term expiring 30 June 2009.

Dated this 17th day of January 2007.

IAN MACDONALD, M.L.C., Minister for Mineral Resources

## COAL MINE HEALTH AND SAFETY ACT 2002

Appointment of Members of Coal Competence Board

I, IAN MACDONALD MLC, Minister for Mineral Resources appoint Robert William REGAN and Rodney Dale MORRISON as members of the Coal Competence Board pursuant to section 132 (1) (e) of the Coal Mine Health and Safety Act 2002 commencing on the date of this appointment instrument and expiring on 30 June 2009.

Dated this 9th day of February 2007.

IAN MACDONALD, M.L.C., Minister for Mineral Resources

### **FISHERIES MANAGEMENT ACT 1994**

Notification under Section 8 - Fishing Closure

#### Macleay River

I, DOUG HOCKING, Executive Director, Biosecurity, Compliance and Mine Safety, pursuant to section 8 of the Fisheries Management Act 1994, ("the Act") and with the delegated authority of the NSW Minister for Primary Industries and the Director-General of NSW Department of Primary Industries under sections 227 and 228 of that Act, do by this notification prohibit the taking of all species of oysters in all waters of the Macleay River with the following exception:

(i) Oysters may be taken pursuant to the provisions of any quarantine order that applies to those waters and that may be in place at the relevant time.

This notification will be effective for a period of two years from the date of publication.

D. F. HOCKING, Executive Director Biosecurity, Compliance and Mine Safety NSW Department of Primary Industries

Dated this 7th day of March 2007.

Explanatory Note: This fishing closure prohibits the taking of all species of oysters for commercial, aquaculture or recreational purposes from the waters of the Macleay River. The taking of oysters and related activity for aquaculture purposes is subject to a quarantine order made under section 183 of the Fisheries Management Act 1994 and the provisions of Part 6 of that Act. Details regarding the quarantine order are available from NSW Department of Primary Industries at Port Stephens Fisheries Centre 02 4982 1232 and NSW Department of Primary Industries web site www.dpi.nsw. gov.au

## **FISHERIES MANAGEMENT ACT 1994**

Order under Section 183 - Quarantine Order

## QX Disease

#### Macleay River

I, DOUG HOCKING, Executive Director Bisecurity, Compliance and Mine Safety, pursuant to section 183 of the Fisheries Management Act 1994, ("the Act") and with the delegated authority of the NSW Minister for Primary Industries and the Director-General of NSW Department of Primary Industries under sections 227 and 228 of that Act, do by this order:

- declare all waters of the Macleay River to be a quarantine area, ("the Quarantine Area"), because of the presence or suspected presence of the declared disease marteiliosis (QX disease);
- 2. prohibit the taking of all species of oysters from the Quarantine Area otherwise than in accordance with this order;
- 3. exclude sections 185 and 186 of the Fisheries Management Act 1994 with respect to oysters taken from the Quarantine Area or any part of the Quarantine Area in accordance with this order (but only in relation to the declared disease marteiliosis (QX disease));
- 4. subject to paragraph 5 below, prohibit the taking of oysters or movement of cultivation equipment and infrastructure in and from the Quarantine Area except under the following conditions:
  - a. Oysters taken from the Quarantine Area may be relocated within the Quarantine Area.
  - b. Oysters may be taken from the Quarantine Area and used for human consumption provided that, where depuration is required by NSW Food Authority, the oysters are depurated in depuration plants located in or adjacent to the Quarantine Area or in accordance with a protocol approved by the Executive Director, Biosecurity, Compliance and Mine Safety.
  - c. Oysters may be taken and culled in or adjacent to the Quarantine Area, subject to conditions 4a b, or in accordance with a protocol approved by the Executive Director, Biosecurity, Compliance and Mine Safety.
  - d. Oysters and/or oyster cultivation material and infrastructure may only be taken from the Quarantine Area for disposal or relocation to places approved by the Executive Director, Biosecurity, Compliance and Mine Safety and in accordance with protocols approved by that officer.
- 5. require all holders of aquaculture permits within the Quarantine Area to follow all directions of a fisheries officer made under section 183(4) (b) of the Act.

#### Definitions

#### In this order:

"Macleay River" includes the banks and foreshores of Macleay River and its tributaries and any jetty, wharf, boat ramp or land used for aquaculture purposes in the immediate vicinity of its waters; This order shall be in force for a period of two years from the date of publication.

D. F. HOCKING, Executive Director Biosecurity, Compliance and Mine Safety NSW Department of Primary Industries

Dated this 7th day of March 2007.

Explanatory Note: The object of this order is to ensure an effective control program regarding the disease marteiliosis (QX disease) which affects Sydney rock oysters. Copies of the protocols regarding the taking and possession of oysters under this order are available from NSW Department of Primary Industries, Port Stephens Fisheries Centre, Taylors Beach Road, Taylors Beach phone 02 4982 1232.

# PROTOCOL – MACLEAY RIVER

Relocation of Oysters, Oyster Cultivation Material and Infrastructure

I, DOUG HOCKING, Executive Director, Biosecurity, Compliance and Mine Safety, approve the following protocol for the relocation of oysters, oyster cultivation material and infrastructure as an approved protocol for the purposes of paragraph 4(d) of the s183 quarantine order made by me on 7 March 2007.

- 1. Oysters, oyster cultivation material and infrastructure may be relocated from the Macleay River directly to the Hawkesbury River (excluding Patonga Creek), the Georges River, the Clarence River or the Richmond River but only in accordance with the Oyster Shipment Log Book System for the movement of oysters.
- 2. Oysters may also be taken from the Quarantine Area for the purpose of interstate translocation. This provision does not override any requirement for approval from the receiving jurisdiction.

## NOTE:

- 1. Oyster Shipment Log Books are available on application from the NSW DPI Aquaculture Administration Unit, Locked Bag 1, Nelson Bay, NSW 2315.
- 2. The Oyster Shipment Log Book System for the movement of oysters includes a requirement that, at least 48 hours prior to any shipment of oysters, the local District Fisheries Office be provided with the identity of the shipper, the nature of the shipment, the destination of the shipment and the Oyster Shipment Logbook shipment permit number.
- 3. Further details regarding the Oyster Shipment Log Book System for the movement of oysters are available from the NSW Department of Primary Industries Port Stephens Fisheries Centre, Taylors Beach Road, Taylors Beach, phone (02) 4982 1232 and at http://www.dpi.nsw.gov.au

Dated this 7th day of March 2007.

D. F. HOCKING, Executive Director Biosecurity, Compliance and Mine Safety NSW Department of Primary Industries

#### **FISHERIES MANAGEMENT ACT 1994**

Notification under Section 8 - Fishing Closure

### Wooli River

I, DOUG HOCKING, Executive Director, Biosecurity, Compliance and Mine Safety, pursuant to section 8 of the Fisheries Management Act 1994, ("the Act") and with the delegated authority of the NSW Minister for Primary Industries and the Director-General of NSW Department of Primary Industries under sections 227 and 228 of that Act, do by this notification prohibit the taking of all species of oysters in all waters of the Wooli River with the following exception:

(i) Oysters may be taken pursuant to the provisions of any quarantine order that applies to those waters and that may be in place at the relevant time.

This notification will be effective for a period of two years from the date of publication.

D. F. HOCKING, Executive Director Biosecurity, Compliance and Mine Safety NSW Department of Primary Industries

Dated this 7th day of March 2007.

Explanatory Note: This fishing closure prohibits the taking of all species of oysters for commercial, aquaculture or recreational purposes from the waters of the Wooli River. The taking of oysters and related activity for aquaculture purposes is subject to a quarantine order made under section 183 of the Fisheries Management Act 1994 and the provisions of Part 6 of that Act. Details regarding the quarantine order are available from NSW Department of Primary Industries at Port Stephens Fisheries Centre 02 4982 1232 and NSW Department of Primary Industries web site www.dpi.nsw. gov.au

## FISHERIES MANAGEMENT ACT 1994

Order under Section 183 - Quarantine Order

#### QX Disease

#### Wooli River

I, DOUG HOCKING, Executive Director Bisecurity, Compliance and Mine Safety, pursuant to section 183 of the Fisheries Management Act 1994, ("the Act") and with the delegated authority of the NSW Minister for Primary Industries and the Director-General of NSW Department of Primary Industries under sections 227 and 228 of that Act, do by this order:

- 1. declare all waters of the Wooli River to be a quarantine area, ("the Quarantine Area"), because of the presence or suspected presence of the declared disease marteiliosis (QX disease);
- 2. prohibit the taking of all species of oysters from the Quarantine Area otherwise than in accordance with this order;
- 3. exclude sections 185 and 186 of the Fisheries Management Act 1994 with respect to oysters taken from the Quarantine Area or any part of the Quarantine Area in accordance with this order (but only in relation to the declared disease marteiliosis (QX disease));

- 4. subject to paragraph 5 below, prohibit the taking of oysters or movement of cultivation equipment and infrastructure in and from the Quarantine Area except under the following conditions:
  - a. Oysters taken from the Quarantine Area may be relocated within the Quarantine Area.
  - b. Oysters may be taken from the Quarantine Area and used for human consumption provided that, where depuration is required by NSW Food Authority, the oysters are depurated in depuration plants located in or adjacent to the Quarantine Area or in accordance with a protocol approved by the Executive Director, Biosecurity, Compliance and Mine Safety.
  - c. Oysters may be taken and culled in or adjacent to the Quarantine Area, subject to conditions 4a b, or in accordance with a protocol approved by the Executive Director, Biosecurity, Compliance and Mine Safety.
  - d. Oysters and/or oyster cultivation material and infrastructure may only be taken from the Quarantine Area for disposal or relocation to places approved by the Executive Director, Biosecurity, Compliance and Mine Safety and in accordance with protocols approved by that officer.
- 5. require all holders of aquaculture permits within the Quarantine Area to follow all directions of a fisheries officer made under section 183(4) (b) of the Act.

### Definitions

In this order:

"Wooli River" includes the banks and foreshores of Wooli River and its tributaries and any jetty, wharf, boat ramp or land used for aquaculture purposes in the immediate vicinity of its waters;

This order shall be in force for a period of two years from the date of publication.

D. F. HOCKING, Executive Director Biosecurity, Compliance and Mine Safety NSW Department of Primary Industries

Dated this 7th day of March 2007.

Explanatory Note: The object of this order is to ensure an effective control program regarding the disease marteiliosis (QX disease) which affects Sydney rock oysters. Copies of the protocols regarding the taking and possession of oysters under this order are available from NSW Department of Primary Industries, Port Stephens Fisheries Centre, Taylors Beach Road, Taylors Beach phone 02 4982 1232.

# **PROTOCOL – WOOLI RIVER**

# Relocation of Oysters, Oyster Cultivation Material and Infrastructure

I, DOUG HOCKING, Executive Director, Biosecurity, Compliance and Mine Safety, approve the following protocol for the relocation of oysters, oyster cultivation material and infrastructure as an approved protocol for the purposes of paragraph 4(d) of the s183 quarantine order made by me on 7 March 2007.

1. Oysters, oyster cultivation material and infrastructure may be relocated from the Wooli River directly to the Hawkesbury River (excluding Patonga Creek), the Georges River, the Clarence River or the Richmond River but only in accordance with the Oyster Shipment Log Book System for the movement of oysters.

2. Oysters may also be taken from the Quarantine Area for the purpose of interstate translocation. This provision does not override any requirement for approval from the receiving jurisdiction.

NOTE:

- 1. Oyster Shipment Log Books are available on application from the NSW DPI Aquaculture Administration Unit, Locked Bag 1, Nelson Bay, NSW 2315.
- 2. The Oyster Shipment Log Book System for the movement of oysters includes a requirement that, at least 48 hours prior to any shipment of oysters, the local District Fisheries Office be provided with the identity of the shipper, the nature of the shipment, the destination of the shipment and the Oyster Shipment Logbook shipment permit number.
- 3. Further details regarding the Oyster Shipment Log Book System for the movement of oysters are available from the NSW Department of Primary Industries Port Stephens Fisheries Centre, Taylors Beach Road, Taylors Beach, phone (02) 4982 1232 and at http://www.dpi.nsw.gov.au

Dated this 7th day of March 2007.

D. F. HOCKING, Executive Director Biosecurity, Compliance and Mine Safety NSW Department of Primary Industries

## PLANT DISEASES ACT 1924

Proclamation - P177

Proclamation to regulate the importation, introduction or bringing into part of New South Wales of certain things on account of the disease sugarcane smut

Her Excellency Professor MARIE BASHIR AC, CVO, Governor

I, Professor MARIE BASHIR AC, CVO, Governor of the State of New South Wales, with the advice of the Executive Council:

- 1. pursuant to section 3(2)(a) of the Plant Diseases Act 1924 revoke Proclamation P173 published in New South Wales Government Gazette No. 123 of 13 October 2006 at pages 8754-8756 and any Proclamation revived as a result of its revocation;
- 2. pursuant to section 4(1) of the Plant Diseases Act 1924 and being of the opinion that any Host Plant, soil or Restricted Appliance from Queensland is likely to introduce the disease sugarcane smut into New South Wales, prohibit the importation, introduction or bringing into the New South Wales Sugarcane Protected Area ('the NSW Sugarcane Protected Area') of any Host Plant, soil or Restricted Appliance that originates from Queensland if the conditions of entry for that item, as approved from time to time in writing by the Director, Animal and Plant Biosecurity, or the Director, Compliance Operations, have not been met;

- 3. pursuant to section 4(1) of the Plant Diseases Act 1924 and being of the opinion that any thing from Queensland infected or contaminated with sugarcane smut is likely to introduce the disease sugarcane smut into New South Wales, prohibit the importation, introduction or bringing into the NSW Sugarcane Protected Area of any thing from Queensland infected or contaminated with sugarcane smut if the Director, Animal and Plant Biosecurity, has not given written approval for that movement or the class of movements to which that movement belongs;
- 4. proclaim that in this proclamation,

*Director, Animal and Plant Biosecurity*, means the Director, Animal and Plant Biosecurity, of NSW Department of Primary Industries,

*Director, Compliance Operations,* means the Director, Compliance Operations, Agriculture and Fisheries, of NSW Department of Primary Industries,

Host Plant means any one of the following plants

Common name	Scientific name
blady grass	Imperata cylindrica (L.) Raeusch
itch grass Clayton	Rottboellia cochinchinensis (Lour.)
giant plume grass or sugarcane plume grass	Saccharum giganteum (Walt.) Pers.
pit pit	Saccharum edule Hassk.
sugarcane	<ul> <li>(a) Saccharum (interspecific hybrids), or</li> <li>(b) Saccharum officinarum L.</li> </ul>
uba cane or Japanese cane	Saccharum sinense Roxb.
wild cane or pit pit	Saccharum spontaneum L.
(no common name)	Saccharum baraberi Jeswiet
(no common name)	Saccharum robustum Brandes and

*New South Wales Sugarcane Protected Area* means the areas proclaimed under the Local Government Act 1993 and named Ballina Shire, Byron Shire, Clarence Valley, Lismore City, Richmond Valley and Tweed Shire,

Jeswiet ex Grassl

*originates from*, where used in respect of Restricted Appliances, means moved from,

*Restricted Appliance* means any vehicle, machinery, equipment or apparatus of any kind that has been:

- (a) used in sugarcane production at any time in the past 12 months; or
- (b) in contact with soil in which Host Plants are or having been growing at any time in the past 12 months.

soil means any substrate in which Host Plants are or have been growing in the past 12 months.

Signed and sealed at Sydney this 14th day of February 2007.

By Her Excellency's Command

IAN MACDONALD, M.L.C., Minister for Primary Industries

# GOD SAVE THE QUEEN!

#### **PLANT DISEASES ACT 1924**

Appointment of Inspectors

I, Alan Coutts, Acting Director-General of the NSW Department of Primary Industries, pursuant to section 11 (1) of the Plant Diseases Act 1924 ("the Act") appoint the persons named in Schedule as inspectors under the Act:

### SCHEDULE

Youssef FARES Nicole Karen MARSHALL Geoffrey Robert JACKSON

Dated this 4th day of January 2007.

ALAN COUTTS, Acting Director-General NSW Department of Primary Industries

### **STOCK DISEASES ACT 1923**

Appointment of Inspector

Notification No: 469

I, B. D. BUFFIER, Director-General of NSW Department of Primary Industries, pursuant to section 6 (1) of the Stock Diseases Act 1923, ("the Act") appoint Timothy James Wall as an inspector for the purposes of the Act.

Dated this 28th day of February 2007.

B. D. BUFFIER, Director-General NSW Department of Primary Industries

# **Roads and Traffic Authority**

# **ROAD TRANSPORT (GENERAL) ACT 2005**

Notice under Clause 20 of the Road Transport (Mass, Loading and Access) Regulation 2005

BALLINA SHIRE COUNCIL, in pursuance of Division 4 of Part 2 of the Road Transport (Mass, Loading, Access) Regulation 2005, by this Notice, specify the routes and areas on or in which B-Doubles may be used subject to any requirements or conditions set out in the Schedule.

PAUL HICKEY, Acting General Manager, Ballina Shire Council (by delegation from the Minister for Roads) 5 March 2007

# SCHEDULE

# 1. Citation

This Notice may be cited as the Ballina Shire Council B-Double Notice No. 2/2007.

# 2. Commencement

This Notice takes effect on the date of gazettal.

# 3. Effect

This Notice remains in force until 30 September 2010, unless it is amended or repealed earlier.

# 4. Application

This Notice applies to those B-Double vehicles which comply with Schedule 1 of the Road Transport (Mass, Loading and Access) Regulation 2005 and Schedule 4 of the Road Transport (Vehicle Registration) Regulation 1998.

Туре	Road Name	Starting Point	Finishing Point	Conditions
25m.	Piper Drive.	The northern boundary of No. 41 Piper Drive (Lot 1, DP 808648).	Intersection with Convair Avenue.	Vehicle must enter and leave in a forward direction from the destination property.
25m.	Piper Drive.	Intersection with Boeing Avenue.	Intersection with North Creek Road.	Vehicle must enter and leave in a forward direction from the destination property.
25m.	North Creek Road.	Intersection with Piper Drive.	Intersection with Simmons Street.	Vehicle must enter and leave in a forward direction from the destination property.

# **ROAD TRANSPORT (GENERAL) ACT 2005**

Notice under Clause 20 the Road Transport (Mass, Loading and Access) Regulation 2005

LINFOX AUSTRALIA PTY LTD, in pursuance of Division 4 of Part 2 of the Road Transport (Mass, Loading, Access) Regulation 2005, by this Notice, specify the routes and areas on or in which 4.6metre high vehicles may be used subject to any requirements or conditions set out in the Schedule.

NICOLE EVERINGHAM, Distribution Centre Manager, Linfox Australia Pty Ltd (by delegation from the Minister for Roads) 26 February 2007

# SCHEDULE

# 1. Citation

This Notice may be cited as 4.6metre high vehicles Notice No. 01/2007

# 2. Commencement

This Notice takes effect on the date of gazettal.

# 3. Effect

This Notice remains in force until 31 December 2007 unless it is amended or repealed earlier.

## 4. Application

This Notice applies to those 4.6m high vehicles which comply with Schedule 1 of the Road Transport (Mass, Loading and Access) Regulation 2005 and Schedule 4 of the Road Transport (Vehicle Registration) Regulation 1998.

## 5. Routes

Туре	Road Name	Starting Point	Finishing Point
4.6	Port Feeder Road, Banksmeadow	McPherson Street	Entire length

## **ROAD TRANSPORT (GENERAL) ACT 2005**

Notice under Clause 20 the Road Transport (Mass, Loading and Access) Regulation 2005

LINFOX AUSTRALIA PTY LTD, in pursuance of Division 4 of Part 2 of the Road Transport (Mass, Loading, Access) Regulation 2005, by this Notice, specify the routes and areas on or in which B-Doubles may be used subject to any requirements or conditions set out in the Schedule.

NICOLE EVERINGHAM, Distribution Centre Management, Linfox Australia Pty Ltd (by delegation from the Minister for Roads) 26 February 2007

# SCHEDULE

## 1. Citation

This Notice may be cited as 25metre B-Double Notice No 01/2007

## 2. Commencement

This Notice takes effect on the date of gazettal.

## 3. Effect

This Notice remains in force until 30 September 2010 unless it is amended or repealed earlier.

## 4. Application

This Notice applies to those B-Double vehicles which comply with Schedule 1 of the Road Transport (Mass, Loading and Access) Regulation 2005 and Schedule 4 of the Road Transport (Vehicle Registration) Regulation 1998.

Туре	Road Name	Starting Point	Finishing Point
25	Port Feeder Road, Banksmeadow	McPherson Street	Entire length

## **ROAD TRANSPORT (GENERAL) ACT 2005**

Notice under Clause 20 the Road Transport (Mass, Loading and Access) Regulation 2005

WOLLONGONG CITY COUNCIL, in pursuance of Division 4 of Part 2 of the Road Transport (Mass, Loading, Access) Regulation 2005, by this Notice, specify the routes and areas on or in which 25m B-Doubles may be used subject to any requirements or conditions set out in the Schedule.

ROD OXLEY, General Manager, Wollongong City Council (by delegation from the Minister for Roads) 6 February 2007

## SCHEDULE

## 1. Citation

This Notice may be cited as Wollongong City Council 25m B-Double Route Notice No. 1/2007

# 2. Commencement

This Notice takes effect from the date of gazettal.

# 3. Effect

This Notice remains in force until 30 September 2010 unless it is amended or repealed earlier.

## 4. Application

This Notice applies to those B-Double vehicles that comply with Schedule 1 of the Road Transport (Mass, Loading and Access) Regulation 2005 and Schedule 4 of the Road Transport (Vehicle Registration) Regulation 1998.

## 5. Routes

25m B-Double routes within the Wollongong City Council

Туре	Road Name	Starting Point	Finishing Point	Conditions
25	Canterbury Road	HW1 Princes Highway, Unanderra	Independent Cement Lime Warehouse	Entry will be via Glastonbury Avenue, Unanderra Industrial Estate, HW1 Princes Highway and left turn into Canterbury Road. Exit will be left out of Canterbury Road, via HW1 Princes Highway and Northcliffe Drive.

## **ROAD TRANSPORT (GENERAL) ACT 2005**

Notice under the Road Transport (Mass, Loading and Access) Regulation 2005

I, Les Wielinga, Chief Executive of the Roads and Traffic Authority, in pursuance of the Road Transport (Mass, Loading, Access) Regulation 2005, makes the amendment in the Schedule to the routes and areas previously specified on or in which B-Double vehicles may be used.

LES WIELINGA, Chief Executive, Roads and Traffic Authority

## SCHEDULE

## 1. Citation

This Notice may be cited as the Roads and Traffic Authority 4.6 Metre High Vehicle Notice No. 1/2007

## 2. Commencement

This Notice takes effect on the date of gazettal.

## 3. Effect

This notice remains in force until 30 September 2010 unless it is amended or repealed earlier

## 4. Application

This Notice applies to those 4.6 metre high vehicles which comply with Schedule 1 of the Road Transport (Mass, Loading and Access) Regulation 2005 and Schedule 4 of the Road Transport (Vehicle Registration) Regulation 1998.

Туре	Road No.	Road Name	Start Point	Finish Point	Conditions
4.6	509	Sparks Road, Warnervale	Sydney to Newcastle Freeway	Burnet Road	

### **OFFICIAL NOTICES**

## **ROAD TRANSPORT (GENERAL) ACT 2005**

Notice under Clause 20 the Road Transport (Mass, Loading and Access) Regulation 2005

WYONG SHIRE COUNCIL, in pursuance of Division 4 of Part 2 of the Road Transport (Mass, Loading, Access) Regulation 2005, by this Notice, specify the routes and areas on or in which 4.6 metre High Vehicles may be used subject to any requirements or conditions set out in the Schedule.

K. YATES, General Manager, Wyong Shire Council (by delegation from the Minister for Roads)

8 January 2007

# SCHEDULE

## 1. Citation

This Notice may be cited as the Wyong Shire Council 4.6 Metre High Vehicle Route Notice No. 1/2007

## 2. Commencement

This Notice takes effect on the date of gazettal.

## 3. Effect

This Notice remains in force until 30 September 2010 unless it is amended or repealed earlier.

### 4. Application

This Notice applies to those 4.6m high vehicles which comply with Schedule 1 of the Road Transport (Mass, Loading and Access) Regulation 2005 and Schedule 4 of the Road Transport (Vehicle Registration) Regulation 1998.

Туре	Road Name	Starting Point	Finishing Point	Conditions
4.6	Burnet Road, Warnervale	Sparks Road	12 Burnet Road	Nil
4.6	Warren Road, Warnervale	Burnet Road	'Woolworths DC' access/exit point	Nil

### ROADS ACT 1993

## LAND ACQUISITION (JUST TERMS COMPENSATION) ACT 1991

## Notice of Compulsory Acquisition and Dedication as Public Road of Land at Booragul in the Lake Macquarie City Council area

THE Roads and Traffic Authority of New South Wales by its delegate declares, with the approval of Her Excellency the Governor, that the land described in the Schedule below is acquired by compulsory process under the provisions of the Land Acquisition (Just Terms Compensation) Act 1991 for the purposes of the Roads Act 1993 and further dedicates the land as public road under Section 10 of the Roads Act 1993.

T D Craig

Manager, Compulsory Acquisition & Road Dedication Roads and Traffic Authority of New South Wales

### SCHEDULE

ALL those pieces or parcels of land situated in the Lake Macquarie City Council area, Parish of Teralba and County of Northumberland, shown as Lot 3 Deposited Plan 24180 and Lot 1 Deposited Plan 333712, being the whole of the land in Certificates of Title 3/24180 and 1/333712 respectively.

The land is said to be in the possession of Lake Macquarie City Council.

(RTA Papers: 252.1265)

#### ROADS ACT 1993

## LAND ACQUISITION (JUST TERMS COMPENSATION) ACT 1991

Notice of Compulsory Acquisition and Dedication as Public Road of Land at Ryde in the Ryde City Council area

THE Roads and Traffic Authority of New South Wales by its delegate declares, with the approval of Her Excellency the Governor, that the land described in the Schedule below is acquired by compulsory process under the provisions of the Land Acquisition (Just Terms Compensation) Act 1991 for the purposes of the Roads Act 1993 and further dedicates the land as public road under section 10 of the Roads Act 1993.

T D Craig Manager, Compulsory Acquisition & Road Dedication Roads and Traffic Authority of New South Wales

#### SCHEDULE

ALL that piece or parcel of land situated in the Ryde City Council area, Parish of Hunters Hill and County of Cumberland, shown as Lot 51 Deposited Plan 1107483, being part of the land reserved for Public Recreation (R77264) by notification in Government Gazette No 197 of 3 December 1954 on page 3721.

The land is said to be in the possession of the Crown and Ryde Park (R77264) Reserve Trust.

(RTA Papers FPP 7M631; RO 387.12077 & 387.12076)

## ROADS ACT 1993

# LAND ACQUISITION (JUST TERMS COMPENSATION) ACT 1991

## Notice of Compulsory Acquisition of Land at Kew in the Port Macquarie-Hastings Council area

THE Roads and Traffic Authority of New South Wales by its delegate declares, with the approval of Her Excellency the Governor, that the land described in the Schedule below is acquired by compulsory process under the provisions of the Land Acquisition (Just Terms Compensation) Act 1991 for the purposes of the Roads Act 1993.

T D Craig Manager, Compulsory Acquisition & Road Dedication Roads and Traffic Authority of New South Wales

#### SCHEDULE

ALL those pieces or parcels of land situated in the Port Macquarie-Hastings Council area, Parish of Camden Haven and County of Macquarie, shown as:

Lot 20 Deposited Plan 1103758, being part of the land in Certificate of Title 7/775532 acquired by compulsory process for waste management by notification in Government Gazette No 38 of 1 April 2005 on page 1041 and said to be in the possession of Port Macquarie-Hastings Council;

Lot 26 Deposited Plan 1103758, being part of the land in Certificate of Title Auto Consol 15214–129 and said to be in the possession of Port Macquarie-Hastings Council;

Lot 16 Deposited Plan 1105535, being part of the land in Certificate of Title 1/1052725 and said to be in the possession of Port Macquarie-Hastings Council; and

Lots 15 and 18 Deposited Plan 1105535, being part of the land in Certificate of Title 100/879080 and said to be in the possession of Port Macquarie-Hastings Council (registered proprietor) and Forests NSW (holder of forestry right);

excluding any easements from the compulsory acquisition of the land listed above.

(RTA Papers: FPP 6M4301; RO 10/196.1649)

## **ROADS ACT 1993**

# LAND ACQUISITION (JUST TERMS COMPENSATION) ACT 1991

Notice of Compulsory Acquisition of Land at Kellyville in the Baulkham Hills Shire Council area

THE Roads and Traffic Authority of New South Wales by its delegate declares, with the approval of Her Excellency the Governor, that the land described in the Schedule below is acquired by compulsory process under the provisions of the Land Acquisition (Just Terms Compensation) Act 1991 for the purposes of the Roads Act 1993.

T D Craig Manager, Compulsory Acquisition & Road Dedication Roads and Traffic Authority of New South Wales

#### SCHEDULE

ALL those pieces or parcels of land situated in the Baulkham Hills Shire Council area, Parish of Castle Hill and County of Cumberland, shown as Lots 2 and 3 Deposited Plan 1067762 being parts of the land in Certificate of Title 11/1007435.

The land is said to be in the possession of Sydney Water Corporation.

(RTA Papers: FPP 6M4796; RO 31.12328)

### **ROADS ACT 1993**

Notice of Dedication of Land as Public Road at Moruya in the Eurobodalla Shire Council area

THE Roads and Traffic Authority of New South Wales, by its delegate, dedicates the land described in the schedule below as public road under section 10 of the Roads Act 1993.

T D Craig Manager, Compulsory Acquisition & Road Dedication Roads and Traffic Authority of New South Wales

#### SCHEDULE

ALL those pieces or parcels of land situated in the Eurobodalla Shire Council area, Parish of Tomaga and County of St Vincent, shown as:

Lots 4 to 7 inclusive Deposited Plan 1049526; and

Lot 9 Deposited Plan 1064921.

(RTA Papers: 1/145.1149)

# **Other Notices**

## ASSOCIATIONS INCORPORATION ACT 1984

Cancellation of Incorporation Pursuant to Section 57A

TAKE NOTICE that, following incorporation of The Oolong Aboriginal Corporation under the Aboriginal Councils and Associations Act 1976 on 6 March 2007, the incorporation of the association set out below was cancelled on 6 March 2007 pursuant to section 57A of the Associations Incorporation Act 1984.

The Oolong Aboriginal Corporation Incorporated, Y0106808

Dated 6 March 2007.

CHRISTINE GOWLAND, Manager, Financial Analysis Branch, Registry of Co-operatives & Associations, Office of Fair Trading

# DISTRICT COURT OF NEW SOUTH WALES

Direction

PURSUANT to section 32 of the District Court Act 1973, I direct that the District Court shall sit in its civil jurisdiction at the place and time shown as follows:

Armidale	10.00am	26 March 2007 (1 week)
		Sittings Cancelled
Newcastle	10.00am	16 April 2007 (2 weeks)
		Sittings Cancelled
Lismore	10.00am	18 February 2008 (2 weeks)
		In lieu of 3 March 2008 (2 weeks)
Port Macquarie	10.00am	16 April 2007 (1 week)
•		In lieu of 16 April 2007 (2 weeks)

Dated this 5th day of March 2007.

R. O. BLANCH, Chief Judge

## DISTRICT COURT OF NEW SOUTH WALES Direction

PURSUANT to section 173 of the District Court Act 1973, I direct that the District Court shall sit in its criminal jurisdiction at the place and time shown as follows:

Grafton 10.00am	6 August 2007 (3 weeks) In lieu of 6 August 2007 (2 weeks)
-----------------	---

Dated this 5th day of March 2007.

R. O. BLANCH, Chief Judge

# **ELECTRICITY SUPPLY ACT 1995**

Electricity Supply (General) Regulation 2001 Order

I, Mark Duffy, Director General, Department of Energy, Utilities and Sustainability, pursuant to Clause 88 (1) of the Electricity Supply (General) Regulation 2001 declare as follows:

1. The scheme entitled "SCHEMEFORACCREDITATION OF SERVICE PROVIDERS TO UNDERTAKE CONTESTABLE WORKS" is recognised as an accreditation scheme with effect from 12 March 2007 until 30 April 2007, and 2. The Director General, Department of Energy, Utilities and Sustainability, is recognised as an accrediting agency in relation to that scheme, with effect from 12 March 2007 until 30 April 2007.

Copies of the Accreditation Scheme documents may be obtained from the office of Department of Energy, Utilities and Sustainability, Level 17, 227 Elizabeth St, Sydney NSW 2001, or viewed at the Department's website www.deus. nsw.gov.au.

> MARK DUFFY, Director General Department of Energy, Utilities and Sustainability

Dated: 8 March 2007.

## **GEOGRAPHICAL NAMES ACT 1966**

Notice of Re-Designation of Names within the Lachlan Local Government Area

PURSUANT to the provisions of section 10 of the Geographical Names Act 1966, the Geographical Names Board hereby notifies that it has this day amended the designation for twenty two names from their previous designation of locality to Rural Place.

The twenty two names re-designated to Rural Place are: Baleveolan, Bena, Bootoowa, Brewer Hall, Burgooney, Bygalorie, Curlew, Curriba, Four Corners, Kerriwah, Lansdale, Meryula, Middlefield, Milby, Minemoorong, Platina, Sandy Camp, The Light Bulb, Top Woodlands, Wargambega, Weja and Yaddra.

The position and extent for these features are shown in the Geographical Names Register which can be viewed at www.gnb.nsw,gov.au.

> WARWICK WATKINS, Chairperson

Geographical Names Board, PO Box 143, Bathurst NSW 2795.

## **GEOGRAPHICAL NAMES ACT 1966**

Notice of Determination of Address Locality Names and Boundaries within the Lachlan Local Government Area

PURSUANT to the provisions of section 10 of the Geographical Names Act 1966, the Geographical Names Board hereby notifies that it has this day determined the address locality names and boundaries in the Lachlan Local Government Area as shown on map GNB3779-1.

The following thirteen names for address localities are shown on map GNB3779-1: Albert, Bobadah, Boona Mount, Burcher, Condobolin, Corinella, Curlew Waters, Derriwong, Euabalong, Fairholme, Fifield, Kiacatoo, Lake Cargelligo, Miamley, Ootha, Tottenham, Tullamore, Tullibigeal, Ungarie and Warroo.

The position and extent for these features are shown in the Geographical Names Register which can be viewed at www.gnb.nsw.gov.au.

> WARWICK WATKINS, Chairperson

Geographical Names Board, PO Box 143, Bathurst NSW 2795.

#### **GEOGRAPHICAL NAMES ACT 1966**

Notice of Discontinuance of a Geographical Name

PURSUANT to the provisions of section 14 of the Geographical Names Act 1966, the Geographical Names Board hereby notifies that it has this day discontinued the names below:

Discontinued Name: Designation: L.G.A.: Parish: County: L.P.I. Map: 1:100,000 Map: Reference:

Discontinued Name: Assigned Name: Designation: L.G.A.: Parish: County: L.P.I. Map: 1:100,000 Map: Reference:

County:

L.P.I. Map:

Reference:

1:100,000 Map:

Moore Reserve. Reserve. Baulkham Hills Shire Council. Field of Mars. Cumberland. Parramatta River. Sydney 9130. GNB 4724.

Goonoowigal. Goonoowigall. Historical Locality. Inverell Shire Council. Inverell. Gough. Inverell. Inverell 9138. GNB 3654.

> WARWICK WATKINS, Chairperson

Geographical Names Board, PO Box 143, Bathurst NSW 2795.

#### **GEOGRAPHICAL NAMES ACT 1966**

PURSUANT to the provisions of section 10 of the Geographical Names Act 1966, the Geographical Names Board has this day assigned the geographical names listed hereunder.

Assigned Name: Margaret Greaves Walking Track. Designation: Track. Willoughby City Council. L.G.A.: Willoughby. Parish: Cumberland County: L.P.I. Map: Parramatta River. 1:100,000 Map: Sydney 9130. Reference: GNB 5145. Assigned Name: Bill Andriske Mollymook Oval. Designation: Reserve. L.G.A.: Shoalhaven City Council. Parish: Ulladulla. St Vincent. County: L.P.I. Map: Milton. 1:100,000 Map: Ulladulla 8927. Reference: GNB 5152. Assigned Name: Moffitts Pagodas. Designation: Rock. L.G.A.: Lithgow City Council. Ben Bullen. Parish:

Cook.

Ben Bullen.

GNB 5159.

Wallerawang 8931.

Assigned Name: Designation: L.G.A.: Parish: County: L.P.I. Map: 1:100,000 Map: Reference:

Assigned Name: Designation: L.G.A.: Parish: County: L.P.I. Map: 1:100,000 Map: Reference:

Assigned Name: Designation: L.G.A.: Parish: County: L.P.I. Map: 1:100,000 Map: Reference: Assigned Name: Designation: L.G.A.: Parish: County: L.P.I. Map: 1:100,000 Map: Reference: Assigned Name:

Designation: L.G.A.: Parish: County: L.P.I. Map: 1:100,000 Map: Reference: Assigned Name: Designation: L.G.A.: Parish:

County: L.P.I. Map: 1:100,000 Map: Reference: Assigned Name: Designation: L.G.A.: Parish: County: L.P.I. Map: 1:100,000 Map: Reference: Assigned Name: Designation: L.G.A.: Parish: County: L.P.I. Map: 1:100,000 Map:

Sutherland Shire Centenary Park. Reserve. Sutherland Shire Council. Sutherland. Cumberland. Port Hacking. Port Hacking 9129. GNB 5158. Backhousia Reserve. Reserve. Parramatta City Council. St John. Cumberland. Prospect. Penrith 9030. GNB 5155. Lval Sarina Park. Reserve. Blacktown City Council. Rooty Hill. Cumberland. Prospect. Penrith 9030. GNB 5143. Blanche Barkl Reserve. Reserve Bankstown City Council. Bankstown. Cumberland. Botany Bay. Sydney 9130. GNB 5154. Sidings Park. Reserve. Bankstown City Council. Bankstown. Cumberland. Botany Bay. Sydney 9130. GNB 5154. A C "Charlie" Moore Reserve. Reserve. Baulkham Hills Shire Council. Field of Mars. Cumberland. Parramatta River. Sydney 9130. GNB 5142. Tredinnick Park. Reserve. Camden Council. Narellan. Cumberland. Camden. Wollongong 9029. GNB 5151. Blaxland Riverside Park. Reserve.

Auburn Council. St John. Cumberland. Parramatta River. Sydney 9130. GNB 5149.

# NEW SOUTH WALES GOVERNMENT GAZETTE No. 41

Reference:

#### **OFFICIAL NOTICES**

Assigned Name: Designation: L.G.A.: Parish: County: L.P.I. Map: 1:100,000 Map: Reference:

Assigned Name: Designation: L.G.A.: Parish: County: L.P.I. Map: 1:100,000 Map: Reference:

Assigned Name: Designation: L.G.A.: Parish: County: L.P.I. Map: 1:100,000 Map: Reference:

Assigned Name: Designation: L.G.A.: Parish: County: L.P.I. Map: 1:100,000 Map: Reference:

Assigned Name: Designation: L.G.A.: Parish: County: L.P.I. Map: 1:100,000 Map: Reference:

Assigned Name: Designation: L.G.A.: Parish: County: L.P.I. Map: 1:100,000 Map: Reference:

Assigned Name: Designation: L.G.A.: Parish: County: L.P.I. Map: 1:100,000 Map: Reference:

Assigned Name: Designation: L.G.A.: Parish: County: L.P.I. Map: 1:100,000 Map: Reference: Charity Creek Cascades. Reserve. City of Ryde Council. Hunters Hill. Cumberland. Parramatta River. Sydney 9130. GNB 5131. Fielder Park. Reserve. City of Ryde Council. Hunters Hill. Cumberland. Parramatta River. Sydney 9130.

Lavarack Park. Reserve. City of Ryde Council. Hunters Hill. Cumberland. Parramatta River. Sydney 9130. GNB 5131.

GNB 5131.

Lucinda Park. Reserve. City of Ryde Council. Hunters Hill. Cumberland. Parramatta River. Sydney 9130. GNB 5131.

Princes Park. Reserve. City of Ryde Council. Hunters Hill. Cumberland. Parramatta River. Sydney 9130. GNB 5131.

Tasman Park. Reserve. City of Ryde Council. Hunters Hill. Cumberland. Parramatta River. Sydney 9130. GNB 5131.

Top Ryde Park. Reserve. City of Ryde Council. Hunters Hill. Cumberland. Parramatta River. Sydney 9130. GNB 5131.

South Beach Park. Reserve. Byron Shire Council. Brunswick. Rous. Brunswick Heads. Ballina 9640. GNB 5130. Assigned Name:GoodDesignation:HistoL.G.A.:InverParish:InverCounty:GougL.P.I. Map:Inver1:100,000 Map:InverReference:GNE

Goonoowigall. Historical Locality. Inverell Shire Council. Inverell. Gough. Inverell. Inverell 9138. GNB 3654.

The position and the extent for these features are recorded and shown within the Geographical Names Register of New South Wales. This information can be accessed through the Board's website at www.gnb.nsw.gov.au.

> WARWICK WATKINS, Chairperson

Geographical Names Board, PO Box 143, Bathurst NSW 2795.

#### NATIONAL PARKS AND WILDLIFE ACT 1974

Wianamatta Regional Park Draft Plan of Management

A draft plan of management for Wianamatta Regional Park has been prepared and is available free of charge from the NPWS offices at Scheyville National Park, Scheyville Road, Scheyville (phone 4572 3100) and at Level 1, 10 Valentine Avenue, Parramatta (phone 9895 7420) the plan can also be viewed at the Hawkesbury Central Library, 300 George Street, Windsor; Max Webber Library, corner Flushcombe Road and Alpha Street, Blacktown; Penrith City Library St Marys Branch, 207-209 Queen Street, St Marys; and on the

Submissions on the plan must be received by The Planner, Cumberland North Area, NPWS, PO Box 4070, Pitt Town NSW 2756 by 1st July 2007.

NPWS website: www.nationalparks.nsw.gov.au.

All submissions received by NPWS are a matter of public record and are available for public inspection upon request to NPWS. Your comments on this draft plan may contain information that is defined as "personal information" under the NSW Privacy and Personal Information Protection Act 1998. The submission of personal information with your comments is voluntary.

# **RETENTION OF TITLE**

HER Excellency the Governor, by deputation of Her Majesty the Queen, has been pleased to approve of the retention of the title "Honourable" by former Justice Kenneth Robert HANDLEY, AO, following his retirement from judicial office on 11 January 2007.

## **RURAL FIRES ACT 1997**

Local Bush Fire Danger Period Variation

PURSUANT to Section 82 of the Rural Fires Act 1997, as amended, the Commissioner of the NSW Rural Fire Service, following consultation with the local stakeholders, declares the following Local Bush Fire Danger Period Variation:

Area of Variation:

Monaro Team Incorporating: Bombala Council Cooma-Monaro Shire Council Snowy River Shire Council The Local Bush Fire Danger period has been revoked for the period 12 March until 31 March 2007.

During this period permits pursuant to section 87 of the Rural Fires Act 1997, as amended, will not be required for the lighting of fire for the purposes of land clearance or firebreaks.

ROB ROGERS, AFSM, ActingCommissioner

## **RURAL FIRES ACT 1997**

Local Bush Fire Danger Period Variation

PURSUANT to section 82 of the Rural Fires Act 1997, as amended, the Commissioner of the NSW Rural Fire Service, following consultation with the local stake holders, declares the following Local Bush Fire Danger Period Variation:

Area of Variation:

Manning Team Incorporating: Gloucester Shire Council,

Greater Taree City Council, Great Lakes Council, and Port Macquarie-Hastings Council

The Local Bush Fire Danger period has been revoked for the period 7 March until 31 March 2007.

During this period permits pursuant to section 87 of the Rural Fires Act 1997, as amended, will not be required for the lighting of fire for the purposes of land clearance or fire breaks.

ROB ROGERS, AFSM, ActingCommissioner

#### **RURAL FIRES ACT 1997**

PURSUANT to section 82 of the Rural Fires Act 1997 as amended, the Commissioner of the NSW Rural Fire Service, following consultation with the local stakeholders, declares the following Local Bush Fire Danger Period Variation:

> Area of Variation: Clarence Valley FCC Incorporating: Clarence Valley Council

The Local Bush Fire Danger period has been revoked for the period 10 March until 31 March 2007.

During this period permits pursuant to section 87 of the Rural Fires Act 1997 as amended will not be required for the lighting of fire for the purposes of land clearance or fire breaks.

ROB ROGERS, AFSM, Acting Commissioner

# SYDNEY WATER ACT 1994 LAND ACQUISITION (JUST TERMS COMPENSATION) ACT 1991

Notice of Compulsory Acquisition of Land at Gerroa in the Local Government Area of Kiama

SYDNEY WATER CORPORATION declares, with the approval of Her Excellency the Governor, that the land described in the First Schedule hereto is acquired by compulsory process under the provisions of the Land

Acquisition (Just Terms Compensation) Act 1991, for the purpose of the Sydney Water 1994.

Dated at Sydney, this 10th day of January 2007.

Signed for Sydney Water Corporation ) by its Attorneys JEFFREY FRANCIS ) COLENSO and KEVIN ANDREW ) HANLEY, who hereby state at the time ) of executing this instrument have no ) notice of the revocation of the Power ) of Attorney Registered No. 323, Book ) 4465, under the Authority of which this ) instrument has been executed. )

Signed: J. Colenso Signed: K. Hanley

#### SCHEDULE 1

All that piece or parcel of land in the Local Government Area of Kiama, Parish of Coolangatta, County of Camden and State of New South Wales, being Lot 1, Deposited Plan 1068566, containing 772.6 square metres said to be Crown Land.

Sydney Water Reference: 455215F2.

## SYDNEY WATER ACT 1994

## LAND ACQUISITION (JUST TERMS COMPENSATION) ACT 1991

Notice of Compulsory Acquisition of Land and Easement at Gerroa in the Local Government Area of Kiama

SYDNEY WATER CORPORATION declares, with the approval of Her Excellency the Governor, that all of the estate and interests including native title interests if any in the land described in the First Schedule hereto and that the interest including to the extent necessary native title interests if any in land described in the Second Schedule and Third Schedule hereto are acquired by compulsory process under the provisions of the Land Acquisition (Just Terms Compensation) Act 1991, for the purpose of the Sydney Water Act 1994.

Dated at Sydney, this 10th day of January 2007.

Signed for Sydney Water Corporation ) by its Attorneys JEFFREY FRANCIS ) COLENSO and KEVIN ANDREW ) HANLEY, who hereby state at the time ) of executing this instrument have no ) notice of the revocation of the Power ) of Attorney Registered No. 323, Book ) 4465, under the Authority of which this ) instrument has been executed. )

Signed: J. Colenso Signed: K. Hanley

# SCHEDULE 1

All that piece or parcel of land in the Local Government Area of Kiama, Parish of Coolangatta, County of Camden and State of New South Wales, being Lot 1, Deposited Plan 1065350, containing 92.0 square metres said to be Crown Land.

## SCHEDULE 2

Easement for Access Purposes more fully described in Memorandum 7158333L over all those pieces or parcels of land in the Local Government Area of Kiama, Parish of Coolangatta, County of Camden and State of New South

1765

Wales, being part of Lot 1 and Lot 2 in Deposited Plan 190281, having areas of 124.7 square metres and 250.3 square metres respectively and shown on Deposited Plan 1065350 as "(A) PROPOSED EASEMENT FOR ACCESS VARIABLE WIDTH".

#### SCHEDULE 3

Easement for Access, Electricity Purposes, Sewerage Purposes, Telecommunications Purposes and Water Supply Purposes more fully described in Memorandum 7158335G over all that piece or parcel of land in the Local Government Area of Kiama, Parish of Coolangatta, County of Camden and State of New South Wales, being part of Lot 2 in Deposited Plan 190281, having an area of 26.3 square metres and shown on Deposited Plan 1065350 as "(B) PROPOSED EASEMENT FOR ACCESS AND SERVICES 3 WIDE".

Sydney Water Reference: 455223FA.

#### **SYDNEY WATER ACT 1994**

### LAND ACQUISITION (JUST TERMS COMPENSATION) ACT 1991

Notice of Compulsory Acquisition of Land and Easement at Gerringong in the Local Government Area of Kiama

SYDNEY WATER CORPORATION declares, with the approval of Her Excellency the Governor, that the interest including to the extent necessary native title interests if any in land described in the First Schedule hereto is acquired by compulsory process under the provisions of the Land Acquisition (Just Terms Compensation) Act 1991, for the purpose of the Sydney Water Act 1994.

Dated at Sydney, this 10th day of January 2007.

Signed for Sydney Water Corporation ) by its Attorneys JEFFREY FRANCIS ) COLENSO and KEVIN ANDREW ) HANLEY, who hereby state at the time ) of executing this instrument have no ) notice of the revocation of the Power ) of Attorney Registered No. 323, Book ) 4465, under the Authority of which this ) instrument has been executed. )

Signed: J. Colenso

Signed: K. Hanley

#### **SCHEDULE 1**

An Easement for Sewerage Purposes more fully described in Memorandum 7158328D lodged at the Department of Lands (Division of Land and Property Information NSW), Sydney over all that piece or parcel of land having an area of 318.2 square metres in the Local Government Area of Kiama, Parish of Broughton, County of Camden and State of New South Wales, being the land shown on Deposited Plan 1065338 as "(B) PROPOSED EASEMENT FOR SEWERAGE PURPOSES 3 WIDE & VAR.", being part of Lot 7003, DP 1069649.

Sydney Water Reference: 455223FA.

#### WILDERNESS ACT 1987

Declaration of Wilderness Areas

I, ROBERT JOHN DEBUS, M.P., Minister for the Environment in the State of New South Wales, declare the lands described in the Schedule hereunder, within Wollemi National Park, to be part of the Wollemi Wilderness Area under the provisions of section 8(1A) of the Wilderness Act 1987.

> BOB DEBUS, M.P., Minister for the Environment

#### **SCHEDULE**

Land District and L.G.A. – Muswellbrook

County Hunter, Parish Nullo, 113.31 hectares, being Lots 1, 2, 3, 4, 5, 6 and 9, DP 753802.

NPWS/04/06278 and F/3952.

# **TOTALIZATOR ACT 1997**

# TAB LIMITED TOTALIZATOR RULES

In accordance with the provision of section 54(1) of the *Totalizator Act 1997*, the Minister for Gaming and Racing has approved of amendments to the Totalizator Rules. The amendments, to commence on date of gazettal, are as follows:

# Amendment of Rule 2.4.2

Delete current Rule 2.4.2 and replace with the following:

2.4.2 any greater amounts invested on a totalizator must be a multiple of the relevant single unit of investment for that totalizator type:

totalizator type	unit of investment	investment multiples
Racing	\$0.50	\$0.50
FootyTAB - AFL		
- Double	\$0.50	\$0.50
- Xtra Double	\$0.50	\$0.50
- Half/Full Double	\$0.50	\$0.50
- Half/Full Xtra Double	\$0.50	\$0.50
- Quad	\$0.50	\$0.50
- Quarter Quad	\$0.50	\$0.50
- Win	\$0.50	\$1.00
- Pick The Margins	\$0.50	\$1.00
- Pick the Score	\$0.50	\$1.00
- Pick the Winners	\$0.50	\$1.00
- Tip7	\$0.50	\$5.00
- Tip8	\$0.50	\$5.00
On anto Dattin a Events	<u>ФО ГО</u>	¢4.00
Sports Betting Events other than FootyTab - AFL	\$0.50	\$1.00

# 17 FOOTYTAB

# 17.2 Definitions for footyTAB

After "away team" insert the following new definition:

"**Double and Xtra double**" consists of a schedule of two matches in which fifteen possible margins between the number of points scored by the two teams in each match are offered;

Replace the definition for "game" with the following:

"game" means a match, or a schedule of matches nominated by TAB for the purpose of investments and which is known as either "Pick The Winners ", "Pick The Margins", "Pick The Score", "Double", "Xtra Double", "Half/Full Double", "Half/Full Xtra Double", "Quad", "Quarter Quad", "Tip 8", "Tip 7" or "Win";

After "game" insert the following new definition:

"Half/Full double and Half/Full Xtra Double" consist of a schedule of two halves of a match in which fifteen possible margins between the number of points scored by the two teams are offered for each of the halves of that match;

After "home team" insert the following new definitions:

"leading team" means the team that has a progressive score in excess of the opposing team;

"losing team" means in respect of Pick the Score, the team acquiring the lower number of points scored in each match.

Replace the definition for "**pick the margins**" with the following:

"Pick The Margins" consists of a schedule of matches in which five possible margins between the number of points scored by the two teams in each match are offered;

Delete the definition for "pick the margins soccerTAB".

Replace the definition for "pick the score footyTAB" with the following:

"Pick The Score" consists of a match in which final score options are offered;

Delete the definition for "pick the team footyTAB".

Replace the definition for "pick the winners footyTAB" with the following:

"Pick The Winners" consists of a schedule of matches in which one team in each match is allotted a points start;

After "points start" insert the following new definitions:

"Quad" consists of a schedule of four matches in which fifteen possible margins between the number of points scored by the two teams in each match are offered;

"Quarter Quad" consists of a schedule of four quarters of a match in which fifteen possible margins between the number of points scored by the two teams are offered for each of the quarters of that match;

Replace the definition for "score range" with the following:

"score range" means a defined range of points as shown in Appendix 4 from which the investor may make a selection for Pick the Margins, Win, Double, Xtra Double, Half/Full Double, Half/Full Xtra Double, Quad and Quarter Quad games;

After "score range" insert the following new definitions:

"**Tip 7**" consists of a schedule of seven matches in which a home team and away team selection in each match is offered;

**"Tip 8**" consists of a schedule of eight matches in which a home team and away team selection in each match is offered;

"Win" consists of a match in which ten possible margins between the number of points scored by the two teams for the match are offered;

Replace the definition for "winning margin" with the following:

"winning margin" means the difference between the progressive scores of the two teams in a match at quarter time, half time, three quarter time, or the final scores, as the case may be;

Replace the definition for "winning team" with the following:

"winning team" - means:

- (a) in respect of Pick The Winners, the team acquiring the higher number of points after the addition of the points start to the number of points scored in each match; or
- (b) in respect of Pick The Margins, the team, or teams in the case of a drawn result, with the winning margin in each match; or
- (c) in respect of Pick The Score, the team acquiring the higher number of points scored in each match; or
- (d) in respect of Win, Double, Xtra Double and Quad the team, or teams in the case of a drawn result, with the winning margin in each match; or
- (e) in respect of Half/Full Double and Half/Full Xtra Double, the team, or teams in the case of a drawn result, with the winning margin at half time in the match and the winning margin at the conclusion of the match; or
- (f) in respect of Quarter Quad, the team, or teams in the case of a drawn result, with the winning margin at each respective quarter of the match and the winning margin at the conclusion of the match; or
- (g) in respect of Tip 7 or Tip 8, the team, or teams in the case of a drawn result, which is declared to be the winner of the match.

## Amendment of Rule 17.3

Delete current Rule **17.3.1** and replace with the following:

17.3.1 The object of the game is to select the winning teams in each of the matches which are included in that game or in the case of "Pick The Score ", to select the final score for the home team and away team respectively.

Delete current Rule **17.3.2** and replace with the following:

17.3.2 To invest on the game, the investor is required to forecast the result of each of the matches in that game, marking each forecast on an

entry form so that the minimum number of forecasts made by an investor corresponds with the number of matches in the game or in the case of "Pick the Score ", a minimum of one final score.

Delete the current Rule **17.3.5** and replace with the following:

- 17.3.5 (a) Where a match in a Pick The Winners, Pick The Margins or Pick The Score is abandoned or postponed to another date, the result of the game will be declared and the dividend calculated on those matches completed; provided however that if a match is subsequently completed prior to midnight on the date on which the last match for that round was originally scheduled, then the result of the game may be declared on that day.
  - (b) A Pick The Winners, Pick The Margins, or Pick the Score game will be terminated and refunds will be made to all investors where:
    - (i) all the matches in the game are abandoned or postponed to another date; or
    - (ii) in respect of Pick The Winners or Pick The Margins, less than three matches in the game are completed prior to midnight on the date on which the last match for that round was originally scheduled.

Delete current Rules **17.3.6 through to 17.3.14** and replace in the following terms:

- 17.3.6 Where any match in a Quad, Tip 8 or Tip 7 game is cancelled, postponed or abandoned, regardless of whether the match is replayed, all selections on that match shall be deemed to be selections on the winning team, and the Quad, Tip 8 or Tip 7 pools shall be divided in accordance with clauses 17.3.25, 17.3.27 and 17.3.28 respectively.
- 17.3.7 Where all matches in a Quad, Tip 8 or Tip 7 game are cancelled, postponed or abandoned, regardless of whether the matches are replayed, all investments on the game shall be refunded. However the investments refunded will not include any money carried from a previous Quad, Tip 8 or Tip 7 game and any such money shall be added to and form part of a subsequent Quad, Tip 8 or Tip 7 game pool.
- 17.3.8 Where the first match in a Double or Xtra Double game is cancelled, postponed or abandoned, regardless of whether the match is replayed, a dividend shall be determined on the result of the second match in the game whereby the dividend pool will be divided among investors in the following order of priority:
  - investors selecting any selection in the first match of that game and the winning team in the second match of that game;

- (b) investors selecting any selection in the first match of that game and the team which is declared the winner together with the score range or ranges nearest to the winning team in the second match of that game.
- 17.3.9 Where the second match in a Double or Xtra Double game is cancelled, postponed or abandoned, regardless of whether the match is replayed, a dividend shall be determined on the result of the first match in the game whereby the dividend pool will be divided among investors in the following order of priority:
  - investors selecting any selection in the second match of that game and the winning team in the first match of that game;
  - (b) investors selecting any selection in the second match of that game and the team which is declared the winner together with the score range or ranges nearest to the winning team in the first match of that game.
- 17.3.10 Where both matches of a Double or Xtra Double game are cancelled, postponed or abandoned, regardless of whether any match is replayed, all investments on that Double or Xtra Double game shall be refunded to the investors.
- 17.3.11 Where the match of a Win game is cancelled, postponed or abandoned, regardless of whether the match is replayed, all investments on that Win game shall be refunded to the investors.
- 17.3.12 Where the match of a Quarter Quad, Half/Full Double or Half/Full Xtra Double game is cancelled, postponed or abandoned, regardless of whether the match is replayed, all investments on that Quarter Quad, Half/Full Double or Half/Full Xtra Double game shall be refunded to the investors.
- 17.3.13 In the event of one of the teams in a match forfeiting the match, the opposing team will be deemed the winning team encompassing all of the winning margins offered for that team. In the case of "Pick The Score" investors will be eligible for a refund in accordance with these rules.
- 17.3.14 Subject to this clause 17, the relevant dividend pool for the game is to be divided among those investors selecting the winning team in all matches, halves or quarters in the game, as the case may be, or in the case of " Pick The Score", the final scores for both the home team and the away team.

# Insert New Rules 17.3.15 to 17.3.32

- 17.3.15 For the purposes of section 17, a draw is not a score range for the purpose of conducting countbacks for Double, Xtra Double, Half/Full Double, Half/Full Xtra Double, Quad and Quarter Quad.
- 17.3.16 Where as the result of a draw in the match in a Win game, investors on two selections become entitled to a dividend:

- (a) the dividend pool shall be divided into two equal parts; and
- (b) each part will be treated separately; and
- (c) dividends shall be calculated by dividing each part amongst the investors on each backed selection.
- 17.3.17 Where in a match a draw occurs, both competitors shall be deemed as winners for the purposes of determining which selections are the winning team. Subject to clause 17.3.18, where as a result of a draw in any match in a Tip 8 or Tip 7 game investors on two or more combinations become entitled to a dividend:
  - (a) the dividend pool shall be divided into as many equal parts as there are backed combinations; and
  - (b) each part will be treated separately; and
  - (c) dividends shall be calculated by dividing each part amongst the investors on each backed combination.
- 17.3.18 Where draws occur in more than four matches resulting in there being more than sixteen potential winning combinations in a Tip 8 or Tip 7 game, for the purpose of declaration of dividends the dividend pool shall be divided equally amongst the investors on each backed combination.
- 17.3.19 In the event no investor selects the winning team in all matches in "Pick The Winners", the dividend pool will be divided among investors who select the winning team in the most number of matches in the game.
- 17.3.20 In the event no investor selects the winning team in all matches in "Pick The Margins", the relevant dividend pool will continue to carry forward to the next round of betting until:
  - (a) the dividend pool can be divided among those investors selecting the winning team in all matches in the game; or
  - (b) TAB determines a schedule of matches to be the last of the season whereby payout may be divided among those investors selecting the most number of winning matches in the game.
- 17.3.21 In the event no investor selects the final score, not being a drawn match, in respect of "Pick The Score", the dividend pool will be divided among investors in the following order of priority:-
  - (a) Investors selecting the winning team's score and the losing team's score plus or minus one point.
  - (b) Investors selecting the winning team's score plus or minus one point and the losing team's score.

- (c) Investors selecting the winning team's score plus or minus one point and the losing team's score plus or minus one point.
- (d) Investors selecting the winning team's score and the losing team's score plus or minus two points.
- (e) Investors selecting the winning team's score plus or minus two points and the losing team's score.
- (f) Investors selecting the winning team's score plus or minus one point and the losing team's score plus or minus two points.
- (g) Investors selecting the winning team's score plus or minus two points and the losing team's score plus or minus one point.
- (h) Investors selecting the winning team's score plus or minus two points and the losing team's score plus or minus two points.
- (i) Investors selecting the winning team's score and the losing team's score plus or minus three points.
- (j) Investors selecting the winning team's score plus or minus three points and the losing team's score.
- (k) Investors selecting the winning team's score plus or minus one point and the losing team's score plus or minus three points.
- Investors selecting the winning team's score plus or minus two points and the losing team's score plus or minus three points.
- (m) Investors selecting the winning team's score plus or minus three points and the losing team's score plus or minus one point.
- (n) Investors selecting the winning team's score plus or minus three points and the losing team's score plus or minus two points.
- (o) Investors selecting the winning team's score plus or minus three points and the losing team's score plus or minus three points.
- (p) Investors selecting the winning team's score and any score for the losing team.
- (q) Investors selecting any score for the winning team and the losing team's score.
- (r) Investors selecting any score for either team.

- 17.3.22 In the event no investor selects the final score of a drawn match in respect of "Pick The Score", the dividend pool will be divided among investors in the following order of priority:
  - (a) Investors selecting a drawn result being the home team's score plus or minus one point and the away team's score plus or minus one point.
  - (b) Investors selecting a drawn result being the home team's score plus or minus two points and the away team's score plus or minus two points.
  - (c) Investors selecting a drawn result being the home team's score plus or minus three points and the away team's score plus or minus three points.
  - (d) Investors selecting the home team's score and the away team's score plus or minus one point.
  - (e) Investors selecting the home team's score plus or minus one point and the away team's score.
  - (f) Investors selecting the home team's score plus or minus one point and the away team's score plus or minus one point, not being a drawn result selection.
  - (g) Investors selecting the home team's score and the away team's score plus or minus two points.
  - (h) Investors selecting the home team's score plus or minus two points and the away team's score.
  - Investors selecting the home team's score plus or minus one point and the away team's score plus or minus two points.
  - (j) Investors selecting the home team's score plus or minus two points and the away team's score plus or minus one point.
  - (k) Investors selecting the home team's score plus or minus two points and the away team's score plus or minus two points, not being a drawn result selection.
  - Investors selecting the home team's score and the away team's score plus or minus three points.
  - (m) Investors selecting the home team's score plus or minus three points and the away team's score.
  - (n) Investors selecting the home team's score plus or minus one point and the away team's score plus or minus three points.
  - (o) Investors selecting the home team's score plus or minus two points and the away team's score plus or minus three points.
  - (p) Investors selecting the home team's score plus or minus three points and the away team's score plus or minus one point.

- (q) Investors selecting the home team's score plus or minus three points and the away team's score plus or minus two points.
- (r) Investors selecting the home team's score plus or minus three points and the away team's score plus or minus three points, not being a drawn result selection.
- (s) Investors selecting the home team's score and any score for the away team.
- (t) Investors selecting any score for the home team and the away team's score.
- (u) Investors selecting any score for either team.
- 17.3.23 Subsection (3) of the minimum dividend provisions set out in Appendix 2 does not apply in respect to dividends under these rules for sports betting events.
- 17.3.24 In the event no investor selects the winner in a Win game, the dividend pool will be refunded to investors.
- 17.3.25 In the event no investor selects the winning team in all matches in a Quad game, the dividend pool will carry forward to the next round of betting until:
  - (a) the dividend pool can be divided among those investors selecting the winning team in all matches in the game; or
  - (b) TAB determines the dividend pool shall not carry forward to the next round of betting whereby the dividend pool will be dividend among investors in the following order of priority:
    - investors selecting the winning teams in any three matches in the game and the team which is declared the winner of the other match in the game irrespective of score range;
    - (ii) investors selecting the winning teams in any two matches in the game and the teams which are declared the winners of the other two matches in the game irrespective of score range;
    - (iii) investors selecting the winning team in any match of the game and the teams which are declared the winners of the other three matches in the game irrespective of score range;
    - (iv) investors selecting the teams which are declared the winners in each of the four matches in the game, irrespective of score range;

and if none of these alternative combinations has been selected, the dividend pool shall be refunded to the investors.

- 17.3.26 In the event no investor selects the winning team in all four quarters of a Quarter Quad game, the dividend pool will carry forward to the next round of betting until:
  - (a) the dividend pool can be divided among those investors selecting the winning team in all four quarters of the match in a game; or
  - (b) TAB determines the dividend pool shall not carry forward to the next round of betting whereby the dividend pool will be dividend among investors in the following order of priority:
    - investors selecting the winning team at the end of each of the first three quarters of the match, and the team that is declared the winner at the end of the fourth quarter in the match, irrespective of score range;
    - (ii) investors selecting the winning team at the end of each of the first three quarters of the match, and any selection in the fourth quarter in the match;
    - (iii) investors selecting the winning team at the end of each of the first two quarters of the match, the team that is leading at the end of the third quarter of the match, irrespective of score range, and the team that is declared the winner at the end of the fourth quarter in the match, irrespective of score range;
    - (iv) investors selecting the winning team at the end of the first quarter of the match, the teams that are leading at the end of the second and third quarters of the match, irrespective of score range, and the team that is declared the winner at the end of the fourth quarter in the match, irrespective of score range

and if none of these alternative combinations has been selected, the dividend pool shall be refunded to the investors.

- 17.3.27 In the event no investor selects the winning team in all matches in a Tip 8 game, the dividend pool will carry forward to the next round of betting until:
  - (a) the dividend pool can be divided among those investors selecting the winning team in all matches in the game; or
  - (b) TAB determines the dividend pool shall not carry forward to the next round of betting whereby the dividend pool will be dividend among investors in the following order of priority:
    - (i) investors selecting the winning team in any seven matches;
    - (ii) investors selecting the winning team in any six matches;

- (iii) investors selecting the winning team in any five matches;
- (iv) investors selecting the winning team in any four matches;
- investors selecting the winning team in any three matches;
- (vi) investors selecting the winning team in any two matches;
- (vii) investors selecting the winning team in any match;

and if none of these alternative combinations has been selected, the dividend pool shall be refunded to the investors. Any previously carried forward jackpot will carry forward to the next round of betting.

- 17.3.28 In the event no investor selects the winning team in all matches in a Tip 7 game, the dividend pool will carry forward to the next round of betting until:
  - (a) the dividend pool can be divided among those investors selecting the winning team in all matches in the game; or
  - (b) TAB determines the dividend pool shall not carry forward to the next round of betting whereby the dividend pool will be divided among investors in the following order of priority:
    - (i) investors selecting the winning team in any six matches;
    - (ii) investors selecting the winning team in any five matches;
    - (iii) investors selecting the winning team in any four matches;
    - (iv) investors selecting the winning team in any three matches;
    - (v) investors selecting the winning team in any two matches;
    - (vi) investors selecting the winning team in any match;

and if none of these alternative combinations has been selected, the dividend pool shall be refunded to the investors. Any previously carried forward jackpot will carry forward to the next round of betting.

- 17.3.29 In the event no investor selects the winning team in all matches in a Double or Xtra Double game, the dividend pool will carry forward to the next round of betting until:
  - (a) the dividend pool can be divided among those investors selecting the winning team in all matches in the game; or
  - (b) TAB determines the dividend pool shall not carry forward to the next round of betting whereby the dividend pool will

be dividend among investors in the following order of priority:

- investors selecting the team which is declared the winner and the score range or ranges closest to the winning team in the match that TAB specifies to be the first match of the game, and the winning team in the match that TAB specifies to be the second match of the game;
- (ii) investors selecting the team which is declared the winner and the score range or ranges closest to the winning team in the match that TAB specifies to be the second match of the game, and the winning team in the match that TAB specifies to be the first match of the game

and if none of these alternative combinations has been selected, the dividend pool shall be refunded to the investors. Any previously carried forward jackpot will carry forward to the next round of betting.

- 17.3.30 In the event no investor selects the winning team in both halves of a Half/Full Double or Half/Full Xtra Double game, the dividend pool will carry forward to the next round of betting until:
  - (a) the dividend pool can be divided among those investors selecting the winning team in both halves of the match in a game; or
  - (b) TAB determines the dividend pool shall not carry forward to the next round of betting whereby the dividend pool will be dividend among investors in the following order of priority:
    - investors selecting the team that is leading and the score range or ranges closest to the winning team in the first half of the match and the winning team in the second half of the match;
    - (ii) investors selecting the team that is leading and the score range or ranges closest to the winning team in the second half of the match and the winning team in the first half of the match;

and if none of these alternative combinations has been selected, the dividend pool shall be refunded to the investors. Any previously carried forward jackpot will carry forward to the next round of betting.

17.3.31 (a) In the event of any match extending into extra time in accordance with the rules governing the particular contest, TAB will take into account any points scored during that period for the purposes of determining the result of the match.

- (b) TAB will not take into account any points scored during a penalty shoot out for the purposes of determining the result of the match.
- 17.3.32 In the event of any match being replayed for any reason clause 3.3.2(b) applies.

# **Insert New Appendix 4 after Appendix 3**

# APPENDIX 4 – SELECTION NUMBERS AND SCORE RANGES FOR SPORTS TOTALIZATOR

(I) INKE FICK			
SELECTIONS	HOME TEAM TO WIN/LEAD BY	SELECTIONS	AWAY TEAM TO WIN BY
1	Score Range 1 – 12	4	Score Range 1 – 12
2	Score Range 13 +	5	Score Range 13+
3	DRAWN GAME/TIED SCORES		

# (1) NRL PICK THE MARGINS

# (2) AFL WIN

SELECTIONS	HOME TEAM TO WIN/LEAD BY	SELECTIONS	AWAY TEAM TO WIN BY
1	Score Range 0 – 12	6	Score Range 0 – 12
2	Score Range 13 – 24	7	Score Range 13 – 24
3	Score Range 25 – 42	8	Score Range 25 – 42
4	Score Range 43 – 60	9	Score Range 43 – 60
5	Score Range 61+	10	Score Range 61+

# (3) AFL DOUBLE, AFL XTRA DOUBLE, AFL HALF/FULL DOUBLE, AFL HALF/FULL XTRA DOUBLE, AFL QUAD AND AFL QUARTER QUAD

SELECTIONS	HOME TEAM TO WIN/LEAD BY	SELECTIONS	AWAY TEAM TO WIN BY
1	Score Range 0 – 12	9	Score Range 0 – 12
2	Score Range 13 – 24	10	Score Range 13 – 24
3	Score Range 25 – 36	11	Score Range 25 – 36
4	Score Range 37 – 48	12	Score Range 37 – 48
5	Score Range 49 – 60	13	Score Range 49 – 60
6	Score Range 61 – 72	14	Score Range 61 – 72
7	Score Range 73+	15	Score Range 73+
8	DRAWN GAME/TIED SCORES		

# TENDERS

# **Department of Commerce**

# SUPPLIES AND SERVICES FOR THE PUBLIC SERVICE

Information in relation to the Department of Commerce proposed, current and awarded tenders is available on:

http://www.tenders.nsw.gov.au

# **PRIVATE ADVERTISEMENTS**

# **COUNCIL NOTICES**

# ARMIDALE DUMARESQ COUNCIL

Local Government Act 1993

Land Acquisition (Just Terms Compensation) Act 1991

#### Notice of Compulsory Acquisition of Land

ARMIDALE DUMARESQ COUNCIL declares, with the approval of Her Excellency the Governor, that the land described in the Schedule below, excluding any mines or deposits of minerals in the land, is acquired by compulsory process in accordance with the provisions of the Land Acquisition (Just Terms Compensation) Act 1991, for the purpose of a sewer pumping station. Dated at Armidale, this second day of March 2007. SHANE BURNS, General Manager, PO Box 75A, Armidale NSW 2350.

## SCHEDULE

Lot 1106, DP 755808.

[3052]

### **BOURKE SHIRE COUNCIL**

### Pesticide Use Notification Plan

BOURKE SHIRE COUNCIL would like to advise the public that it has developed a Pesticides Use Notification Plan. This plan has been on public exhibition for the required 28 days. The plan was approved at Council's normal monthly meeting held on the 23 October 2006, resolution number 481/2006.

The plan has been prepared as required under the Pesticides Regulations 1995, as amended. The plan explains how Council shall notify members of the community about the use of pesticides in public places that it owns or controls.

A copy of the plan may viewed or obtained from Council's website www.bourke.nsw.gov.au or viewed free of charge at Council's Offices, 29 Mitchell Street, Bourke, during normal business hours. KEN CROSKELL, General Manager, Bourke Shire Council, PO Box 21, Bourke NSW 2840. [3053]

## **CABONNE COUNCIL**

#### Erratum

THE dedication of public road published on 23 February 2007, incorrectly noted part 1 of the Schedule as "all that piece or parcel of land known as Lot 35 in DP 1092964 in the Shire of Cabonne, Parish of Clarendon, County of Bathurst, and as described in Folio Identifier 35/1092964."

This notice declares that the land to be dedicated as public road is all that piece or parcel of land known as Lot 8 in DP 1092964 in the Shire of Cabonne, Parish of Clarendon, County of Bathurst, and as described in Folio Identifier 8/1092964.

G. L. P. FLEMING, General Manager, Cabonne Council, PO Box 17, Molong NSW 2866. [3054]

#### **CABONNE COUNCIL**

#### Roads Act 1993, Section 10

NOTICE is hereby given that Cabonne Council dedicates the lands described in the Schedule below as public road under section 10 of the Roads Act 1993. G. L. P. FLEMING, General Manager, Cabonne Council, PO Box 17, Molong NSW 2866.

#### SCHEDULE

Under Deposited Plan 229163 a Plan of Road 100 links wide within Portions 36, 1 and 32, Parish Cudal and Portion 22, Parish of Murga.

It is intended to dedicate the strips of land 100 links wide shown thereon by 'abcd' of 2ac 0r 3 1/2p., 'cdef' of 4ac 2r 20.3p., 'ghjk' of 1r 37p and 'lmno' of 2r 15 1/2p as public road. [3055]

#### **GREATER HUME SHIRE COUNCIL**

Local Government Act

Land Acquisition (Just Terms Compensation) Act 1991

Notice of Compulsory Acquisition of Land

GREATER HUME SHIRE COUNCIL declares, with the approval of Her Excellency the Governor, that the land and right of carriageway described in the schedule below, excluding any mines or deposits of minerals in the land, is acquired by compulsory process in accordance with the provisions of the Land Acquisition (Just Terms Compensation) Act 1991 for the purpose of a Rural Fire Brigade Station and associated access.

Dated at Culcairn this 19th day of July 2006.

S. PINNICK, Acting General Manager, Greater Hume Shire Council, PO Box 99, Holbrook NSW 2644

## SCHEDULE

Lot 2, DP 1072504 and Right of carriageway Marked 'R'.

As shown on DP 1072504. [3056]

## HOLROYD CITY COUNCIL

Roads (General) Regulation 2000

Naming of Roads

PURSUANT to Clause 9 of the Roads (General) Regulation 2000, notice is hereby given of the naming of the following six (6) new roads within Nelsons Ridge Estate, Pemulwuy:

Road Names:

- Dhinburri Way Burriang Way
- Bunnai Road
- Wari Street
- Nea Drive
- Griffins Avenue

Dated at Merrylands this 5th day of March 2007. M. ISMAY, Acting General Manager, Holroyd City Council, Memorial Avenue, Merrylands NSW 2160. [3057]

# PENRITH CITY COUNCIL

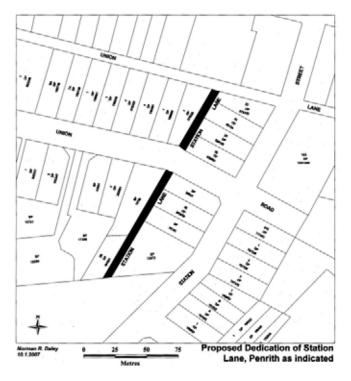
Roads Act 1993 – Section 16

#### Dedication of Land by Council as a Public Road

NOTICE is hereby given that Penrith City Council in pursuance of section 16 of the Roads Act 1993, dedicates the land described in the Schedule as public road. Dated at Penrith, 9 March 2007. ALAN TRAVERS, General Manager, Penrith City Council, PO Box 60, Penrith NSW 2750.

#### **SCHEDULE**

That part of the land identified as Station Lane, Penrith, that is part of the land contained in Plan of Part of Woodriffs Estate (File Plan 976320), Parishes of Castlereagh and Mulgoa, County of Cumberland and LGA of Penrith. Station Lane, Penrith, is located west off Station Road, Penrith and runs parallel to it, commences from Union Lane, Penrith, dissects Union Road, Penrith and terminates at the southwestern end of Lot 2B, DP 161921 and Lot 13, SP 13673 as shown shaded in heavy black on the accompanying plan.



[3058]

#### **ROCKDALE CITY COUNCIL**

Road Dedication – Section 16, Roads Act 1993

PURSUANT to section 16 of the Roads Act 1993, Rockdale City Council hereby dedicates the following land as public road. CHRIS WATSON, General Manager, Rockdale City Council, PO Box 21, Rockdale NSW 2216.

#### **SCHEDULE**

That part of the land (Tantallon Lane) at Arncliffe, Parish St George, County Cumberland, between Lot B, DP 306071 and Lot 11, section D, DP 2271.



- -

#### SHOALHAVEN CITY COUNCIL

Local Government Act 1993

Land Acquisition (Just Terms Compensation) Act 1991

#### Notice of Compulsory Acquisition of Land

SHOALHAVEN CITY COUNCIL declares, with the approval of Her Excellency the Governor, that the land described in the Schedule below, excluding mines and minerals in the land are acquired by compulsory process in accordance with the provisions of the Land Acquisition (Just Terms Compensation) Act 1991, for the purpose of bringing the Callala Waste Transfer Station into public ownership. Dated at Nowra, this 2nd day of March 2007. R. PIGG, General Manager, Shoalhaven City Council, PO Box 42, Nowra NSW 2541.

#### **SCHEDULE**

Lot 1, DP 1053836.

[3060]

#### SUTHERLAND SHIRE COUNCIL

Roads Act 1993

Roads (General) Regulation 2000

Naming of Roads at Miranda

NOTICE is hereby given that Sutherland Shire Council, has pursuant to section 162 of the Roads Act 1993 and Part 2 of The Roads (General) Regulation 2000, notified the proponents by way of advertisement and written correspondence, for a period not less than one (1) month, of the intention to name the following roads:

Rename part of Garnet Road from the corner of Port Hacking Road to the open stormwater channel adjacent to No. 1 Garnet Road, Miranda, to Bowral Avenue, Miranda.

Having given due consideration to all submissions, the General Manager under delegated authority approved the above mentioned road name for gazettal. J. W. RAYNER, General Manager, Sutherland Shire Council, PO Box 17, Sutherland NSW 1499. [3061]

# CITY OF SYDNEY

#### Pesticides Use Notification Plan

THE City of Sydney has prepared a Pesticide Use Notification Plan, in accordance with provisions of the Pesticide Regulation 1995. The Plan provides information on the types of public places under the City's care and control, where pesticides will be used, how the community will be notified, and what information will be provided about pesticide application.

The Pesticide Use Notification Plan and supplemental information on pesticide use are available to view and download on the City website www.cityofsydney.nsw.gov.au/ pesticides and in hard copy at the following Neighbourhood Service Centres:

CBD Level 2, Town Hall House, 456 Kent Street, Sydney.

Redfern, Tower 2, 1 Lawson Square, Redfern.

Erskineville – Erskinevile Town Hall, 104 Erskineville Road, Erskineville.

Glebe – Glebe Town Hall, 160 Street Johns Road, Glebe.

Kings Cross, 50-52 Darlinghurst Road, Kings Cross.

[3062]

### WILLOUGHBY CITY COUNCIL

Pesticide Regulation 1995

Adoption of Pesticide Notification Plan

IN accordance with NSW Department of Environment and Conservation guidelines, Willoughby City Council has developed a pesticide use notification plan, which following public exhibition, has been adopted by Council on 19 February 2007.

The plan is applicable to pesticide use in areas of public open space and some indoor facilities under the care, control or management of Willoughby City Council.

The Pesticide Use Notification Plan can be viewed 8:30 am – 5 pm at Council's Customer Service located at 31 Victor Street, Chatswood and can also be viewed on Council's website www.willoughby.nsw.gov.au. [3063]

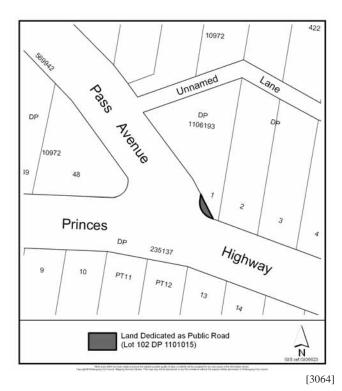
#### WOLLONGONG CITY COUNCIL

Road Dedication – Section 10, Roads Act 1993

PURSUANT to section 10 of the Roads Act 1993, Wollongong City Council hereby dedicates the following Council land as public road. R. J. OXLEY, Chief Executive Officer and General Manager, Wollongong City Council, Locked Bag 8821, Wollongong NSW 2500.

#### **SCHEDULE**

The land situated in the Wollongong City Council area, Parish of Southend and County of Cumberland known as Lot 102, DP 1101015 as shown shaded on the accompanying plan.



## ESTATE NOTICES

NOTICE of intended distribution of estate.-Any person having any claim upon the estate of WILLIAM CHARLES NICHOLLS, late of Ashfield, in the State of New South Wales, retired, who died on 20 September 2006, must send particulars of the claim to the executor, Diana Leslie Thorburn, c.o. Mervyn Finlay, Thorburn & Marshall, Solicitors, Level 2, 225 Macquarie Street, Sydney NSW 2000, within one (1) calendar month from publication of this notice. After that time the assets of the estate and the property may be conveyed and distributed having regard only to the claims of which at the time of conveyance or distribution the executor has notice. Probate was granted in New South Wales on 30 January 2007. MERVYN FINLAY, THORBURN & MARSHALL, Solicitors, Level 2, 225 Macquarie Street, Sydney NSW 2000 (DX 796, Sydney), tel.: (02) 9223 6544. Reference: DLT:212206. [3065]

NOTICE of intended distribution of estate.–Any person having any claim upon the estate of KINGSLEY GORDON PARSONS, late of 6/10-16 Scott Street, Mortdale NSW 2223, in the State of New South Wales, who died on 12 December 2006, must send particulars of his claim to the executors, Jean Emily Parsons and Suzanne Robyn Allen, c.o. Colin J. Duff, Solicitor, 7 Morts Road, Mortdale NSW 2223, within one (1) calendar month from publication of this notice. After that time the assets of the estate may be conveyed and distributed having regard only to the claims of which at the time of conveyance or distribution the executor has notice. Probate was granted in New South Wales on 16 February 2007. COLIN J. DUFF, Solicitor, 7 Morts Road, Mortdale NSW 2223 (DX 11307, Hurstville), tel.: (02) 9570 2022.

[3066]

NOTICE of intended distribution of estate.—Any person having any claim upon the estate of DAPHNE MARIE RAE, late of Mosman, in the State of New South Wales, who died on 28 November 2005, must send particulars of his claim to the executor, James Duncan Rae, c.o. A E Whatmore, G C M Gee & Co, Solicitors, 5/46 Burns Bay Road, Lane Cove NSW 2066, within one (1) calendar month from publication of this notice. After that time the executor may distribute the assets of the estate having regard only to the claims of which at the time of distribution he has notice. Probate was granted in New South Wales on 21 February 2006. A E WHATMORE, G C M GEE & CO, Solicitors, 5/46 Burns Bay Road, Lane Cove NSW 2066 (DX 23306, Lane Cove), Tel.: (02) 9427 0400. [3067]

NOTICE of intended distribution of estate – Any person having any claim upon the estate of CELIA PEARL KAPLIN, late of Unit 4, 2 Peel Street, Dover Heights, who died on 19 July 2006, must send particulars of his claim to the executors, c.o. John S. Fordham, Solicitor, 12 Station Street, West Ryde, within one calendar month from publication of this notice. After that time the executors may distribute the assets of the estate having regard only to the claims of which at the time of distribution they have notice. Probate was granted in New South Wales on 22 February 2007. JOHN S. FORDHAM, Solicitor, 12 Station Street, West Ryde. [3068]

NOTICE of intended distribution of estate – Any person having any claim upon the estate of JANETTE PATRICIA GOODRICK, late of 1/74 Wycombe Road, Neutral Bay, in the State of New South Wales, Wedding Co-Ordinator, who died on 14 October 2006, must send particulars of his/her claim to the executrix, Zoe Baibi c.o. Piper Alderman, Solicitors, Level 23 Governor Macquarie Tower, 1 Farrer Place, Sydney NSW 2000, within one calendar month from publication of this notice. After that time the assets of the estate may be conveyed and distributed having regard only to the claims of which at the time of conveyance or distribution the Executrix has notice. Probate was granted in New South Wales on 8 February 2007. PIPER ALDERMAN, Solicitors, Level 23 Governor Macquarie Tower, 1 Farrer Place, Sydney NSW 2000. [3069]

# **OTHER NOTICES**

# CHARITABLE TRUSTS ACT 1993

Notice Under Section 15

Proposed Cy-Pres Scheme Relating to

The Estate of the Late John Francis Clarke

SECTION 9(1) of the Charitable Trusts Act 1993 permits the application of property cy-pres where the spirit of the original trust can no longer be implemented.

On 3 April 2003 John Francis Clarke executed a will directing payment to 'the following pecuniary legacies... Corpus Christi School Building Fund \$5,000.00 ...'. Mr Clarke died on 11 August 2003 and probate was granted on 29 July 2004.

Searches of the ABN Register, and enquiries of the Corpus Christi School at St Ives and the Catholic Diocese of Broken Bay, which covers the Corpus Christi School at St Ives, reveal that the Corpus Christi School Building Fund has ceased to exist. The Catholic Diocese has informed the Executor of Mr Clarke's Estate that it formerly administered many building funds, including the Corpus Christi School Building Fund, but has replaced them all with one building fund called The Broken Bay Diocesan School Building Fund. The Diocese has recommended that The Broken Bay Diocesan School Building Fund should be the replacement fund for the now non-existent Corpus Christi School Building Fund.

The Solicitor General is of the view that the gift was bequeathed with a general charitable intention and is for a valid charitable purpose, namely religion. The Solicitor General has determined that this is an appropriate matter in which the Attorney General should approve a cy-pres scheme under section 12(1)(a) of the Charitable Trusts Act 1993. The proposed scheme enables the bequest in the late John Francis Clarke's will to the Corpus Christi School Building Fund be applied to another body, being The Broken Bay Diocesan School Building Fund.

Take note that within one month after the publication of this notice any person may make representations or suggestions to the Attorney General in respect of the proposed scheme.

A copy of the proposed scheme may be inspected, by appointment, during business hours at Level 9, Goodsell Building, 8-12 Chifley Square, Sydney. Please telephone (02) 9228-7799 for an appointment.

> LAURIE GLANFIELD, Director General, Attorney General's Department

2 March 2007.

[3070]

ISSN 0155-6320

Authorised to be printed ROBERT J. GALLAGHER, Government Printer.