

Government Gazette

OF THE STATE OF **NEW SOUTH WALES**

Number 38 Friday, 12 March 2010

Published under authority by Government Advertising

LEGISLATION

Online notification of the making of statutory instruments

Week beginning 1 March 2010

THE following instruments were officially notified on the NSW legislation website (www.legislation.nsw.gov.au) on the dates indicated:

Regulations and other statutory instruments

Energy and Utilities Administration Amendment (Fees) Regulation 2010 (2010-79) published LW 5 March 2010

Environmental Planning Instruments

Orange Local Environmental Plan 2000 (Amendment No. 7) (2010-80) – published LW 5 March 2010 Pittwater Local Environmental Plan 1993 (Amendment No. 90) (2010-81) – published LW 5 March 2010

OFFICIAL NOTICES

Appointments

AUSTRALIAN MUSEUM TRUST ACT 1975

Communities NSW

Appointment of Trustees Australian Museum Trust

HER Excellency the Governor, with the advice of the Executive Council, has approved, pursuant to section 6 of the Australian Museum Trust Act 1975, the appointment of Professor Amanda LAWSON as a trustee of the Australian Museum Trust from 10 March 2010 to 31 December 2012.

HER Excellency the Governor, with the advice of the Executive Council, pursuant to Schedule 1, Clause 8 of the Australian Museum Trust Act 1975 has appointed Ms Sam MOSTYN as President of the Australian Museum Trust from 10 March 2010 up to and including 31 December 2011.

The Hon. VIRGINIA JUDGE, M.P., Minister for the Arts

HISTORIC HOUSES ACT 1980

Communities NSW

Appointment of Trustees Historic Houses Trust of New South Wales

HER Excellency the Governor, with the advice of the Executive Council, has approved, pursuant to section 6 of the Historic Houses Act 1980, the following persons being appointed as trustees of the Historic Houses Trust of New South Wales from 10 March 2010 to 31 December 2012 (inclusive):

- (i) Mr Keith COTTIER, A.M. (re-appointment, pursuant to section 6 (1) of the Act: at least one trustee to have knowledge or experience in architecture)
- (ii) Mr Martyn MITCHELL (re-appointment)

The Hon. VIRGINIA JUDGE, M.P., Minister for the Arts

SYDNEY CRICKET AND SPORTS GROUND ACT 1978

Communities NSW

Appointment of Trustee

HER Excellency the Governor, with the advice of the Executive Council, pursuant to section 6 (1) (a) of the Sydney Cricket and Sports Ground Act 1978, has appointed The Hon. MORRIS IEMMA as a member of the Sydney Cricket and Sports Ground Trust for a term commencing on 3 March 2010 and terminating on 13 July 2013.

KEVIN GREENE, M.P., Minister for Gaming and Racing and Minister for Sport and Recreation

Department of Industry and Investment

PLANT DISEASES ACT 1924

PROCLAMATION P209

Proclamation to regulate the importation, introduction and bringing into specified parts of New South Wales of certain fruit originating from or which has moved through other specified parts of New South Wales on account of an outbreak of Queensland fruit fly at Barham, New South Wales.

Her Excellency Professor MARIE BASHIR, AC, CVO, Governor

I, Professor MARIE BASHIR, AC, CVO, Governor of the State of New South Wales, being of the opinion that the importation, introduction or bringing of Host Fruit into specified portions of New South Wales is likely to introduce the pest Queensland fruit fly (Bactrocera tryoni) into New South Wales, with the advice of the Executive Council and pursuant to section 4 (1) of the Plant Diseases Act 1924 ("the Act"), do by this Proclamation regulate the importation, introduction or bringing of Host Fruit into specified portions of New South Wales as follows:

- 1. Host Fruit that originates from or has moved through the:
 - (a) Outbreak Area must not be imported, introduced or brought into the Suspension Area; and
 - (b) Outbreak Area or the Suspension Area must not be imported, introduced or brought into the Outer Area.
- 2. Paragraph 1 does not apply if:
 - (a) in the case of Host Fruit originating in the Outbreak Area or the Suspension Area and moving to the Outer Area, the Host Fruit:
 - (i) remains under secure conditions from postharvest to the time of dispatch and transport, except when impractical during packing and grading activities; and
 - (ii) is treated in the manner specified in Schedule 5 prior to moving out of the Outbreak Area or the Suspension Area: and
 - (iii) if destined for a packing facility in the Outer Area, is kept segregated throughout the packing process and labelled to ensure that it is not mixed with any untreated Host Fruit which has originated from within the Outer Area; and
 - (iv) is accompanied by a Plant Health Certificate or a Plant Health Assurance Certificate specifying the origin of the Host Fruit and certifying that paragraphs 2 (a) (i), (ii) and (iii) have been satisfied; and
 - (b) in the case of Host Fruit originating in the Outbreak Area or the Suspension Area and moving to a facility in the Outer Area for processing (including grapes for wine making), the Host Fruit:
 - (i) remains under secure conditions from postharvest to the time of dispatch and transport, except when impractical during packing and grading activities; and
 - (ii) is transported and processed in the manner specified in Schedule 6; and
 - (iii) is accompanied by a Plant Health Certificate or a Plant Health Assurance Certificate specifying the origin of the Host Fruit and certifying that paragraphs 2 (b) (i) and (ii) have been satisfied; and
 - (c) in the case of Host Fruit originating in the Outer Area and moving through the Outbreak Area or the Suspension Area for processing or packing at a facility located in the Outer Area, the Host Fruit is:
 - (i) securely transported to the processing or packing facility; and
 - (ii) accompanied by a Plant Health Certificate or a Plant Health Assurance Certificate specifying the origin of the Host Fruit and certifying that paragraph 2 (c) (i) has been satisfied; and
 - (d) in the case of Host Fruit originating in the Outer Area and moving to a packing facility within the Outbreak Area or the Suspension Area for packing prior to export:
 - (i) the Host Fruit is transported into and managed within the Outbreak Area or the Suspension Area in the manner specified in Schedule 7; and
 - (ii) the Host Fruit is accompanied by a Plant Health Certificate or a Plant Health Assurance Certificate certifying that:
 - (A) the property the Host Fruit was sourced from is in the Outer Area; and
 - (B) the property the Host Fruit was sourced from is currently the subject of an Area Freedom Certificate in respect of Queensland fruit fly; and
 - (C) paragraph 2 (d) (i) has been satisfied; and
 - (iii) where this urance Certificate is endorsed by an inspector or a person authorised pursuant to section 11 (3) of the Act.
- 3. Any covering or packaging containing Host Fruit that is being moved in accordance with paragraph 2 must comply with the conditions specified in Schedule 8.
- 4. A Plant Health Certificate or a Plant Health Assurance Certificate referred to in paragraph 2 must be produced on demand to an inspector or a person authorised pursuant to section 11 (3) of the Act.

Definitions

accompanied by means the certificate is in the possession of the driver of the vehicle transporting the Host Fruit or the person otherwise having custody or control of the Host Fruit while it is in the Suspension Area or the Outer Area as the case may be.

APVMA means the Australian Pesticides & Veterinary Medicines Authority.

Area Freedom Certificate means a certificate issued by the Chief Plant Protection Officer of the relevant State or Territory certifying the State or Territory concerned or part thereof is free from Queensland fruit fly.

Department means Industry and Investment, NSW - Primary Industries.

Host Fruit means the fruit specified in Schedule 1.

Interstate Certification Assurance Scheme means a system of nationally approved arrangements which enable an accredited business to certify products which satisfy quarantine requirements for movement to interstate and intrastate markets.

Lot means a discrete quantity of fruit received from one grower at one time.

Outbreak Area means the part of New South Wales described in Schedule 2.

Outer Area means the area known as the New South Wales Fruit Fly Exclusion Zone, as specified in Proclamation P184 published in Government Gazette No 152 of 28 November 2008, at pages 11434 and 11435, excluding the Suspension Area and the Outbreak Area.

Plant Health Assurance Certificate means a certificate issued by a business accredited under an Interstate Certification Assurance Scheme arrangement approved by the Department certifying that the Host Fruit has been treated and moved in a manner specified in this Proclamation.

Plant Health Certificate means a certificate issued by an inspector or a person authorised pursuant to section 11 (3) of the Act certifying that the Host Fruit has been treated and moved in a manner specified in this Proclamation.

Suspension Area means the part of New South Wales described in Schedule 3, excluding the Outbreak Area.

free of broken skin means the skin has no pre-harvest cracks, punctures, pulled stems or other breaks which penetrate through the skin and have not healed with callus tissue.

Note: "covering or package" and "inspector" have the same meaning as in the Act.

Nashi

SCHEDULE 1 **HOST FRUIT**

Abiu Eggplant Acerola Feijoa Apple Fig Apricot Granadilla Avocado Grape Babaco Grapefruit Banana Grumichama Black Sapote Guava Hog Plum Blackberry Jaboticaba Blueberry Boysenberry Jackfruit **Brazil Cherry** Jew Plum Ju jube Breadfruit Caimito (Star Apple) Kiwifruit Lemon Cape Gooseberry Capsicum Lime Carambola (Starfruit) Loganberry Cashew Apple Longan Casimiro (White Sapote) Loquat Cherimoya Lychee Cherry Mandarin Chilli Mango Citron Mangosteen Cumquat Medlar Miracle Fruit Custard Apple Mulberry

Peacharine Pear Pepino Persimmon Pl₁₁m Plumcot Pomegranate Prickly Pear Pummelo Quince Rambutan Raspberry Rollinia Santol Sapodilla Shaddock Soursop

Orange

Pawpaw

Peach

Passionfruit

Sweetsop (Sugar Apple)

Strawberry Tamarillo Tangelo **Tomato**

Wax jambu (Rose Apple)

Dragon Fruit (Than Lung) Durian Nectarine

SCHEDULE 2

OUTBREAK AREA

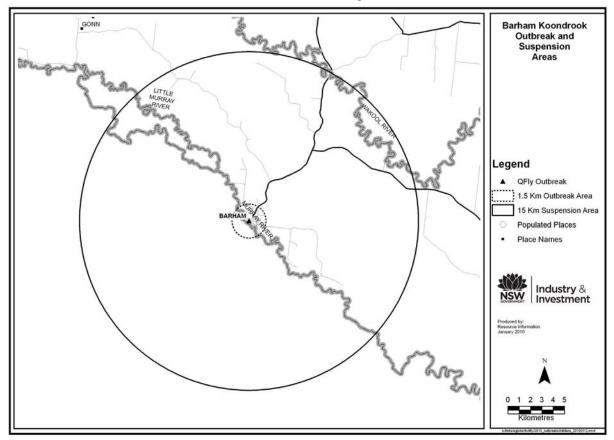
The part of NSW within a 1.5 kilometre radius of coordinates decimal degrees -35.62222 South and 144.13722 East, being the area within the broken line in the map in Schedule 4.

SCHEDULE 3 SUSPENSION AREA

The part of NSW within a 15 kilometre radius of coordinates decimal degrees -35.62222 South and 144.13722 East, excluding the Outbreak Area, being the area between the broken line and the unbroken line in the map in Schedule 4.

SCHEDULE 4 MAP

Barham Outbreak Area and Suspension Area



SCHEDULE 5 TREATMENTS

Preharvest Treatment and Inspection

1. Tomatoes:

- (a) treated preharvest with an application of dimethoate or fenthion or trichlorfon in accordance with all label directions for the control of Queensland fruit fly, and
- (b) inspected postharvest at the rate of at least 1 package in every 100 or part thereof, and found free of fruit fly larvae and broken skins.

2. Capsicums and chillies:

- (a) treated preharvest with an application of dimethoate in accordance with all label directions for the control of Queensland fruit fly, and
- (b) inspected postharvest at the rate of at least 1 package in every 100 or part thereof, and found free of fruit fly larvae and broken skins.

3. Stonefruit:

(a) treated preharvest with an application of fenthion in accordance with all label directions for the control of Queensland fruit fly; and

(b) inspected postharvest at the rate of at least 1 package in every 100 or part thereof, and found free of fruit fly larvae and broken skins.

4. Table grapes:

- (a) treated preharvest for the control of Queensland fruit fly, with a program of:
 - (i) bait sprays with an insecticide containing 0.24 g/L spinosad as the only active constituent in accordance with all label directions; or
 - (ii) bait sprays with an insecticide containing 1150 g/L maldison as the only active constituent in accordance with all label and APVMA permit (PER10805) directions; or
 - (ii) cover sprays using an insecticide containing 550 g/L fenthion as the only active constituent in accordance with all label and APVMA permit (PER11643) directions; and
- (b) inspected postharvest where a sample of the fruit is inspected and found free of fruit fly larvae and broken skins.

Postharvest Dimethoate Dip

- 5. Any Host Fruit excluding capsicum (hollow-fruited), chilli (hollow-fruited), cumquat and strawberries, treated with a postharvest dip using an insecticide containing 400 g/L dimethoate as its only active constituent in accordance with all label and APVMA permit (PER10534) directions; where dipping is the last treatment before packing except in the case of:
 - (a) Citrus, where a non-recovery gloss wax coating and or a compatible fungicide as specified on the label may be applied within 24 hours of treatment; and
 - (b) Pomefruit, where a non-recovery gloss wax and or a compatible fungicide as specified on the label may be applied within 3 hours of treatment.

Postharvest Dimethoate Flood Spray

- 6. Any Host Fruit excluding cumquat, eggplant and strawberries, treated with a postharvest flood spray using an insecticide containing 400 g/L dimethoate as its only active constituent in accordance with all label and APVMA permit (PER10534) directions, where spraying is the last treatment before packing except in the case of:
 - (a) Citrus, where a non-recovery gloss wax coating and or a compatible fungicide as specified on the label may be applied within 24 hours of treatment; and
 - (b) Pomefruit, where a non-recovery gloss wax coating and or compatible fungicide as specified on the label may be applied within 3 hours of treatment.

Postharvest Methyl Bromide Fumigation

- 7. Any Host Fruit fumigated postharvest with a fumigant containing 1000 g/Kg methyl bromide as its only active constituent in accordance with all label and APVMA permit (PER10699) directions, at the following rates:
 - (a) $10^{\circ}\text{C} 14.9^{\circ}\text{C}$ at 48g/m3 for 2 hours; or
 - (b) $15^{\circ}\text{C} 20.9^{\circ}\text{C}$ at 40g/m3 for 2 hours; or
 - (c) 21°C 25.9°C at 32g/m3 for 2 hours; or
 - (d) $26^{\circ}\text{C} 31.9^{\circ}\text{C}$ at 24g/m3 for 2 hours.

Postharvest Cold Treatment

- 8. Any applicable Host Fruit treated postharvest at a temperature of:
 - (a) 0° C $\pm 0.5^{\circ}$ C for a minimum of 14 days; or
 - (b) 0.5°C to 3.5°C for a minimum of 16 days (Lemons minimum 14 days).

SCHEDULE 6

MANNER OF TRANSPORTING AND PROCESSING

1. Before dispatch:

- (a) all bins or containers, trucks and trailers intending to be used for the transportation of Host Fruit must be free from all plant debris and soil prior to packing and loading; and
- (b) the consignment must be covered by a tarpaulin, shade cloth, bin covers or other coverings or contained within the covered vehicle so as to prevent infestation by Queensland fruit fly and spillage during transportation; and
- (c) the bins and containers must be loaded onto or into a transport vehicle on a hard surface and must not be loaded in the orchard from which the Host Fruit was sourced; and
- (d) the transport vehicle must:
 - (i) be cleaned free of all soil and plant matter after loading the consignment and before leaving the orchard from which the Host Fruit was sourced; and
 - (ii) travel by the most direct route to the processor; and
- 2. upon receipt of the consignment at the processor:
 - (a) the Host Fruit must be processed within 24 hours of receipt; and

- (b) all measures must be taken to avoid spillage of Host Fruit at the processor and spillages must be disposed of in a manner generally accepted as likely to prevent the spread of Queensland fruit fly; and
- 3. processing wastes must be disinfected by heat, freezing or burial.

SCHEDULE 7

MANNER OF TRANSPORTING AND PACKING

- 1. Before dispatch from the Outer Area:
 - (a) all bins or containers, trucks and trailers intending to be used for the transportation of Host Fruit must be free from all plant debris and soil prior to packing and loading; and
 - (b) the consignment must be covered by a tarpaulin, shade cloth, bin covers or other coverings or contained within the covered vehicle so as to prevent infestation by Queensland fruit fly and spillage during transportation; and
- 2. the consignment must be transported through the Outer Area into the Outbreak Area and the Suspension Area by the most direct route; and
- 3. during transit:
 - (a) the Host Fruit must not be unloaded from the truck; and
 - (b) all measures must be taken to prevent spillage and if spillage does occur, the Host Fruit must be collected, bagged and buried at the nearest garbage disposal centre; and
- 4. prior to receipt of the Host Fruit at the facility within the Outbreak Area or the Suspension Area, the packing shed must:
 - (a) be cleared of any Host Fruit which was sourced from an area free of Queensland fruit fly; and
 - (b) be thoroughly cleaned and free of plant debris; and
- 5. within the packing facility within the Outbreak Area or the Suspension Area, the Host Fruit:
 - (a) must be kept segregated at all times from any other Host Fruit that has originated from within the Outbreak Area or the Suspension Area; and
 - (b) must be kept covered until just before packing; and
 - (c) after packing, must be stored in such a manner so as to prevent infestation by Queensland fruit fly.

SCHEDULE 8

CONDITIONS OF PACKAGING

- 1. Packaging must be free of soil, plant residues and other organic matter; and
- 2. any individual package must contain only one kind of Host Fruit; and
- all previous incorrect information displayed on the outer covering of the package must be removed or obliterated;
- 4. the outer covering of the package is to be legibly marked with:
 - (a) the district of production; and
 - (b) the name, address, postcode and the State or Territory of:
 - (i) both the grower and the packer, or
 - (ii) in the case of businesses sourcing from multiple growers, the packer; and
 - (c) a brief description of the contents of the package; or
- 5. if packed in accordance with an approved Interstate Certification Assurance Scheme (ICA) arrangement, legibly marked with:
 - (a) the "IP Number" of the accredited business certifying the produce "Meets ICA ##"; and
 - (b) the date (or date code) in accordance with the requirement of the ICA arrangement; and
 - (c) a brief description of the contents of the package.

Note: The Department of Industry and Investment reference is P209.

For further information contact the Department (02) 6391 3593.

Signed and sealed at Sydney this 3rd day of March 2010.

By Her Excellency's Command,

STEVE WHAN, M.P. Minister for Primary Industries

GOD SAVE THE QUEEN!

RICE MARKETING ACT 1983

Appointment of nominated members to the Rice Marketing Board

Her Excellency Professor MARIE BASHIR, A.C., C.V.O., Governor

I, Professor MARIE BASHIR, A.C., C.V.O., Governor of the State of New South Wales, with the advice of the Executive Council pursuant to section 11 of the Rice Marketing Act 1983, hereby approve the appointment of Ms Robyn CLUBB and Ms Jan McCLELLAND as nominated members of the Rice Marketing Board for a term of office commencing on and from the date of the Governor's approval until and including 13 December 2013.

Signed and seal at Sydney this 3rd day of March 2010.

By Her Excellency's Command,

STEVE WHAN, M.P., Minister for Primary Industries

GOD SAVE THE QUEEN!

Land and Property Management Authority

ARMIDALE OFFICE

108 Faulkner Street (PO Box 199A), Armidale NSW 2350 Phone: (02) 6770 3100 Fax (02) 6772 8782

ROADS ACT 1993

ORDER

Transfer of Crown Roads to a Council

IN pursuance of the provisions of section 151, Roads Act 1993, the Crown public roads specified in each Schedule 1 are transferred to the Roads Authority specified in the corresponding Schedule 2 hereunder, as from the date of publication of this notice and as from that date, the roads specified in each Schedule 1, cease to be Crown public roads

TONY KELLY, M.L.C., Minister for Lands

SCHEDULE 1

Parish – Inverell; County – Gough; Land District – Inverell; L.G.A. – Inverell

The Crown road, 20.115 metres wide east of former Portion 129, as shown by solid black shading on the diagram hereunder.



SCHEDULE 2

Roads Authority: Inverell Shire Council. File No.: AE95H128 and 07/2635, W463860.

Councils Reference: S28.22.1 PJH:sks.

NOTIFICATION OF CLOSING OF ROADS

IN pursuance of the provisions of the Roads Act 1993, the roads hereunder described are closed and the lands comprised therein cease to be public roads and the rights of passage and access that previously existed in relation to these roads are extinguished. Upon closing, titles to the lands, comprising the former public roads, vests in the body specified in the Schedules hereunder.

TONY KELLY, M.L.C., Minister for Lands

Description

Land District – Armidale; L.G.A. – Armidale Dumaresq

Road Closed: Lot 10, DP 1143911 at Armidale, Parish and City Armidale, County Sandon.

File No.: AE04 H 102.

Schedule

On closing, the land within Lot 10, DP 1143911 remains vested in the Armidale Dumaresq Council as Operational Land

Description

Land District – Armidale; L.G.A. – Armidale Dumaresq

Road Closed: Lot 1, DP 1147989 at Armidale, Parish Armidale, County Sandon.

File No.: AE06 H 40.

Schedule

On closing, the land within Lot 1, DP 1147989 remains vested in the State of New South Wales as Crown Land.

Description

Land District - Armidale; L.G.A. - Uralla

Road Closed: Lot 1, DP 1145480 at Yarrowyck, Parish Morse, County Hardinge.

File No.: AE06 H 51.

Schedule

On closing, the land within Lot 1, DP 1145480 remains vested in the State of New South Wales as Crown Land.

Description

Land District - Inverell; L.G.A. - Inverell

Road Closed: Lot 1, DP 1145470 at Delungra, Parish Delungra, County Murchison.

File No.: AE06 H 102.

Schedule

On closing, the land within Lot 1, DP 1145470 remains vested in the State of New South Wales as Crown Land.

BOARD OF SURVEYING AND SPATIAL INFORMATION Panorama Avenue (PO Box 143), Bathurst NSW 2795

Phone: (02) 6332 8238 Fax: (02) 6332 8240

SURVEYING AND SPATIAL INFORMATION ACT 2002

Restoration of Name to the Register of Surveyors

PURSUANT to the provisions of the Surveying and Spatial Information Act 2002, section 10A (3), the undermentioned Land Surveyor has been restored to the Register of Surveyors.

Name	Date of Original Registration	Removal Date	Restoration Date
Keith Douglas APPS.	13 March 1987.	1 September 2009.	15 February 2010.
David Allan MEPSTEAD.	18 March 1977.	1 September 2009.	19 February 2010.
Anthony John PROUST.	18 March 1983.	1 September 2009	22 February 2010.
			W. A. WATKINS, President
			S. G. GLENCORSE,

Registrar

DUBBO OFFICE

142 Brisbane Street (PO Box 865), Dubbo NSW 2830 Phone: (02) 6883 3300 Fax: (02) 6882 6920

REVOCATION OF RESERVATION OF CROWN LAND

PURSUANT to section 90 of the Crown Lands Act 1989, the reservation of Crown Land specified in Column 1 of the Schedule hereunder, is revoked to the extent specified opposite thereto in Column 2 of the Schedule.

> TONY KELLY, M.L.C., Minister for Lands

SCHEDULE

Column 1 Column 2

Land District: Walgett. The part being Lot 1, Local Government Area: DP No. 1123824, Parish Walgett Shire Council. Walgett, County Baradine, Locality: Walgett. of an area of 1.823 hectares.

Reserve No.: 69987. Public Purpose: Public

recreation.

Notified: 4 April 1941.

Lot 7001, DP No. 1051908#, Parish Walgett, County Baradine.

Lot 702, DP No. 1051575,

Parish Walgett, County Baradine.

Lot 7003, DP No. 1051908,

Parish Walgett, County Baradine.

Lot 7021, DP No. 1051903#,

Parish Walgett, County Baradine.

Lot 3, DP No. 1123824,

Parish Walgett, County Baradine.

Lot 2, DP No. 1123824,

Parish Walgett, County Baradine.

Lot 1, DP No. 1123824,

Parish Walgett, County Baradine.

File No.: DB81 R 171.

Note: Disposal of Lot 1 by Walgett Shire Council.

Disclaimer: Please note that the above Lot numbers marked # are for Departmental use only.

ROADS ACT 1993

ORDER

Transfer of a Crown Road to a Council

IN pursuance of the provisions of section 151, Roads Act 1993, the Crown road specified in Schedule 1 is transferred to the Roads Authority specified in Schedule 2 hereunder, as from the date of publication of this notice and as from that date, the road specified in Schedule 1 ceases to be a Crown road.

> TONY KELLY, M.L.C., Minister for Lands

SCHEDULE 1

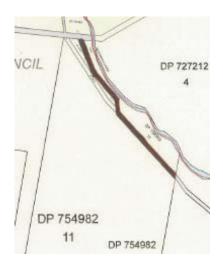
The Crown public road through Lot 11 in DP 754982, as highlighted black on associated diagram, Parish of Terrawinda, County of Napier.

SCHEDULE 2

Road Authority: Warrumbungle Shire Council.

File No.: W432099.

Council's Reference: LU0007.



GOULBURN OFFICE

159 Auburn Street (PO Box 748), Goulburn NSW 2580 Phone: (02) 4824 3700 Fax: (02) 4822 4287

NOTIFICATION OF CLOSING OF A ROAD

IN pursuance of the provisions of the Roads Act 1993, the road hereunder described is closed and the lands comprised therein cease to be public road and the rights of passage and access that previously existed in relation to the road is extinguished. Upon closing, title to the land, comprising the former public road, vests in the body specified in the Schedule hereunder.

TONY KELLY, M.L.C., Minister for Lands

Description

Parish – Berrima; County – Camden; Land District – Moss Vale; L.G.A. – Wingecarribee

Lot 1, DP 1145635 (not being land under the Real Property Act).

File No.: GB05 H 153:JK.

Schedule

On closing, the title for the land in Lot 1, DP 1145635 remains vested in the State of New South Wales as Crown Land.

Description

Parish – Binalong; County – Harden; Land District – Boorowa; L.G.A. – Yass Valley

Lots 1 to 8, DP 1144835 (not being land under the Real Property Act).

File No.: GB05 H 241:JK.

Schedule

On closing, the title for the land in Lots 1 to 8, DP 1144835 remains vested in the State of New South Wales as Crown Land.

Description

Parish – Urialla; County – Murray; Land District – Queanbeyan; L.G.A. – Palerang

Lot 1, DP 1143468 (not being land under the Real Property Act).

File No.: GB05 H 219:JK.

Schedule

On closing, the title for the land in Lot 1, DP 1143468 remains vested in the State of New South Wales as Crown Land.

Description

Parish – Wamboin; County – Murray; Land District – Queanbeyan; L.G.A. – Palerang

Lot 4, DP 1145645 (not being land under the Real Property Act).

File No.: 09/00246:JK.

Schedule

On closing, the title for the land in Lot 4, DP 1145645 remains vested in the State of New South Wales as Crown Land.

GRAFTON OFFICE

76 Victoria Street (Locked Bag 10), Grafton NSW 2460 Phone: (02) 6640 3400 Fax: (02) 6642 5375

NOTICE OF INTENTION TO GRANT A LICENCE OVER A CROWN RESERVE

PURSUANT to section 34A(2)(b) of the Crown Lands Act 1989, it is notified that the Minister for Lands intends to grant a licence for the purpose specified in Column 1 of the Schedule to the party specified in Column 2 of the Schedule in respect of the Reserve specified in Column 3 of the Schedule.

TONY KELLY, M.L.C., Minister for Lands

SCHEDULE

Column 1 Column 2

Outdoor Coffs Harbour Recreation Area. City Council.

Reserve No.: 55008. Public Purpose: Public

Column 3

recreation.

Notified: 9 December 1921. File No.: 09/11457.

NOTIFICATION OF CLOSING OF ROAD

IN pursuance of the provisions of the Roads Act 1993, the road hereunder described is closed and the land comprised therein ceases to be a public road and the rights of passage and access that previously existed in relation to the road are extinguished. On closing, title to the land comprising the former public road vests in the body specified in the Schedule hereunder.

TONY KELLY, M.L.C., Minister for Lands

Description

Land District - Casino; L.G.A. -Kyogle

Roads Closed: Lot 1, DP 1128870 at Bonalbo, Parish Robertson, County Buller.

File No.: GF05 H 94.

Schedule

On closing, the land within Lot 1, DP 1128870 will become vested in the Crown for addition to Reserve R 70864 for public recreation, notified this day.

Description

Land District - Grafton; L.G.A. - Clarence Valley

Road Closed: Lot 1, DP 1144209 at Palmers Channel, Parish Taloumbi, County Clarence.

File No.: GF05 H 808.

Schedule

On closing, the land within Lot 1, DP 1144209 remains vested in the State of New South Wales as Crown Land.

Description

Land District - Bellingen; L.G.A. - Nambucca

Road Closed: Lot 1, DP 1148547 at Buckra Bendinni, Parish Ketelghay, County Raleigh.

File No.: GF05 H 785.

Schedule

On closing, the land within Lot 1, DP 1148547 remains vested in the State of New South Wales as Crown Land.

Description

Land District - Murwillumbah; L.G.A. - Tweed

Road Closed: Lot 1, DP 1136777 at Mount Warning, Parish Wollumbin, County Rous.

File No.: GF06 H 268.

Schedule

On closing, the land within Lot 1, DP 1136777 remains vested in the State of New South Wales as Crown Land.

ADDITION TO RESERVED CROWN LAND

PURSUANT to section 88 of the Crown Lands Act 1989, the Crown Land specified in Column 1 of the Schedule hereunder, is added to the reserved land specified opposite thereto in Column 2 of the Schedule.

TONY KELLY, M.L.C., Minister for Lands

SCHEDULE

Column 1

Column 2

Land District: Casino.

Local Government Area:
Kyogle Council.

Locality: Bonalbo.
Lot 1, DP 1128870,
Parish Robertson,
County Buller.

Column 2

Reserve No.: 70864.
Public Purpose: Public recreation.
Notified: 9 April 1943.

Lot 170, DP 40185,
Parish Robertson,

Area: 3039 square metres.

File No.: GF02 R 60.

Parish Robertson, County Buller.

Lot 169, DP 40185, Parish Robertson, County Buller.

Lot 131, DP 751077, Parish Robertson, County Buller. New Area: 5.979 hectares.

This notice replaces the notice that appeared in the *New South Wales Government Gazette* No. 36 of 5 March 2010, Folio 1119, under the heading of "Addition to Reserved Crown Land".

GRIFFITH OFFICE

2nd Floor, Griffith City Plaza,

120–130 Banna Avenue (PO Box 1030), Griffith NSW 2680 Phone: (02) 6962 3600 Fax: (02) 6962 5670

NOTIFICATION OF CLOSING OF PUBLIC ROAD

IN pursuance of the provisions of the Roads Act 1993, the road hereunder described is closed and the land comprised therein ceases to be a public road and the rights of passage and access that previously existed in relation to the road are extinguished. Upon closing, title to the land comprising the former public road vests in the body specified in the Schedule hereunder.

TONY KELLY, M.L.C., Minister for Lands

Description

Parish – Jondaryan; County – Cooper; Land District – Mirrool; L.G.A. – Griffith

Road Closed: Lot 1, DP 1144249.

File No.: 09/02392 (MR).

Schedule

On closing, title to the land comprised in Lot 1 remains vested in the Crown as Crown Land.

HAY OFFICE

126 Lachlan Street (PO Box 182), Hay NSW 2711

Phone: (02) 6990 1800 Fax: (02) 6993 1135

NOTIFICATION OF CLOSING OF PUBLIC ROAD

IN pursuance of the provisions of the Roads Act 1993, the road hereunder described is closed and the land comprised therein ceases to be a public road and the rights of passage and access that previously existed in relation to the road are extinguished. On road closure, title to the land comprising the former public road vests in the body specified in the Schedule hereunder.

TONY KELLY, M.L.C., Minister for Lands

Description

Land District of Balranald South; L.G.A. - Wakool

Lots 1 and 2 in DP 1145477, Parishes of Worobyan and Boyd, County of Wakool.

File No.: HY98 H 180.

Schedule

On closing, title for the land comprised in Lots 1 and 2, DP 1145477 remains vested in the State of New South Wales as Crown Land.

Description

Land District of Deniliquin; L.G.A. - Conargo

Lot 1 in DP 1142626, Parishes of Belmore, Mallee and Booabula, County of Townsend.

File No.: HY92 H 124.

Schedule

On closing, title for the land comprised in Lot 1, DP 1142626 remains vested in the State of New South Wales as Crown Land.

Description

Land District of Hillston; L.G.A. – Carrathool

Lots 1 and 2 in DP 1140356, Parishes of Goolgowi and Valencia, Counties of Nicholson and Dowling.

File No.: HY86 H 327.

Schedule

On closing, title for the land comprised in Lots 1 and 2, DP 1140356 remains vested in the State of New South Wales as Crown Land.

Description

Land District of Deniliquin; L.G.A. – Murray

Lot 1 in DP 1146900, Parish of Bunnaloo, County of Cadell.

File No.: HY81 H 519.

Schedule

On closing, title for the land comprised in Lot 1, DP 1146900 remains vested in the State of New South Wales as Crown Land.

Description

Land District of Deniliquin; L.G.A. – Murray

Lot 1 in DP 1147891, Parish of Tataila, County of Cadell.

File No.: HY91 H 26.

Schedule

On closing, title for the land comprised in Lot 1, DP 1147891 remains vested in the State of New South Wales as Crown Land.

Description

Land District of Hillston; L.G.A. - Carrathool

Lot 1 in DP 1146910, Parish of Goolgowi West, County of Nicholson.

File No.: HY82 H 219.

Schedule

On closing, title for the land comprised in Lot 1, DP 1146910 remains vested in the State of New South Wales as Crown Land.

MOREE OFFICE

Frome Street (PO Box 388), Moree NSW 2400 Phone: (02) 6750 6400 Fax: (02) 6752 1707

NOTIFICATION OF CLOSING OF ROAD

IN pursuance of the provisions of the Roads Act 1993, the road hereunder described is closed and the land comprised therein ceases to be public road and the rights of passage and access that previously existed in relation to the road is extinguished. On road closing, title to the land comprising the former public road vests in the body specified in the Schedule hereunder.

TONY KELLY, M.L.C., Minister for Lands

Description

Land District – Narrabri; Council – Narrabri Shire; Parish – Billyena; County – Nandewar

Road Closed: Lot 1 in DP 1137207.

File No.: ME05 H 253.

Schedule

On closing, title to the land within Lot 1 in DP 1137207 remains vested in the State of New South Wales as Crown Land.

Description

Land District – Moree; Council – Moree Plains Shire; Parish – Harvey; County – Courallie

Road Closed: Lot 1 in DP 1145479.

File No.: ME05 H 440.

Schedule

On closing, title to the land within Lot 1 in DP 1145479 remains vested in the State of New South Wales as Crown Land.

Description

Land District – Narrabri; Council – Moree Plains Shire; Parish – Waterloo; County – Jamison

Roads Closed: Lot 1 in DP 1148352.

File No.: ME05 H 295.

Schedule

On closing, title to the land within Lot 1 in DP 1148352 remains vested in the State of New South Wales as Crown Land.

NEWCASTLE OFFICE

437 Hunter Street, Newcastle NSW 2300 (PO Box 2185, Dangar NSW 2309 Phone: (02) 4920 5000 Fax: (02) 4925 3489

NOTICE OF PUBLIC PURPOSE PURSUANT TO SECTION 34A (2) (B) OF THE CROWN LANDS ACT 1989

PURSUANT to section 34A(2)(b) of the Crown Lands Act 1989, the Crown reserve specified in Column 1 of the Schedule is to be occupied for the additional purpose specified in Column 2 of the Schedule.

TONY KELLY, M.L.C., Minister for Lands

SCHEDULE

Column 1 Column 2

Reserve No.: 500302. Communication facilities.

Public Purpose: Public

recreation.

Notified: 15 June 1877.

Locality: Concord.

Reserve No.: 755263. Communication facilities.

Public Purpose: Future public

requirements.

Notified: 29 June 2007. Parish: Tuggerah.

County: Northumberland.

Reserve No.: 752043. Communication facilities.

Public Purpose: Future public

requirements.

Notified: 29 June 2007.

Parish: Minto.

County: Cumberland.

File No.: 08/6163.

NOWRA OFFICE

5 O'Keefe Avenue (PO Box 309), Nowra NSW 2541

Phone: (02) 4428 9100 Fax: (02) 4421 2172

NOTIFICATION OF CLOSING OF ROAD

IN pursuance of the provisions of the Roads Act 1993, the road hereunder described is closed and the land comprised therein ceases to be public road and the rights of passage and access that previously existed in relation to the road are extinguished. On road closing, title to the land comprising the former public road vests in the body specified in the Schedule hereunder.

TONY KELLY, M.L.C., Minister for Lands

Description

Parish – Bermagui; County – Dampier; Land District – Bega; Local Government Area – Bega Valley

Roads Closed: Lot 1, DP 1147007 at Coolagolite.

File No.: NA07 H 169.

Schedule

On closing, the land within Lot 1, DP 1147007 remains vested in State of New South Wales as Crown Land.

Description

Parish – Wallace; County – Clarendon; Land District – Wagga; Local Government Area – Wagga Wagga

Roads Closed: Lot 1, DP 1148726 at Downside.

File No.: 09/15370.

Schedule

On closing, the land within Lot 1, DP 1148726 remains vested in State of New South Wales as Crown Land.

Description

Parish – Bunberra; County – Camden; Land District – Nowra; Local Government Area – Shoalhaven

Roads Closed: Lot 1, DP 1143360 at Berry Mountain.

File No.: 07/4349.

Schedule

On closing, the land within Lot 1, DP 1143360 remains vested in State of New South Wales as Crown Land.

Description

Parish – Numeralla; County – Beresford; Land District – Cooma; Local Government Area – Cooma-Monaro

Roads Closed: Lot 1, DP 1148724 at Numeralla, subject to an Easement for Right of Carriageway created in DP 1148724.

File No.: GB05 H 205.

Schedule

On closing, the land within Lot 1, DP 1148724 remains vested in State of New South Wales as Crown Land.

Description

Parish – Cambewarra; County – Camden; Land District – Nowra; Local Government Area – Shoalhaven

Roads Closed: Lot 4, DP 1144137 at Beaumont.

File No.: 08/4483.

Schedule

On closing, the land within Lot 4, DP 1144137 remains vested in State of New South Wales as Crown Land.

ORANGE OFFICE

92 Kite Street (PO Box 2146), Orange NSW 2800

Phone: (02) 6391 4300 Fax: (02) 6362 3896

NOTIFICATION OF CLOSING OF ROAD

IN pursuance of the provisions of the Roads Act 1993, the road hereunder described is closed and the land comprised therein ceases to be a public road and the rights of passage and access that previously existed in relation to the road are extinguished. On road closing, title to the land comprising the former public road vests in the body specified in the Schedule hereunder.

TONY KELLY, M.L.C., Minister for Lands

Description

Land District - Molong; L.G.A. - Cabonne

Road Closed: Lots 1 and 2, DP 1145503 at Cargo, Parish Cargo, County Ashburnham.

File No.: /CL/00330.

Schedule

On closing, the land within Lots 1 and 2, DP 1145503 remains vested in the State of New South Wales as Crown Land.

Description

Land District - Parkes; L.G.A. - Parkes

Road Closed: Lot 1, DP 1141407 at Parkes, Parish Goobang, County Ashburnham.

File No.: OE05 H 130.

Schedule

On closing, the land within Lot 1, DP 1141407 remains vested in the State of New South Wales as Crown Land.

SYDNEY METROPOLITAN OFFICE

Level 12, Macquarie Tower, 10 Valentine Avenue, Parramatta 2150 (PO Box 3935, Parramatta NSW 2124)

Phone: (02) 8836 5300 Fax: (02) 8836 5365

RESERVATION OF CROWN LAND

PURSUANT to section 87 of the Crown Lands Act 1989, the Crown Land specified in Column 1 of the Schedule hereunder, is reserved as specified opposite thereto in Column 2 of the Schedule.

TONY KELLY, M.L.C., Minister for Lands

SCHEDULE

Column 1 Column 2

Land District: Metropolitan.

L.G.A.: Randwick.

Parish: Alexandria.

R1024368 for the public purpose of surfing recreation.

File No.: 09/11344.

County: Cumberland. Locality: Maroubra. Lot 7315, DP 1140411. Area: About 67.38 hectares.

TAMWORTH OFFICE

25-27 Fitzroy Street (PO Box 535), Tamworth NSW 2340

Phone: (02) 6764 5100 Fax: (02) 6766 3805

NOTIFICATION OF CLOSING OF A ROAD

IN pursuance to the provisions of the Roads Act 1993, the road hereunder specified is closed and the land comprised therein ceases to be a public road and the rights of passage and access that previously existed in relation to the road are extinguished.

TONY KELLY, M.L.C., Minister for Lands

Description

Locality – Carroll; Land District – Gunnedah; L.G.A. – Gunnedah

Road Closed: Lot 1 in Deposited Plan 1148262, Parish Carroll, County Buckland.

File No.: 08/9367.

Note: On closing, title to the land comprised in Lot 1 will remain vested in the State of New South Wales as Crown Land.

Description

Locality – Carroll; Land District – Gunnedah; L.G.A. – Gunnedah

Road Closed: Lot 1 in Deposited Plan 1148312, Parish Cooridoon, County Buckland.

File No.: 06/6751.

Note: On closing, title to the land comprised in Lot 1 will remain vested in the State of New South Wales as Crown Land.

ROADS ACT 1993

ORDER

Transfer of Crown Road to Council

IN pursuance of provisions of section 151, Roads Act 1993, the Crown public roads specified in Schedule 1 are transferred to the Roads Authority specified in Schedule 2 hereunder, as from the date of publication of this notice and as from that date, the roads specified in Schedule 1 cease to be Crown public road.

TONY KELLY, M.L.C., Minister for Lands

SCHEDULE 1

Parish – Walcha; County – Parry; Land District – Tamworth; L.G.A. – Tamworth Regional

Crown public road described as south and east Lot 53, DP 755346 and within Lot 58, DP 755346 (being the highlighted section in black shown on the diagram below).



SCHEDULE 2

Roads Authority: Tamworth Regional Council.

File No.: 10/04305.

NOTIFICATION OF CLOSING OF ROAD

IN pursuance of the provisions of the Roads Act 1993, the road hereunder described is closed and the land comprised therein ceases to be a public road and the rights of passage and access that previously existed in relation to the road are extinguished. On road closing, title to the land comprising the former public road vests in the body specified in the Schedule hereunder.

TONY KELLY, M.L.C., Minister for Lands

Description

Land District - Tamworth; L.G.A. - Tamworth Regional

Roads Closed: Lot 1, DP 1147900 at Halls Creek, Parish Halloran, County Darling; Lot 1, DP 1147902 at Dungowan, Parish Woolomin, County Parry.

File No.: TH05 H 190.

Schedule

On closing, the land within Lot 1, DP 1147900 and Lot 1, DP 1147902 remains vested in the State of New South Wales as Crown Land.

Description

Land District - Gunnedah; L.G.A. - Liverpool Plains

Road Closed: Lot 1, DP 1147904 at Colly Blue, Parish Coolanbilla, County Pottinger.

File No.: TH05 H 190.

Schedule

On closing, the land within Lot 1, DP 1147904 remains vested in the State of New South Wales as Crown Land.

TAREE OFFICE

98 Victoria Street (PO Box 440), Taree NSW 2430 Phone: (02) 6591 3500 Fax: (02) 6552 2816

ROADS ACT 1993

ORDER

Transfer of Crown Road to a Council

IN pursuant of the provisions of section 151, Roads Act 1993, the Crown roads specified in Schedule 1 are transferred to the roads authority specified in Schedule 2 hereunder, as from the date of publication of this notice and as from that date the road specified in Schedule 1 cease to be a Crown road.

TONY KELLY, M.L.C., Minister for Lands

SCHEDULE 1

Parish – Wallingat; County – Gloucester; Locality – Coomba Park; Local Government Area – Great Lakes Council; Land District – Taree

Crown public road being road between Shallow Bay Road and south east corner of Lot 1, DP 852893 including Werribi Street.

Parish – Wang Wauk; County – Gloucester; Locality – Nabiac; Local Government Area – Great Lakes Council; Land District – Taree

Crown public road being road within and on western boundary of Lot 17, DP 870415.

SCHEDULE 2

Roads Authority: Great Lakes Council.

File No.: 08/5594.

REVOCATION OF RESERVATION OF CROWN LAND

PURSUANT to section 90 of the Crown Lands Act 1989, the reservation of Crown Land specified in Column 1 of the Schedule hereunder, is revoked to the extent specified opposite thereto in Column 2 of the Schedule.

TONY KELLY, M.L.C., Minister for Lands

SCHEDULE

Column 1 Column 2

Land District: Taree.

Local Government Area:
Great Lakes Council.

Locality: Failford.

The part being Lot 1, DP
1145442, Parish Tuncurry,
County Gloucester.
Area: 9922 square metres.

Reserve No.: 753207. Public Purpose: Future public requirements. Notified: 29 June 2007. File No.: 10/04405.

NOTIFICATION OF CLOSING OF ROAD

IN pursuance of the provisions of the Roads Act 1993, the road hereunder described is closed and the land comprised therein ceases to be a public road and the rights of passage and access that previously existed in relation to the road are extinguished. On road closing, title to the land comprising the former public road vests in the body specified in the Schedule hereunder.

TONY KELLY, M.L.C., Minister for Lands

Description

Land District – Port Macquarie; L.G.A. – Port Macquarie-Hastings

Road Closed: Lot 1, DP 1144490 at Sancrox, Parish Macquarie, County Macquarie.

File No.: 07/4358.

Schedule

On closing, the land within Lot 1, DP 1144490 remains vested in the State of New South Wales as Crown Land.

Description

Land District - Taree; L.G.A. - Greater Taree

Road Closed: Lot 1, DP 1147976 at Cedar Party, Parish Dawson, County Macquarie.

File No.: 07/1868.

Schedule

On closing, the land within Lot 1, DP 1147976 remains vested in the State of New South Wales as Crown Land.

WAGGA WAGGA OFFICE

Corner Johnston and Tarcutta Streets (PO Box 60), Wagga Wagga NSW 2650 Phone: (02) 6937 2700 Fax: (02) 6921 1851

NOTIFICATION OF CLOSING OF A ROAD

IN pursuance of the provisions of the Roads Act 1993, the road hereunder specified is closed, the road ceases to be a public road and the rights of passage and access that previously existed in relation to the road are extinguished.

TONY KELLY, M.L.C., Minister for Lands

Description

Parish – Mundawaddery; County – Mitchell; Land District – Wagga Wagga; Shire – Lockhart

Road Closed: Lot 1 in DP 1140303 at Wrathall.

File No.: WA06 H 439.

Note: On closing, the land within Lot 1 in DP 1140303 remains vested in the State of New South Wales as Crown Land.

REVOCATION OF RESERVATION OF CROWN LAND

PURSUANT to section 90 of the Crown Lands Act 1989, the reservations of Crown Land specified in Column 1 of the Schedules hereunder, are revoked to the extent specified opposite thereto in Column 2 of the Schedules.

TONY KELLY, M.L.C., Minister for Lands

SCHEDULE A

Column 1

Column 2

Land District: Wagga Wagga. Local Government Area: Junee Shire Council.

Junee Shire Council.
Locality: Junee.
Reserve No.: 751399.
Public Purpose: Future public requirements.

Notified: 29 June 2007. File No.: WA90 H 288.

The part being Lot 168, DP No. 751399, Parish Boree, County Clarendon and Lot 169, DP No. 751399, Parish Boree, County Clarendon, of an area of 8.722 hectares.

SCHEDULE B

Column 1

Column 2

Land District: Urana. Local Government Area: Urana Shire Council.

Urana Shire Council. Locality: Rand. Reserve No.: 753747. Public Purpose: Future public requirements. Notified: 29 June 2007. File No.: 09/04350. The part being Lot 9, section 14, DP No. 758866, Parish Mahonga, County Hume, of an area of 871 square metres.

ROADS ACT 1993

ORDER

Transfer of Crown Road to a Council

IN pursuance of the provisions of section 151, Roads Act 1993, the Crown public roads specified in Schedule 1 are transferred to the Roads Authority specified in Schedule 2 hereunder, as from the date of publication of this notice and as from that date, the roads specified in Schedule 1 cease to be Crown public road.

TONY KELLY, M.L.C., Minister for Lands

SCHEDULE 1

Parish – Nangus; County – Clarendon; Land District – Gundagai; Shire – Gundagai

Crown public road 20.115 metres wide described as the road separating Lot 1, DP 956094 from Lot 1, DP 137010; westernmost road south of Lot 1, DP 137010 including the intersection.

SCHEDULE 2

Roads Authority: Gundagai Shire Council.

File No.: 10/04315.

WESTERN REGION OFFICE

45 Wingewarra Street (PO Box 1840), Dubbo NSW 2830

Phone: (02) 6883 5400 Fax: (02) 6884 2067

ALTERATION OF PURPOSE/CONDITIONS OF A WESTERN LANDS LEASE

IT is hereby notified that in pursuance of the provisions of section 18J, Western Lands Act 1901, the purpose and conditions of the undermentioned Western Lands Lease have been altered as shown.

> TONY KELLY, M.L.C., Minister for Lands

Administrative District – Hillston North: *Shire – Carrathool;*

Parishes - Hadyn and Nellywanna; County - Franklin

The purpose/conditions of Western Lands Leases 11667, being the land contained within Folio Identifiers 4545/767651 and 4293/764334 respectively have been altered from "Grazing" to "Grazing and Cultivation (Irrigated)" effective from 4 March 2010.

As a consequence of the alteration of purpose and conditions rent will be assessed annually in line with the Western Lands Act 1901 and Regulations.

The conditions previously annexed to Western Lands Lease 11667 have been revoked and the following conditions have been annexed thereto.

CONDITIONS AND RESERVATIONS ATTACHED TO WESTERN LANDS LEASE WLL No. 11667

- In the conditions annexed to the lease, the expression "the Minister" means the Minister administering the Western Lands Act 1901, and any power, authority, duty or function conferred or imposed upon the Minister by or under those conditions may be exercised or performed either by the Minister or by such officers of the Land and Property Management Authority as the Minister may from time to time approve.
- In these conditions and reservations the expression "the Commissioner" means the Commissioner charged with the administration of the Western Lands Act 1901 ("the Act") in accordance with section 4(2) of the Act.
- (a) For the purposes of this clause the term Lessor shall include Her Majesty the Queen Her Heirs and Successors the Minister and the agents servants employees and contractors of the Lessor Her Majesty Her Majesty's Heirs and Successors and the Minister.
 - (b) The lessee covenants with the Lessor to indemnify and keep indemnified the Lessor from and against all claims for injury loss or damage suffered by any person or body using or being in or upon the Premises or any adjoining land or premises of the Lessor arising out of the Holder's use of the Premises and against all liabilities for costs charges and expenses incurred by the Lessor in respect of the claim of any such person or body except to the extent that any such claims and demands arise wholly from any negligence or wilful act or omission on the part of the Lessor.

- (c) The indemnity contained in this clause applies notwithstanding that this Lease authorised or required the lessee to undertake or perform the activity giving rise to any claim for injury loss or damage.
- (d) The lessee expressly agrees that the obligations of the Holder under this clause shall continue after the expiration or sooner determination of this Lease in respect of any act deed matter or thing occurring before such expiration or determination.
- The rent of the lease shall be assessed in accordance with Part 6 of the Western Lands Act 1901.
- The rent shall be due and payable annually in advance on 1 July in each year.
- (a) "GST" means any tax on goods and/or services, (6) including any value-added tax, broad-based consumption tax or other similar tax introduced in Australia.
 - "GST law" includes any Act, order, ruling or regulation, which imposes or otherwise deals with the administration or imposition of a GST in Australia.
 - (b) Notwithstanding any other provision of this Agreement:
 - (i) If a GST applies to any supply made by either party under or in connection with this Agreement, the consideration provided or to be provided for that supply will be increased by an amount equal to the GST liability properly incurred by the party making the supply.
 - (ii) If the imposition of a GST or any subsequent change in the GST law is accompanied by or undertaken in connection with the abolition of or reduction in any existing taxes, duties or statutory charges (in this clause "taxes"), the consideration payable by the recipient of the supply made under this Agreement will be reduced by the actual costs of the party making the supply that are reduced directly or indirectly as a consequence of the abolition of or reduction in taxes.
- The lessee must pay all rates and taxes assessed on or in respect of the land leased during the currency of the lease.
- The lessee must hold and use the land leased bona fide for the lessee's own exclusive benefit and must not transfer, convey or assign the land or any portion thereof without having first obtained the written consent of the Minister.
- The lessee must not enter into a sublease of the land leased unless the sublease specifies the purpose for which the land may be used under the sublease, and it is a purpose which is consistent with the purpose for which the land may be used under this lease.
- (10) If the lessee enters into a sublease of the land leased, the lessee must notify the Commissioner of the granting of the sublease within 28 days after it is granted.

- (11) The land leased must be used only for the purpose of Grazing and Cultivation (Irrigated).
- (12) The lessee must maintain and keep in reasonable repair all improvements on the land leased during the currency of the lease and shall permit the Minister or the Commissioner or any person authorised by the Minister or the Commissioner at all times to enter upon and examine the whole or any part of the land leased and the buildings or other improvements thereon.
- (13) All minerals within the meaning of the Mining Act 1992, and all other metals, gemstones and semiprecious stones, which may be in, under or upon the land leased are reserved to the Crown and the lessee shall permit any person duly authorised in that behalf to enter upon the land leased and search, work, win and remove all or any minerals, metals, gemstones and semiprecious stones in, under or upon the land leased.
- (14) Mining operations may be carried on, upon and in the lands below the land leased and upon and in the lands adjoining the land leased and the lands below those lands and metals and minerals may be removed therefrom and the Crown and any lessee or lessees under any Mining Act or Acts shall not be subject to any proceedings by way of injunction or otherwise in respect of or be liable for any damage occasioned by the letting down, subsidence or lateral movement of the land leased or any part thereof or otherwise by reason of the following acts and matters, that is to say, by reason of the Crown or any person on behalf of the Crown or any lessee or lessees, having worked now or hereafter working any mines or having carried on or now or hereafter carrying on mining operations or having searched for, worked, won or removed or now or hereafter searching for, working, winning or removing any metals or minerals under, in or from the lands lying beneath the land leased or any part thereof, or on, in, under or from any other lands situated laterally to the land leased or any part thereof or the lands lying beneath those lands, and whether on or below the surface of those other lands and by reason of those acts and matters or in the course thereof the Crown reserves the liberty and authority for the Crown, any person on behalf of the Crown and any lessee or lessees from time to time to let down without payment of any compensation any part of the land leased or of the surface thereof.
- (15) The lessee must comply with the provisions of the Local Government Act 1993, and of the ordinances made thereunder.
- (16) The lessee must comply with the provisions of the Water Management Act 2000 and any regulations made in pursuance of that Act.
- (17) The lessee must not erect or permit any person to erect any buildings or extend any existing buildings on the land leased except to the satisfaction of the Commissioner.
- (18) The lessee must ensure that the land leased is kept in a neat and tidy condition to the satisfaction of the Commissioner and not permit refuse to accumulate on the land.
- (19) Upon termination or forfeiture of the lease the Commissioner may direct that the former lessee remove any structure or material from the land at his own cost

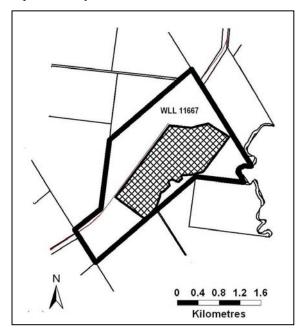
- and without compensation. Where such a direction has been given the former lessee must leave the land in a clean and tidy condition free from rubbish and debris.
- (20) The lessee must, within 1 year from the date of commencement of the lease or such further period as the Commissioner may allow, enclose the land leased, either separately or conjointly with other lands held in the same interest, with a suitable fence to the satisfaction of the Commissioner.
- (21) The lessee must not obstruct or interfere with any reserves, roads or tracks on the land leased, or the lawful use thereof by any person.
- (22) The lessee must erect gates on roads within the land leased when and where directed by the Commissioner for public use and must maintain those gates together with approaches thereto in good order to the satisfaction of the Commissioner.
- (23) The right is reserved to the public of free access to, and passage along, the bank of any watercourse adjoining the land leased and the lessee must not obstruct access or passage by any member of the public to or along the bank.
- (24) Any part of a reserve for travelling stock, camping or water supply within the land leased must, during the whole currency of the lease, be open to the use of bona fide travellers, travelling stock, teamsters and carriers without interference or annoyance by the lessee and the lessee must post in a conspicuous place on the reserve a notice board indicating for public information the purpose of such reserve and, in fencing the land leased, the lessee must provide gates and other facilities for the entrance and exit of travelling stock, teamsters and others. The notice board, gates and facilities must be erected and maintained to the satisfaction of the Commissioner. The lessee must not overstock, wholly or in part, the areas leased within the reserve, the decision as to overstocking resting with the Commissioner.
- (25) The cultivation areas partly cover Travelling Stock Reserves (TRSs) 1547 and 91264. The lessee must make suitable arrangements with the relevant Livestock Health & Pest Authority prior to commencement of any development. If suitable arrangements cannot be made with Livestock Health & Pest Authority, the matter will be determined by the Commissioner
- (26) The Crown shall not be responsible to the lessee or the lessee's successors in title for provision of access to the land leased.
- (27) The lessee must comply with the provisions of the Native Vegetation Act 2003 and any regulations made in pursuance of that Act.
- (28) The lessee must comply with requirements of section 18DA of the Western Lands Act 1901 which provides that except in circumstances referred to in subsection (3) of that section, cultivation of the land leased or occupied may not be carried out unless the written consent of the Authority has first been obtained and any condition to which the consent is subject under sub section (6) is complied with.

- (29) Notwithstanding any other condition annexed to the lease, the lessee must, in removing timber for the purpose of building, fencing or firewood, comply with the routine agricultural management activities listed in the Native Vegetation Act 2003.
- (30) The lessee must not interfere with the timber on any of the land leased which is within a State forest, timber reserve or flora reserve unless authorisation has been obtained under the provisions of the Forestry Act 1916 and must not prevent any person or persons duly authorised in that behalf from taking timber on the land leased. The lessee shall not have any property right in the timber on the land leased and must not ringbark, kill, destroy or permit the killing or destruction of any timber unless authorised under the Forestry Act 1916 or unless approval has been issued in accordance with the Native Vegetation Act 2003, but the lessee may take such timber as the lessee may reasonably require for use on the land leased, or on any contiguous land held in the same interest, for building, fencing or firewood.
- (31) The lessee must undertake any fuel management and/ or provision of fire trail access in accordance with fire mitigation measures to the satisfaction of the NSW Rural Fire Service.
- (32) The lessee must, as the Commissioner may from time to time direct, foster and cultivate on the land leased such edible shrubs and plants as the Commissioner may consider can be advantageously and successfully cultivated.
- (33) Whenever so directed by the Commissioner, the lessee must, on such part or parts of the land leased as shall be specified in the direction, carry out agricultural practices, or refrain from agricultural practices, of such types and for such periods as the Commissioner may in the direction specify.
- (34) The lessee must not overstock, or permit or allow to be overstocked, the land leased and the decision of the Commissioner as to what constitutes overstocking shall be final and the lessee must comply with any directions of the Commissioner to prevent or discontinue overstocking.
- (35) The lessee must, if the Commissioner so directs, prevent the use by stock of any part of the land leased for such periods as the Commissioner considers necessary to permit of the natural reseeding and regeneration of vegetation and, for that purpose, the lessee must erect within the time appointed by the Commissioner such fencing as the Commissioner may consider necessary
- (36) The lessee must furnish such returns and statements as the Commissioner may from time to time require on any matter connected with the land leased or any other land (whether within or outside the Western Division) in which the lessee has an interest.
- (37) The lessee must, within such time as may be specified by the Commissioner take such steps and measures as the Commissioner shall direct to destroy vermin and such animals and weeds as may, under any Act, from time to time be declared (by declaration covering the land leased) noxious in the Gazette and must keep the land free of such vermin and noxious animals and weeds during the currency of the lease to the satisfaction of the Commissioner.

- (38) The lessee must not remove or permit any person to remove gravel, stone, clay, shells or other material for the purpose of sale from the land leased unless the lessee or the person is the holder of a quarry license under regulations made under the Crown Lands Act 1989 or, in respect of land in a State forest, unless the lessee or the person is the holder of a forest materials licence under the Forestry Act 1916, and has obtained the special authority of the Minister to operate on the land, but the lessee may, with the approval of the Commissioner, take from the land such gravel, stone, clay, shells or other material for building and other purposes upon the land as may be required by the lessee.
- (39) The lessee must not clear any native vegetation within the area shown cross-hatched on the diagram hereunder unless written approval has been granted by the local Catchment Management Authority.
- (40) The lessee must only cultivate an area of 174 hectares (WLL 11667) as indicated by the cross hatched area the diagram hereunder. Cultivation outside this area will only be allowable with the written consent of the Commissioner or Minister.
- (41) Cultivation is permitted over the whole of the area authorised unless the Commissioner has required that specific areas remain uncultivated.
- (42) The lessee must ensure that cultivation and associated activities do not interfere with any road formation within the allowable area.
- (43) The lessee must ensure incised drainage lines other than man made structures which carry water after storms are left uncultivated in the channels and for a distance of at least 20 metres on either side of the banks of the channels, except when the Commissioner specifies otherwise.
- (44) The lessee must cease work immediately should any Aboriginal archaeological relics or sites be uncovered during the proposed works (Aboriginal Sites are protected under the National Parks and Wildlife Act 1974, and are extremely vulnerable to many kinds of agricultural development).
- (45) The lessee must consider the requirements of the National Parks and Wildlife Act 1974 with regard to Aboriginal relics. Under Section 90 it is an offence to damage or destroy relics without prior consent of the Director-General of the Department of Environment, Climate Change and Water. If a site is discovered the lessee must contact the Manager, Cultural Heritage Unit, Department of Environment, Climate Change and Water on Phone (02) 6883 5324 or at 58-62 Wingewarra St, Dubbo.
- (46) The lessee must establish windbreaks at his/her own expense, as may be ordered by the Western Lands Commissioner to provide adequate protection of the soil.
- (47) The lessee must ensure that stubble and other crop residue is retained on the soil surface and shall not be burnt, except with the written approval of the Western Lands Commissioner or his delegate. Where such approval is granted, stubble burning must be carried out with the approval as per requirements of the NSW Rural Fire Services.

- (48) The lessee must undertake any appropriate measures, at his/her own expense, ordered by the Commissioner to rehabilitate any degraded cultivated areas.
- (49) The lessee must not permanently transfer Irrigation water from the lease without the prior written permission of the Western Lands Commissioner.
- (50) Disposal of tail water into creeks and rivers is controlled by the Department of Environment, Climate Change and Water under the Protection of the Environment Act 2003. Before disposing of any tail water or water which may be contaminated with fertiliser, herbicide or pesticide, the lessee must contact the Department of Environment, Climate Change and Water.
- (51) The lessee must ensure that no tail water or drainage water run-off will escape or discharge into or onto adjoining lands by any means including surface or sub-surface drains or pipes.
- (52) The lessee must ensure that sandhills and other soils with a surface texture of loamy sand or coarser are left uncultivated unless specifically approved by the commissioner.
- (53) The lessee must ensure that land within 60 metres of any texture contrast or duplex soil area remains uncultivated except in accordance with a plan approved by the Commissioner. Texture contrast (or duplex) soils are soil types which have a sandy to loamy topsoil abruptly overlying a clay subsoil and are prone to scolding (producing claypans and hummocks).

- (54) The lessee must ensure areas with a slope greater than 2% remain uncultivated until any soil conservation measures documented in a plan approved by the Commissioner have been implemented at the lessee' expense.
- (55) The lessee must ensure that Cultivation and cropping do not alter the natural flood regime or obstruct the reasonable passage of floodwaters. Crops are not to be protected by levees.



Roads and Traffic Authority

ROAD TRANSPORT (GENERAL) ACT 2005

Notice under Clause 20 of the Road Transport (Mass, Loading and Access) Regulation 2005

BERRIGAN SHIRE COUNCIL, in pursuance of Division 4 of Part 2 of the Road Transport (Mass, Loading, Access) Regulation 2005, by this Notice, specify the routes and areas on or in which 25 metre B-Doubles may be used subject to any requirements or conditions set out in the Schedule.

Dated: 4 March 2010.

ROWAN PERKINS, General Manager, Berrigan Shire Council (by delegation from the Minister for Roads)

SCHEDULE

1. Citation

This Notice may be cited as the Berrigan Shire Council 25 Metre B-Double Route Notice No. 01/2010.

2. Commencement

This Notice takes effect on 25 April 2010.

3. Effect

This Notice remains in force until 25 April 2010.

4. Application

This notice applies to those 25 metre B-Double vehicles which comply with Schedule 1 of the Road Transport (Mass, Loading and Access) Regulation 2005 and Schedule 2 of the Road Transport (Vehicle Registration) Regulation 2007.

5. Routes

Туре	Road No.	Road Name	Starting Point	Finishing Point	Conditions
25.	00.	Corcoran Street, Berrigan.	Jerilderie Street (MR 564), Berrigan.	Drummond Street, Berrigan.	For duration of Anzac Day March only – 25 April 2010.
25.	00.	Drummond Street, Berrigan.	Corcoran Street, Berrigan.	Riverina Highway (SH 20), Berrigan.	For duration of Anzac Day March only – 25 April 2010.
25.	00.	Hennessy Street, Tocumwal.	Jerilderie Street (MR 550), Tocumwal.	Morris Street, Tocumwal.	For duration of Anzac Day March only – 25 April 2010.
25.	00.	Morris Street, Tocumwal.	Hennessy Street, Tocumwal.	Barooga Street, Tocumwal.	For duration of Anzac Day March only – 25 April 2010.
25.	00.	Barooga Street, Tocumwal.	Morris Street, Tocumwal.	Murray Street, Tocumwal.	For duration of Anzac Day March only – 25 April 2010.

ROAD TRANSPORT (GENERAL) ACT 2005

Notice under Clause 20 of the Road Transport (Mass, Loading and Access) Regulation 2005

BERRIGAN SHIRE COUNCIL, in pursuance of Division 4 of Part 2 of the Road Transport (Mass, Loading and Access) Regulation 2005, by this Notice, specify the routes and areas on or in which Road Trains may be used subject to any requirements or conditions set out in the Schedule.

Dated: 4 March 2010.

ROWAN PERKINS, General Manager, Berrigan Shire Council (by delegation from the Minister for Roads)

SCHEDULE

1. Citation

This Notice may be cited as the Berrigan Shire Council Road Train Route Notice No. 2/2010.

2. Commencement

This Notice takes effect on 25 April 2010.

3. Effect

This Notice remains in force until 25 April 2010.

4. Application

This Notice applies to those Road Train vehicles which comply with Schedule 1 of the Road Transport (Mass, Loading and Access) Regulation 2005 and Schedule 2 of the Road Transport (Vehicle Registration) Regulation 2007.

5. Routes

Туре	Road No.	Road Name	Starting Point	Finishing Point	Conditions
RT.	00.	Corcoran Street, Berrigan.	Jerilderie Street (MR 564), Berrigan.	Drummond Street, Berrigan.	For duration of Anzac Day March only – 25 April 2010.
RT.	00.	Drummond Street, Berrigan.	Corcoran Street, Berrigan.	Riverina Highway (SH 20), Berrigan.	For duration of Anzac Day March only – 25 April 2010.

ROAD TRANSPORT (GENERAL) ACT 2005

ERRATUM

THE notice for Griffith City Council under the Road Transport (Mass, Loading and Access) Regulation 2005 on page 1136 in the *New South Wales Government Gazette* dated 5 March 2010, was published with a spelling error. In section 5 the road name "Throne Road" should have been "Thorne Road". This notice corrects that error and the gazettel date remains the same.

ROAD TRANSPORT (GENERAL) ACT 2005

Notice under Clause 20 of the Road Transport (Mass, Loading and Access) Regulation 2005

PARKES SHIRE COUNCIL, in pursuance of Division 4 of Part 2 of the Road Transport (Mass, Loading, Access) Regulation 2005, by this Notice, specify the routes and areas on or in which 25 metre B-Doubles may be used subject to any requirements or conditions set out in the Schedule.

Dated: 3 March 2010.

ALAN McCORMACK, General Manager, Parkes Shire Council (by delegation from the Minister for Roads)

SCHEDULE

1. Citation

This Notice may be cited as Parkes Shire 25 metre B-Double Notice No. 2/2010.

2. Commencement

This Notice takes effect from Friday, 12 March 2010.

3. Effect

This Notice remains in force until Thursday, 2 April 2010 unless it is amended or repealed earlier.

4. Application

This Notice applies to those 25 metre B Double vehicles which comply with Schedule 1 of the Road Transport (Mass, Loading and Access) Regulation 2005 and Schedule 2 of the Road Transport (Vehicle Registration) Regulation 2007.

5. Routes

Туре	Road No.	Road Name	Starting Point	Finishing Point	Conditions
	000	Woodward Street, Parkes	Newell Highway (H17)	East Street, Parkes	50km/h speed limit applies

ROADS ACT 1993

Notice under Clause 17 of the Road Transport (Mass, Loading and Access) Regulation 1996

WAGGA WAGGA CITY COUNCIL, in pursuance of Division 2 of Part 3 of the Road Transport (Mass, Loading and Access) Regulation 1996, by this Notice, specify the routes and areas on or in which B-Doubles may be used subject to any requirements or conditions set out in the Schedule.

Dated: 2 March 2010.

PHILIP L. PINYON, General Manager, Wagga Wagga City Council (by delegation from the Minister for Roads)

SCHEDULE

1. Citation

This Notice may be cited as the Wagga Wagga City Council B-Doubles Notice No. 1 of 2010.

2. Commencement

This Notice takes effect from the 26 March 2010.

3. Effect

This Notice remains in force until 29 March 2010.

4. Application

This Notice applies to B-Doubles which comply with Schedule 1 to the Road Transport (Mass, Loading and Access) regulation 1996 and Schedule 4 to the Road Transport (Vehicle Registration) Regulation 1998.

5. Routes

B-Double routes within the Wagga Wagga City Council.

Тур	e Road No.	Road Name	Starting Point	Finishing Point	Conditions
25.	00.	Shepherds Siding Road.	Olympic Highway.	Byrnes Road.	Temporary route to cease on 29 March 2010.

ROAD TRANSPORT (GENERAL) ACT 2005

Notice under Clause 20 of the Road Transport (Mass, Loading and Access) Regulation 2005

WAGGA WAGGA CITY COUNCIL, in pursuance of Division 4 of Part 2 of the Road Transport (Mass, Loading, Access) Regulation 2005, by this Notice, specify the routes and areas on or in which 4.6 metre High Vehicles may be used subject to any requirements or conditions set out in the Schedule.

Dated: 2 March 2010.

PHILIP PINYON, General Manager, Wagga Wagga City Council (by delegation from the Minister for Roads)

SCHEDULE

1. Citation

This Notice may be cited as Wagga Wagga City Council 4.6 Metre High Vehicle Route Notice No. 01/2010.

2. Commencement

This Notice takes effect on the date of gazettal.

3. Effect

This Notice remains in force until 31 March 2010 unless it is amended or repealed earlier.

4. Application

This Notice applies to those 4.6 metre high vehicles which comply with Schedule 1 of the Road Transport (Mass, Loading and Access) Regulation 2005 and Schedule 2 of the Road Transport (Vehicle Registration) Regulation 2007.

5. Routes

Туре	Road No.	Road Name	Starting Point	Finishing Point	Conditions
4.6.	00.	Coleman Street.	Bourke Street.	Edmondson Street.	Temporary Route to 31 March 2010.
4.6.	00.	Edmondson Street.	Coleman Street.	Edward Street.	Temporary Route to 31 March 2010.
4.6.	00.	Chaston Street.	Bourke Street.	Mortimer Place.	Temporary Route to 31 March 2010.
4.6.	00.	Shepherds Siding Road.	Olympic Highway.	Byrnes Road.	Temporary Route to 31 March 2010.

ROAD TRANSPORT (VEHICLE REGISTRATION) ACT 1997

Cotton Chain-bed Semi Trailer Exemption Notice 2010 made under the Road Transport (Vehicle Registration) Regulation 2007

I, Michael Bushby, Chief Executive of the Roads and Traffic Authority, pursuant to Clause 10 of Schedule 2 to the Road Transport (Vehicle Registration) Regulation 2007, do, by this Notice, exempts chain-bed semi trailers specifically constructed for the carriage of cotton described in clause 1.4 of the Schedule to this Notice, from the dimensions set out in clauses 75 and 77 of Schedule 2 to the Road Transport (Vehicle Registration) Regulation 2007 subject to any conditions or requirements set out in the Schedule to this Notice.

MICHAEL BUSHBY, Chief Executive, Roads and Traffic Authority

SCHEDULE PART 1 – PRELIMINARY

1.1 Citation

This Notice may be cited as the Cotton Chain-bed Semi Trailer Exemption Notice 2010.

1.2 Commencement

Notice takes effect on 15 March 2010.

1.3 Effect

This Notice remains in force until 31 December 2015 unless it is amended or repealed earlier.

1.4 Application

This Notice applies only to a chain-bed semi trailer specifically constructed for the transportation of cotton to a maximum height of 4.60 metres and with a rear overhang that is not greater than 4.20 metres.

1.5 Not Exempt

This Notice does not apply to vehicles constructed or loaded higher than 4.6 metres or with rear overhangs greater than 4.20 metres.

2. OPERATIONAL

- 2.1 Approved Routes
 - 2.1.1 A prime mover and chain-bed semi trailer combination operating under this exemption may only be operated in those local government areas listed in Part 3 (Approved Areas of Operation) of this Notice.
 - 2.1.2 The driver of the vehicle combination shall ensure that it does not strike or damage any overhead structures, including cables. The driver of the vehicle combination shall assess the suitability of a road prior to driving the vehicle combination on that road. The roads used must be continually monitored to ensure that any new structures or modifications to existing structures have sufficient clearance for the vehicle.

3. ADMINISTRATION

- 3.1 Registration
 - 3.1.1 All vehicles must have current registration.
- 3.2 Approval from Authorities
 - 3.2.1 Where the dimensions of a vehicle are likely to interfere with overhead structures, including cables, approval to travel the route must be sought from the relevant authority.
 - 3.2.2 It is the responsibility of the driver of the vehicle combination to obtain approval from the relevant authority.
 - 3.2.3 The driver of the vehicle combination must carry a copy of any documentation issued by the relevant authority that sets out the obligations imposed under the approval. The approval must be produced when requested by an Authorised Officer.

4. TRAVEL RESTRICTIONS

4.1 The transportation of cotton on a vehicle combination is restricted to the safest direct route from the farm of origin to the cotton gin nominated by the producer of the cotton.

5. STANDARDS

- 5.1 Loading Requirements
 - 5.1.1 The vehicle combination must be loaded in a manner that ensures:
 - (a) The risks to other road users are minimised,
 - (b) The loading does not adversely affect the vehicle's stability, and
 - (c) The restraining of the load complies with the Load Restraint Guide.

5.2 Mass Limits

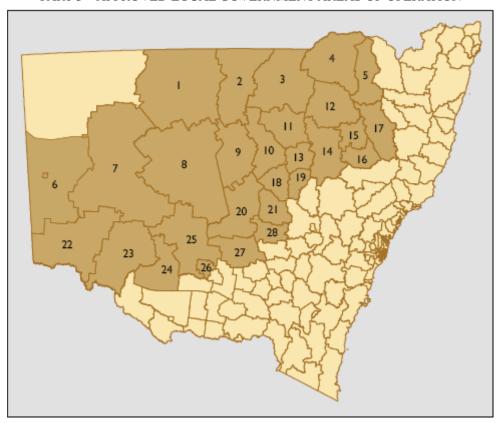
5.2.1 The vehicle combination must not exceed the applicable mass limits outlined in the Road Transport (Mass, Loading and Access) Regulation 2005, as amended.

PART 2 – GENERAL REQUIREMENT

1. Copy of Notice must be carried

A copy of this Notice must be carried in the driving compartment of the hauling vehicle and be produced to a police officer or an authorised officer if requested to do so.

PART 3 – APPROVED LOCAL GOVERNMENT AREAS OF OPERATION



Local Government and Shires Association Areas I. Bourke Shire Council 15. Gunnedah Shire Council 2. Brewarrina Shire Council 16. Liverpool Plains Shire Council 17.Tamworth Regional Council 18. Narromine Shire Council 3. Walgett Shire Council 4. Moree Plains Shire Council Gwydir Shire Council Broken Hill City Council; and Un-incorporated Far West 19. Dubbo City Council 20. Lachlan Shire Council 21. Parkes Shire Council area south of Broughmans 22. Wentworth Shire Council Gate, Avenel, Lynray, Fowlers Gap and Gnalta 23. Balranald Shire Council 7. Central Darling Shire Council 24. Hay Shire Council 8. Cobar Shire Council 25. Carrathool Shire Council 9. Bogan Shire Council 26. Griffith City Council 10. Warren Shire Council 27. Bland Shire Council 11. Coonamble Shire Council 28. Forbes Shire Council 12. Narrabri Shire Council

Gilgandra Shire Council
 Warrumbungle Shire Council

ROADS ACT 1993

ORDER – SECTIONS 46, 50 and 51

Reclassification of roads in the RTA Sydney Region in the Local Government Areas of Auburn, Bankstown, Blacktown, Blue Mountains, Fairfield, Hawkesbury, Hills, Leichhardt, Liverpool, Manly, Mosman, North Sydney, Parramatta, Penrith, Pittwater, Rockdale, and Sutherland.

I, the Minister for Transport and Roads, pursuant to Sections 46, 50 and 51 of the Roads Act, by this Order:

- 1. Revoke the Order made by me, pursuant to Sections 46, 50 and 51 of the Roads Act, made on 15 January 2010 and published in the NSW Government Gazette No 11.
- 2. Revoke the declaration of Main Roads Nos 400, 578 and 637, Secondary Roads Nos 2063 and 2086, and Tourist Roads Nos 4004, 4018, 4019, 4031, 4039 and 4052,
- 3. Vary the route of Main Roads Nos 155, 157, 160, 164, 174, 184, 512, 570, 574, 609, 630, 646 and 650 and Secondary Roads Nos 2057, 2068 and 2100 by revoking the existing declaration of Main Roads Nos 155, 157, 160, 164, 174, 184, 512, 570, 574, 609, 630, 646 and 650 and Secondary Roads Nos 2057, 2068 and 2100 and declaring as Main Roads Nos 155, 157, 160, 164,174, 184, 512, 570, 574, 609, 630, 646 and 650 and Secondary Roads Nos 2057, 2068 and 2100, the roads described in the schedule below, and
- 4. Declare as Main Roads Nos 634, 653, 654, 670, 672, 690 and 691 and Secondary Roads Nos 2104, 2105, 2106, 2107, 2108, 2109, 2110, 2111, 2112, 2113 and 2114, the roads described in the schedule below.

DAVID CAMPBELL MP MINISTER FOR TRANSPORT AND ROADS

SCHEDULE

CLASS, NAME AND NUMBER	DESCRIPTION	Administrative Category
Main Road No 155	From The Northern Road (MR154) at Luddenham, via Park Road, Wallacia, Mulgoa Road, Mulgoa, Mulgoa Road, and Jamisontown to High Street (Great Western Highway HW5) at Penrith.	State
Main Road No 157	From Cecil Avenue (MR160) at Castle Hill, via Old Northern Road and Showground Road to Windsor Road (MR184) near Kellyville.	State

M : D 131 160	E W' 1 D 1/MD104) (D 111 TI'11 '	G
Main Road No 160	From Windsor Road (MR184) at Baulkham Hills via	State
	Old Northern Road, Cecil Avenue and Terminus Street	
	at Castle Hill, and Old Northern Road via Rogans Hill,	
	Dural and Glenorie to the Windsor-Wisemans Ferry	
M ' D 1M 164	Road (MR181) at Maroota.	G
Main Road No 164	From Pacific Highway (HW10) at Crows Nest via	State
	Falcon Street, Merlin Street, Military Road, Spit Road,	
	Spit Bridge, Manly Road, Burnt Bridge Creek	
	Deviation, Condamine Street, Pittwater Road,	
	Barrenjoey Road and Ocean Road to Palm Beach Road	
	at Palm Beach; and	
	With a branch from Merlin Street at Neutral Bay via	
	Falcon Street to Military Road.	
Main Road No 174	From Secondary Road No 2110 at the boundary of the	State
	Ku- ring-gai Chase National Park near Church Point	
	through the National Park and via McCarrs Creek Road	
	to Mona Vale Road (MR162) at Terrey Hills.	
Main Road No 184	From the junction of Victoria Road (MR165) and	
	Church Street, Parramatta, via Church Street, Windsor	
	Road and Bridge Street to Macquarie Street, Windsor	
	then via Macquarie Street, Richmond Road, (sic)	
	Windsor Street, East Market Street, March Street and	
	Kurrajong Road at Richmond, the bridge over the	
	Hawkesbury River at North Richmond and Bells Line of	
	Road via North Richmond, Kurrajong, and Bilpin to	
	Bell, then to the Great Western Highway (HW5) at	
	Mount Victoria.	
Main Road No 512	From the Princes Highway (HW1) near Heathcote,	State
	westerly via Heathcote Road, Newbridge Road,	
	Terminus Street and Macquarie Street to Copeland	
	Street (Hume Highway HW2) at Liverpool.	
Main Road No 570	From the Great Western Highway (HW5) at	State
	Springwood, via Macquarie Road, Hawkesbury Road,	
	Springwood Road, Yarramundi Bridge over the Nepean	
	River, Springwood Road, Castlereagh Road and	
	Bosworth Street to March Street (MR184) at Richmond.	
Main Road No 574	From Blaxland Road (MR139) at Eastwood via First	State
	Avenue, Rutledge Street, Brush Road and Lawson	
	Street to Marsden Road (MR158) at Dundas, then from	
	Marsden Road (MR158) via Stewart Street and Kissing	
	Point Road to the interchange with James Ruse Drive	
	(MR309) at Parramatta.	
Main Road No 609	From Liverpool Road (Hume Highway HW2) at	State
1.1.1.1.1.1.0.00	Carramar via The Horsley Drive to Smithfield Road	
	(Cumberland Highway HW13) at Smithfield, then from	
	Smithfield Road (Cumberland Highway - HW13) at	
	Smithfield via Victoria Street, Elizabeth Street and The	
	Horsley Drive to Wallgrove Road (MR515) at Horsley	
	Park.	
	1 un.	

Main Dood No 620	Error Iona Street (Creet Western Highway IIW5) at	Ctata
Main Road No 630	From Jane Street (Great Western Highway HW5) at Penrith via Castlereagh Road, then via second ramp to Cranebrook Rd, and Cranebrook Road to The Northern	State
	Road (MR154) at Llandilo, then from the Northern	
	Road at Llandilo via Londonderry Road and Paget	
	Street to Lennox Street (MR537) at Richmond.	
Main Road No 634	From The River Road Interchange with the M5 South	State
	Western Motorway at Revesby (westbound onload	
	ramp) via The River Road to the intersection of	
	Milperra Road and Canterbury Road (MR167) at	
Main Dand No. 646	Bankstown.	C44 -
Main Road No 646	From Victoria Street at Smithfield via Hassall Street,	State
	Gipps Road and Greystanes Road to the Great Western Highway (HW5) at Greystanes.	
Main Road No 650	From Victoria Road (MR165) at Rozelle via The	State
Walli Road No 050	Crescent, City West Link Road, Dobroyd Parade, Wattle	Sitie
	Street and Frederick Street to Liverpool Road (Hume	
	Highway HW2) at Croydon.	
Main Road No 653	From the Power Street Interchange with the WestLink	State
	M7 Motorway at Glendenning (southbound offload	
	ramp) via Power Street to Rooty Hill Road (MR537) at	
	Plumpton.	
Main Road No 654	From the Woodstock Avenue Interchange with the	State
	Westlink M7 Motorway at Rooty Hill (southbound	
	onload ramp) via Woodstock Avenue to Rooty Hill	
M ' D 1N 670	Road (MR537) at Rooty Hill.	G
Main Road No 670	From the Bernera Road Interchange with the Westlink	State
	M7 Motorway at Bernera Road (westbound onload ramp) via Bernera Road, Jedda Road and Joadja Road to	
	Hoxton Park Road (MR681) at Miller.	
Main Road No 672	From Showground Road (MR157) at Castle Hill via	State
112000 110 072	Pennant Street and McMullen Avenue to Old Northern	210110
	Road (MR160) at Castle Hill.	
Main Road No 690	From the Norwest Boulevard Interchange with the	State
	Westlink M7 Motorway (ramp end at Greenhill Drive)	
	at Bella Vista via Norwest Boulevard to Windsor Road	
	(MR184) at Baulkham Hills.	
Main Road No 691	From Abbott Road (MR644) at Seven Hills via Seven	State
	Hills Road to Old Windsor Road (MR635) at Seven	
Connud D. 1M	Hills.	D 1
Secondary Road No 2057	From the intersection of Albert Road with Raw Square (MR668) near Strathfield Railway Station via Albert	Regional
40 <i>3</i> /	Road, Elva Street, Beresford Road, Broughton Road,	
	Arthur Street, Railway Street, East Street and Weeroona	
	Road to Joseph Street (MR190) at Berala.	
Secondary Road No	From Henry Lawson Drive (MR508) at Picnic Point, via	Regional
2068	The River Road to The River Road Interchange with the	<u> </u>
	M5 South Western Motorway at Revesby.	

Secondary Road No	From Railway Street (SR2057) at Rookwood via	Regional
2100 Secondary Road No 2104	Church Street to Olympic Drive (MR190) at Lidcombe. From Old Windsor Road (MR635) at Seven Hills via	Secondary
	Seven Hills Road to Windsor Road (MR184) at Baulkham Hills	
Secondary Road No 2105	From Smithfield Road (Cumberland Highway HW13) at Smithfield via The Horsley Drive to Elizabeth Street (MR609) at Wetherill Park.	Regional
Secondary Road No 2106	From the Horsley Drive (SR2105) at Wetherill Park via Hassall Street to Victoria Street (MR609) at Wetherill Park.	Regional
Secondary Road No 2107	From Terminus Street (MR512) at Liverpool via Pirie Street, Macquarie Street, Bathurst Street and Memorial Avenue to Copeland Street (Hume Highway HW2) at Liverpool.	Regional
Secondary Road No 2108	From Military Road (MR164) at Spit Junction via Military Road, Bradleys Head Road and the road through Ashton Park and Taronga Park to Taronga Park Ferry Wharf.	Regional
Secondary Road No 2109	From Cranebrook Road (MR630) at Cranebrook via Castlereagh Road Deviation and Castlereagh Road to Springwood Road (MR570) at Agnes Banks	Regional
Secondary Road No 2110	From Barranjoey Road (MR164) at Mona Vale via Pittwater Road, and McCarrs Creek Road to the Ku- ring-gai Chase National Park boundary near Church Point.	Regional
Secondary Road No 2111	From Pacific Highway (HW10) at North Sydney via Miller Street to Falcon Street (MR164) at North Sydney.	Regional
Secondary Road No 2112	From Sydney Road (MR159) at Balgowlah via Condamine Street to Burnt Bridge Creek Deviation (MR164) at Manly Vale.	Regional
Secondary Road No 2113	From the interchange with James Ruse Drive (MR309) at Parramatta, via Pennant Street to Victoria Road (MR165) at Parramatta.	Regional
Secondary Road No 2114	From Church Street (MR184) at Parramatta via Pennant Hills Road to the Pennant Hills Road Interchange with James Ruse Drive (HW13/MR309) at North Rocks.	Regional

IAM 3M4312 SB

ROADS ACT 1993

ORDER - SECTION 46

Reclassification of roads in the RTA Western Region in the Local Government Areas of Bathurst Regional, Blayney, Cabonne, Cobar, Dubbo, Gilgandra, Lachlan, Mid Western Regional, Moree Plains, Oberon, Orange, Parkes and Wellington, and in the RTA South West Region in the Local Government Area of Carrathool.

I, the Minister for Transport, pursuant to Section 46 of the Roads Act, by this Order:

- 1. Revoke the Order made by me, pursuant to Section 46 of the Roads Act, made on 15 January 2010 and published in the NSW Government Gazette No 11.
- 2. Revoke the declarations of Main Roads Nos 252, 526 and 565;
- 3. Vary the route of Main Roads Nos 89, 233, 256, 501- Lachlan Valley Way, and 598 and by revoking the existing declaration of Main Roads Nos 89, 233, 256, 501 Lachlan Valley Way, and 598 and declaring as Main Roads Nos 89, 233, 256, 501 Lachlan Valley Way, and 598, the roads described in the schedule below;
- 4. Vary the route of and name Main Road No 61 by revoking the existing declaration of Main Road No 61 and declaring as Main Road No 61, the roads described in the schedule below, and naming that part of Main Road No 61 between Main Road No 377 and Main Road No 57 as Henry Parkes Way;
- 5. Vary the route of and name Main Road No 410 by revoking the existing declaration of Main Road No 410 and declaring and naming as Main Road No 410 Kidman Way, the roads described in the schedule below, and
- 6. Declare as Main Roads Nos 461 and 633 the roads described in the schedule below.

DAVID CAMPBELL MP MINISTER FOR TRANSPORT

SCHEDULE

CLASS, NAME AND NUMBER	DESCRIPTION	Administrative Category
Main Road No 61	From Molong Road (Mitchell Highway HW7) at Orange via Boree and Manildra to Parkes then via Clarinda Street East, Short Street, Welcome Street and Grenfell Street to Bogan Street (Newell Highway HW17) at Parkes, then from the Newell Highway via Hartigan Avenue and Westlime Road at Parkes, then via Bogan Gate to the intersection of Bathurst Street and Denison Street (MR57) at Condobolin, and With that section from the Mitchell Highway (Highway	State

	No 7) at Orange to Main Road No 377 at Boree, named as	
	ESCORT WAY and that section from Main Road No 377 at	
	Boree to Condobolin named as HENRY PARKES WAY.	
Main Road No 89	From the Newell Highway (HW17) at Tomingley to the	Regional
	Mitchell Highway (HW7) at Narromine.	0
Main Road No 233	From Percy Street (Mitchell Highway HW7) at Wellington	Regional
	via Renshaw – McGirr Way through Walmar, Yeoval and	11001011
	Baldry to Clarinda Street East (Henry Parkes Way MR61) at	
	Parkes.	
Main Road No 256	From Lagoon Street (MR676) at Goulburn via Taralga to the	Regional
Walli Koad NO 230	Oberon – Bathurst Road (MR253) near Oberon.	Regionai
Main Road No 410		State
KIDMAN WAY	From High Street (MR80) at Hillston along the southern side	State
KIDWAN WAI	of the Lachlan River via Waalalong to and across Willanthry	
	Bridge over the Lachlan River, then via Matakana, Mount	
	Hope and Gilgunnia to Nyngan Road (Barrier Highway	
M ' D 1N 461	HW8) at Cobar.	D : 1
Main Road No 461	From the intersection of William Street and Lachlan Street	Regional
	(MR57) at Condobolin, via Melrose, Bobadah and Nymagee	
	to the junction with Kidman Way (MR410) near Priory	
	Tank.	
Main Road No 501	Section one: From the Lake Cargelligo - Rankins Springs	Regional
LACHLAN	Road (MR371) near Lake Cargelligo generally south-	
VALLEY WAY	westerlyto the junction with Kidman Way (MR410) near	
	Willanthry;	
	Section two: From McGee Street (MR80) at Hillston along	
	the southern side of the Lachlan River to the Cobb Highway	
	(HW21) at Booligal, and	
	With a branch road to Whealbah Bridge over the Lachlan	
	River.	
Main Road No 598	From the Mudgee – Wellington State Road (MR633) at	Regional
	Guntawang to Fisher Street (Castlereagh Highway HW18) at	
	Gulgong;	
	then from Tallawang Street (Castlereagh Highway HW18) at	
	Gulgong via Wyaldra to the Mudgee – Cassilis Road	
	(MR214) at Ulan.	
Main Road No 633	From the Castlereagh Highway (HW18) near Cullenbone	State
Mudgee –	north of Mudgee via Guntawang, Goolma and Spicers Creek	
Wellington State	to Lee Street (Mitchell Highway HW7) at Montefiores north	
Road	of Wellington.	
	, <u> </u>	L

IAM 3M4312 SB

Notice of Dedication of Land as Public Road at Kogarah and Beverly Park in the Kogarah City Council area

THE Roads and Traffic Authority of New South Wales, by its delegate, dedicates the land described in the schedule below as public road under section 10 of the Roads Act 1993.

T D Craig Manager, Compulsory Acquisition & Road Dedication Roads and Traffic Authority of New South Wales

SCHEDULE

ALL those pieces or parcels of land situated in the Kogarah City Council area, Parish of St George, County of Cumberland, shown as:

Description of Land	<u>Title Particulars</u>
The part of Lot 27, Section E, Deposited Plan 976627 that is exclusive of Lot 1 Deposited Plan 524455	Deed of Conveyance Book 1834 No 5
The area of 24 ^{7/10} perches shown on plan marked "A" annexed to Memorandum of Transfer Dealing C993898 registered at Land and Property Management Authority, being part of Lots 1 to 10 inclusive of the Emerson's Junction Estate which are shown on Deposited Plan 74521	Certificate of Title Volume 3460 Folio 36
The area of 2 perches as described in Conveyance Book 1778 Number 610, and delineated on Deposited plan 153671, being part of Lot 14 Deposited Plan 975331	Deed of Conveyance Book 1778 No 610
The area of 1 ^{2/10} perches as described in Conveyance Book 1715 Number 423 being the part of Lot 15 Deposited Plan 975331 that is exclusive of Lot 1 Deposited Plan 798909	Deed of Conveyance Book 1715 No 423
Lot 1 Deposited Plan 159576	Deed of Conveyance Book 2234 No 644
Lot X Deposited Plan 381048	Certificate of Title Volume 5219 Folio 211
That part of Lot 20 Deposited Plan 11572 exclusive of the area of 1 ³ / ₄ perches shown on Deposited Plan 436680 (being also the land referred to in Memorandum of Transfer Dealing F774708)	Certificate of Title Volume 3450 Folio 88
The land referred to in Memorandum of Transfer Dealing F179907 exclusive of the part of Lot 1 Deposited Plan 500889 contained within the land in that Memorandum of Transfer dealing	Certificate of Title Volume 5096 Folio 160
The land referred to in Memorandum of Transfer Dealing F158648 exclusive of the part of Lot 1 Deposited Plan 500889 contained within the land in that Memorandum of Transfer dealing	Certificate of Title Volume 3435 Folio 61

Please Note: The Memorandum of Transfer Dealings, Deposited Plans and Title Particulars referred to above are available at Land and Property Management Authority

(RTA Papers: FPP 9M3346; RO 237.12054)

Notice of Dedication of Land as Public Road at Warren in the Mid Western Regional Council area

THE Roads and Traffic Authority of New South Wales, by its delegate, dedicates the land described in the schedule below as public road under section 10 of the Roads Act 1993.

T D Craig Manager, Compulsory Acquisition & Road Dedication Roads and Traffic Authority of New South Wales

SCHEDULE

ALL those pieces or parcels of land situated in the Mid Western Regional Council area, Parish of Lawson and County of Oxley, shown as;

Description	Title Particulars
Lot 1 Deposited Plan 556462	Certificate of Title Volume 9383 Folio 226
Lot 2 Deposited Plan 556462	Certificate of Title Volume 4651 Folio 96

(RTA Papers: 10M798; RO 11/478.1177)

ROADS ACT 1993

Notice of Dedication of Land as Public Road at Figtree in the Wollongong City Council area

THE Roads and Traffic Authority of New South Wales, by its delegate, dedicates the land described in the schedule below as public road under section 10 of the Roads Act 1993.

T D Craig Manager, Compulsory Acquisition & Road Dedication Roads and Traffic Authority of New South Wales

SCHEDULE

ALL those pieces or parcels of land situated in the Wollongong City Council area, Parish of Wollongong and County of Camden, shown as:

<u>Description</u>	Title Particulars
Lot 21 Deposited Plan 1143603	Folio Identifier 21 / 1143603
Lot 22 Deposited Plan 1143603	Folio Identifier 22 / 1143603
Lot 23 Deposited Plan 1143603	Folio Identifier 23 / 1143603
Lot 24 Deposited Plan 1143603	Folio Identifier 24 / 1143603
Lot 25 Deposited Plan 1143603	Folio Identifier 25 / 1143603
Lot 26 Deposited Plan 1143603	Folio Identifier 26 / 1143603
Lot 27 Deposited Plan 1143603	Folio Identifier 27 / 1143603
Lot 28 Deposited Plan 1143603	Folio Identifier 28 / 1143603
Lot 29 Deposited Plan 1143603	Folio Identifier 29 / 1143603
Lot 20 Deposited Plan 250088	Folio Identifier 20 / 250088
Lot 25 Deposited Plan 250088	Folio Identifier 25 / 250088

(RTA Papers: 1/497.1977 (Vol 6); RO 1/497.1977)

Notice of Dedication of Land as Public Road at Warriewood and Mona Vale in the Pittwater Council area

THE Roads and Traffic Authority of New South Wales, by its delegate, dedicates the land described in the schedule below as public road under section 10 of the Roads Act 1993.

T D Craig Manager, Compulsory Acquisition & Road Dedication Roads and Traffic Authority of New South Wales

SCHEDULE

ALL those pieces or parcels of land situated in the Pittwater Council area, Parish of Narrabeen and County of Cumberland, shown as:

<u>Description</u>	Title Particulars
1 rood 38 ¼ perches shown on Deposited Plan 445690 being part of Lots 14 and 15 Deposited Plan 5055 and being also the whole of the land in Memorandum of Transfer H517278	Certificate of Title Volume 2900 Folio 30
Lot B Deposited Plan 357356	Folio Identifier B / 357356
The area of 1 rood 31 ½ perches shown on Deposited Plan 107074 being part of Lot 26 Deposited Plan 5055 and being also the whole of the land in Memorandum of Transfer L116663	Certificate of Title Volume 2341 Folio 174
The area of 4 ¼ perches shown on Deposited Plan 201070 and being part of Lot 5 Deposited Plan 13150 and being also part of the land in Memorandum of Transfer H740481	Certificate of Title Volume 7898 Folio 170
The area of 4 ¼ perches shown on Deposited Plan 201070 and being part of Lots 6, 7, 8 and 9 Deposited Plan 13150 and being also part of the land in Memorandum of Transfer H740481	Certificate of Title Volume 6316 Folio 97
The area of 6 ¼ perches shown on Deposited Plan 207591 and being part of Lot 4 Deposited Plan 13150 and being also part of the land in Memorandum of Transfer H904693	Certificate of Title Volume 7981 Folio 192
The area of 25 ½ perches shown on Deposited Plan 207591 and being part of Lots 1, 2 and 3 Deposited Plan 13150 and being also part of the land in Memorandum of Transfer H904693	Certificate of Title Volume 6316 Folio 110
The area of 19 ¼ perches shown on Deposited Plan 107074 and being part of Lot 22 Deposited Plan 5055 and being also the whole of the land in Memorandum of Transfer H864072	Certificate of Title Volume 2170 Folio 7

Note:

The abovementioned Memorandum of Transfers are registered at Land and Property Management Authority, NSW

(RTA Papers: FPP 8M118; RO 366.12068)

LAND ACQUISITION (JUST TERMS COMPENSATION) ACT 1991

Notice of Compulsory Acquisition of Land at Bulahdelah in the Great Lakes Council area

THE Roads and Traffic Authority of New South Wales by its delegate declares, with the approval of Her Excellency the Governor, that the land described in the schedule below is acquired by compulsory process under the provisions of the Land Acquisition (Just Terms Compensation) Act 1991 for the purposes of the Roads Act 1993.

T D Craig

Manager, Compulsory Acquisition & Road Dedication Roads and Traffic Authority of New South Wales

SCHEDULE

ALL that piece or parcel of land situated in the Great Lakes Council area, Parish of Bulahdelah and County of Gloucester, shown as Lot 53 Deposited Plan 1139499, being part of the land in Certificate of Title 2/733303.

The land is said to be in the possession of MidCoast County Council.

(RTA Papers: 9M3306)

Office of Water

WATER ACT 1912

APPLICATION for a licence, under the section 10 of Part 2 of the Water Act 1912, as amended, has been received as follows:

Noni Louise McINERNEY for a pump on Hawkesbury River Lot 1, DP 547531, Parish of St Matthew, County Cumberland for irrigation 4.5 hectares (turf, lucerne) (part replacement licence and permanent transfer 10.0 megalitres from 10SL056674) (no increase in annual water entitlement) (Not subject to the 2003 amended Hawkesbury/Nepean Embargo) (Ref:10SL056890). Any inquiries should be directed to (02) 9895 7194. Written objections from any local occupier or statutory authority specifying grounds and how their interest are affected must be lodged with the NSW Office of Water, PO Box 3720, Parramatta NSW 2124, within 28 days of this publication.

WAYNE CONNERS, Licensing Officer

WATER ACT 1912

APPLICATION for a licence, under the section 10 of Part 2 of the Water Act 1912, as amended, has been received as follows:

Barbara GREENWOOD for a pump on Old Hut Creek being Part Lot 4, DP 851812, Parish Bimmil, County Auckland, for water supply domestic purposes (new licence). (Exempt from the 2007 South Coast Rivers embargo order) Ref:10SL056891

Any inquiries should be directed to (02) 44929 4442. Written objections, from any local occupier or statutory authority, specifying grounds and how their interests are affected, must be lodged with the NSW Office of Water, PO Box 309, Nowra NSW 2541, within 28 days of this publication.

WAYNE RYAN, Licensing Officer

Other Notices

ABORIGINAL LAND RIGHTS ACT 1983

Transfer of Assets, Rights and Liabilities of Koompatoo Local Aboriginal Land Council

I, the Honourable Paul Lynch, M.P., Minister for Aboriginal Affairs, do, by this order pursuant to section 89 (1) of the Aboriginal Land Rights Act 1983, transfer all assets, rights and liabilities of the Koompahtoo Local Aboriginal Land Council to the NSW Aboriginal Land Council.

This Order is to take effect on the date that any Order to dissolve Koompahtoo Local Aboriginal Land Council is published in the New South Wales Government Gazette.

Date: 10 March 2010.

The Hon PAUL LYNCH, M.P., Minister for Ageing, Minister for Disability Services and Minister for Aboriginal Affairs

ABORIGINAL LAND RIGHTS ACT 1983 (NSW)

Order under section 87 (1) (e)

Dissolution of Koompahtoo Local Aboriginal Land Council

PURSUANT to section 87 (1) (e) of the Aboriginal Land Rights Act 1983 ("the Act"), and having regard to section 91 (1) (g) of the Act and the report of Mr Terry Lawler, dated 10 November 2009, I, the Honourable Paul Lynch, M.P., Minister for Aboriginal Affairs, do, by this Order dissolve Koompahtoo Local Aboriginal Land Council.

This Order takes effect on Gazettal.

Signed at Sydney on this day the 10th of March 2010.

The Hon PAUL LYNCH, M.P., Minister for Aboriginal Affairs

APPRENTICESHIP AND TRAINEESHIP ACT 2001

NOTICE is given that the Commissioner for Vocational Training has made a Vocational Training Order for the recognised traineeship vocation of Technical Security under section 6 of the Apprenticeship and Traineeship Act 2001.

The Order specifies a number of matters relating to the required training for the vocation, including the term/s of traineeship/s, probationary period/s, competency outcome/s and course/s of study to be undertaken.

The Order will take effect from the date of publication in the *NSW Government Gazette*.

A copy of the Order may be inspected at any State Training Services Regional Office of the Department of Education and Training or on the Internet at https://www.training.nsw.gov.au/cib_vto/index.html

ASSOCIATIONS INCORPORATION ACT 1984

Transfer of Incorporation Pursuant to Section 48 (4) (a)

TAKE notice that the Company

CHIOS ASSOCIATION OF NSW AGIA MARKELLA LIMITED

formerly registered under the provisions of the Corporations Act 2001 is now incorporated under the Associations Incorporation Act 1984 as

CHIOS ASSOCIATION OF NSW AGIA MARKELLA INCORPORATED

effective 9 March 2010.

Dated: 9 March 2010.

ROBYNE LUNNEY, NSW Fair Trading

ASSOCIATIONS INCORPORATION ACT 1984

Transfer of Incorporation Pursuant to Section 48 (4) (a)

TAKE notice that the Company

SAM-OCEANIA LIMITED

formerly registered under the provisions of the Corporations Act 2001 is now incorporated under the Associations Incorporation Act 1984 as

SAM-OCEANIA INCORPORATED

effective 9 March 2010.

Dated: 9 March 2010.

ROBYNE LUNNEY, NSW Fair Trading

ASSOCIATIONS INCORPORATION ACT 1984

Reinstatement of Cancelled Association Pursuant to Section 54A

THE incorporation of ENROLLED NURSE PROFESSIONAL ASSOCIATION (N.S.W) INCORPORATED (Y2219729) cancelled on 10 October 2008 is reinstated pursuant to section 54A of the Associations Incorporation Act 1984.

Dated: 5th day of March 2010.

ANTHONY DONOVAN, A/Manager, Financial Analysis, Registry of Co-operatives & Associations, NSW Fair Trading

ASSOCIATIONS INCORPORATION ACT 1984

Cancellation of Incorporation Pursuant to Section 55A

TAKE notice that the incorporation of the following associations is cancelled by this notice pursuant to section 55A of the Associations Incorporation Act 1984.

Cancellation is effective as at the date of gazettal.

Central Coast Sport & Recreation Club Incorporated – Inc9874275

Chaos Incorporated – Inc9880052

Bowral Blues Cricket Club Inc – Y0776946 Namoi Valley Tae Kwon Do Academy Incorporated – Inc9876380

Lower Clarence Amateur Swimming Club Inc – Y0360008

The Wollumbin Institute Incorporated – Inc9889751 Agents of Change Inc – Inc9887489

Coolamon Netball Club Incorporated - Inc9874629

Women in Ministry Incorporated – Inc9875151

The Rail Now Campaign Incorporated – Inc9881550

Bathurst City Womens Soccer Incorporated – Inc9879218

Bangalow Park Trust Committee of Management Inc – Inc9875018

North Kellyville Development Co-Ordination Group Incorporated – Inc9884275

Chinese Opera & Drama Foundation Incorporated – Y2809115

Bonshaw Memorial Hall Incorporated – Inc9884154

Dated: 8 March 2010.

ANTHONY DONOVAN, A/Manager, Financial Analysis Branch, Registry of Co-operatives & Associations, Office of Fair Trading

ASSOCIATIONS INCORPORATION ACT 1984

Cancellation of Incorporation Pursuant to Sections 55A and 55B

TAKE notice that the incorporation of the following associations is cancelled by this notice pursuant to sections 55A and 55B of the Associations Incorporation Act 1984.

Cancellation is effective as at the date of gazettal.

Dry Plains Landcare Group Incorporated – Y2842414 Azzurri F.C. Incorporated – Inc9885099

Australian Rolfing Association Incorporated – Y2870604

Montessori Association of Australia Inc – Y0782513 Community Support Network of New South Wales Inc – Y0223608

Vlahokerasia Association of N.S.W. Incorporated – Y2583508

NSW Association of Rural Financial Counselling Groups Incorporated – Inc9876863

Silver Tongued Ferals Incorporated – Inc9881265 Barooga Pony Club Inc – Y1045402

Barrington Tops Tourism – Dungog Shire Incorporated – Y1702245

The Dubbo United Gaming and Hospitality Association Incorporated – Inc9876791

Eating Disorders Foundation Incorporated – Y2794638

Choroideremia Research Association – Australia Incorporated – Inc9890336

Martial Arts Industry Services Incorporated – Inc9887196

Murray Regional Development Board Incorporated – Y1583416

Wollongong African Violet Group Incorporated – Y0261108

Northern Rivers Regional Development Board Inc – Y1584217

Parramatta Golden Oldies Cricket Club Incorporated – Y1904229

Nepean Fishing Club Inc - Y1285817

Lachlan Valley Horticultural Network Incorporated – Y3007841

Unity Centre of Positive Living Incorporated – Inc9876751

Save Braidwood Incorporated – Inc9883618

Orana Area Consultative Committee (Orana ACC) Incorporated – Inc9884241

Friends of Allowah Children's Hospital Inc – Y2561718

Immigration Bridge Australia Incorporated – Inc9880389

Better Futures Greenway Incorporated – Inc9882329 Institute of Inspection Cleaning & Restoration

Certification of Aust. Incorporated – Y2495209

Parents and Friends of Castlereagh Inc – Y1328925

Mullumbimby Masters Swimming Club Incorporated – Inc9880657

Westfields Athletics Club Incorporated – Y2470134 Vines Dressage Club Incorporated – Inc9877794 Australian Chinese Business Enterprise Association

(ACBA) Incorporated – Inc9881866 Crossway Christian Church Incorporated – Inc9884944

Young Fire Brigade Social Club Incorporated – Inc9876097

Illawarra Medical Association Incorporated – Y2557214

Grief Support Inc - Y0055404

Hunter Area Consultative Committee Incorporated – Y2301948

JTAG Publishing Incorporated – Inc9886027

Gunnedah Olive Growers Association Incorporated – Y2385806

Far West Vocational Education Project Incorporated – Inc9879983

Friends of Wollumbin Incorporated – Y2640332 Rocky Point Peninsula Chamber of Commerce Incorporated – Inc9881378

Maitland Meals on Wheels Inc – Y1419921 Newtown Park Incorporated – Inc9874419

Dated: 8 March 2010.

ANTHONY DONOVAN, A/Manager, Financial Analysis Branch, Registry of Co-operatives & Associations, Office of Fair Trading

CO-OPERATIVES ACT 1992

Notice Under Section 601AC of the Corporations Act 2001 as Applied by Section 325 of the Co-Operatives Act 1992

NOTICE is hereby given that the Co-operative mentioned below will be deregistered when three months have passed since the publication of this notice.

Armidale Food Co-operative Limited

Dated this twenty-sixth day of February 2010.

A. DONOVAN, Delegate of the Registrar of Co-Operatives

FORESTRY ACT, 1916

Proclamation

(L.S.) MARIE BASHIR, Governor

I, Professor Marie Bashir AC, Governor of the State of New South Wales in pursuance of the provisions of the Forestry Act, 1916, and with the advice of the Executive Council, do, by this my Proclamation, declare that the land described in the Schedule hereto is dedicated as a State Forest.

SCHEDULE

EASTERN DIVISION

Land District of Port Macquarie; Port Macquarie – Hastings Council Area; Central Forestry Region

Ballengarra State Forest No. 474, No 15 Extension. An area of about 2.6 hectares in the Parish of Prospect, County of Macquarie, being the part of Portion 78 bounded by Lots 5, 12 and 6 in Deposited Plan 252808 and Ballengarra State Forest No 474 No 4 Extension dedicated 16 September 1938.

(This land comprises part of Portion 78 excluded from Ballengarra State Forest No 474 No 4 Extension aforementioned.) (7618).

Signed and sealed at Sydney, this twentyfourth day of February, 2010.

By Her Excellency's Command,

IAN MACDONALD, M.L.C., Minister for Mineral & Forest Resources GOD SAVE THE QUEEN!

FORESTRY ACT, 1916

Proclamation

(L.S.) MARIE BASHIR, Governor

I, Professor Marie Bashir AC, Governor of the State of New South Wales in pursuance of the provisions of the Forestry Act, 1916, and with the advice of the Executive Council, do, by this my Proclamation, declare that the land described in the Schedule hereto is dedicated as a State Forest.

SCHEDULE

EASTERN DIVISION

Land District Of Bathurst; Bathurst Regional Council Area; Macquarie Forestry Region

Vittoria State Forest No. 1054, No 6 Extension. An area of about 7.56 hectares in the Parish of Vittoria, County of Bathurst, being the land within Lots 2 and 3 in Deposited Plan 880369 (8065).

Signed and sealed at Sydney, this twentyfourth day of February, 2010.

By Her Excellency's Command,

IAN MACDONALD, M.L.C., Minister for Mineral & Forest Resources GOD SAVE THE QUEEN!

GAME AND FERAL ANIMAL CONTROL ACT 2002

Notification of Suspension of Schedule 1, Conditions of NSW Game Hunting Licences

IN pursuance of the Game and Feral Animal Control Regulation 2004, the Game Council of NSW gives notice of the suspension of operations of provisions in Clauses 4, 5, 7, 8 and 9 of Schedule 1 of the Game and Feral Animal Control Regulation 2004 for game hunting licence holders hunting on land described as Lots 16-20, 31-33, 36-38, 43-44, 43-44, 46-50, 55, 65-66, 74, 78, 81, 103-109, 114, 116, 121-122, 128, 176 on DP 751030 and Lot 1 on DP 110132 and Lots 1-5 on DP 1097709 and Lots 33-34 on DP 751016 and known as "Paraweena Highlands" Warrah Creek Road, Willow Tree.

For the period: 1 April 2010 to 1 March 2015.

Approved by Game Council of NSW.

BRIAN BOYLE, Chief Executive Officer, For and on behalf of the Game Council of NSW

NATIONAL PARKS AND WILDLIFE ACT 1974

Notice of Reservation of a National Park

I, Professor Marie Bashir AC, CVO, Governor of the State of New South Wales, with the advice of the Executive Council, reserve the land described in the Schedule below, as part of New England National Park, under the provisions of section 30A (1) of the National Parks and Wildlife Act 1974.

Signed and sealed at Sydney this 24th day of February 2010.

MARIE BASHIR, Governor,

By Her Excellency's Command,

FRANK SARTOR,

Minister for Climate Change and the Environment.

GOD SAVE THE QUEEN

DESCRIPTION

Land Districts and LGA – Bellingen

County Raleigh, Parishes Oakes and Waverley, about 66 hectares, being Lot 1, DP 755563 and Lot 43, DP 755555 and the Crown Public road within Lot 43, DP 755555, exclusive of all Council Public roads. NPWS08/8352

NATIONAL PARKS AND WILDLIFE ACT 1974

Notice of Reservation of a National Park

I, Professor Marie Bashir, AC, CVO, Governor of the State of New South Wales, with the advice of the Executive Council, reserve the lands described in the Schedule below, as part of Curracabundi National Park, under the provisions of section 30A (1) of the National Parks and Wildlife Act 1974.

Signed and sealed at Sydney this 24th day of February 2010.

MARIE BASHIR, Governor,

By Her Excellency's Command,

FRANK SARTOR,

Minister for Climate Change and the Environment.

GOD SAVE THE QUEEN

SCHEDULE

Land District – Scone; LGA – Tamworth Regional and Upper Hunter

County Hawes, Parishes Campbell, Parkes and Schofield, about 3710 hectares, being Lot 4, DP 753709, Lot 39, DP 753712 and Lot 83, DP 753687 and the bed of Barnard River separating Lot 4, DP 753709 from Lot 39, DP 753712 and Lot 83, DP 753687; including Crown Public Road, excluding Council Public Road within Lot 4, DP 753709. NPWS/08/11364.

NATIONAL PARKS AND WILDLIFE ACT 1974

Notice of Reservation of a National Park

I, Professor Marie Bashir, AC, CVO, Governor of the State of New South Wales, with the advice of the Executive Council, reserve the lands described in the Schedule below, as part of the National Parks, under the provisions of section 30A (1) of the National Parks and Wildlife Act 1974.

Signed and sealed at Sydney this 24th day of February 2010.

MARIE BASHIR, Governor,

By Her Excellency's Command,

FRANK SARTOR,

Minister for Climate Change and the Environment.

GOD SAVE THE QUEEN

SCHEDULE

BLUE MOUNTAINS NATIONAL PARK

Land District - Picton; LGA - Wollondilly

County Westmorland, Parish Jooriland, about 844 hectares, being Lots 14, 15, 22, 62, 63, 91, 98, 99, 100 and 101, DP 757057, including the Crown Public Roads within Lots 15, 62, 63, 99, 100 and 101, DP 757057, New Yards Creek separating Lots 99 and 100, DP 757057 from Blue Mountains National Park and Lots 99 and 101, DP 757057 from Lot 15, DP 757057, excluding the Crown Public Road on the eastern side of Lots 98 and 99, DP 757057. NPWS/03/06788.

NATTAI NATIONAL PARK

Land District - Moss Vale; LGA - Wingecarribee

County Camden, Parish Bullio and Wanganderry, about 666 hectares, being Lot 45, DP 751256 and Lots 7, 9, 10, 32, 40 and 88, DP 751293, including the Crown Public Road separating Lot 32, DP 751293 from Lot 10, DP 751293 and Lot 7, DP 751293 from Lot 9 and 10, DP 751293, excluding the Crown Public Road within Lot 45, DP 751256 and Lot 88, DP 751293. NPWS/03/06788.

NATIONAL PARKS AND WILDLIFE ACT 1974

Notice of Reservation of a National Park

I, Professor Marie Bashir, AC, CVO, Governor of the State of New South Wales, with the advice of the Executive Council, reserve the lands described in the Schedule below, as part of Monga National Park, under the provisions of section 30A (1) of the National Parks and Wildlife Act 1974.

Signed and sealed at Sydney this 24th day of February 2010.

MARIE BASHIR, Governor,

By Her Excellency's Command,

FRANK SARTOR.

Minister for Climate Change and the Environment.

GOD SAVE THE QUEEN

SCHEDULE

Land District - Braidwood; LGA - Palerang

County St Vincent, Parish Monga, 612.3 hectares, being Lots 55 and 56, DP 755948, excluding Crown Public Road within Lot 55, DP 755948. NPWS/08/16886.

NATIONAL PARKS AND WILDLIFE ACT 1974

Notice of Reservation of a National Park

I, Professor Marie Bashir, AC, CVO, Governor of the State of New South Wales, with the advice of the Executive Council, reserve the lands described in the Schedule below, as part of Nattai National Park, under the provisions of section 30A (1) of the National Parks and Wildlife Act 1974.

Signed and sealed at Sydney this 24th day of February 2010.

MARIE BASHIR, Governor,

By Her Excellency's Command,

FRANK SARTOR,

Minister for Climate Change and the Environment.

GOD SAVE THE QUEEN

SCHEDULE

Land District - Picton; LGA - Wollondilly

County Camden, Parish Nattai, about 472 hectares, being Lots 42, 157, 158, 159, 165 and 166, DP 751285, including the Crown Public Roads within Lots 157, 158, 159, 165 and 166. NPWS/07/19459.

NATIONAL PARKS AND WILDLIFE ACT 1974

REVOCATION OF PROCLAMATION

I, Professor MARIE BASHIR, A.C., C.V.O, Governor of the State of New South Wales, with the advice of the Executive Council and in pursuance of the powers vested in me under Section 68 of the National Parks and Wildlife Act 1974, with the consent of every owner and occupier do, on the recommendation of the Director-General of the Department of Environment, Climate Change and Water, by this my

Proclamation revoke the lands described as Tawarri Wildlife Refuge and notified in *Government Gazette* No. 116 of 3 September 1982.

Signed and sealed at Sydney this 10th day of February 2010.

MARIE BASHIR, Governor

By Her Excellency's Command,

FRANK SARTOR, Minister for Climate Change and the Environment GOD SAVE THE QUEEN!

Description

Land District - Braidwood; Council - Palerang

County of Murray, Parish of Mulloon, about 388 hectares, being Lots 25, 26, 32 & 106, DP 754897 inclusive of reserved roads. DECC 02/02120.

NATIONAL PARKS AND WILDLIFE ACT 1974

PROCLAMATION

I, Professor MARIE BASHIR, A.C., C.V.O, Governor of the State of New South Wales, with the advice of the Executive Council and in pursuance of the powers vested in me under Section 68 of the National Parks and Wildlife Act 1974, with the consent of every owner and occupier do, on the recommendation of the Director-General of the Department of Environment and Climate Change, by this my Proclamation declare the lands described hereunder to be a wildlife refuge for the purposes of the abovementioned Act.

To be known as "Punu KurunpaWildlife Refuge"

Signed and sealed at Sydney this 24th day of February 2010.

MARIE BASHIR, Governor

By Her Excellency's Command,

FRANK SARTOR, Minister for Climate Change and the Environment GOD SAVE THE QUEEN!

Description

Land District - Bega; Council - Bega Valley

County of Auckland, Parish of Bronte, 36.63 hectares, being Lots 58 and 107, DP 750198. DECC FIL09/4798.

NATIONAL PARKS AND WILDLIFE ACT 1974

Ben Boyd National Park and Bellbird Creek Nature Reserve

Draft Plan of Management

A DRAFT plan of management for Ben Boyd National Park and Bellbird Creek Nature Reserve has been prepared and is available free of charge from the NPWS office at the corner of Merimbula and Sapphire Coast Drive, Merimbula (02 6495 5001). The plan is also on the NPWS website: www.environment.nsw.gov.au/parkmanagement/ParkManagementPlans.htm.

Submissions on the Ben Boyd National Park and Bellbird Creek Nature Reserve plan must be received by The Planning Officer (Ben Boyd National Park and Bellbird Creek Nature Reserve), NPWS, PO Box 656, Merimbula NSW 2548. The closing date for submissions on the plan is 10 June 2010.

All submissions received by NPWS are a matter of public record and are available for inspection upon request. Your comments may contain information that is defined as "personal information" under the NSW Privacy and Personal Information Protection Act 1998. The submission of personal information with your comments is voluntary.

POISONS AND THERAPEUTIC GOODS ACT 1966

Order Under Clause 175 (1), Poisons and Therapeutic Goods Regulation 2008

Withdrawal of Drug Authority

IN accordance with the provisions of clause 175 (1) of the Poisons and Therapeutic Goods Regulation 2008 an order has been made on Glenda Mary O'BRIEN (RN0788750:RM0788750), 2 Francine Court, Yoogali NSW 2680, prohibiting her until further notice, as a nurse from having possession of and supplying drugs of addiction as authorised by clauses 101 and 103 of the Regulation.

This order is to take effect on and from 10 March 2010.

Department of Health, New South Wales Sydney, 4 March 2010.

Professor DEBORA PICONE, A.M., Director-General

POISONS AND THERAPEUTIC GOODS ACT 1966

Order Under Clause 175 (1), Poisons and Therapeutic Goods Regulation 2008

Withdrawal of Drug Authority

IN accordance with the provisions of clause 175 (1) of the Poisons and Therapeutic Goods Regulation 2008 an order has been made on Catherine Elizabeth WILLIAMSON, RN1267205, of 91C Church Street, St Peters 2044 prohibiting her, until further notice, as a nurse from having possession of and supplying drugs of addiction as authorised by clauses 101 and 103 of the Regulation.

This order is to take effect on and from 12 March 2010.

Department of Health, New South Wales Sydney, 5 March 2010.

Professor DEBORA PICONE, A.M., Director-General

TRANSPORT ADMINISTRATION ACT 1988 No. 109

ERRATUM

THE notice published in the *New South Wales Government Gazette* of 26 February 2010 on page 1039 under the above heading contained an error. In the second paragraph the kilometres read 330.301 this should have been 330.103

Legal Profession Admission Board 1. Ceremony 2. Applicant	Admission as a Lawyer by a person who has not previously been admitted in Australia, New Zealand or elsewhere Scheduled admission ceremony preferred:		
	GIVEN NAME(S)	DATE OF BIRTH	
	ADDRESS		
	HOME TELEPHONE NUMBER WORK TEL	EPHONE NUMBER	
	MOBILE NUMBER FACSII	MILE NUMBER	
	EMAIL ADDRESS		
3. Academic Requirements	(a) I have completed the Board's examinations. My studen number is *(b) I have a law degree from a university in New South Wa in the Second Schedule as follows. University Degree	strike out each of (a), (b), (c) and (d)	
	*I attach an original academic transcript showing completion of requirements for the degree. *(c) I have a law degree from a university in another Austra territory as follows:		
	*I attach an original academic transcript showing completion of requirements for the degree, and a Dean's certificate in the pre		
	(d) I have been exempted by the Board from further studie basis of studies completed elsewhere. I attach a copy of from the Board confirming the exemption.	es on the	

Name of Applicant

4. Practical Fraining Requirements	Schedule as follows:	Complete or strike out each of (a), (b) and (c) as necessary.
	*I attach an original official certificate/letter/transcript showing completion of the requirements of the course.	
	(b) I have completed a course of practical training or articles which is recognised in another Australian state as providing sufficient practical training for admission by the Supreme Court of that state as a lawyer. I attach an original certificate showing completion of the course, and evidence that the requirements of the course include evidence of the attainment of competencies in the areas set out in the Sixth Schedule.	
	(c) I have attained the age of 30 years and have completed seven years service as a New South Wales government employee performing legal services or 15 years service in courts administration in New South Wales and have been exempted by the Board from practical training in some or all of the competencies set out in rule 98(3). I attach a copy of a letter from the Board granting exemptions, and evidence of having completed approved coursework and examinations in Ethics and Professional Responsibility, Trust and Office Accounting, and those competencies from which I have not been exempted.	
i. English .anguage Proficiency Requirements	(a) I declare that I have undertaken the final two years of my secondary education and the study for the academic qualification in law on which I roly for admission in a country where English is the native or	Complete or strike out each of (a) and (b) as necessary.
	Where did you complete your secondary education?	
	Institution:	
	Dates from	
	ii. Tertiary Education	
	Where did you complete your tertiary education?	
	Institution:	
	Country:	
	Signature:	

Name of Applicant

		(b)	aggregate s which is no Test Repor	pleted the IELTS (academiscore of 8 or more as indicamore than 2 years old. I at t Form (TRF) dated: Section minimum score 7 listening 7 reading 8 writing 7.5 speaking	ated in the table b	elow	
	eclarations - bility matters	* Place y	our signatur	following declarations care in the box if the declaration to show that the dec	EITHER on is true,	olicable (do no	ot
			Declarati	ions		Individually sig OR strike out th	
6.1	I have not previously jurisidiction in Austra			used admission as a lawye ntry.	er in any		
6.2	suffered anything like	ely to refle y matter	ect adversely	and character and I have r y on my good fame and ch nce that might affect my su	aracter, and		
6.3	I am not and never h	ave been	n an insolver	nt under administration.			
6.4 Note:	for offences) provide or the acceptance of 2. Clause 11 of the	Legal Proes that ref f a guilty Criminal I	ofession Act of ference to a plea, whether Records Reg	e in Australia or in a 2004 (References to conviction includes a findirer or not a conviction is recupulation 2004 provides apposes of convictions being sp	ng of guilt, orded. licants for		
6.5		at country		a foreign country when no in contravention of any cor			

Name of Applicant	

	Declarations (Continued)	Individually sign each box OR strike out the declaration
6.6	I am not and never have been the subject of an unresolved investigation, a charge, an order or a complaint under the <i>Legal Profession Act 2004</i> , a corresponding previous Act, a corresponding Australian law or a corresponding foreign law.	
6.7	I am not the subject of current disciplinary action, however expressed, in another profession or occupation in Australia or a foreign country and I have not been the subject of disciplinary action, however expressed, relating to another profession or occupation that involved an adverse finding.	
6.8	I am not and have never been the subject of disciplinary action in a tertiary education institution in Australia or in a foreign country that involved an adverse finding.	
6.9	I have never contravened a law about trust money or trust accounts in Australia or in a foreign country.	
6.10	I am not and never have been subject to an order under the <i>Legal Profession Act</i> 2004, a law of the Commonwealth or a corresponding law disqualifying me from being employed by an Australian legal practitioner or from managing an incorporated legal practice.	
6.11	I do not suffer from any infirmity, injury, mental or physical illness, impairment or disability which makes me unable to carry out the inherent requirements of practice as an Australian legal practitioner.	

Disclosure

If you have not signed one of the above declarations, you must sign 6.12 and attach the relevant disclosure(s) or if 6.12 does not apply strike a line through it.	Sign or strike out the declaration
6.12 I attach signed and dated disclosure(s) setting out full details of the circumstances associated with any of the above declarations which I have not signed.	

Authorisation

All Applicants are required to sign 6.13		Sign only
6.13	I authorise the Board to obtain from any relevant institution at which I have pursued anycourse of study or training, such documents as the Board considers necessary for the purpose of its determination of whether I am a fit and proper person to be admitted as a Lawyer.	

Signature

	Sign and Date
The above information and declarations I have given in this form are true and complete.	
	//

Legal Profession Admission Board	Admission as a Lawyer by a person who has not previously been admitted in Australia or New Zealand but who has been admitted elsewhere		The contents of this application may be disclosed to law admitting authorities and law regulatory bodies.	
1. Ceremony	Scheduled admission ceremony pre-	ferred		Insert date.
2. Applicant	SURNAME	·	TITLE	
	GIVEN NAMES	DA	TE OF BIRTH	
	ADDF	RESS		
	HOME TELEPHONE NUMBER	WORK TELEPHONE	NUMBER	
	MOBILE NUMBER	FACSIMILE NUI	MBER	
	EMAIL ADDRESS			
3. Jurisdiction(s) of Admission	I have previously been admitted as a lawyer in the following jurisdiction(s).			
	I attach an original certificate not mo admitting authority in each jurisdictio showing the date of my admission a standing in that jurisdiction.	n in which I have beer	admitted,	
4. Academic	(a) I have completed the Board's	examinations. My stu	dent-at-law	Complete or strike out each of
Requirements	number is			(a), (b), (c) and (d) as necessary.
	(b) I have a law degree from a un in the Second Schedule as fol		Nales listed	
	UNIVERSITY	DEGREE	YEAR	
	I attach an original academic trequirements for the degree.	ranscript showing com	pletion of the	

Nar	ne of A	Applicant	
	(c)	I have a law degree from a university in another Australian state	
		or territory as follows. UNIVERSITY DEGREE YEAR	
		I attach an original academic transcript showing completion of the requirements for the degree, and a Dean's certificate in the prescribed form.	
	(d)	I have been exempted by the Board from further studies on the basis of studies completed elsewhere. I attach a copy of a letter from the Board confirming the exemption.	
5. Practical Training Requirements	(a)	I have completed a course of practical training listed in the Fourth Schedule as follows. INSTITUTION COURSE YEAR I attach an original certificate showing completion of all the requirements of the course.	Complete or strike out each of (a), (b) and (c) as necessary
	(b)	I have completed a course of practical training or articles which is recognized in another Australian state or territory as providing sufficient practical training for admission by the Supreme Court of that state or territory as a lawyer. I attach an original certificate showing completion of the course, and evidence that the requirements of the course include evidence of the attainment of competencies in the areas set out in the Sixth Schedule.	
	(c)	I have been admitted as a lawyer in a foreign jurisdiction and have been exempted by the Board from practical training in some or all of the competencies set out in rule 98(3). I attach a copy of a letter from the Board granting exemptions, and evidence of having completed approved coursework and examinations in Ethics and Professional Responsibility, Trust and Office Accounting, and those competencies from which I have not been exempted.	

Name of Applicant	
••	

6.	English Language
	Proficiency
	Requirements

Applicable from 1 July 2008

a) I declare that I have undertaken the final two years of my secondary education and the study for the academic qualification in law on which I rely for admission in a country where English is the native or first language and that I have lived in that country or countries for the duration of those studies. I provide details of the institution, country and dates attended where I undertook my secondary and tertiary education: Complete or strike out each of (a) and (b) as necessary

educatio	n:
i.	Secondary Education
Where did you c	omplete your secondary education
Institution	
Country	
Dates: from	/ to//
ii.	Tertiary Education
Where did you c	omplete your tertiary education
Institution	
Country	
Dates: from	/ to//
Signature	
aggrega which is	ompleted the IELTS (academic) test achieving an te score of 8 or more as indicated in the table below no more than 2 years old. I attach the original IELTS port Form (TRF) dated//

IELTS
(Academic)

Overall Section minimum score

8 7 listening
7 reading
8 writing

7.5 speaking

Name of Applicant	

_	eclarations – ability matters	Consider each of the following declarations carefully and:		
Juite	ibility matters	EITHER		
		Place your signature in the box if the declaration	n is true,	
		OR		
		 Strike out the declaration to show that the declaration to show the show the show the show that the show that the show that the show that the show the show that the show that the show that the show the show the show the show the show that the show t	aration is not applicable	
		Declarations	Individually sign each box OR strike out the declaration	
7.1.	I have not previously beer or in a foreign country.	n refused admission as a lawyer in any jurisdiction in Australia		
7.2	suffered anything likely to	en of good fame and character and I have not done or reflect adversely on my good fame and character, and I am r circumstance that might affect my suitability to be admitted		
7.3	I am not and never have b	peen an insolvent under administration.		
7.4	I have never been convict	ed of an offence in Australia or in a foreign country.		
Note:				
provid	1.Section 11 of the <i>Legal Profession Act 2004</i> (References to convictions for offences) provides that reference to a conviction includes a finding of guilt, or the acceptance of a guilty plea, whether or not a conviction is recorded.			
	use 11 of the <i>Criminal Red</i> ded from consequences of	cords Regulation 2004 provides applicants for admission are convictions being spent.		
7.5	contravention of any cond	egal practice in Australia when not admitted or in lition of admission, or when not holding a practising certificate ontravention of any condition of a certificate or whilst a ended.		
7.6		v in a foreign country when not permitted by or under a law of contravention of any condition of permission to practise.		
7.7	charge or order under the	been subject to an unresolved complaint, investigation, Legal Profession Act 2004, a corresponding previous Act, a law or a corresponding foreign law.		
7.8	profession or occupation i	rrent disciplinary action, however expressed, in another n Australia or a foreign country and I have not been the on, however expressed, relating to another profession or an adverse finding.		
7.9	My name has never been	removed from a local roll, an interstate roll or a foreign roll.		
7.10	I have never had a right to or in a foreign country.	engage in legal practice suspended or cancelled in Australia		
7.11	I have never contravened foreign country.	a law about trust money or trust accounts in Australia or in a		

7.12	No supervisor, manager or receiver has ever been appointed in repractice in which I have been engaged.		
	Name of Applicant		

	Declarations (continued)	Individually sign each box OR strike out the declaration
7.13	I am not and never have been subject to an order under the <i>Legal Profession Act 2004</i> , a law of the Commonwealth or a corresponding law disqualifying me from being employed by or a partner of an Australian legal practitioner or from managing an incorporated legal practice.	
7.14	I do not suffer from any infirmity, injury, mental or physical illness, impairment or disability which makes me unable to carry out the inherent requirements of practice as an Australian legal practitioner.	

Disclosure

If you have not signed one of the above declarations, you must sign 7.15 and attach the relevant disclosure(s) or if 7.15 does not apply strike a line through it.	Sign or strike out the declaration
7.15 I attach signed and dated disclosure(s) setting out full details of circumstances associated with any of the above declarations which I have not signed.	

Authorisation

All a	pplicants are required to sign 7.16	Sign only
7.16	I authorise the Board to obtain from any relevant institution at which I have pursued any course of study or training, such documents as the Board considers necessary for the purpose of its determination of whether I am a fit and proper person to be admitted as a Lawyer.	

Signature

	Sign and date
The above information and declarations I have given in this form are true and complete	
	/

Legal Profession Admission Board					Form 12 Rule 99(5)	The contents of this application may be disclosed to law admitting authorities and law regulatory bodies.		
1. Applicant			SI	JRNAME			TITLE	
						1		
			GIVEN	NAMES		DA	TE OF BIRTH	
				ADDR	ESS			
				ADDR	E33			
	НС	OME TELEPHO	ONE NUN	/IBER	WORK TELEPH	ONE	NUMBER	
		MOBILE N	IIIMRER		FACSIMILE	NII IN	IRER	
		WODILL	TOMBLIX		TAGGIWILL	1401	IDEN	
				EMAIL AD	DRESS			
2. Admission in					: N		0	
New South Wales	I was a	dmitted as	a		Wa		South	
vvales	on My name was struck from the roll on							
] by or	dar af tha				
			J ,	der of the				
3. Admission in Jurisdiction(s)	1 1 1 1 1 1 1 1 1 1 1 1 1 1 1 1 1 1 1				g			
outside New								
South Wales								
4. Attachments	Lattach	the following	na docu	ments			<u>.</u>	
4. AttachmentsA. A statement marked "A" setting out:								
	 the matters and circumstances which led to my name being struck from the roll of lawyers; my views as to those circumstances and the decision to strike my name from the roll; 							
	 the events which have tended to re-establish my good fame and character; 					my good		

NAME OF APPLICANT

- my law-related experience since my name was struck from the roll;
- other matters which I believe are relevant to this application.
- B. A transcript of the proceedings which led to my name being struck from the roll of lawyers, marked "B".
- C. Certificates of character, marked "C1", "C2", "C3" etc. You may use form 3 or 3A as a guide, or alternatively references may be provided in the form of a letter.
- D. Original certificates not more than 35 days old from the admitting authorities in each jurisdiction outside New South Wales in which I have been admitted, showing the date of my admission and my professional standing in that jurisdiction, marked "D1", "D2", "D3" etc.
- E. Other documents relevant to my application, marked "E1", "E2", "E3" etc.

Please note: There is no specific requirement as to the number of attachments necessary.

5. Declarations

Consider each of the following declarations carefully and in the vacant box adjacent to each **EITHER**

Place your signature to make the adjacent declaration,

OR

Place an 'X' to show that you do not make the adjacent declaration

	Declarations	Individually sign or mark with an "X" every box hereunder
5.1	I have not previously been admitted or refused admission as a lawyer in any other jurisdiction in Australia or in a foreign country except to the extent that I have disclosed in 4D above.	
5.2	I am not and never have been an insolvent under administration.	
5.3	I have never been convicted of an offence in Australia or in a foreign country.	
Note:		
offend	etion 11 of the <i>Legal Profession Act 2004</i> (References to convictions for ces) provides that reference to a conviction includes a finding of guilt, or the otance of a guilty plea, whether or not a conviction is recorded.	
	nuse 11 of the <i>Criminal Records Regulation 2004</i> provides applicants for ession are excluded from consequences of convictions being spent.	
5.4	I have never engaged in legal practice in Australia when not admitted or in contravention of any condition of admission, or when not holding a practising certificate as required by law or in contravention of any condition of a certificate or whilst a certificate has been suspended.	
5.5	I have never practised law in a foreign country when not permitted by or under a law of that country to do so or in contravention of any condition of permission to practise.	

NAME OF APPLICANT

5.6	I am not the subject of current disciplinary action, however expressed, in another profession or occupation in Australia or a foreign country and I have not been the subject of disciplinary action, however expressed, relating to another profession or occupation that involved an adverse finding.	
5.7	My name has never been removed from an interstate roll or a foreign roll.	
5.8	My right to engage in legal practice has never been suspended or cancelled in another state or in a foreign country.	
5.9	I have never contravened a law about trust money or trust accounts in Australia or in a foreign country.	
5.10	No supervisor, manager or receiver has ever been appointed in relation to any legal practice in which I have been engaged.	
5.11	I do not suffer from any infirmity, injury, mental or physical illness, impairment or disability which makes me unable to carry out the inherent requirements of practice as an Australian legal practitioner.	
5.12	I am not aware of any matter or circumstance, other than the matters and circumstances which led to my name being struck from the roll of lawyers, that might affect my suitability to be re-admitted as a lawyer.	
5.13	I attach a disclosure setting out full details of matters and circumstances which, in addition to those which led to my name being struck from the roll of lawyers, might adversely affect an assessment of my good fame and character or my suitability to be re-admitted as a lawyer.	

Disclosure

If you have not signed one of the above declarations, you must sign 5.14 and attach the relevant disclosure(s) or if 5.14 does not apply strike a line through it.	Sign or strike out the declaration
5.14 I attach signed and dated disclosure(s) setting out full details of circumstances associated with any of the above declarations which I have not signed.	

Authorisation

١	All applicants are required to sign 5.15	Sign only
	5.15 I authorise the Board to obtain from any relevant institution at which I have pursued any course of study or training, such documents as the Board considers necessary for the purpose of its determination of whether I am a fit and proper person to be admitted as a Lawyer.	

Signature

	Sign and date
The above information and declarations I have given in this form are true and complete.	11

CONTAMINATED LAND MANAGEMENT ACT 1997

Section 11

Declaration of significantly contaminated land Declaration Number 20091112; Area Number 3160

THE Environment Protection Authority (EPA) declares the following land to be significantly contaminated land under the Contaminated Land Management Act 1997 (the Act):

1. Land to which this declaration applies (the site)

Lot 122 in DP 876790, located at the northern end of Martin Street, Coramba NSW, in the local government area of Coffs Harbour, and the section of Martin Street adjoining Lot 122 in DP 876790, as shown in the attached plan.

2. Nature of contamination affecting the site:

The EPA has found that groundwater at the site is contaminated with fuel containing the following substances:

Petroleum hydrocarbons including benzene and toluene.

3. Nature of harm that the contaminants may cause:

The EPA has considered the matters in section 12 of the Act and has determined that contamination at the site is significant enough to warrant regulation under the Act for the following reasons:

- 1. Groundwater at the site is contaminated with petroleum hydrocarbons at concentrations exceeding ANZECC guidelines for the protection of aquatic ecosystems;
- 2. Contaminated groundwater is migrating into the Orara River and precluding beneficial use of the river; and
- 3. Contaminated groundwater may continue to migrate into the Orara River.

4. Further action under the Act

The making of this declaration does not prevent the carrying out of a voluntary management of the site and any person may submit a voluntary management proposal for the site to the EPA. If the proposal satisfies the requirements of section 17 of the Act the EPA may agree not to issue a management order to the person or persons bringing the proposal.

Submissions invited

The public may make written submissions to the EPA on:

Whether the EPA should issue a management order in relation to the site; or

Any other matter concerning the site.

Submissions should be made in writing to:

Manager Contaminated Sites
Department of Environment, Climate Change and Water
PO Box A290
Sydney South NSW 1232
or faxed to 02 9995 5930
by not later than 25 March 2010.

NIALL JOHNSTON Manager Contaminated Sites Environment Protection and Regulation

Date: 5 March 2010

NOTE:

Management order may follow

If management of the site or part of the site is required, the EPA may issue a management order under section 14 of the Act.

Variation/Revocation

This declaration may be amended or repealed. It remains in force until it is otherwise amended or repealed. The subsequent declaration must state the reasons for the amendment or repeal (section 44 of the Act).

Information recorded by the EPA

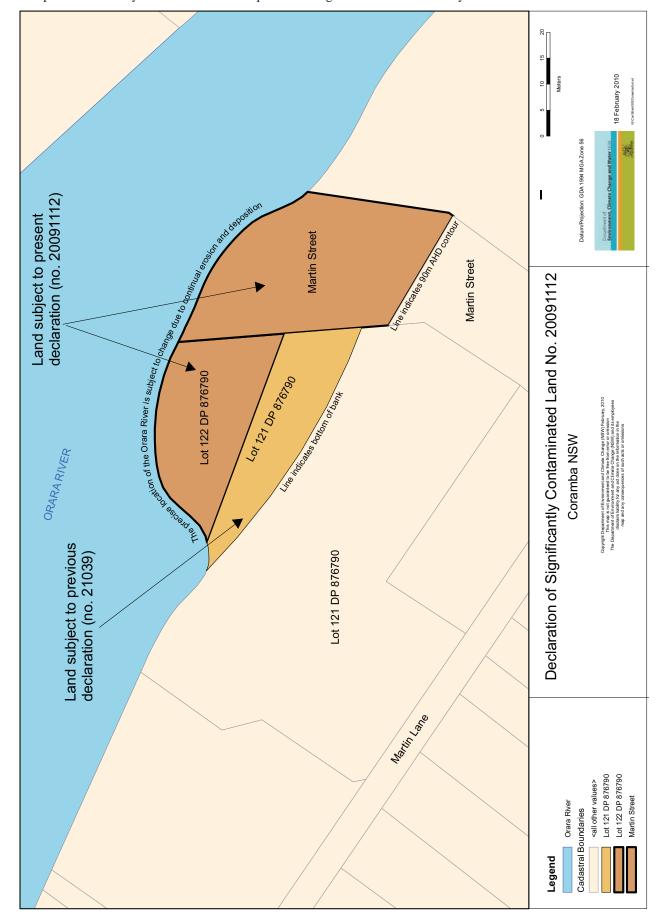
Section 58 of the Act requires the EPA to maintain a public record. A copy of this significantly contaminated land declaration will be included in the public record.

Information recorded by councils

Section 59 of the Act requires the EPA to give a copy of this declaration to the relevant local council. The council is then required to note on its planning certificate issued pursuant to section 149 (2) of the Environmental Planning and Assessment Act that the land is declared significantly contaminated land. The EPA is required to notify council as soon as practicable when the declaration is no longer in force and the notation on the section 149 (2) certificate is no longer required.

Relationship to other regulatory instrument

This declaration does not affect the provisions of any relevant environmental planning instruments which apply to the land or provisions of any other environmental protection legislation administered by the EPA.



PRIVATE ADVERTISEMENTS

COUNCIL NOTICES

CANTERBURY CITY COUNCIL

Erratum

Roads Act 1993, Section 10

THE notice published in the *Government Gazette* dated 26 February 2010, folio 1107, under Canterbury City Council contained an error in schedule 1 item 1.

Lot 152, Deposited Plan 6868 should read Lot 152, Deposited Plan 456868.

Lot 152, Deposited Plan 6868 is not vested in the Council pursuant to the provisions of section 50, Local Government Act 1993.

The Council of the City Canterbury gives notice that the land referred to in the attached schedule is vested in Council pursuant to the provisions of section 50 Local Government Act 1993.

SCHEDULE 1

1 Lot 152, Deposited Plan 456868. Local Government Area: Canterbury

Parish: St George County: Cumberland

[5131]

CLARENCE VALLEY COUNCIL

Roads Act 1993

Dedication of Land as Public Road

NOTICE is hereby given that pursuant to section 10 of the Roads Act 1993 the Clarence Valley Council dedicates the lands described in Schedule 1 hereunder as public road. Dated 4 March 2010. STUART McPHERSON, General Manager, Clarence Valley Council, Locked Bag 23, Grafton NSW 2460.

SCHEDULE 1

Land shown as intended to be dedicated to the public being Lots 1, 2, 3 and 4 in Deposited Plan 1008875, situated on Ewingar Road in the locality of Ewingar in the Parish of Ewingar, County of Drake. [5132]

CESSNOCK CITY COUNCIL

Roads Act 1993, Section 162 Roads Regulation 2008

Renaming of Public Roads

NOTICE is hereby given that Cessnock City Council, in pursuance of section 162 of the Roads Act 1993 and the Roads Regulation 2008 has renamed the road described hereunder:

Description Name
Dangar Road, Pokolbin Grady Road

BERNIE MORTOMORE, General Manager, Cessnock City Council, Administration Centre, 62-78 Vincent Street, Cessnock NSW 2325. [5133]

CESSNOCK CITY COUNCIL

Roads Act 1993 Section 162 Roads Regulation 2008

Naming of Public Roads

NOTICE is hereby given that Cessnock City Council, in pursuance of section 162 of the Roads Act 1993 and the Roads Regulation 2008 has named the road described hereunder:

Description Name

Off Frame Drive, Sawyers Findley Lane

Gully

BERNIE MORTOMORE, General Manager, Cessnock City Council, Administration Centre, 62-78 Vincent Street, Cessnock NSW 2325. [5134]

CESSNOCK CITY COUNCIL

Roads Act 1993 Section 162 Roads Regulation 2008

Renaming of Public Roads

NOTICE is hereby given that Cessnock City Council, in pursuance of section 162 of the Roads Act 1993 and the Roads Regulation 2008 has renamed the road described hereunder:

Description Name

Road north of Chapman Street known as Regent Court, Cessnock Convent Close

BERNIE MORTOMORE, General Manager, Cessnock City Council, Administration Centre, 62-78 Vincent Street, Cessnock NSW 2325. [5135]

COFFS HARBOUR CITY COUNCIL

Naming of Roads

NOTICE is hereby given that Coffs Harbour City Council, in pursuance of section 162 of the Roads Act 1993, has named roads as follows:

Location

New name

New roads off Graham Drive, Sandy Beach

- Seacrest Boulevard
- Oceanic DriveZenith Avenue
- Crest Place
- Pearl Place
- Seashore Place

STEPHEN SAWTELL, General Manager, Coffs Harbour City Council, Locked Bag 155, Coffs Harbour NSW 2450.

[5136]

GRIFFITH CITY COUNCIL

Local Government Act 1993

Land Acquisition (Just Terms Compensation) Act 1991

Notice of Compulsory Acquisition of Land

GRIFFITH CITY COUNCIL declares with the approval of Her Excellency the Governor that the land described in the Schedule below, excluding any mines or deposits of minerals in the land, is acquired by compulsory process in accordance with the provisions of the Land Acquisition (Just Terms Compensation) Act 1991 for a cemetery and crematorium.

Dated at Griffith this eighth day of December 2009. P. F. BROOKS, General Manager, PO Box 485, Griffith NSW 2680.

SCHEDULE

Lot 2, DP 1141418

[5137]

GRIFFITH CITY COUNCIL

Roads Act 1993

Land Acquisition (Just Terms Compensation) Act 1991

Notice of Compulsory Acquisition of Land

GRIFFITH CITY COUNCIL declares with the approval of Her Excellency the Governor that the land described in the Schedule below, excluding any mines or deposits of minerals in the land, is acquired by compulsory process in accordance with the provisions of the Land Acquisition (Just Terms Compensation) Act 1991 for road widening.

Dated at Griffith this eighth day of December 2009. P. F. BROOKS, General Manager, PO Box 485, Griffith NSW 2680.

SCHEDULE

Lot 1, DP 1141418

[5138]

HORNSBY SHIRE COUNCIL

Local Government Act 1993

Land Acquisition (Just Terms Compensation) Act 1991

Notice of Compulsory Acquisition of Land

HORNSBY SHIRE COUNCIL declares with the approval of Her Excellency the Lieut. Governor that the land described in the Schedule below, excluding any mines or deposits of minerals in the land, is acquired by compulsory process in accordance with the provisions of the Land Acquisition (Just Terms Compensation) Act 1991 for open space

Dated at Hornsby this 9th day of December 2009. R. BALL, General Manager, Hornsby Shire Council, PO Box 37, Hornsby NSW 1630.

SCHEDULE

Lot 700, DP 1124042

[5139]

HURSTVILLE CITY COUNCIL

Local Government Act 1993

Land Acquisition (Just Terms Compensation) Act 1991

Notice of Compulsory Acquisition of Land

HURSTVILLE CITY COUNCIL declares with the approval of Her Excellency the Governor that the land described in the Schedule below, excluding any mines or deposits of minerals in the land, is acquired by compulsory process in accordance with the provisions of the Land Acquisition (Just Terms Compensation) Act 1991 for a bus interchange.

Dated at Hurstville this 10th day of March 2010. VICTOR LAMPE, General Manager, PO Box 205, Hurstville BC NSW 1481.

SCHEDULE

Lot B1, DP 414310

[5140]

LAKE MACQUARIE CITY COUNCIL

Renaming of Roads

LAKE MACQUARIE CITY COUNCIL advises that in accordance with Section 162.1 of the Roads Act 1993 and Part 2 Division 2 Clause 9 Roads Regulations 2008 it has renamed the following roads

Location New name

Apple Gum Circuit at Murrays Beach Apple Gum Way Gazetted on 15 September 2006 Folio 8071

BRIAN BELL, General Manager, Lake Macquarie City Council, Box 1906 Hunter Region Mail Centre NSW 2310. [5141]

LAKE MACQUARIE CITY COUNCIL

Local Government Act 1993

Land Acquisition (Just Terms Compensation) Act 1991

Notice of Compulsory Acquisition of Land

LAKE MACQUARIE CITY COUNCIL declares, with the approval of Her Excellency the Governor that the land described in the Schedule below, excluding mines and deposits of minerals within the land, is acquired by compulsory process in accordance with the provisions of the Land Acquisition (Just Terms Compensation) Act 1991 for the purpose of consolidation with adjoining Council owned land.

Dated at Lake Macquarie this 10th day of December 2009. BRIAN BELL, General Manager, Lake Macquarie City Council, Box 1906, Hunter Region Mail Centre NSW 2310.

SCHEDULE

Lot 100, DP 1142064

[5142]

ESTATE NOTICES

NOTICE of intended distribution of estate. – Any person having any claim upon the estate of RUTH STEELE HAMILL, late of Lane Cove, in the State of New South Wales, retired, who died on 29 October 2009, must send particulars of the claim to the executor, Ian Hugh Hamill, c.o. Fordham Lawyers, Solicitors, 12 Station Street, West Ryde NSW 2114, within 31 days from publication of this notice. After that time and after six months from the date of death of the deceased the assets of the estate may be conveyed and distributed having regard only to the claims of which at the time of conveyance or distribution the executor has notice. Probate was granted in New South Wales on 26 February 2010. FORDHAM LAWYERS, Solicitors, 12 Station Street, West Ryde NSW 2114 (PO Box 107, West Ryde NSW 1685) (DX 27551, West Ryde), tel.: (02) 9858 1533.

NOTICE of intended distribution of estate. – Any person having any claim upon the estate of JAROSLAV VOMOCIL, late of Tolga, Queensland and Morasice, Czech Republic, retired tobacco farmer, deceased who died on 21 November 1999, must send particulars of the claim to Joanne Margaret Phillips the Administrator at care of Northside Law, Solicitors, 85A Bay Road, Waverton NSW 2060 within 31 days from publication of this notice. After that time, the administrator may distribute the assets of the estate having regard only to the claims of which at the time of distribution she has notice. Letters of Administration were granted in New South Wales on 24 February 2010. NORTHSIDE LAW, 85A Bay Road, Waverton NSW 2060, tel: 9460 4655, fax 9922 7255. [5144]

COMPANY NOTICES

MEMBERS' voluntary winding up. - Corporations Act 2001. – W Goodall Pty Limited (In Liquidation) – Members' Voluntary (ACN 000 561 035). - At an extraordinary general meeting of W Goodall Pty Limited (In Liquidation) -Members' Voluntary, held on 1 March 2010, the company's members resolved to wind up the company voluntarily and to appoint Colin Wilson, Chartered Accountant, of Wilson Porter & Associates, 154 Elizabeth Street, Sydney NSW, as liquidator of the company. After 21 days from today I will begin distributing the company's assets. All creditors who have a claim against the company should give me details of their claims by that date, otherwise I will not recognise their claims when I distribute the assets. COLIN WILSON, Liquidator, Wilson Porter & Associates, Chartered Accountants, Level 2, 154 Elizabeth Street, Sydney NSW 2000.