

Government Gazette

of the State of New South Wales Number 62 Friday, 24 July 2015

The *New South Wales Government Gazette* is the permanent public record of official notices issued by the New South Wales Government. It also contains local council and other notices and private advertisements.

The Gazette is compiled by the Parliamentary Counsel's Office and published on the NSW legislation website (<u>www.legislation.nsw.gov.au</u>) under the authority of the NSW Government. The website contains a permanent archive of past Gazettes.

To submit a notice for gazettal - see Gazette Information.

GOVERNMENT NOTICES Miscellaneous Instruments

AIR TRANSPORT (DEREGULATED ROUTES) ORDER (NO 3) 2015

I, Andrew Constance, the Minister for Transport and Infrastructure, in pursuance of section 4A (1) of the *Air Transport Act 1964*, make the following Order.

Dated, this 17th day of July 2015.

ANDREW CONSTANCE, MP Minister for Transport and Infrastructure

Explanatory note

Under section 4A (1) of the *Air Transport Act 1964* (the Act), the Minister for Transport and Infrastructure may, by order published in the Gazette, declare specified routes to be deregulated routes for the purposes of the Act. Certain routes were declared to be deregulated routes by an Order made under section 4A (1) of the Act and published in the Gazette on 3 July 2015.

The object of this Order is to declare a further route to be a deregulated route, namely the route between Sydney (Kingsford-Smith) Airport and Narrabri. As a consequence, the declaration in the Order published in the Gazette on 3 July 2015 is repealed and re-made in this Order.

1 Name of Order

This Order is the Air Transport (Deregulated Routes) Order (No 3) 2015.

2 Commencement

This Order commences on the date of publication in the NSW Government Gazette and continues in force until revoked.

3 Definitions

In this Order:

the Act means the Air Transport Act 1964.

4 Declaration of deregulated routes

In pursuance of section 4A (1) of the Act, the following routes are declared to be deregulated routes for the purposes of the Act:

- (a) the routes between Sydney (Kingsford-Smith) Airport and each of the following localities, namely, Albury, Armidale, Ballina, Coffs Harbour, Cooma, Dubbo, Griffith, Lismore, Mudgee, Narrabri Orange, Port Macquarie, Tamworth, Wagga Wagga and Williamtown, and
- (b) any routes that do not begin or end at, or pass through, Sydney (Kingsford-Smith) Airport.

5 Repeal

The Order made in pursuance of section 4A (1) of the Act and published in the Gazette on 3 July 2015 is repealed.

Roads and Maritime Notices

ROADS ACT 1993

LAND ACQUISITION (JUST TERMS COMPENSATION) ACT 1991

Notice of Compulsory Acquisition of Land at Beecroft in the Hornsby Shire Council Area

Roads and Maritime Services by its delegate declares, with the approval of His Excellency the Governor, that the land described in schedule 1 and the interest in land described in schedule 2 below are acquired by compulsory process under the provisions of the *Land Acquisition (Just Terms Compensation) Act 1991* for the purposes of the *Roads Act 1993*.

K DURIE

Manager, Compulsory Acquisition & Road Dedication Roads and Maritime Services

Schedule 1

All those pieces or parcels of land situated in the Hornsby Shire Council area, Parish of Field of Mars and County of Cumberland, shown as Lots 101, 102, 103 and 104 Deposited Plan 1207275, being parts of the land in Certificate of Title 10/801176.

The land is said to be in the possession of Pennant Hills Golf Club Limited (registered proprietor) and Westpac Banking Corporation (mortgagee).

Schedule 2

Interest in Land

An easement in gross for rock anchors as described in Memorandum 2139814 recorded at Land and Property Information, over the land situated in the Hornsby Shire Council area, Parish of Field of Mars and County of Cumberland, described below:

Land Burdened

The site designated [F] on Deposited Plan 1207275, and described thereon as "proposed easement for rock anchors variable width" and limited in height and depth as shown on Deposited Plan 1207275, being part of the land in Certificate of Title 10/801176.

The land is said to be in the possession of Pennant Hills Golf Club Limited (registered proprietor) and Westpac Banking Corporation (mortgagee).

(RMS papers SF2015/26570; RO SF2014/76318)

ROADS ACT 1993

Notice of Dedication of Land as Public Road at Aberdeen in the Upper Hunter Shire Council Area

Roads and Maritime Services, by its delegate, dedicates the land described in the schedule below as public road under section 10 of the *Roads Act 1993*.

K DURIE

Manager, Compulsory Acquisition & Road Dedication Roads and Maritime Services

Schedule

All that piece or parcel of land situated in the Upper Hunter Shire Council area, Parish of Strathearn and County of Brisbane, shown as Lot 13 Deposited Plan 1136908.

(RMS Papers: 9/399.112)

Energy Notices

PIPELINES ACT 1967

INSTRUMENT OF GRANT OF VARIATION OF LICENCE

Pipeline Licence 19

I, Anthony Roberts, Minister for Industry, Resources and Energy, by virtue of the powers conferred upon me under section 30 of the *Pipelines Act 1967*, hereby grant to East Australian Pipeline Proprietary Limited, Variation to Pipeline Licence 19 by replacing Schedule 1 of the Licence Conditions as specified with this Instrument.

Signed at Sydney on the 14th day of July, 2015.

The Hon ANTHONY ROBERTS Minister for Industry, Resources and Energy

PIPELINES ACT 1967

INSTRUMENT OF GRANT OF VARIATION TO PIPELINE LICENCE

Browns Creek to Orange Gas Pipeline Pipeline Licence No 22 – Variation No 1

Eastern Australia Pipeline Limited (EAPL), has applied in accordance with the provisions of section 18 of the *Pipelines Act 1967* (hereinafter call "the Act") and *Pipeline Regulation 2005* (hereinafter called "the Regulation") for a Variation to Pipeline Licence No 22.

This application complies with the provisions of the Act and the Regulation and therefore I, Chris Hartcher, MP, Minister for Resources and Energy, do grant variation No 1 to Licence No 22 and include the lands identified as "A" on Deposited Plan DP 1180238 including associated instruments, lodged and registered at the Sydney Office of NSW Land and Property Information, within the Licence Area.

Signed at Sydney this twenty-second day of August 2013.

CHRIS HARTCHER, MP Minister for Resources and Energy

PIPELINES ACT 1967

ERRATUM

NOTIFICATION OF VESTING OF EASEMENT

Browns Creek to Orange Pipeline Licence No 22 – Variation No 1

The Notice titled Section 21 – Notice of Vesting of Easements for a Licenced Pipeline, Pipeline Licence 22, Variation 1 published in the *NSW Government Gazette* of 20 September 2013, folio 4146, had been published without any apparent approval by the Minister for Resources and Energy, at the time, Chris Hartcher, MP.

Accordingly, the Notice has been amended and approved as follows:

I, Anthony Roberts, MP, Minister for Resources and Energy, pursuant to the provisions of section 21 of the *Pipelines Act 1967*, hereby declare that the easement over the additional lands included in the Licence Area consequent to the grant of Variation No 1 to Pipeline Licence No 22, as described

in Schedule 1 hereto, is vested in East Australian Pipeline Pty Limited (ABN 33 064 629 009) for the purposes of and incidental to the construction and operation of a pipeline subject to the restrictions as to user set out in Schedule 2 hereto.

Dated this sixteenth day of October 2014

ANTHONY ROBERTS, MP Minister for Resources and Energy

Schedule 1

Additional Land Affected by Easement for Pipeline

All those additional pieces or parcels of land described in the following Deposited Plan and accompanying instruments under section 20 of the *Pipelines Act 1967* lodged and registered with Land & Property Information.

Deposited Plan Number	Instrument Item Number	
DP 1180238	(A)	

Schedule 2

Restrictions as to User

Without affecting the generality of any requirement imposed by the *Pipelines Act 1967* or regulations thereunder, the owner or occupier of land over which there is an easement for pipeline must not within the easement, except with the prior consent in writing of the person in whom the easement is vested:

- (a) Excavate (including blasting), drill or dig.
- (b) Erect, place or permit to be erected or placed any building, structure (including fence posts), plant, apparatus or equipment, earthworks, utility services or other improvements whether permanent or temporary on, over or under the land.
- (c) Alter or disturb existing levels, contours or gradients.
- (d) Plant or cultivate any tree within 3 metres of the pipeline or any apparatus or works.
- (e) Place on or use any part of the land for the transport, carriage or support of any heavy object, vehicle or implement, which could in any way cause or be likely to cause damage to the pipeline.

Undertake any other activity that represents a danger to the pipeline or is a danger to the operation of the pipeline or its apparatus or works including signs, vent pipes and cathodic protection systems including anode beds and electrolysis test points

PIPELINES ACT 1967

NOTIFICATION OF EXTINGUISHMENT OF EASEMENT

> Browns Creek to Orange Pipeline Licence No 22 – Variation No 1

I, Anthony Roberts, MP, Minister for Resources and Energy, pursuant to the provisions of section 21A of the *Pipelines Act 1967*, hereby declare that the easement over land excluded from the Licence Area consequent to the surrender of portion of grant of Pipeline Licence No 22, and as described in

Schedule 1 hereto, is extinguished and such restrictions as to user as may be applied, cease to have effect.

Dated this sixteenth day of October 2014

ANTHONY ROBERTS, MP Minister for Resources and Energy

Schedule 1

Land to be Excluded

All those pieces of land described in the following Deposited Plan and accompanying instruments under section 20 of the *Pipelines Act 1967* lodged and registered with Land & Property Information.

Deposited Plan Number	Instrument Item Number
DP 1192171	(B)

PIPELINES ACT 1967

INSTRUMENT OF CONSENT FOR THE SURRENDER OF PORTION OF A PIPELINE LICENCE

Browns Creek to Orange Pipeline Licence No 22 – Variation No 1

East Australian Pipeline Pty Limited (ABN 33 064 629 009), having its registered office at HSBC Building, Level 17, 580 George Street, Sydney NSW 2000, has applied in accordance with the provisions of section 31 of the *Pipelines Act 1967* (herein called "the Act") and *Pipelines Regulation* 2013 (herein called "the Regulation") for consent to surrender a portion of Pipeline Licence No 22 in relation to the decommissioning and making safe of approximately 1.7 kilometres of the pipeline to enable an extension to the runway at Orange Airport.

This application complies with the provisions of the Act and regulation and therefore I, Anthony Roberts, MP, Minister for Resources and Energy, grant consent for that surrender following the construction and commissioning of a deviation pipeline in accordance with Variation No 1 to Pipeline Licence No 22.

The land to be deleted from Pipeline Licence No 22 is shown as (B) on Deposited Plan No DP 1192171, including associated instruments lodged and registered at the office of Land & Property Information.

Dated this sixteenth day of October 2014

ANTHONY ROBERTS, MP Minister for Resources and Energy

PIPELINES ACT 1967

ERRATUM

Notification No 1 of Vesting of Easements

Stratford to Tomago Gas Pipeline Pipeline Licence No 44

The Notice titled Notification No 1 of Vesting of Easements Stratford to Tomago Gas Pipeline published in the *NSW Government Gazette* of 22 May 2015, folio 1210, 1211, 1212, 1213 and 1214, contained an error and is amended and replaced with this Notification, to take effect from the date of this Notification.

Subsequently, I, Anthony Roberts, Minister for Industry, Resources and Energy, pursuant to the provisions of sections 21 and 61 of the *Pipelines Act 1967*, hereby declare easements over the land described in Schedule 1 hereto are vested in AGL Upstream Infrastructure Investments Pty Ltd ABN 96 092 684 010 (Licensee) for the purposes of and incidental to the construction and operation of a pipeline subject to the restrictions on user set out in Schedule 2 hereto.

Dated this fourteenth day of July 2015

ANTHONY ROBERTS, MP

Minister for Industry, Resources and Energy

Schedule 1

Lands affected by Easement for Pipeline

		-
Land Parcel	Deposited Plan (DP) on which easement for gas pipeline under the <i>Pipelines Act</i> 1967 is shown	Easement Area Description on DP
Lot 21 DP 1164626	DP 1194328	(P)
Parkers Road	DP 1198984	(P)
The Bucketts Way	DP 1198984	(P)
Lot 1 DP 531023	DP 1194328	(P)
North Coast Railway	DP 1194511	(P2)
Lot 392 DP 876813	DP 1194328	(P)
Lot 391 DP 876813	DP 1194328	(P)
Lot 371 DP 832477	DP 1194328	(P)
Woods Road	DP 1198984	(P)
Lot 1 DP 1003762	DP 1194328	(P)
Lot 2 DP 1003762	DP 1194328	(P)
Lot 522 DP 95600	DP 1194328	(P)
Lot 417 DP 1127448	DP 1194328	(P)
Spring Creek Road	DP 1198983	(P)
Lot 2 DP 874695	DP 1194328	(P)
Lot 1 DP 874695	DP 1194328	(P)
Lot 525 DP 730328	DP 1194328	(P)
Lot 5 DP 1107168	DP 1194328	(P)
Lot 7 DP 846843	DP 1194328	(P)
Lot 6 DP 846843	DP 1194328	(P)
Lot 2 DP 829617	DP 1194328	(P)
Lot 6 DP 1107984	DP 1194328	(P)
Lot 1 DP 1010435	DP 1194328	(P)
Lot 100 DP 1083871	DP 1194328	(P)
Lot 101 DP 1083871	DP 1194328	(P)
Lot 11 DP 1116119	DP 1194328	(P)

Government Notices

Land Parcel	Deposited Plan (DP) on which easement for gas pipeline under the <i>Pipelines Act</i> 1967 is shown	Easement Area Description on DP	Land Parcel	Deposited Plan (DP) on which easement for gas pipeline under the <i>Pipelines Act</i> 1967 is shown	Easement Area Description on DP
Lot 12 DP 31955	DP 1194328	(P)	North Coast Railway	DP 1194511	(P1)
Lot 700 DP 95757,	DP 1194328	(P)	Lot 3000 DP 1126338	DP 1194328	(P)
being part Auto Consol 15165-38			Stroud Hill Road	DP 1198983	(P)
Lot 5 DP 95686,	DP 1194328	(P)	Lot 3001 DP 1126338	DP 1194328	(P)
being part Auto Consol 15165-38			Lot 667 DP 95671	DP 1194328	(P)
	DP 1194328	(D)	Black Camp Road	DP 1198983	(P)
Lot 1 DP 803291	DP 1194328 DP 1194328	(P)	Lot 51 DP 1128500	DP 1194328	(P)
Lot 7 DP 803291 Lot 5 DP 803291	DP 1194328 DP 1194328	(P)	Black Camp Road	DP 1198983	(P)
Monkerai Road		(P)	Lot 2 DP 744888	DP 1194328	(P)
	DP 1198983 DP 1194328	(P)	Lot 3 DP 744888	DP 1194328	(P)
Lot 6 DP 803291		(P)	Lot 43 DP 858015	DP 1194328	(P)
Lot 37 DP 95775	DP 1194328	(P)	Lot 42 DP 858015	DP 1194328	(P)
Lot 350 DP 95778	DP 1194328	(P)	Lot 41 DP 858015	DP 1194328	(P)
The Bucketts Way	DP 1198983	(P)	Black Camp Road	DP 1198983	(P)
Lot 17 DP 746061	DP 1194328	(P)	Lot 35 DP 95407	DP 1194328	(P)
Lot 32 DP 828026	DP 1194328	(P)	Black Camp Road	DP 1198983	(P)
Lot 5 DP 876013	DP 1194328	(P)	Black Camp Road	DP 1194285	(B)
Lot 2 DP 1165003	DP 1194328	(P)	Black Camp Road	DP 1194285	(B)
Lot 1 DP 1184995	DP 1194328	(P)	Unformed Road	DP 1194285	(B)
Lot 1 DP 1103426	DP 1194328	(P)	Lot 342 DP 1075647	DP 1194328	(P)
Lot 2 DP 1103426	DP 1194328	(P)	Black Camp Road	DP 1194285	(B)
Lot 3 DP 1127503	DP 1194328	(P)	Lot 122 DP 526671	DP 1194328	(P)
Lot 1 DP 779047	DP 1194328	(P)	Lot 14 DP 505209	DP 1194328	(P)
Lot 4 DP 838079	DP 1194328	(P)	Lot J DP 163593	DP 1194328	(P)
The Bucketts Way	DP 1198983	(P)	Flat Tops Road	DP 1194285	(B)
Lot 53 DP 873919	DP 1194328	(P)	Lot 16 DP 95009	DP 1194328	(P)
Lot 469 DP 95667	DP 1194328	(P)	Lot 13 DP 95008	DP 1194328	(P)
Lot 37 DP 95642	DP 1194328	(P)	Lot 14 DP 95008	DP 1194328	(P)
Lot 19 DP 998668	DP 1194328	(P)	Lot 15 DP 95008	DP 1194328	(P)
Lot 18 DP 998668	DP 1194328	(P)	Lot 27 DP 95009	DP 1194328	(P)
Lot 17 DP 998668	DP 1194328	(P)	Lot 2 DP 1098392,	DP 1194328	(P)
Reidsdale Road	DP 1198983	(P)	being part Auto		
Lot 16 DP 1129310	DP 1194328	(P)	Consol 10664-36	DD 110 (222)	
Lot 397 DP 95663	DP 1194328	(P)	Lot 33 DP 95007	DP 1194328	(P)
Lot 75 DP 95643	DP 1194328	(P)	Black Camp Road	DP 1194285	(B)
Lot 284 DP 1129311	DP 1194329	(P)	Lot 32 DP 95007	DP 1194328	(P)
Lot 293 DP 95643	DP 1194328	(P)	Black Camp Road	DP 1194285	(B)
Lot 371 DP 95658	DP 1194328	(P)	Lot 341 DP 1075646	DP 1194328	(P)

Land Parcel	Deposited Plan (DP) on which easement for gas pipeline under the <i>Pipelines Act</i> 1967 is shown	Easement Area Description on DP	Land Parcel	Deposited Plan (DP) on which easement for gas pipeline under the <i>Pipelines Act</i> 1967 is shown	Easement Area Description on DP
Lot 2 DP 95008	DP 1201203	(A)	Lot 896 DP 262981,	DP 1194255	(A)
Black Camp Creek Road	DP 1201200	(A)	being part Auto Consol 14811-232		
Lot 2 DP 1035953	DP 1201203	(A)	Unformed Road	DP 1194285	(B)
Lot 1 DP 1035953	DP 1201203	(A)	Lot 69 DP 753176	DP 1194255	(A)
Unformed Road	DP 1199091	(B)	Lot 70 DP 753176, being part Auto	DP 1194255	(A)
Lot 28 DP 753176	DP 1201203	(A)	Consol 11874-112		
Black Camp Creek	DP 1194285	(B)	Lot 68 DP 753176	DP 1194255	(A)
Road			Lot 760 DP 1050282	DP 1194255	(A)
Unformed Road	DP 1194285	(B)	Lot 10 DP 1040379	DP 1194255	(A)
Lot 29 DP 753176	DP 1201203	(A)	Lot 91 DP 733137	DP 1194255	(A)
Lot 11 DP 733189	DP 1201203	(A)	Glen Martin Road	DP 1194285	(B)
Lot 12 DP 733189, being part Auto	DP 1201203	(A)	Lot 390 DP 884370	DP 1194255	(A)
Consol 2613-2			Glen Martin Road	DP 1194285	(B)
Black Camp Creek Road	DP 1194285	(B)	Limeburners Creek Road	DP 1194285	(B)
Lot 1 DP 450100,	DP 1201203	(A)	Lot 104 DP 730983	DP 1194251	(A)
being part Auto Consol 2613-2			Lot 2 DP 248820	DP 1194251	(A)
Lot 5 DP 241788,	DP 1194260	(A)	Lot 3 DP 248820	DP 1194251	(A)
being part Auto			Lot 53 DP 740432	DP 1194251	(A)
Consol 12947-18			Lot 1 DP 702543	DP 1194251	(A)
Lot 4 DP 241788, being part Auto	DP 1194260	(A)	Lot 2 DP 702543	DP 1194251	(A)
Consol 12947-18			Lot 3 DP 702543	DP 1194251	(A)
Lot 1 DP 1141804	DP 1201203	(A)	Lot 71 DP 731981	DP 1194251	(A)
Lot 3 DP 450100,	DP 1201203	(A)	Lot 72 DP 731981	DP 1194251	(A)
being part Auto Consol 2613-2			Lot 185 DP 1114256	DP 1194251	(A)
Lot 4412 DP 1031344	DP 1201203	(A)	Lot 1 DP 204534	DP 1194251	(A)
Black Camp Creek	DP 1194285	(B)	Lot 1 DP 705895	DP 1194251	(A)
Road			Lot 99 DP 1188878	DP 1194251	(A)
Lot 5 DP 528432	DP 1201203	(A)	Lot 100 DP 1188878	DP 1194251	(A)
Unformed Road	DP 1194285	(B)	Lot 20 DP 815759	DP 1194251	Not Marked
Lot 6 DP 528432	DP 1201203	(A)			(Owned by AGL)
Lot 891 DP 262981	DP 1194255	(A)	Lot 1 DP 602809	DP 1194251	(A)
Lot 892 DP 262981	DP 1194255	(A)	Lot 21 DP 815759	DP 1194251	(A)
Lot 893 DP 262981	DP 1194255	(A)	East Seaham Road	DP 1194231 DP 1194284	(A) (B)
Lot 894 DP 262981	DP 1194255	(A)	Lot 3 DP 602809	DP 1194251	(B) (A)
Lot 895 DP 262981	DP 1194255	(A)	Lot 1 DP 797219	DP 1194251	(A)

Land Parcel	Deposited Plan (DP) on which easement for gas pipeline under the <i>Pipelines Act</i> 1967 is shown	Easement Area Description on DP	Land Parcel	Deposited Plan (DP) on which easement for gas pipeline under the <i>Pipelines Act</i> 1967 is shown	Easement Area Description on DP
Lot 100 DP 1039833	DP 1194251	(A)	Lot 30 DP 1109502	DP 1194239	(A)
Lot 151 DP 1067987	DP 1194251	(A)	Lot 301 DP 506711	DP 1194239	(A)
Lot 153 DP 1067987	DP 1194251	(A)	Lot 2 DP 1110919	DP 1194239	(A)
Lot 3 DP 240033	DP 1194251	(A)	Lot 1 DP 1169831	DP 1194239	(A)
Lot 1 DP 240033	DP 1194251	(A)	Lot 1 DP 598945	DP 1194239	(A)
Lot 3 DP 1083911, being part Auto Consol 8663-3	DP 1194251	(A)	Hinton Rd Lot 1 DP 770353	DP 1194284 DP 1194239	(B) (A)
Lot 36 DP 753216	DP 1194251	(A)	Lot 11 DP 242034	DP 1194239	(A)
Lot 7 DP 753216	DP 1194251	(A)	Lot 1 DP 701059	DP 1194239	(A)
Lot 51 DP 1110531	DP 1194251	(A)	Lot 1 DP 770353	DP 1194239	(A)
Lot 3940 DP 1129375	DP 1194239	(A)	Lot 2 DP 197	DP 1194274	(A)
Lot 4002 DP 1129483	DP 1194239	(A)	Lot 3 DP 197	DP 1194274	(A)
Lot 4003 DP 1129483	DP 1194239	(A)	Duckenfield Rd	DP 1194283	(B)
Lot 4004 DP 1129483 Lot 503 DP 1018399	DP 1194239	(A)	Lot 2 DP 456643, being part Auto Consol 5881-81	DP 1194274	(A)
Clarence Town Road	DP 1194239 DP 1194284	(A) (B)	Lot 2 DP 135852	DP 1194274	(A)
Lot 502 DP 1018399	DP 1194284 DP 1194239		Lot 1 DP 135852	DP 1194274 DP 1194274	(A)
Lot 7 DP 708057	DP 1194239 DP 1194239	(A) (A)	Lot 342 DP 828134	DF 1194274 DP 1194274	(A) (A)
Lot 58 DP 752487,	DP 1194239 DP 1194239	. ,	Lot 341 DP 828134	DP 1194274 DP 1194274	. ,
being part Auto Consol 15164-79	DF 1194239	(A)	Lot 35 DP 197	DP 1194274 DP 1194274	(A) (A)
Lot 2 DP 823760	DP 1194239	(A)	Lot 36 DP 197	DP 1194274	(A)
Lot 2 DP 737844	DP 1194239	(A)	Lot 371 DP 825895	DP 1197781	(A)
Lot 1 DP 823760	DP 1194239	(A)	Raymond Terrace Rd **	DP 1198301	(A)
Lot 1 DP 1006516, being part Auto Consol 15164-80	DP 1194239	(A)	Lot 11A DP 197, being part Auto Consol 10573-71	DP 1194274	(A)
Lot 2 DP 1006516,	DP 1194239	(A)	Lot 9A DP 197	DP 1194274	(A)
being part Auto			Lot 7A DP 197	DP 1194274	(A)
Consol 15164-80	DD 1104020		Lot 5A DP 197	DP 1194274	(A)
Lot 3 DP 1006516, being part Auto	DP 1194239	(A)	Lot 202 DP 1014215	DP 1194274	(A)
Consol 15164-80			Turners Road	DP 1194283	(B)
Lot 25 DP 1101305	DP 1194239	(A)	Lot 201 DP 1014215	DP 1194274	(A)
Clarence Town Road	DP 1194284	(B)	Woodberry Road	DP 1194283	(B)
Lot 26 DP 1101305	DP 1194239	(A)	Lot 6 DP 262053	DP 1194274	(A)
Lot 260 DP 1182734	DP 1194239	(A)	Lot 11 DP 1189457	DP 1194274	(A)
Lot 204 DP 1170203	DP 1194239	(A)	Lot 12 DP 1189457	DP 1194274	(A)
Lot 4 DP 1016694	DP 1194239	(A)	Lot 12 DP 32585	DP 1194274	(A)

Government Notices

Land Parcel	Deposited Plan (DP) on which easement for gas pipeline under the <i>Pipelines Act</i> 1967 is shown	Easement Area Description on DP
Lot 51 DP 739336 *	DP 1194257	(A)
Lot 54 DP 739336 * (Pacific Highway)	DP 1194257	(A)
Lot 121 DP 1024846 * (Pacific Highway)	DP 1194257	(A)
Lot 201 DP 1173564	DP 1194258	(A)

Schedule 2

Restrictions as to User

Without affecting the generality of any requirement imposed by the *Pipelines Act 1967* or regulations thereunder, the owner or occupier of land over which there is an easement for pipeline must within the area of the easement, comply with each of the restrictions as to user contained in the terms of easement that apply to the relevant easement agreed between the Licensee and each of the owners of the land referred to in Schedule 1, other than in relation to Land Parcels in Schedule 1 marked with an asterisk (*) in relation to which the terms of easement contained in Memorandum AJ473974 will apply, and marked with a double asterisk (**) in relation to which the terms of easement contained in Memorandum AJ473978 will apply.

Primary Industries Notices

ANIMAL DISEASES AND ANIMAL PESTS (EMERGENCY OUTBREAKS) ACT 1991

Section 28

7th Further Extension of Importation Order – Abalone (No 11)

I, Juliet Anne Corish, Deputy Chief Veterinary Officer, with the powers the Minister has delegated to me pursuant to section 67 of the *Animal Diseases and Animal Pests (Emergency Outbreaks) Act 1991* ('the Act') and pursuant to sections 28 and 29 of the Act extend the operation of the importation order titled "Importation Order – Abalone (No 11)" dated 15 December 2014 and published in the *NSW Government Gazette* No 121 on 15 December 2014 at pages 4569–4571 for a further period of 30 days from the date this notice is published in the Gazette.

Dated this 20th day of July 2015

JULIET ANNE CORISH Deputy Chief Veterinary Officer

Note: The importation order titled "Importation Order – Abalone (No 11)" dated 15 December 2014, was previously extended by the extension notice titled "6th Further Extension of Importation Order – Abalone (No 11)" dated 22nd June 2015 and published in *NSW Government Gazette* No 52 of 26 June 2015 at page 1896.

LOCAL LAND SERVICES (WILD DOGS) PEST CONTROL ORDER 2015

under the

LOCAL LAND SERVICES ACT 2013

I, Niall Blair, MLC, Minister for Primary Industries, in pursuance of Part 10 of, and clause 19 of Schedule 6 to, the *Local Land Services Act 2013*, make the following pest control order in respect of wild dogs.

Dated this 2nd day of July 2015

NIALL BLAIR, MLC Minister for Primary Industries

LOCAL LAND SERVICES (WILD DOGS) PEST CONTROL ORDER 2015

under the

LOCAL LAND SERVICES ACT 2013

1 Name of pest control order

This pest control order is the Local Land Services (Wild Dogs) Pest Control Order 2015.

2 Commencement and duration

(1) This pest control order commences on the date it is published in the NSW Government Gazette.

(2) This pest control order has effect for a period of 5 years from the date of commencement.

3 Definitions

In this pest control order:

Agvet Code has the same meaning as in the Pesticides Act 1999.

controlled land means the land to which this pest control order applies as described in clause 5.

eradicate has the same meaning as in Part 10 of the Act.

individual eradication order means an individual eradication order made under Division 3 of Part 10 of the Act.

pest means the animal declared in clause 6 to be a pest on the controlled land.

pest control order has the same meaning as in Part 10 of the Act.

the Act means the Local Land Services Act 2013.

wild dog means any dog, including a dingo, that is or has become wild but excludes any dog kept in accordance with the *Companion Animals Act 1998*, the *Exhibited Animals Protection Act 1986* or the *Animal Research Act 1985*.

Note: *Local Land Services, occupier, owner, public authority* and *public land* all have the same meaning as in the Act.

4 Revocation of Local Land Services (Wild Dogs) Pest Control Order 2014

Pursuant to section 140 (2) of the Act, *Local Land Services (Wild Dogs) Pest Control Order 2014* published in *NSW Government Gazette* No 76 of 12 September 2014 at pages 3057 to 3059 is revoked, as is any pest control order revived as a result of this revocation.

5 Controlled land

This pest control order applies, pursuant to section 130 (1) (a) of the Act, to the land described in Schedule 1 and Schedule 2.

6 Declaration of wild dog to be a pest

Pursuant to section 130 (1) (b) of the Act, the wild dog, being a former pest within the meaning of clause 19 of Schedule 6 to the Act, is declared to be a pest on the controlled land.

7 Obligations and powers conferred in relation to the pest on controlled land

Pursuant to section 130 (1) (c) of the Act and the sections referred to in this clause, the following obligations and powers are imposed or conferred in relation to the pest on the controlled land:

- (a) pursuant to section 130 (2) (a) of the Act, a general destruction obligation is imposed requiring the occupier of controlled land to eradicate the pest by any lawful method;
- (b) pursuant to section 130 (2) (c) of the Act, a notification obligation is imposed requiring the occupier of controlled land to give Local Land Services notice of the presence of the pest on the land as soon as practicable after becoming aware of its presence;
- (c) pursuant to section 130 (2) (d) of the Act, Local Land Services is empowered to serve an individual eradication order in accordance with Part 10 of the Act, on any occupier or owner (other than a public authority) of controlled land requiring the occupier or owner to eradicate the pest by use of a method specified by Local Land Services in the individual eradication order;

Note: For the purposes of section 130 of the Act, *public authority* is defined to mean a *public authority* (as defined in the Act) other than a local authority (section 130 (8)).

- (d) pursuant to section 130 (2) (h) of the Act, power is conferred on Local Land Services to approve or order the use (whether or not subject to any condition) of a method of eradication of the pest.
 - **Note:** In regard to clause 7 (d) of this pest control order, section 143 (4) of the Act provides that an occupier of public land that is controlled land (in this pest control order being the land described in Schedule 2) fulfils their general destruction obligation if the occupier uses the method or methods approved by Local Land Services. In practice, the approval under section 130 (2) (h) of the Act will take the form of a wild dog management plan, the content of which will be agreed between the occupier and Local Land Services. Such management plans are to be prepared in accordance with the "Guidelines for the Preparation and Implementation of Wild Dog Management Plans in NSW" published by the Department of Primary Industries addressing both wild dog control and the conservation of dingoes in NSW.

8 Method of eradication involving application of a substance from the air

Pursuant to section 130 (3) of the Act, the method of eradication that may be used in relation to the pest on controlled land that involves the application of a substance from the air is specified to be the use of any substance approved for application by air under the *Pesticides Act 1999* or the Agvet Code for the purpose of controlling the pest.

Schedule 1 - Controlled land

(Clause 5)

All land in New South Wales not included in Schedule 2.

Schedule 2 – Public land that is controlled land

(Clause 5)

Those areas of National Park, Nature Reserve, State Conservation Areas, State Forest, Crown land and Reserves, specified below:

National Parks

Baalinjin	Bindarri	Budawang	Chaelundi
Barool	Biriwal Bulga	Bundjalung	Cottan-Bimbang
Barrington Tops	Blue Mountains	Capoompeta	Cunnawarra
Bellinger River	Bongil Bongil	Carrai	Dharug
Ben Boyd	Border Ranges	Cascade	Dorrigo
Bimberamala	Brindabella	Cathedral Rock	Duea

Government Notices

Dunggir	Kumbatine	Nightcap	Wadbilliga
Fortis Creek	Mebbin	Nowendoc	Wallingat
Gardens of Stone	Monga	Nymboi-Binderay	Washpool
Ghin-doo-ee	Morton	Nymboida	Watagans
Gibraltar Range	Mount Clunie	Oxley Wild Rivers	Werrikimbe
Goonengerry	Mount Imlay	Popran	Willi Willi
Guy Fawkes River	Mount Jerusalem	Ramornie	Wollemi
Jerrawangala	Mount Nothofagus	Richmond Range	Wollumbin
Junuy Juluum	Mount Royal	South East Forests	Yabbra
Juugawaarri	Mummel Gulf	Spirabo	Yengo
Kanangra-Boyd	Myall Lakes	Tapin Tops	Yuraygir
Koreelah	Nattai	Tooloom	
Kosciuszko	New England	Toonumbar	

Nature Reserves

Banyabba	Guy Fawkes River	Mount Hyland	Parma Creek
Berrico	Iluka	Mount Neville	Scabby Range
Bimberi	Killarney	Mount Seaview	Serpentine
Byrnes Scrub	Limeburners Creek	Nadgee	Tabbimoble Swamp
Captains Creek	Limpinwood	Ngambaa	The Castles
Cooperabung Creek	Mann River	Ngulin	Tuggolo Creek
Georges Creek	Monkerai	Numinbah	Weelah

State Conservation Areas

Banyabba	Bungonia	Morton	Whian Whian
Bargo	Burragorang	Mummel Gulf	Wollumbin
Barrington Tops	Colymea	Nattai	Yerranderie
Black Bulga	Cottan-Bimbang	Parr	
Brindabella	Laurence Road	The Cells	

State Forests

Avon River	Billilimbra	Carrai	Dampier
Awaba	Bondo	Chaelundi	Diehappy
Bachelor	Boonanghai	Chichester	Dingo
Bagawa	Boundary Creek	Clouds Creek	Donaldson
Bago	Brassey	Clyde	Doyles River
Bald Knob	Brother	Cochrane	Dyke
Barcoongere	Buckenbowra	Collombatti	East Boyd
Barrington Tops	Buckra Bendinni	Comleroy	Edinburgh Castle
Beaury	Bulahdelah	Corrabare	Ellis
Bellangry	Bulga	Currowan	Enfield
Bendinni	Candole	Dalmorton	Ewingar

Government Notices

Forest Land	Marengo	Oakwood	Trevor
Fosterton	Masseys Creek	Olney	Tuckers Knob
Gibralter Range	McDonald	Orara West	Tuggolo
Glen Elgin	McPherson	Paddys Land	Unumgar
Glen Nevis	Meryla	Pine Creek	Wallingat
Gundar	Micalong	Pokolbin	Wandella
Heaton	Mistake	Putty	Wandera
Hyland	Moogem	Quart Pot	Wang Wauk
Ingalba	Moonpar	Ramornie	Washpool
Irishman	Mount Boss	Riamukka	Watagan
Jellore	Mount Lindsay	Richmond Range	Wild Cattle Creek
Jerrawangala	Mount Mitchell	Roses Creek	Wingello
Kangaroo River	Myall River	Shallow Crossing	Woodenbong
Kippara	Nadgee	Sheas Knob	Wyong
Knorrit	Nana Creek	Spirabo	Yabbra
Koreelah	Nerong	Stewarts Brook	Yadboro
Little Spirabo	Newfoundland	Styx River	Yambulla
London Bridge	Nowendoc	Tamban	Yango
Lower Creek	Nulla Five Day	Thumb Creek	Yerriyong
Maragle	Nymboida	Timbillica	Yessabah
Marara	Oakes	Toonumbar	

Crown Lands adjoining Morton National Park

J 8
Crown Land Registry Number R1002693
Crown Land Registry Number R1002949
Crown Land Registry Number R22760
Crown Land Registry Number R22761
Crown Land Registry Number R751273
Crown Land Registry Number R755909
Crown Land Registry Number R755916
Crown Land Registry Number R755931
Crown Land Registry Number R755939
Crown Land Registry Number R755952
Crown Land Registry Number R755962
Crown Land Registry Number R755965
Crown Land Registry Number R755975
Crown Land Registry Number R87276
Crown Land Registry Number R91161

Crown Lands Notices

1300 886 235 www.crownland.nsw.gov.au

ARMIDALE OFFICE

DISSOLUTION OF RESERVE TRUST

Pursuant to section 92 (3) of the Crown Lands Act 1989, the reserve trust specified in Column 1 of the Schedule hereunder, which was established in respect of the reserve specified opposite thereto in Column 2 of the Schedule, is dissolved.

The Hon NIALL BLAIR, MLC Minister for Lands and Water

Schedule

Column 2

Column 2

Column 1

The Great Falls (R67789) Reserve Trust

Reserve No 67789 Public Purpose: Public Recreation, Resting Place Notified: 5 August 1938 File Reference: AE82R48

Schedule

Column 1

TIA Falls Recreation Reserve (R62888) Reserve Trust

Reserve No 62888 Public Purpose: Public Recreation, Preservation of Native Flora and Fauna Notified: 21 August 1931 File Reference: 15/00840

DUBBO OFFICE

NOTICE OF PURPOSE OTHER THAN THE DECLARED PURPOSE PURSUANT **TO SECTION 34A (2) OF THE CROWN LANDS ACT 1989**

Pursuant to section 34A (2) (b) of the Crown Lands Act 1989, the Crown reserve with the declared public purpose specified in Column 2 of the Schedule, is to be used or occupied for a purpose other than the declared purpose specified in Column 1 of the Schedule.

The Hon NIALL BLAIR, MLC Minister for Lands and Water

Schedule

Column 1

Access

Column 2

Reserve No 56146 (Relevant Interest -Public Purpose: Generally S34A Licence – RI 533925) Notified: 11 May 1923 File Reference: 14/03090 Reserve No 1011268

Public Purpose: Future Public Requirements Notified: 3 February 2006

File Reference: 14/03090

Schedule

Column 1 Grazing (Relevant Interest -S34A Licence – RI 551373) Public Requirements

Column 2

Reserve No 752862 Public Purpose: Future Notified: 29 June 2007 File Reference: 15/04830

APPOINTMENT OF TRUST BOARD MEMBERS

Pursuant to section 93 of the Crown Lands Act 1989, the persons whose names are specified in Column 1 of the Schedule hereunder are appointed, for the terms of office specified in that Column, as members of the trust board for the reserve trust specified opposite thereto in Column 2, which has been established and appointed as trustee of the reserve referred to opposite thereto in Column 3 of the Schedule.

The Hon NIALL BLAIR, MLC Minister for Lands and Water

	Schedule	
Column 1	Column 2	Column 3
Frank John McKILLOP (re-appointment) Garry HALL (re-appointment) Mark Edward DAWSON (re-appointment) Richard Finlay REID (re-appointment) David William George GREEN (re-appointment) Neil BUTLER (re-appointment) Geraldine Therese BUTLER (re-appointment)	Marra Creek Recreation Reserve Trust	Reserve No 45467 Public Purpose: Public Recreation Notified: 13 July 1910 File Reference: DB80R3-002
For a term commencing the date of this notice		

GRAFTON OFFICE

and expiring

23 July 2020.

NOTIFICATION OF CLOSING OF A ROAD

In pursuance of the provisions of the Roads Act 1993, the road hereunder described is closed and the lands comprised therein cease to be public road and the rights of passage and access that previously existed in relation to the road is extinguished.

Upon closing, title to the land, comprising the former public road, vests in the body specified in the Schedule hereunder.

The Hon NIALL BLAIR, MLC Minister for Lands and Water

Description

Parish – Tenterfield; County – Clive Land District – Tenterfield; LGA – Tenterfield

Road Closed: Lots 2–3 DP 1208591 File No: 14/05559

Schedule

On closing, the land within Lot 3 DP 1208591 remains vested in the State of New South Wales as Crown land.

On closing, the land within Lot 2 DP1208591 becomes vested in the State of New South Wales as Crown Land.

NOTIFICATION OF CLOSING OF A ROAD

In pursuance of the provisions of the *Roads Act 1993*, the road hereunder described is closed and the lands comprised therein cease to be public road and the rights of passage and access that previously existed in relation to the road is extinguished. Upon closing, title to the land, comprising the former public road, vests in the body specified in the Schedule hereunder.

The Hon NIALL BLAIR, MLC Minister for Lands and Water

Description

Parish – Toonumbar; County – Rous Land District – Casino; LGA – Kyogle

Road Closed: Lot 1 DP 1208935 File No: GF06H367

Schedule

On closing, the land within Lot 1 DP 1208935 remains vested in the State of New South Wales as Crown land.

NOTIFICATION OF CLOSING OF A ROAD

In pursuance of the provisions of the *Roads Act 1993*, the road hereunder described is closed and the lands comprised therein cease to be public road and the rights of passage and access that previously existed in relation to the road is extinguished. Upon closing, title to the land, comprising the former public road, vests in the body specified in the Schedule hereunder.

The Hon NIALL BLAIR, MLC Minister for Lands and Water

Description

Parish – Nandabah; County – Richmond Land District – Casino; LGA – Richmond Valley

Road Closed: Lot 1 DP 1208992 File No: 15/01471

Schedule

On closing, the land within Lot 1 DP 1208992 remains vested in the State of New South Wales as Crown land.

NOTIFICATION OF CLOSING OF A ROAD

In pursuance of the provisions of the *Roads Act 1993*, the road hereunder described is closed and the lands comprised therein cease to be public road and the rights of passage and access that previously existed in relation to the road is extinguished. Upon closing, title to the land, comprising the former public road, vests in the body specified in the Schedule hereunder.

The Hon NIALL BLAIR, MLC Minister for Lands and Water

Description

Parish – Capel; County – Murchison Land District – Bingara; LGA – Gwydir

Road Closed: Lot 2 DP 1192709 File No: ME05H495

Schedule

On closing, the land within Lot 2 DP 1192709 remains vested in the State of New South Wales as Crown land.

NOTIFICATION OF CLOSING OF A ROAD

In pursuance of the provisions of the *Roads Act 1993*, the road hereunder described is closed and the lands comprised therein cease to be public road and the rights of passage and access that previously existed in relation to the road is extinguished. Upon closing, title to the land, comprising the former public road, vests in the body specified in the Schedule hereunder.

The Hon NIALL BLAIR, MLC Minister for Lands and Water

Description

Parishes – Urana, Butherwa; County – Urana Land District – Urana; LGA – Urana

Road Closed: Lot 1 DP 1205622 File No: 14/06374

Schedule

On closing, the land within Lot 1 DP 1205622 both remains and becomes vested in the State of New South Wales as Crown land.

Council's reference: 200/2:PC

NOTIFICATION OF CLOSING OF A ROAD

In pursuance of the provisions of the *Roads Act 1993*, the road hereunder described is closed and the lands comprised therein cease to be public road and the rights of passage and access that previously existed in relation to the road is extinguished. Upon closing, title to the land, comprising the former public road, vests in the body specified in the Schedule hereunder.

The Hon NIALL BLAIR, MLC Minister for Lands and Water

Description

Parish – Goonian; County – Arrawatta Land District – Inverell; LGA – Inverell

Road Closed: Lots 1–2 DP 1209295 File No: 14/09045

Schedule

On closing, the land within Lots 1–2 DP 1209295 remains vested in the State of New South Wales as Crown land.

NOTIFICATION OF CLOSING OF A ROAD

In pursuance of the provisions of the *Roads Act 1993*, the road hereunder described is closed and the lands comprised therein cease to be public road and the rights of passage and access that previously existed in relation to the road is extinguished. Upon closing, title to the land, comprising the former public road, vests in the body specified in the Schedule hereunder.

The Hon NIALL BLAIR, MLC Minister for Lands and Water

Description

Parish – Walcha; County – Vernon Land District – Walcha; LGA – Walcha

Road Closed: Lot 1 DP 1209626 File No: 15/02487

Schedule

On closing, the land within Lot 1 DP 1209626 remains vested in the State of New South Wales as Crown land.

NOTIFICATION OF CLOSING OF A ROAD

In pursuance of the provisions of the *Roads Act 1993*, the road hereunder described is closed and the lands comprised therein cease to be public road and the rights of passage and access that previously existed in relation to the road is extinguished. Upon closing, title to the land, comprising the former public road, vests in the body specified in the Schedule hereunder.

The Hon NIALL BLAIR, MLC Minister for Lands and Water

Description

Parish – Wollumbin; County – Rous Land District – Murwillumbah; LGA – Tweed

Road Closed: Lot 1 DP 1209671 File No: GF06H415

Schedule

On closing, the land within Lot 1 DP 1209671 remains vested in the State of New South Wales as Crown land.

NOTIFICATION OF CLOSING OF A ROAD

In pursuance of the provisions of the *Roads Act 1993*, the road hereunder described is closed and the lands comprised therein cease to be public road and the rights of passage and access that previously existed in relation to the road is extinguished. Upon closing, title to the land, comprising the former public road, vests in the body specified in the Schedule hereunder.

The Hon NIALL BLAIR, MLC Minister for Lands and Water

Description

Parish – St Leonard; County – Vernon Land District – Walcha; LGA – Walcha

Road Closed: Lot 1 DP 1208097 File No: AE06H67 On closing, the land within Lot 1 DP 1208097 remains vested in the State of New South Wales as Crown land.

NOTIFICATION OF CLOSING OF A ROAD

In pursuance of the provisions of the *Roads Act 1993*, the road hereunder described is closed and the lands comprised therein cease to be public road and the rights of passage and access that previously existed in relation to the road is extinguished. Upon closing, title to the land, comprising the former public road, vests in the body specified in the Schedule hereunder.

The Hon NIALL BLAIR, MLC Minister for Lands and Water

Description

Parish – Bundawarrah; County – Bland Land District – Temora; LGA – Temora

Road Closed: Lot 2 DP 1208432 File No: 15/00871

Schedule

On closing, the land within Lot 2 DP 1208432 remains vested in the State of New South Wales as Crown land.

NOTIFICATION OF CLOSING OF A ROAD

In pursuance of the provisions of the *Roads Act 1993*, the road hereunder described is closed and the lands comprised therein cease to be public road and the rights of passage and access that previously existed in relation to the road is extinguished. Upon closing, title to the land, comprising the former public road, vests in the body specified in the Schedule hereunder.

The Hon NIALL BLAIR, MLC Minister for Lands and Water

Description

Parish – Falconer; County – Sandon Land District – Armidale; LGA – Guyra

Road Closed: Lot 1 DP 1208892 File No: 14/11043

Schedule

On closing, the land within Lot 1 DP 1208892 remains vested in the State of New South Wales as Crown land.

NOTIFICATION OF CLOSING OF A ROAD

In pursuance of the provisions of the *Roads Act 1993*, the road hereunder described is closed and the lands comprised therein cease to be public road and the rights of passage and access that previously existed in relation to the road is extinguished. Upon closing, title to the land, comprising the former public road, vests in the body specified in the Schedule hereunder.

The Hon NIALL BLAIR, MLC Minister for Lands and Water

Description

Parish – Taree; County – Macquarie Land District – Taree; LGA – Greater Taree

Road Closed: Lot 1 DP 1209593 File No: 15/03870

Schedule

On closing, the land within Lot 1 DP 1209593 remains vested in the State of New South Wales as Crown land.

GRIFFITH OFFICE

REVOCATION OF APPOINTMENT OF RESERVE TRUST

Pursuant to section 92 (3) (c) of the Crown Lands Act 1989, the appointment of the reserve trust specified in Column 1 of the Schedule hereunder, as trustee of the reserve(s), or part(s) of the reserve(s), specified opposite thereto in Column 2 of the Schedule, is revoked.

The Hon NIALL BLAIR, MLC Minister for Lands and Water

Schedule

Column 2

Griffith City Council Crown Reserves Reserve Trust

Column 1

Reserve No 71914 Public Purpose: Public Recreation Notified: 10 May 1946 Reserve No 74541 Public Purpose: Municipal Purposes, Water Supply Notified: 26 October 1951 Reserve No 82326 Public Purpose: Addition, Public Recreation Notified: 29 January 1960 Reserve No 240008 Public Purpose: Drainage Notified: 7 October 1988 Reserve No 78056 Public Purpose: Public Recreation, Addition Notified: 4 November 1955 Dedication No 559035 Public Purpose: Public Recreation, Parking Notified: 21 March 1952 Reserve No 79782 Public Purpose: Public Recreation, Addition, Public Park Notified: 9 August 1957 Reserve No 85063 Public Purpose: Public Baths Notified: 23 October 1964 Dedication No 559033 Public Purpose: Reservoir, Water Supply Notified: 16 June 1944 File Reference: 15/01431

ADDITION TO RESERVED CROWN LAND

Pursuant to section 88 of the Crown Lands Act 1989, the Crown land specified in Column 1 of the Schedule hereunder is added to the reserved land specified opposite thereto in Column 2 of the Schedule.

The Hon NIALL BLAIR, MLC Minister for Lands and Water

Schedule

Column 2

921

Column 1

File Reference: GH39H111	nty Gipps
Lot	64 DP No 753122
Pari	sh Ungarie
Cou	inty Gipps
Lot	58 DP No 753122
Pari	sh Ungarie
Cou	inty Gipps
Lot	7322 DP No 1147140
Pari	sh Ungarie
Cou	inty Gipps
Lot	7324 DP No 753122 #
Lot	sh Ungarie

Disclaimer: # Please note that the above Lot numbers marked # are for Departmental use only.

County Gipps

New Area: 44.607ha

HAY OFFICE

ROADS ACT 1993

ORDER

Transfer of a Crown Road to a Council

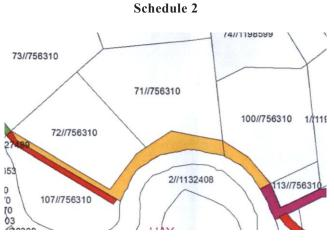
In pursuance of the provisions of section 151, Roads Act 1993, the Crown road specified in Schedule 1 is transferred to the Roads Authority specified in Schedule 2, hereunder, as from the date of publication of this notice and as from that date, the road specified in Schedule 1 ceases to be a Crown road.

The Hon NIALL BLAIR. MLC Minister for Lands and Water

Schedule 1

Parish – North Deniliquin; County – Townsend Land District – Deniliquin; LGA – Deniliquin

Crown Public Road 40.23m & variable in width south west of Lot 100 & 72 DP 756310, south of Lot 71 DP 756310 and south east of Lot 72 DP 756310, Parish of North Deniliquin, County of Townsend (as shown by orange colour below)



Roads Authority: Deniliquin Council DPI Lands File Reference: 15/129762

NOTICE OF PURPOSE OTHER THAN THE DECLARED PURPOSE PURSUANT TO SECTION 34A (2) OF THE CROWN LANDS ACT 1989

Pursuant to section 34A (2) (b) of the *Crown Lands Act 1989*, the Crown reserve with the declared public purpose specified in Column 2 of the Schedule, is to be used or occupied for a purpose other than the declared purpose specified in Column 1 of the Schedule.

The Hon NIALL BLAIR, MLC Minister for Lands and Water

Schedule

Column 1

Column 2

Recreation (Relevant Interest – S34A Licence 549515) Reserve No 751166 Public Purpose: Future Public Requirements Notified: 29 June 2007 File Reference: 15/03658

MAITLAND OFFICE

DISSOLUTION OF RESERVE TRUST

Pursuant to section 92 (3) of the *Crown Lands Act 1989*, the reserve trust specified in Column 1 of the Schedule hereunder, which was established in respect of the reserve specified opposite thereto in Column 2 of the Schedule, is dissolved.

The Hon NIALL BLAIR, MLC Minister for Lands and Water

Schedule

Column 2

Column 1 Walsh Point (R89628) Reserve Trust

Reserve No 89628 Public Purpose: Public Recreation Notified: 31 October 1975 File Reference: 15/00840

NEWCASTLE OFFICE

NOTIFICATION OF CLOSING OF A ROAD

In pursuance of the provisions of the *Roads Act 1993*, the road hereunder described is closed and the lands comprised therein cease to be public road and the rights of passage and access that previously existed in relation to the road is extinguished. Upon closing, title to the land, comprising the former public road, vests in the body specified in the Schedule hereunder.

The Hon NIALL BLAIR, MLC Minister for Lands and Water

Description

Parish – Borambil; County – Bligh Land District – Mudgee; LGA – Upper Hunter

Road Closed: Lots 1–2 DP 1207398 subject to a right of access created by Deposited Plan 1207398 File No: 14/03845

Schedule

On closing, the land within Lots 1–2 DP 1207398 remains vested in the State of New South Wales as Crown land.

NOTIFICATION OF CLOSING OF A ROAD

In pursuance of the provisions of the *Roads Act 1993*, the road hereunder described is closed and the lands comprised therein cease to be public road and the rights of passage and access that previously existed in relation to the road is extinguished. Upon closing, title to the land, comprising the former public road, vests in the body specified in the Schedule hereunder.

The Hon NIALL BLAIR, MLC Minister for Lands and Water

Description

Parish – St John; County – Cumberland Land District – Metropolitan; LGA – Parramatta

Road Closed: Lot 1 DP 1201534 File No: 14/09247

Schedule

On closing, the land within Lot 1 DP 1201534 remains vested in Parramatta City Council as operational land for the purposes of the *Local Government Act 1993*.

Council Reference: F2010/02741

NOTIFICATION OF CLOSING OF A ROAD

In pursuance of the provisions of the *Roads Act 1993*, the road hereunder described is closed and the lands comprised therein cease to be public road and the rights of passage and access that previously existed in relation to the road is extinguished. Upon closing, title to the land, comprising the former public road, vests in the body specified in the Schedule hereunder.

The Hon NIALL BLAIR, MLC Minister for Lands and Water

Description

Parish – Corowa; County – Hume Land District – Corowa; LGA – Corowa

Road Closed: Lot 1 DP 1206637 File No: 13/00151

Schedule

On closing, the land within Lot 1 DP 1206637 remains vested in the State of New South Wales as Crown land.

NOTIFICATION OF CLOSING OF A ROAD

In pursuance of the provisions of the *Roads Act 1993*, the road hereunder described is closed and the lands comprised therein cease to be public road and the rights of passage and access that previously existed in relation to the road is extinguished. Upon closing, title to the land, comprising the former public road, vests in the body specified in the Schedule hereunder.

The Hon NIALL BLAIR, MLC Minister for Lands and Water

Description

Parish – Illunie; County – Monteagle Land District – Young; LGA – Young

Road Closed: Lot 1 DP 1207421 File No: 07/6074:JT

Schedule

On closing, the land within Lot 1 DP 1207421 remains vested in the State of New South Wales as Crown land.

NOTIFICATION OF CLOSING OF A ROAD

In pursuance of the provisions of the *Roads Act 1993*, the road hereunder described is closed and the lands comprised therein cease to be public road and the rights of passage and access that previously existed in relation to the road is extinguished. Upon closing, title to the land, comprising the former public road, vests in the body specified in the Schedule hereunder.

The Hon NIALL BLAIR, MLC Minister for Lands and Water

Description

Parishes – Miamley North, Walkers Hill, Mogille County – Flinders Land District – Nyngan; LGA – Lachlan

Road Closed: Lots 1–3 DP 1209943 (subject to easement created by Deposited Plan DP1209943) File No: 09/15084:JT

Schedule

On closing, the land within Lots 1–3 DP 1209943 remains vested in the State of New South Wales as Crown land.

NOTIFICATION OF CLOSING OF A ROAD

In pursuance of the provisions of the *Roads Act 1993*, the road hereunder described is closed and the lands comprised therein cease to be public road and the rights of passage and access that previously existed in relation to the road is extinguished.

Upon closing, title to the land, comprising the former public road, vests in the body specified in the Schedule hereunder.

The Hon NIALL BLAIR, MLC Minister for Lands and Water

Description

Parish – Dilga; County – Gordon Land District – Molong; LGA – Cabonne

Road Closed: Lots 1–4 DP 1209962 File No: 14/09997

Schedule

On closing, the land within Lots 1–4 DP 1209962 remain vested in the State of New South Wales as Crown land.

NOTIFICATION OF CLOSING OF A ROAD

In pursuance of the provisions of the *Roads Act 1993*, the road hereunder described is closed and the lands comprised therein cease to be public road and the rights of passage and access that previously existed in relation to the road is extinguished. Upon closing, title to the land, comprising the former public road, vests in the body specified in the Schedule hereunder.

The Hon NIALL BLAIR, MLC Minister for Lands and Water

Description

Parish – Woonona; County – Camden Land District – Kiama; LGA – Wollongong

Road Closed: Lot 6 DP 1201431 subject to an Easement for Restriction on the use of land created by Deposited Plan DP 1201431.

File No: 13/03903

Schedule

On closing, the land within Lot 6 DP 1201431 remains vested in Wollongong City Council as operational land for the purposes of the *Local Government Act 1993*.

Council Reference: 28.15.01.034

NOTIFICATION OF CLOSING OF A ROAD

In pursuance of the provisions of the *Roads Act 1993*, the road hereunder described is closed and the lands comprised therein cease to be public road and the rights of passage and access that previously existed in relation to the road is extinguished. Upon closing, title to the land, comprising the former public road, vests in the body specified in the Schedule hereunder.

The Hon NIALL BLAIR, MLC Minister for Lands and Water

Description

Parish – Wallaya; County – Camden Land District – Nowra; LGA – Shoalhaven

Road Closed: Lot 1 DP 1209376 subject to an easement for overhead power lines created by Deposited Plan DP 1209376. File No: 13/12265

Schedule

On closing, the land within Lot 1 DP 1209376 remains vested in Shoalhaven City Council as operational land for the purposes of the *Local Government Act 1993*.

Council Reference: 45232E (D15/203018)

NOTIFICATION OF CLOSING OF A ROAD

In pursuance of the provisions of the *Roads Act 1993*, the road hereunder described is closed and the lands comprised therein cease to be public road and the rights of passage and access that previously existed in relation to the road is extinguished. Upon closing, title to the land, comprising the former public road, vests in the body specified in the Schedule hereunder.

The Hon NIALL BLAIR, MLC Minister for Lands and Water

Description

Parish – Gregra; County – Ashburnham Land District – Molong; LGA – Cabonne

Road Closed: Lots 3–4 DP 1203086 File No: 12/03209

Schedule

On closing, the land within Lots 3–4 DP 1203086 remains vested in the State of New South Wales as Crown land.

NOTIFICATION OF CLOSING OF A ROAD

In pursuance of the provisions of the *Roads Act 1993*, the road hereunder described is closed and the lands comprised therein cease to be public road and the rights of passage and access that previously existed in relation to the road is extinguished. Upon closing, title to the land, comprising the former public road, vests in the body specified in the Schedule hereunder.

The Hon NIALL BLAIR, MLC Minister for Lands and Water

Description

Parish – Marrinumbla; County – Wallace Land District – Cooma; LGA – Snowy River

Road Closed: Lot 1 DP 1209931 File No: GB07H362:AD

Schedule

On closing, the land within Lot 1 DP 1209931 remains vested in the State of New South Wales as Crown land.

NOTIFICATION OF CLOSING OF A ROAD

In pursuance of the provisions of the *Roads Act 1993*, the road hereunder described is closed and the lands comprised therein cease to be public road and the rights of passage and access that previously existed in relation to the road is extinguished. Upon closing, title to the land, comprising the former public road, vests in the body specified in the Schedule hereunder.

The Hon NIALL BLAIR, MLC Minister for Lands and Water

Description

Parishes – Frost, Tomingley; County – Narromine Land District – Dubbo; LGA – Narromine

Road Closed: Lots 1–2 DP 1190892 (subject to easement/ right of carriageway created by Deposited Plan 1190892) File No: 12/04920

Schedule

On closing, the land within Lots 1-2 DP 1190892 remains vested in the State of New South Wales as Crown land.

NOTIFICATION OF CLOSING OF A ROAD

In pursuance of the provisions of the *Roads Act 1993*, the road hereunder described is closed and the lands comprised therein cease to be public road and the rights of passage and access that previously existed in relation to the road is extinguished. Upon closing, title to the land, comprising the former public road, vests in the body specified in the Schedule hereunder.

The Hon NIALL BLAIR, MLC Minister for Lands and Water

Description

Parishes – Cowrajago, Tumorrama, Childowla County – Buccleuch Land District – Tumut; LGA – Tumut, Gundagai

Road Closed: Lot 3 DP 1198052, (subject to easements created by Deposited Plan DP1198052)

Road Closed: Lot 1 DP 1198057 (subject to Right of Carriageway created by Deposited Plan DP 1198057) File No: 13/10793

Schedule

On closing, the land within Lot 3 DP 1198052, Lot 1 DP 1198057 remains vested in the State of New South Wales as Crown land.

NOTIFICATION OF CLOSING OF A ROAD

In pursuance of the provisions of the *Roads Act 1993*, the road hereunder described is closed and the lands comprised therein cease to be public road and the rights of passage and access that previously existed in relation to the road is extinguished. Upon closing, title to the land, comprising the former public road, vests in the body specified in the Schedule hereunder.

The Hon NIALL BLAIR, MLC Minister for Lands and Water

Description

Parish – Umang; County – Flinders Land District – Nyngan; LGA – Bogan

Road Closed: Lot 1 DP 1209770 File No: 09/11931:JT

Schedule

On closing, the land within Lot 1 DP 1209770 remains vested in the State of New South Wales as Crown land.

NOTIFICATION OF CLOSING OF A ROAD

In pursuance of the provisions of the *Roads Act 1993*, the road hereunder described is closed and the lands comprised therein cease to be public road and the rights of passage and access that previously existed in relation to the road is extinguished. Upon closing, title to the land, comprising the former public road, vests in the body specified in the Schedule hereunder.

The Hon NIALL BLAIR, MLC Minister for Lands and Water

Description

Parishes – Oberon, Minalong; County – Flinders Land District – Nyngan; LGA – Lachlan

Road Closed: Lot 1 DP 1209751 File No: 15/03598:JT

Schedule

On closing, the land within Lot 1 DP 1209751 remains vested in the State of New South Wales as Crown land.

NOWRA OFFICE

NOTIFICATION OF CLOSING OF A ROAD

In pursuance of the provisions of the *Roads Act 1993*, the road hereunder described is closed and the lands comprised therein cease to be public road and the rights of passage and access that previously existed in relation to the road is extinguished. Upon closing, title to the land, comprising the former public road, vests in the body specified in the Schedule hereunder.

The Hon NIALL BLAIR, MLC Minister for Lands and Water

Description

Parish – Wellington; County – Wellington Land District – Wellington; LGA – Wellington

Road Closed: Lot 1 DP 1206737 File No: 12/08114

Schedule

On closing, the land within Lot 1 DP 1206737 remains vested in the State of New South Wales as Crown land.

ORANGE OFFICE

NOTICE OF PURPOSE OTHER THAN THE DECLARED PURPOSE PURSUANT TO SECTION 34A (2) OF THE CROWN LANDS ACT 1989

Pursuant to section 34A (2) (b) of the *Crown Lands Act 1989*, the Crown reserve with the declared public purpose specified in Column 2 of the Schedule, is to be used or occupied for a purpose other than the declared purpose specified in Column 1 of the Schedule.

The Hon NIALL BLAIR, MLC Minister for Lands and Water

Schedule

Column 2

Column 1

Grazing & Recreation (Relevant Interest – Section 34A Licence 540186) Reserve No 753016 Public Purpose: Future Public Requirements Notified: 29 June 2007 File Reference: 14/07839

SYDNEY METROPOLITAN OFFICE

ROADS ACT 1993

ORDER

Transfer of a Crown Road to Council

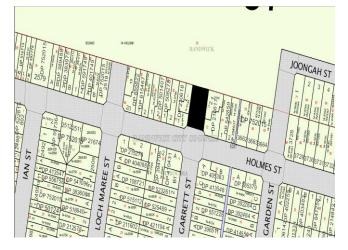
In pursuance of the provisions of section 151, *Roads Act* 1993, the Crown public road specified in Schedule 1 is transferred to the Roads Authority specified in Schedule 2, as from the date of publication of this notice and from that date the road specified in Schedule 1 ceases to be a Crown public road.

The Hon NIALL BLAIR, MLC Minister for Lands and Water

Schedule 1

Land District – Metropolitan Local Government Area – Randwick City Parish – Botany; County – Cumberland

Crown public road known as Garrett St at Maroubra as shown by solid black shading on the diagram hereunder.



Schedule 2

Roads Authority: Randwick City Council File No: 15/06549

TAMWORTH OFFICE

NOTIFICATION OF CLOSING OF A ROAD

In pursuance of the provisions of the *Roads Act 1993*, the road hereunder described is closed and the lands comprised therein cease to be public road and the rights of passage and access that previously existed in relation to the road is extinguished. Upon closing, title to the land, comprising the former public road, vests in the body specified in the Schedule hereunder.

The Hon NIALL BLAIR, MLC Minister for Lands and Water

Description

Parish – Ironbark; County – Darling Land District – Tamworth; LGA – Tamworth Regional

Road Closed: Lot 1 DP 1208348 (subject to right of carriageway created by Deposited Plan 1208348) File No: 07/1595

Schedule

On closing, the land within Lot 1 DP 1208348 both remains and becomes vested in the State of New South Wales as Crown land.

ALTERATION OF PURPOSE AND CONDITIONS OF A SPECIAL LEASE

It is hereby notified that in pursuance of the provisions of section 139 *Crown Lands Act 1989*, the purpose and conditions of the undermentioned Special Lease have been altered as shown.

The Hon NIALL BLAIR, MLC Minister for Lands and Water

> Land District – Gunnedah Parish – Boggabri County – Pottinger

The purpose of Special Lease 1961/27 Gunnedah, being the land contained within Folio Identifier 3/1/758128 has been altered from "erection of buildings and recreation (clubhouse and bowling greens)" to "urban services" effective from 8 July 2015.

The conditions previously annexed to Special Lease 1961/27 Gunnedah have been revoked and the following conditions have been annexed thereto.

Special Conditions Attached to Special Lease 1961/27 Gunnedah

- 1. In the conditions annexed to the lease, the expression "the Minister" means the Minister administering the *Crown Lands Act 1989* and any power, authority, duty or function conferred or imposed upon the Minister by or under those conditions may be exercised or performed either by the Minister or by such officers of the Department of Trade and Investment as the Minister may from time to time approve
- 2. For the purposes of this clause the term Lessor shall include Her Majesty the Queen, Her Heirs and Successors, the Minister and the agents, servants, employees and contractors of the Lessor, Her Majesty, Her Majesty's Heirs and Successors and the Minister.
- 3. The lessee covenants with the Lessor to indemnify and indemnified the Lessor from and against all claims for injury, loss or damage suffered by any person or body using or being in or upon the Premises or any adjoining land or premises of the Lessor arising out of the Holder's use of the Premises and against all liabilities for costs, charges and expenses incurred by the Lessor in respect of the claim of any such person or body except to the extent that any such claims and demands arise wholly from any negligence or wilful act or omission on the part of the Lessor.

The indemnity contained in this clause applies notwithstanding that this Lease authorised or required the lessee to undertake or perform the activity giving rise to any claim for injury, loss or damage. The lessee expressly agrees that the obligations of the Holder under this clause shall continue after the expiration or sooner determination of this Lease in respect of any act, deed, matter or thing occurring before such expiration or determination.

- 4. The rent of the lease shall be assessed in accordance with Schedule 5, *Crown Lands (Continued Tenures) Act 1989.*
- 5. The rent shall be due and payable annually in advance on 24 February in each year.
- 6. "GST" means any tax on goods and/or services, including any value-added tax, broad-based consumption tax or other similar tax introduced in Australia.

"GST law" includes any Act, order, ruling or regulation, which imposes or otherwise deals with the administration or imposition of a GST in Australia.

Notwithstanding any other provision of this Agreement:

If a GST applies to any supply made by either party under or in connection with this Agreement, the consideration provided or to be provided for that supply will be increased by an amount equal to the GST liability properly incurred by the party making the supply

If the imposition of a GST or any subsequent change in the GST law is accompanied by or undertaken in connection with the abolition of or reduction in any existing taxes, duties or statutory charges (in this clause "taxes"), the consideration payable by the recipient of the supply made under this Agreement will be reduced by the actual costs of the party making the supply that are reduced directly or indirectly as a consequence of the abolition of or reduction in taxes.

- 7. The lessee must pay all rates and taxes assessed on or in respect of the land leased during the currency of the lease.
- 8. The lessee must hold and use the land leased bona fide for the lessee's own exclusive benefit and shall not transfer, convey or assign the land or any portion thereof without having first obtained the written consent of the Minister.
- 9. The lessee must not enter into a sublease of the land leased unless the sublease specifies the purpose for which the land may be used under the sublease, and it is a purpose which is consistent with the purpose for which the land may be used under this lease.
- 10. If the lessee enters into a sublease of the land leased, the lessee must notify the Minister of the granting of the sublease within 28 days after it is granted.
- 11. The land leased must be used only for the purpose of Urban Services.
- 12. The lessee must maintain and keep in reasonable repair all improvements on the land leased during the currency of the lease and must permit the Minister or any person authorised by the Minister at all times to enter upon and examine the whole or any part of the land leased and the buildings or other improvements thereon.
- 13. The lessee must ensure that the land leased is kept in a neat and tidy condition to the satisfaction of the Commissioner and not permit refuse to accumulate on the land.

14. Upon termination or forfeiture of the lease the Commissioner may direct that the former lessee remove any structure or material from the land at his own cost and without compensation. Where such a direction has been given the former lessee must leave the land in a clean and tidy condition free from rubbish and debris.

TAREE OFFICE

NOTICE OF PURPOSE OTHER THAN THE DECLARED PURPOSE PURSUANT TO SECTION 34A (2) OF THE **CROWN LANDS ACT 1989**

Pursuant to section 34A (2) (b) of the Crown Lands Act 1989, the Crown reserve with the declared public purpose specified in Column 2 of the Schedule, is to be used or occupied for a purpose other than the declared purpose specified in Column 1 of the Schedule.

The Hon NIALL BLAIR, MLC Minister for Lands and Water

Schedule

Column 1

Column 2

Oyster Farming activities (Relevant Interest – S34A) Licence - RI 540177

Reserve No: 1012028 Public Purpose: access and public requirements, tourism purposes and environmental and heritage conservation. Notified: 4 August 2006 Reserve No: 1011268 Public Purpose: Future Public Requirements Notified: 3 February 2006 Reserve No: 56146 Public Purpose: From Sale or Lease generally Notified: 11 May 1923 File No: TE90H31

NOTICE OF PURPOSE OTHER THAN THE DECLARED PURPOSE PURSUANT TO SECTION 34A (2) OF THE **CROWN LANDS ACT 1989**

Pursuant to section 34A (2) (b) of the Crown Lands Act 1989, the Crown reserve with the declared public purpose specified in Column 2 of the Schedule, is to be used or occupied for a purpose other than the declared purpose specified in Column 1 of the Schedule.

The Hon NIALL BLAIR, MLC Minister for Lands and Water

Schedule

Column 2

Stormwater Retention Basin Reserve No 79093 & Drainage (Relevant Interest -S34A Licence 549414)

Public Purpose: Future **Public Requirements** Notified: 16 November 1956 File Reference: 15/02796

NOTICE OF PURPOSE OTHER THAN THE DECLARED PURPOSE PURSUANT **TO SECTION 34A (2) OF THE CROWN LANDS ACT 1989**

Pursuant to section 34A(2)(b) of the Crown Lands Act 1989, the Crown reserve with the declared public purpose specified in Column 2 of the Schedule, is to be used or occupied for a purpose other than the declared purpose specified in Column 1 of the Schedule.

The Hon NIALL BLAIR, MLC Minister for Lands and Water

Schedule

Column 2

Column 1

Oyster Farming activities (Relevant Interest – S34A) Licence – RI 550797

Reserve No: 1012028 Public Purpose: access and public requirements, tourism purposes and environmental and heritage conservation.

Notified: 4 August 2006

Reserve No: 1011268 Public Purpose: Future Public Requirements Notified: 3 February 2006

Reserve No: 56146 Public Purpose: From Sale or Lease generally Notified: 11 May 1923 File No: 09/03795

WAGGA WAGGA OFFICE

APPOINTMENT OF TRUST BOARD MEMBERS

Pursuant to section 93 of the Crown Lands Act 1989, the persons whose names are specified in Column 1 of the Schedule hereunder are appointed, for the terms of office specified in that Column, as members of the trust board for the reserve trust specified opposite thereto in Column 2, which has been established and appointed as trustee of the reserve referred to opposite thereto in Column 3 of the Schedule.

The Hon NIALL BLAIR, MLC Minister for Lands and Water

Schedule

Column 1	Column 2	Column 3
Rita BOWLER (re-appointment) For a term commencing the date of this notice and expiring 30 November 2019.	Holbrook Racecourse Trust	Reserve No 36150 Public Purpose: Athletic Sports, Racecourse Notified: 25 July 1903 File Reference: WA80R77-02

Column 1

WESTERN REGION OFFICE

APPOINTMENT OF ADMINISTRATOR TO MANAGE A COMMON TRUST

Pursuant to section 48, *Commons Management Act 1989*, the person specified in Column 1 of the Schedule hereunder, is appointed as administrator for the term also specified in Column 1, of the trust specified opposite hereto in Column 2, which is trustee of the common referred to in Column 3 of the Schedule

The Hon NIALL BLAIR, MLC Minister for Lands and Water

Schedule

Column 1	Column 2	Column 3
Shaun BARKER	Goodooga Common Trust	Reserve: 35. Public Purpose:
For a term commencing		Temporary Common. Notified: 28 July 1879.
2 August 2015 and expiring 1 February 2016.	expiring bruary	Reserve: 16047. Public Purpose: Temporary Commonage. Notified: 8 August 1892
		Reserve: 72693. Public Purpose: Addition to Commonage. Notified: 14 May 1948
		Reserve: 83770. Public Purpose: Commonage. Notified: 16 March 1962. File Reference:

NOTICE OF PURPOSE OTHER THAN THE DECLARED PURPOSE PURSUANT TO SECTION 34A (2) OF THE CROWN LANDS ACT 1989

WL86R34-2

Pursuant to section 34A (2) (b) of the *Crown Lands Act 1989*, the Crown reserve with the declared public purpose specified in Column 2 of the Schedule, is to be used or occupied for a purpose other than the declared purpose specified in Column 1 of the Schedule.

The Hon NIALL BLAIR, MLC Minister for Lands and Water

Schedule

Column 2

Reserve No 562

Column 1

Access & Bore (Relevant Interest – S34A Licence 553929)

Public Purpose: Travelling Stock Notified: 15 December 1884 File Reference: 15/05679 Reserve No 9475 Public Purpose: Travelling Stock Notified: 10 August 1889 File Reference: 15/05679 Reserve No 71522 Public Purpose: Commonage Addition Notified: 25 May 1945 File Reference: 15/05679 Reserve No 567 Public Purpose: Camping, Water Notified: 26 November 1883 File Reference: 15/05679

ERRATUM

In the notification appearing in the *New South Wales Government Gazette* of 17 July 2015, folios 2204–2206, appearing under the heading "Alteration of Purpose/ Conditions of A Western Lands Lease", (being Western Lands Lease 6007) the folio identifier should read:

Folio Identifier 3531/765824

GRANTING OF A WESTERN LANDS LEASE

It is hereby notified that under the provisions of section 28A of the *Western Lands Act 1901*, the Western Lands Leases of the lands specified in the following Schedule have been granted to the undermentioned persons.

The leases are subject to the provisions of the *Western Lands Act 1901* and the Regulations thereunder. The land is to be used only for the purpose of **Residence**.

Initial rent will be \$100.00 per annum and re-assessed thereafter annually on 1st April of each year.

The Conditions and Reservations annexed to such leases are those Conditions published in the *New South Wales Government Gazette* of 20 March 2009, folios 1416–1418 (identified by a *) or *New South Wales Government Gazette* of 25 May 2007, folios 2974–2975 (identified by a #).

All amounts due and payable to the Crown *must* be paid to the Department of Industry, Skills and Regional Development by the due date.

The Hon NIALL BLAIR, MLC Minister for Lands and Water

WLL No	Name of Lessee	File No	Folio identifier	Area m ²	Term of Lease	
					From	То
15008*	Sandra Margaret KATES and Geoffrey Raymond KATES	07/5270	354/1076808	2417	19 June 2015	18 June 2035
15020#	Sharyn Judith GODWIN	07/5525	120/1076806	1992	22 July 2015	21 July 2035
15048#	Eileen Margaret WILSON	08/0038	102/1076808	2732	15 July 2015	14 July 2035
15238*	Patricia SHIPWAY and Bryan McMASTER	14/06094	68/1063047	2206	15 July 2015	14 July 2035
16123*	Peter MILAS	08/5567	9/1120765	2367	16 July 2015	15 July 2035
16149#	Mile PAVIC	08/6074	11/1120765	2024	21 July 2015	20 July 2035
16268#	Brian McMILLAN	08/11495	6/1073508	2610	22 July 2015	21 July 2035

Administrative District – Walgett North; Shire – Walgett Parish – Wallangulla/Mebea; County – Finch

Water Notices

WATER ACT 1912

Application under Part 8 of the *Water Act 1912*, being within a proclaimed (declared) local area under section 5 (4) of the Act. An application for an approval under section 167 (1) of Part 8 of the *Water Act 1912*, has been received as follows:

Murray River Valley

JOHN DESMOND DELANY for a levee (existing) on the Murray River floodplain on Lot 12 DP 1159965, Parish Gulpa, County Cadell, for the prevention of inundation of land by floodwaters (ref: 50CW805751).

Any inquiries should be directed to (03) 5898 3939. Written objections from any local occupier or statutory authority, specifying grounds and how their interests are affected, must be lodged with the NSW Department of Primary Industries Water, PO Box 205, Deniliquin NSW 2710, within 28 days of the date of this publication.

JANE TAYLOR Water Regulation Officer

WATER ACT 1912

An application for a licence under section 10 of the *Water Act 1912*, as amended, has been received as follows:

ROBERT SATNAM SINGH GREWAL AND RAVINDER SINGH GREWAL, for a pump on an Unnamed Watercourse on Lot 22 DP 582699, Parish of Corindi, County of Fitzroy, for conservation of water and irrigation purposes (10 megalitres). New Licence. Entitlement by way of permanent transfer (Ref: GRA6323732).

Any enquiries should be directed to (02) 6641 6500. Written objections from any local occupier or statutory authority, specifying grounds and how their interests are affected, must be lodged with DPI Water, Locked Bag 10, Grafton NSW 2460, within the 28 days of this publication.

M BONNER Water Regulation Officer

Other Government Notices

ANTI-DISCRIMINATION ACT 1977

Exemption Order

Under section 126 of the *Anti-Discrimination Act 1977*, an exemption is granted from sections 8 and 51 of the *Anti-Discrimination Act 1977*, to the University of Sydney to implement a Merit Appointment Scheme under which faculties and professional service units have access to internal financial subsidies to support the employment of Aboriginal and Torres Strait Islander (ATSI) academic and general employees of The University of Sydney.

This exemption will remain in force for a period of three years from the date given in this Order.

The University of Sydney is to provide an annual compliance report to the Anti-Discrimination Board of New South Wales which sets out the number of ATSI academic and general employees that have been employed under this Merit Appointment Scheme.

Subject to reporting conditions.

Dated this 18th day of June 2015

STEPAN KERKYASHARIAN AO President Anti-Discrimination Board of NSW

ASSOCIATIONS INCORPORATION ACT 2009

Cancellation of Incorporation Pursuant to Section 74

Take notice that the incorporation of the following associations is cancelled by this notice pursuant to section 74 of the *Associations Incorporation Act 2009*.

5 ACRES NOW INCORPORATED	INC9882400
APEX CLUB OF BOOROWA INC	Y0548325
EMMAVILLE SHOOTING COMPLEX INCORPORATED	INC9879327
HANGING ROCK SPORTING CLUBS INCORPORATED	INC9888205
HD YOUTH ALLIANCE INCORPORATED	INC1300038
HENTY PRIMARY HEALTH PLANNING COMMITTEE INCORPORATED	INC9897072
MAKE TODAY COUNT INC	Y0220813
MLC SCHOOL PARENTS AND FRIENDS ASSOCIATION INCORPORATED	INC9874536
NEWTRAIN INCORPORATED	Y0146302
PENSHURST LADIES PROBUS CLUB INCORPORATED	Y2690606
SIGN A RAMA OWNERS ASSOCIATION (NSW) INCORPORATED	INC9887337

Cancellation is effective as at the date of gazettal.

Dated 22nd day of July 2015.

JODIE MATHESON Delegate of the Commissioner NSW Fair Trading

ASSOCIATIONS INCORPORATION ACT 2009

Cancellation of Incorporation Pursuant to Section 76

Take notice that the incorporation of the following associations is cancelled by this notice pursuant to section 76 of the *Associations Incorporation Act 2009*.

ADVENTURE AND SAFARI INDUSTRY ASSOCIATION OF NSW INCORPORATED	INC9891536
AMERICAN SOCIETY INC	Y1386515
AUSTRALIAN CHINESE NATIONAL DAY CELEBRATION ORGANISING COMMITTEE INCORPORATED	INC9891466
AUSTRALIAN CHINESE PROFESSIONALS ASSOCIATION INCORPORATED	INC9890269
AUSTRALIAN CHINESE RESTAURATEUR ASSOCIATION INCORPORATED	INC9890952
AUSTRALIAN COLLEGE OF ENERGY AUDITORS INCORPORATED	INC9890725
AUSTRALIAN COPYRIGHT CARE INCORPORATED	INC9890277
AUSTRALIAN DAY POLISH CULTURE FESTIVAL INCORPORATED	INC9890459
AUSTRALIAN EQUINE LIVING HISTORY GROUP INCORPORATED	INC9890449
AUSTRALIAN FIRE EDUCATION ASSOCIATION INCORPORATED	INC9891420
AUSTRALIAN FREE FLIGHT PILOTS ASSOCIATION INC	INC9890897
AUSTRALIAN FREE GROUP INCORPORATED	INC9890914
AUSTRALIAN FUJIAN BUSINESSMAN ASSOCIATION INCORPORATED	INC9891255
AUSTRALIAN HISTORICAL SWORDPLAY FEDERATION INCORPORATED	INC9878838
AUSTRALIAN HOSPITALITY WAREWASHING ASSOCIATION INCORPORATED	INC9889905
AUSTRALIAN INTERNATIONAL YOUTH DEVELOPMENT ASSOCIATION INCORPORATED	INC9890168

Government Notices

AUSTRALIAN JUSTICE ADVOCACY CENTRE INCORPORATED	INC9890538	BEN SAN LEPROSY & ASIAN RELIEF ASSOCIATION INCORPORATED	INC9887764
AUSTRALIAN LEBANESE FRIENDS OF OMMAL PARTY INCORPORATED	INC9890244	BENCHTOP STERILIZER ASSOCIATION INCORPORATED	INC9891037
AUSTRALIAN LIGHTNING SPRINT RACING ASSOCIATION	INC9877476	BERKELEY NETBALL CHEETAHS INCORPORATED	INC9890491
INCORPORATED		BIBLE FREE GIFT INCORPORATED	INC9888309
AUSTRALIAN LONG DISTANCE OWNERS & DRIVERS ASSOCIATION (INC9889927	BIDJADA INCORPORATED	INC9887988
NSW) INCORPORATED	INC9889989	BIG GUNS TOUCH FOOTBALL CLUB INCORPORATED	INC9888065
HEALTH SOCIETY INCORPORATED	1110 900 990 9	BLACK BOX INCORPORATED	INC9888191
AUSTRALIAN MULTICULTURAL HEALTH SOCIETY INCORPORATED	INC9889989	BLACKTOWN ISLAMIC ASSOCIATION INCORPORATED	INC9889181
AUSTRALIAN RS CLASS ASSOCIATION INCORPORATED	INC9889998	BLAXLAND HIGH SCHOOL AND COMMUNITY SPORTS CENTRE INCORPORATED	INC9888106
AUSTRALIAN WULINFENG ASSOCIATION INCORPORATED	INC9891073	BMS EX STUDENTS ASSOCIATION	INC9887950
AUTISM ACTION INCORPORATED	INC9891223	SYDNEY & BMSOG ASSOCIATION	11(0)007700
AVUSTURALYA ALEVILERBIRLIGI	INC9890638	SYDNEY INCORPORATED	
EGITIM VE ARASTIRMA MERKEZI INCORPORATED		MACARTHUR TOUCH ASSOCIATION INCORPORATED	INC9889714
AZERBAIJAN DOSLUK EVI INCORPORATED	INC9888162	PULMONARY HYPERTENSION NEW SOUTH WALES INCORPORATED	INC9888226
BACPA (BANGLADESH ASSOCIATION	INC9891232	SHINE CHORUS INC	INC9888813
FOR CREATIVE & PERFORMING ARTS) INCORPORATED		SNOWY MOUNTAINS TRAIL HORSE RIDERS INCORPORATED	INC9888145
BALINA ART SHARE INCORPORATED	INC9890696	TIERRA LEJANA INCORPORATED	INC9887309
BALMORAL KAYAK CLUB INCORPORATED	INC9888292	Cancellation is effective as at the date of ga	zettal.
BANGLADESH CULTURAL	INC9890856	Dated this 24th day of July 2015	
ASSOCIATION OF AUSTRALIA INCORPORATED		CHRISTINE GOWLAND Delegate of the Commissioner	
BANGLADESH ISLAMIC WELFARE SOCIETY INCORPORATED	INC9889838	NSW Fair Trading	
BANGLADESH JATIOTABADI	INC9890176	ASSOCIATIONS INCORPORATION	N ACT 2009
JUBODAL AUSTRALIA INCORPORATED		Cancellation of Association Pursuant to	Section 76
BANKSTOWN WILDCATS	INC9888790	ERRATUM	
INCORPORATED		The notice that appeared in the New South We	
BARRABA SOCCER CLUB INCORPORATED	Y1775110	<i>Gazette</i> No 56 dated 3 July 2015, cancelling AMATEUR SWIMMING & LIFE SAVIN Y0185338 was published in error.	
BASBHUMI MONCHO INCORPORATED	INC9888664	The above association remains an Incorpora	
BBM 4WD CLUB INCORPORATED	INC9888701	under the Associations Incorporation Act 2	009.
BEACH SOCCER FEDERATION NEW SOUTH WALES INCORPORATED	INC9890247	This notice corrects that error. Dated this 24th day of July 2015	
BECOMING MOTHERS INCORPORATED	INC9888301	CHRISTINE GOWLAND Delegate of the Commissioner	
BEMBOKA COMMUNITY CENTRE INCORPORATED	INC9889960	NSW Fair Trading	

ASSOCIATIONS INCORPORATION ACT 2009

Cancellation of Registration Pursuant to Section 80

Take notice that CABRAMATTA COMMUNITY CENTRE INC (Y0040031) became registered under the *Corporations Act 2001* as CABRAMATTA COMMUNITY CENTRE LIMITED – ACN 605 945 748, a public company limited by guarantee on the first day of July 2015 and accordingly its registration under the *Associations Incorporation Act 2009* is cancelled as of that date.

Date: 21 July 2015

JODIE MATHESON Delegate of the Commissioner NSW Fair Trading

GEOGRAPHICAL NAMES ACT 1966

Pursuant to the provisions of section 10 of the *Geographical* Names Act 1966, the Geographical Names Board has this day assigned the name listed hereunder as a geographical name.

Hayes Gully for a watercourse contained within Lot 6 DP 750091 and crossing Bedwell Downs Road, situated within the locality of Yetman.

The position and extent for this feature are recorded and shown within the Geographical Names Register of New South Wales. This information can be accessed through the Board's website at <u>www.gnb.nsw.gov.au</u>.

D MOONEY Chairman Geographical Names Board

GEOGRAPHICAL NAMES ACT 1966

Pursuant to the provisions of section 10 of the *Geographical* Names Act 1966, the Geographical Names Board has this day assigned the name listed hereunder as a geographical name.

Joseph Maxwell Park for a reserve located at the intersection of Champion Crescent and Scenic Drive in the suburb of Gillieston Heights.

The position and extent for this feature are recorded and shown within the Geographical Names Register of New South Wales. This information can be accessed through the Board's website at <u>www.gnb.nsw.gov.au</u>.

D MOONEY Chairman Geographical Names Board

GEOGRAPHICAL NAMES ACT 1966

Pursuant to the provisions of section 10 of the *Geographical* Names Act 1966, the Geographical Names Board has this day assigned the name listed hereunder as a geographical name.

Neville Howse VC Rest Area for a reserve located at the intersection of Glenwarrin Road and Ellenborough Falls Road, 17 kms west of Comboyne in the locality of Elands.

The position and extent for this feature are recorded and shown within the Geographical Names Register of New South Wales. This information can be accessed through the Board's website at <u>www.gnb.nsw.gov.au</u>.

D MOONEY Chairman Geographical Names Board

GEOGRAPHICAL NAMES ACT 1966

Pursuant to the provisions of section 14 of the *Geographical* Names Act 1966, the Geographical Names Board has this day discontinued the name listed hereunder as a geographical name.

James Leslie Reserve for a reserve located at the intersection of Champion Crescent and Scenic Drive in the suburb of Gillieston Heights.

The position and extent for this feature are recorded and shown within the Geographical Names Register of New South Wales. This information can be accessed through the Board's website at <u>www.gnb.nsw.gov.au</u>.

D MOONEY Chairman Geographical Names Board

HEALTH ADMINISTRATION ACT 1982

LAND ACQUISITION (JUST TERMS COMPENSATION) ACT 1991

ERRATUM

In the *New South Wales Government Gazette* of 5 March 2015, folio 688, under the heading of "Health Administration Act 1982 Land Acquisition (Just Terms Compensation) Act 1991" the notation under the Schedule should be as follows:

Land

All that piece or parcel of land situated at Turvey Park in the Wagga Wagga Local Government area, Parish of South Wagga Wagga, County of Wynyard comprised in Lot 5 in DP 1201732 being part of the land in Certificate of Title 3/854409 and easement to drain water shown as "proposed easement to drain water and sewage 3.5 wide" in Deposited Plan 1201732 being part of the land in Certificate of Title 3/854409.

HOUSING ACT 2001

ROADS ACT 1993

PROCLAMATION

His Excellency General The Honourable David Hurley, Companion of the Order of Australia, Distinguished Service Cross, (Retired), Governor of the State of New South Wales in the Commonwealth of Australia

I, General The Honourable David Hurley AC DSC (Ret'd), Governor of the State of New South Wales in the Commonwealth of Australia, with the advice of the Executive Council, on the recommendation of the Minister for Family and Community Services, and in pursuance of section 13 of

the *Roads Act 1993*, do, by this my Proclamation, dedicate as public roads the land referred to in the Schedule of this Proclamation.

Signed and sealed at Sydney, this 1st day of July 2015.

By His Excellency's Command,

BRAD HAZZARD, MP Minister for Family and Community Services

GOD SAVE THE QUEEN!

Schedule

The Land shown as Minchin Place, extension of Roberts Way, extension of Fletcher Street and pathway between lots 315 and 316 on the plan of land at Kooringal, in the Local Government Area of Wagga Wagga, Parish of South Wagga Wagga, County of Wynyard registered in the Land and Property Information NSW as Deposited Plan No 830966.

HOUSING ACT 2001

ROADS ACT 1993

PROCLAMATION

His Excellency General the Honourable David Hurley, Companion of the Order of Australia, Distinguished Service Cross, (Retired), Governor of the State of New South Wales in the Commonwealth of Australia

I, General The Honourable David Hurley AC DSC (Ret'd), Governor of the State of New South Wales in the Commonwealth of Australia, with the advice of the Executive Council, on the recommendation of the Minister for Family and Community Services, and in pursuance of section 13 of the *Roads Act 1993*, do, by this my Proclamation, dedicate as public roads the land referred to in the Schedule of this Proclamation.

Signed and sealed at Sydney, this 1st day July 2015.

By His Excellency's Command,

BRAD HAZZARD, MP Minister for Family and Community Services

GOD SAVE THE QUEEN!

Schedule

The Land shown as an extension of O'Hara Place and Pathway between lots 424 and 425 on the plan of land at Kooringal, in the Local Government Area of Wagga Wagga, Parish of South Wagga Wagga, County of Wynyard registered in the Land and Property Information NSW as Deposited Plan No 831144.

HOUSING ACT 2001

ROADS ACT 1993

PROCLAMATION

His Excellency General The Honourable David Hurley, Companion of the Order of Australia, Distinguished Service Cross, (Retired), Governor of the State of New South Wales in the Commonwealth of Australia

I, General The Honourable David Hurley AC DSC (Ret'd), Governor of the State of New South Wales in the Commonwealth of Australia, with the advice of the Executive Council, on the recommendation of the Minister for Family

and Community Services, and in pursuance of section 13 of the *Roads Act 1993*, do, by this my Proclamation, dedicate as a public road the land referred to in the Schedule of this Proclamation.

Signed and sealed at Sydney, this 1st day of July 2015.

By His Excellency's Command,

BRAD HAZZARD, MP Minister for Family and Community Services

GOD SAVE THE QUEEN!

Schedule

The Land shown as Bentley Place on the plan of land at Wagga Wagga, in the Local Government area of Wagga Wagga, Parish of South Wagga Wagga, County of Wynyard registered at the Land and Property Information NSW as Deposited Plan No 818908.

HOUSING ACT 2001

ROADS ACT 1993

PROCLAMATION

His Excellency General The Honourable David Hurley, Companion of the Order of Australia, Distinguished Service Cross, (Retired), Governor of the State of New South Wales in the Commonwealth of Australia

I, General The Honourable David Hurley AC DSC (Ret'd), Governor of the State of New South Wales in the Commonwealth of Australia, with the advice of the Executive Council, on the recommendation of the Minister for Family and Community Services, and in pursuance of section 13 of the *Roads Act 1993*, do, by this my Proclamation, dedicate as public roads the land referred to in the Schedule of this Proclamation.

Signed and sealed at Sydney, this 1st day of July 2015.

By His Excellency's Command,

BRAD HAZZARD, MP

Minister for Family and Community Services

GOD SAVE THE QUEEN!

Schedule

The Land shown as Roberts Way and O'Hara Place on the plan of land at Kooringal, in the Local Government Area of Wagga Wagga, Parish of South Wagga Wagga, County of Wynyard registered in the Land and Property Information NSW as Deposited Plan No 815529.

HOUSING ACT 2001

ROADS ACT 1993

PROCLAMATION

His Excellency General The Honourable David Hurley, Companion of the Order of Australia, Distinguished Service Cross, (Retired), Governor of the State of New South Wales in the Commonwealth of Australia

I, General The Honourable David Hurley AC DSC (Ret'd), Governor of the State of New South Wales in the Commonwealth of Australia, with the advice of the Executive Council, on the recommendation of the Minister for Family

and Community Services and in pursuance of section 13 of the *Roads Act 1993*, do, by this my Proclamation, dedicate as a public road the land referred to in the Schedule of this Proclamation.

Signed and sealed at Sydney, this 1st day of July 2015.

By His Excellency's Command,

BRAD HAZZARD, MP Minister for Family and Community Services

GOD SAVE THE QUEEN!

Schedule

The Land known as Abelia Court and shown as Road 10.5 wide and variable on the plan of land at Dubbo, in the Local Government Area of Dubbo, Parish of Dubbo, County of Gordon registered in the Land and Property Information NSW as Deposited Plan No 814052.

HOUSING ACT 2001

ROADS ACT 1993

PROCLAMATION

His Excellency General The Honourable David Hurley, Companion of the Order of Australia, Distinguished Service Cross, (Retired), Governor of the State of New South Wales in the Order of Australia

I, General The Honourable David Hurley AC DSC (Ret'd), Governor of the State of New South Wales in the Commonwealth of Australia, with the advice of the Executive Council, on the recommendation of the Minister for Family and Community Services, and in pursuance of section 13 of the *Roads Act 1993*, do, by this my Proclamation, dedicate as a public road the land referred to in the Schedule of this Proclamation.

Signed and sealed at Sydney, this 1st day of July 2015.

By His Excellency's Command,

BRAD HAZZARD, MP Minister for Family and Community Services

GOD SAVE THE QUEEN!

Schedule

The Land shown as Fletcher Street on the plan of land at Kooringal, in the Local Government Area of Wagga Wagga, Parish of South Wagga Wagga, County of Wynyard registered in the Land and Property Information NSW as Deposited Plan No 808331.

HOUSING ACT 2001

ROADS ACT 1993

PROCLAMATION

His Excellency General The Honourable David Hurley, Companion of the Order of Australia, Distinguished Service Cross, (Retired), Governor of the State of New South Wales in the Commonwealth of Australia

I, General The Honourable David Hurley AC DSC (Ret'd), Governor of the State of New South Wales in the Commonwealth of Australia, with the advice of the Executive Council, on the recommendation of the Minister for Family

and Community Services, and in pursuance of section 13 of the *Roads Act 1993*, do, by this my Proclamation, dedicate as a public road the land referred to in the Schedule of this Proclamation.

Signed and sealed at Sydney, this 1st day of July 2015.

By His Excellency's Command,

BRAD HAZZARD, MP Minister for Family and Community Services

GOD SAVE THE QUEEN!

Schedule

The Land shown as Rotherham Street on the plan of land at Tumbi Umbi, in the Local Government Area of Wyong, Parish of Tuggerah, County of Northumberland registered in the Land and Property Information NSW as Deposited Plan No 747650.

HOUSING ACT 2001

ROADS ACT 1993

PROCLAMATION

His Excellency General The Honourable David Hurley, Companion of the Order of Australia, Distinguished Service Cross, (Retired), Governor of the State of New South Wales in the Commonwealth of Australia

I, General The Honourable David Hurley AC DSC (Ret'd), Governor of the State of New South Wales in the Commonwealth of Australia, with the advice of the Executive Council, on the recommendation of the Minister for Family and Community Services, and in pursuance of section 13 of the *Roads Act 1993*, do, by this my Proclamation, dedicate as public roads the land referred to in the Schedule of this Proclamation.

Signed and sealed at Sydney, this 1st day of July 2015.

By His Excellency's Command,

BRAD HAZZARD, MP Minister for Family and Community Services

GOD SAVE THE QUEEN!

Schedule

The Land shown as Spears Drive, Burge Place, Jane Court, Salter Drive and Pinnaroo Place on the plan of land at Dubbo, in the Local Government Area of Dubbo, Parish of Dubbo, County of Gordon registered in the Land and Property Information NSW as Deposited Plan No 705991.

HOUSING ACT 2001

ROADS ACT 1993

PROCLAMATION

His Excellency General The Honourable David Hurley, Companion of the Order of Australia, Distinguished Service Cross, (Retired), Governor of the State of New South Wales in the Commonwealth of Australia

I, General The Honourable David Hurley AC DSC (Ret'd), Governor of the State of New South Wales in the Commonwealth of Australia, with the advice of the Executive Council, on the recommendation of the Minister for Family

and Community Services, and in pursuance of section 13 of the *Roads Act 1993*, do, by this my Proclamation, dedicate as public roads the land referred to in the Schedule of this Proclamation.

Signed and sealed at Sydney, this 1st day July 2015.

By His Excellency's Command,

BRAD HAZZARD, MP Minister for Family and Community Services

GOD SAVE THE QUEEN!

Schedule

The Land shown as Bradford Drive, Woodward Street, Yarrowlow Street, Butler Place, Grunsell Crescent, Strathallan Crescent, Ball Place, Kirke Place, Hawkins Place, Teece Place and road widening on the plan of land at Bradfordville, in the Local Government Area of Goulburn, Parish of Narrangarril, County of Argyle registered in the Land and Property Information NSW as Deposited Plan No 735741.

LOCAL GOVERNMENT ACT 1993

Cancellation of Registration of Party

It is hereby notified that pursuant to section 320 of the *Local Government Act 1993* that the registration of the following party is cancelled effective as at 15 July 2015:

The Parramatta Independents

Date: 16 July 2015

COLIN BARRY Electoral Commissioner NSW Electoral Commission Level 25, 201 Kent Street Sydney 2000

PARLIAMENTARY ELECTORATES AND ELECTIONS ACT 1912

Cancellation of Registration of Party

It is hereby notified that pursuant to section 66I of the *Parliamentary Electorates and Elections Act 1912* that the registration of the following parties are cancelled effective as at 15 July 2015:

Australian Democrats (NSW Division) Australian Motorist Party No Land Tax Campaign Unity Party

Date: 16 July 2015

COLIN BARRY Electoral Commissioner NSW Electoral Commission Level 25, 201 Kent Street Sydney 2000

POISONS AND THERAPEUTIC GOODS REGULATION 2008

ORDER

Restoration of Drug Authority

In accordance with the provisions of clause 175 (1) of the *Poisons and Therapeutic Goods Regulation 2008*, a direction has been issued that the Order that took effect on and from 26 October 2001 prohibiting Dr Renato DI MASCIO (MED0001167583) of 157 Military Road, Guildford NSW 2161 from supplying or having possession of a drug of addiction as authorised by clause 103 of the *Poisons and Therapeutic Goods Regulation 1994* and issuing a prescription for a drug of addiction as authorised by clause 79 of the *Poisons and Therapeutic Goods Regulation 1994*, for the purposes of his profession as a medical practitioner, shall cease to operate from 24 July 2015.

Dated at Sydney, 21 July 2015

Dr MARY FOLEY Secretary NSW Health

COUNCIL NOTICES

BALLINA SHIRE COUNCIL

LOCAL GOVERNMENT ACT 1993 Section 50

Dedication of Land as Public Reserve

Notice is hereby given that in accordance with section 50 of the *Local Government Act 1993* and the statement of intention on Transmission Application Dealing Number C40219, the land owned by Ballina Shire Council and described in the Schedule below is dedicated a Public Reserve.

PAUL HICKEY, General Manager, Ballina Shire Council, PO Box 450, Ballina NSW 2478

Schedule

Whole of Lots 11, 12 and 13 in DP 11687 being land situated at 73–75 Ballina Street, Lennox Head. [8060]

BALLINA SHIRE COUNCIL

LOCAL GOVERNMENT ACT 1993 Section 50

Dedication of Land as Public Reserve

Notice is hereby given that in accordance with section 50 of the *Local Government Act 1993* and the statement of intention on Deposited Plan 29654, the land owned by Ballina Shire Council and described in the Schedule below is dedicated a Public Reserve.

PAUL HICKEY, General Manager, Ballina Shire Council, PO Box 450, Ballina NSW 2478

Schedule

Whole of Lot 121 in DP 29564 being land situated between Dress Circle Drive and Allens Parade, Lennox Head.

[8061]

BLUE MOUNTAINS CITY COUNCIL

ROADS ACT 1993 Section 10

Notice of Dedication of Land as Public Road

Notice is hereby given by the Council of the City of Blue Mountains that it has acquired Lots 1 and 2 in DP 1205683 and Lots 101 and 102 in DP 1203413 and that in accordance with section 10 of the *Roads Act 1993* the lands described in the schedule below is hereby dedicated as public road.

Dated at Katoomba this 21st day of July 2015.

ROBERT KEITH GREENWOOD, General Manager, Blue Mountains City Council, Locked Bag 1005, Katoomba NSW 2780.

Schedule

All of that land being Lot 2 in Deposited Plan 1205683; Lot 102 in Deposited Plan 1203413 [8062]

EUROBODALLA SHIRE COUNCIL

ROADS ACT 1993

Public Road Dedication

Notice is hereby given that Eurobodalla Shire Council in pursuance of section 10 of the *Roads Act 1993* dedicates the Council-owned land described in the Schedule below as public road.

Dr CATHERINE DALE, General Manager, Eurobodalla Shire Council

Schedule 1

Lot 1 DP 1197070 Lot 2 DP 1197070 (Ref No E14.8142)

[8063]

FORBES SHIRE COUNCIL

ROADS ACT 1993 Section 10

Dedication of Land as Public Road

Notice is hereby given by Forbes Shire Council, pursuant to section 10 of the *Roads Act 1993*, that the land described in the Schedule below is hereby dedicated as public road.

Dated: 22 July 2015

BRIAN STEFFEN, General Manager

Schedule

Lot 22 in Deposited Plan 1203980

[8064]

[8066]

KOGARAH CITY COUNCIL

LOCAL GOVERNMENT ACT 1993 Sections 50 (1) and 50 (4)

Notification of Vesting of Land

Notice is hereby given pursuant to sections 50 (1) and 50 (4) of the *Local Government Act 1993* that the land described in the Schedule below is vested in Kogarah City Council.

PAUL WOODS, General Manager, Kogarah City Council, Locked Bag 8, Kogarah NSW 2217.

Schedule A

Lot E in Deposited Plan 373733 shown in this plan as Public Garden and Recreation Space. [8065]

NARROMINE SHIRE COUNCIL

PESTICIDE REGULATION 2009

Pesticide Use Notification Plan 2015

Narromine Shire Council has finalised its Pesticide Use Notification Plan 2015 as required by, and in accordance with, the *Pesticides Regulation 2009*.

The plan sets out how the plan will operate in Narromine Shire Council's area.

The plan may be viewed at Council's office, 124 Dandaloo St, Narromine NSW 2821 or at <u>www.narromine.nsw.gov.au</u>.

GREGORY LAMONT, General Manager

MANLY COUNCIL

LOCAL GOVERNMENT ACT 1993

ERRATUM

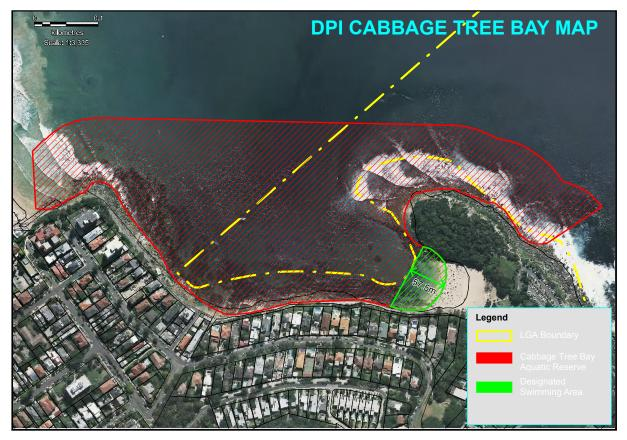
The notice published in the *New South Wales Government Gazette* No 56 of 3 July 2015 at page 2133, titled "Local Government Act 1993 Sections 632 and 633 Notification of Designated Swimming Zone" should have read as set out below.

LOCAL GOVERNMENT ACT 1993 Sections 632 and 633

Notification of Designated Swimming Zone

Notice is hereby given that Manly Council, in pursuance of sections 632 and 633 of the *Local Government Act 1993*, has decided to control and regulate by notices erected by the Council the use of Cabbage Tree Bay and, in particular, the shared usage of Cabbage Tree Bay Aquatic Reserve, as follows:

- 1. A designated swimming zone shall be established on a trial basis in the area seaward of Shelly Beach to a distance of approximately 57.5 metres off the beach as shown on the plan set out below.
- 2. The taking into and use of boats and other seacraft in the designated swimming zone will be prohibited.
- 3. Notices are to be erected by Council at or near the foreshore of Shelly Beach as well as on buoys attached to the seabed floor at various points at the outer seaward limits of the designated swimming zone.
- 4. The designated swimming zone shall commence on 1 October 2015 and terminate on 30 September 2016.



HENRY WONG, General Manager, Manly Council, PO Box 82, Manly NSW 1655.

[8067]

PRIVATE ADVERTISEMENTS

CORPORATIONS ACT 2001 (CTH)

Reg. 5.6.12 (6) Form 529A

NOTICE OF FIRST MEETING OF CREDITORS OF AN ASSOCIATION UNDER ADMINISTRATION

Hunter Institute of Technology Association Inc (Administrator Appointed) Trading as "Hunter TAFE Student Association" & "HIT Association Inc" ABN 99 073 727 571 ("The Association")

On Tuesday, 21 July 2015 the Association under section 436A of the *Corporations Act 2001* (Cth) appointed Daniel Jon Quinn of SV Partners Insolvency (NSW) Pty Ltd of Suite 3 Level 3, 426 King Street, Newcastle West NSW 2302 as Administrator of the Association.

Notice is now given that a meeting of creditors of the Association will be held at Suite 3 Level 3, 426 King Street, Newcastle West NSW 2302 on Friday, 31 July 2015 at 2:00pm.

The purpose of this meeting is to determine:

- a. whether to appoint a committee of creditors; and
- b. if so, who are to be the committee's members.

At the meeting, creditors may also, by resolution:

- a. remove the Administrator from office; and
- b. appoint someone else as administrator of the Association.

Creditors wishing to vote at the meeting who will not be attending in person, or are a Company, must complete and return a Proxy Form by no later than 4:00pm on the last business day prior to the meeting, by post to PO Box 504, Newcastle NSW 2300, or by facsimile to (02) 8986 8999, or by email to <u>daniel.drayton@svp.com.au</u>. A Proxy Form can be found in the report to creditors or can be supplied upon request on the details above.

Dated this 23rd day of July 2015.

DANIEL JON QUINN, Administrator [8068]

ISSN 2201-7534

By Authority Government Printer