

# Government Gazette

of the State of
New South Wales
Number 79
Friday, 18 September 2015

The New South Wales Government Gazette is the permanent public record of official notices issued by the New South Wales Government. It also contains local council and other notices and private advertisements.

The Gazette is compiled by the Parliamentary Counsel's Office and published on the NSW legislation website (<a href="www.legislation.nsw.gov.au">www.legislation.nsw.gov.au</a>) under the authority of the NSW Government. The website contains a permanent archive of past Gazettes.

To submit a notice for gazettal – see Gazette Information.

# **GOVERNMENT NOTICES**

## **Miscellaneous Instruments**

### NATIONAL PARKS AND WILDLIFE ACT 1974

#### NOTICE OF RESERVATION OF A STATE CONSERVATION AREA

I, General The Honourable David Hurley AC DSC (Ret'd), Governor of the State of New South Wales, with the advice of the Executive Council, reserve the lands described in Schedule 1 below as part of **Glenrock State Conservation Area**, under the provisions of section 30A (1) of the *National Parks and Wildlife Act 1974*.

Signed and sealed at Sydney this 9th day of September, 2015.

DAVID HURLEY Governor

By His Excellency's Command,

MARK SPEAKMAN SC, MP Minister for the Environment

GOD SAVE THE QUEEN

 $Land\ District-Newcastle \qquad LGA-Newcastle$ 

#### Schedule 1

County Northumberland, Parish Newcastle, 4.228 hectares being Lot 11 DP 1063164.

Papers OEH/EF14/27434

**Note:** The above reservation is restricted to a depth of 40 metres below the surface.

# **Appointments**

### **CONSTITUTION ACT 1902**

Ministerial Arrangements during the Absence from Duty of the Premier, and Minister for Western Sydney

Pursuant to section 36 of the *Constitution Act 1902*, His Excellency the Governor, with the advice of the Executive Council, has authorised the Honourable T W Grant MP to act for and on behalf of the Premier; and the Honourable S L Ayres MP to act for and on behalf of the Minister for Western Sydney, for the period from 21 September to 23 September 2015, inclusive.

Dated 16 September 2015 MIKE BAIRD, MP Premier

# **Planning and Environment Notices**

### NATIONAL PARKS AND WILDLIFE ACT 1974

Declaration of an Aboriginal Place Pursuant to Section 84

Euroka Clearing 'Nye Gnorang' Aboriginal Place Blue Mountains National Park, Glenbrook

Pursuant to section 84 of the *National Parks and Wildlife Act 1974*, I, the Minister for the Environment, being of the opinion that the place known as Euroka Clearing 'Nye Gnorang' is, and was, of special significance to Aboriginal culture, declare the lands described in Schedule "A" as an Aboriginal Place.

Euroka Clearing 'Nye Gnorang', within the Blue Mountains National Park, has always been significant to the Darug people because of their continued connection to the area. They have visited the area in the National Park for many years for cultural ceremonies and to pass on their cultural knowledge to their younger generations. They have collected ochre, rejuvenated their sites, held their smoking ceremonies for mourning and healing, and naming ceremonies for children and adults.

In Euroka Clearing, on Appletree Flat, the Darug community and family members have for many years carved burial trees that represent their connection to their past. Carved trees have complex patterns cut into the tree, where a piece of bark is removed and the underlying wood is carved. When a carved tree is found next to a grave, it is usually a sign of family ties or the totem of the deceased person.

There are numerous hearths across the area, and there are also numerous mudstone and silcrete artefacts visible on the surface, which show occupation by the Darug people for thousands of years. Euroka Clearing 'Nye Gnorang' is also culturally connected to nearby Red Hands Cave, which local Darug people visit regularly.

Euroka Clearing 'Nye Gnorang' is a special place where the Darug people come to connect back to their people and their land, and it provides them the ability to protect and manage their cultural heritage, including their traditional practices.

Signed at Sydney this 10th day of September 2015

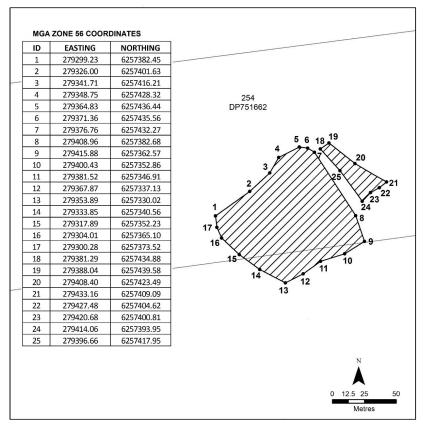
MARK SPEAKMAN SC, MP Minister for the Environment

#### Schedule "A"

Land District – Penrith LGA – Blue Mountains

The area shown by hatching in the following diagram, which is approximately 0.8 hectares and located in the County of Cook, Parish of Strathdon, within the Blue Mountains National Park.

Papers: DOC15/140021



#### NATIONAL PARKS AND WILDLIFE ACT 1974

Yarriabini National Park

Draft Plan of Management

A draft plan of management for the Yarriabini National Park has been prepared and is on exhibition until 14 January 2016.

Copies of the plan may be viewed at the National Parks and Wildlife Service (NPWS) Coast Jetty Office (32 Marina Drive, Coffs Harbour NSW); Kempsey Library (cnr Elbow and Tozer Streets, Kempsey NSW); Stuarts Point Library (cnr Ocean Avenue and Marine Parade, Stuarts Point NSW); Macksville Library (41 Princess Street, Macksville NSW); and the OEH Customer Centre, Level 14, 59–61 Goulburn Street, Sydney, NSW). The plan is also available through the Office of Environment and Heritage 'Have your say' website <a href="https://engage.environment.nsw.gov.au">https://engage.environment.nsw.gov.au</a>.

Written submissions on the plan must be received by 14 January 2016. You can provide your submission by email to <a href="mailto:npws.parkplanning@environment.nsw.gov.au">npws.parkplanning@environment.nsw.gov.au</a>; or by mail to NPWS Yarriabini PoM, PO Box 1236, Coffs Harbour NSW 2450; or you can use the online submission form available through the 'Have your say' website.

All submissions received by NPWS are a matter of public record and are available for public inspection upon request. Your comments on this plan may contain information that is defined as 'personal information' under the NSW *Privacy and Personal Information Protection Act 1998*. The submission of personal information with your comments is voluntary.

## **Mining and Petroleum Notices**

Notice is given that the following applications have been received:

#### ASSESSMENT LEASE APPLICATION

(15-1887)

No 56, ILUKA RESOURCES LIMITED (ACN 008 675 018), area of about 5275 hectares, for ilmenite, leucoxene, monazite, rutile, tin and zircon, dated 24 August 2015. (Broken Hill Mining Division).

#### EXPLORATION LICENCE APPLICATION

(T15-1087)

No 5211, OXLEY RESOURCES LIMITED (ACN 129 777 260), area of 16 units, for Group 1, dated 10 September 2015. (Wagga Wagga Mining Division).

# EXPLORATION LICENCE RENEWAL APPLICATION

(10-5535)

Authorisation No 176, MUSWELLBROOK COAL COMPANY LTD (ACN 000 009 521), area of 1500 hectares. Application for renewal received 11 September 2015.

(07-1229)

Exploration Licence No 4458, NYMAGEE RESOURCES PTY LTD (ACN 154 131 138) AND AUSMINDEX PTY LIMITED (ACN 003 287 634), area of 4 units. Application for renewal received 15 September 2015.

(15-2054)

Exploration Licence No 5524, NEWCREST OPERATIONS LIMITED (ACN 009 221 505), area of 42 units. Application for renewal received 11 September 2015.

(T08-0067)

Exploration Licence No 7208, CARPENTARIA EXPLORATION LIMITED (ACN 095 117 981), area of 100 units. Application for renewal received 15 September 2015.

(T12-1261)

Exploration Licence No 8168, KINGSGATE BOWDENS PTY LIMITED (ACN 009 250 051), area of 86 units. Application for renewal received 11 September 2015.

(15-2068)

Mining Lease No 1376 (Act 1992), TAHMOOR COAL PTY LTD (ACN 076 663 968), area of 2095 hectares. Application for renewal received 14 September 2015.

### TRANSFER APPLICATIONS

(14-2974)

Exploration Licence No 6178, GOLD FIELDS AUSTRALASIA PTY LTD (ACN 087 624 600) to MODELING RESOURCES PTY LTD (ACN 169 211 876), Counties of Gordon, Lincoln and Bligh, Map Sheets 8632 Wellington, 8633 Dubbo and 8733 Cobbora, area of 39 units. Application for Transfer was received on 9 September 2015.

(14-2974)

Exploration Licence No 6913, GOLD FIELDS AUSTRALASIA PTY LTD (ACN 087 624 600) to MODELING RESOURCES PTY LTD (ACN 169 211 876), Counties of Narromine, Map Sheets 8433 Dandaloo and 8533 Narromine, area of 84 units. Application for Transfer was received on 9 September 2015.

(14-2974)

Exploration Licence No 7424, GOLD FIELDS AUSTRALASIA PTY LTD (ACN 087 624 600) to MODELING RESOURCES PTY LTD (ACN 169 211 876), Counties of Ashburnham and, Kennedy, Map Sheets 8531 Parkes and 8532 Kennedy, area of 22 units. Application for Transfer was received on 9 September 2015.

(14-2974)

Exploration Licence No 7440, GOLD FIELDS AUSTRALASIA PTY LTD (ACN 087 624 600) to MODELING RESOURCES PTY LTD (ACN 169 211 876), Counties of Bligh and, Lincoln, Map Sheets 8633 Dubbo and 8733 Cobbora, area of 6 units. Application for Transfer was received on 9 September 2015.

(14-2974)

Exploration Licence No 7675, GOLD FIELDS AUSTRALASIA PTY LTD (ACN 087 624 600) to MODELING RESOURCES PTY LTD (ACN 169 211 876), Counties of Cunningham and Kennedy, Map Sheet 8332 Boona Mount, area of 100 units. Application for Transfer was received on 9 September 2015.

(14-2974)

Exploration Licence No 7676, GOLD FIELDS AUSTRALASIA PTY LTD (ACN 087 624 600) to MODELING RESOURCES PTY LTD (ACN 169 211 876), Counties of Ashburnham and, Kennedy, Map Sheets 8531 Parkes and 8532 Kennedy, area of 33 units.

Application for Transfer was received on 9 September 2015.

15-1279

Private Lands Lease No 1236 (Act 1924), Edmund John MULREADY and Margaret Anne MULREADY, to BORAL CSR BRICKS PTY LIMITED (ACN 168 794 821), County of Camden, Map Sheet (8928), area of 6.62 hectares. Application for Transfer received on 3 June 2015.

The Hon ANTHONY ROBERTS, MP Minister for Industry, Resources and Energy

Notice is given that the following applications have been granted:

#### **EXPLORATION LICENCE APPLICATION**

(T15-1020)

No 5151, now Exploration Licence No 8389, LINCOLN MCCLATCHIE, County of Drake, Map Sheet (9338), area of 1 units, for Group 1, dated 3 September 2015, for a term until 3 September 2017.

### MINING LEASE APPLICATIONS

(T11-0295)

No 412, now Mining Lease No 1714 (Act 1992), CSR BUILDING PRODUCTS LIMITED (ACN 008 631 356), Parish of Bathurst, County of Bathurst, Map Sheet (8831-3-S), area of 14.32 hectares, to mine for kaolin and structural clay, dated 26 August 2015, for a term until 26 August 2036. As a result of the grant of this title, Mining Lease No 1657 (Act 1992) has ceased to have effect.

#### (T14-1110)

Sydney No 481, now Mining Lease No 1716 (Act 1992), BORAL CEMENT LIMITED (ACN 008 528 523), Parish of Marulan, County of Argyle, Map Sheet (8928-3-N), area of 12.04 hectares, to mine for agricultural lime, clay shale, iron minerals, limestone, marble and structural clay, dated 4 September 2015, for a term until 4 September 2036.

The Hon ANTHONY ROBERTS, MP Minister for Industry, Resources and Energy

#### RENEWAL OF CERTAIN AUTHORITIES

Notice is given that the following authorities have been renewed:

(04-0648)

Exploration Licence No 6401, PEAK GOLD MINES PTY LTD (ACN 001 533 777), County of Mouramba, Map Sheet (8134), area of 6 units, for a further term until 5 April 2018. Renewal effective on and from 19 August 2015.

(15-0419)

Exploration Licence No 7073, MOOLARBEN COAL MINES PTY LIMITED (ACN 108 601 672), KORES AUSTRALIA MOOLARBEN COAL PTY LIMITED (ACN 129 132 501) AND SOJITZ MOOLARBEN RESOURCES PTY LTD (ACN 126 287 027), County of Phillip, Map Sheet (8833), area of 1110 hectares, for a further term until 12 February 2020. Renewal effective on and from 1 September 2015.

(14-0199)

Exploration Licence No 7450, ILUKA RESOURCES LIMITED (ACN 008 675 018), Counties of Caira, Kilfera and Taila, Map Sheet (7528, 7529, 7530, 7628, 7629, 7630), area of 369 units, for a further term until 8 February 2016. Renewal effective on and from 1 September 2015.

(12-1606)

Exploration Licence No 7517, SHOALHAVEN COAL PTY LTD (ACN 070 863 893), Counties of Cook and Roxburgh, Map Sheet (8931), area of 1803 hectares, for a further term until 16 April 2016. Renewal effective on and from 26 August 2015.

(T11-0268)

Exploration Licence No 8058, CHINA WASTE CORPORATION LIMITED (ACN 003 078 591), County of Blaxland, Map Sheet (8032), area of 1 units, for a further term until 19 February 2017. Renewal effective on and from 19 August 2015.

(T12-1150)

Exploration Licence No 8089, PERILYA BROKEN HILL LIMITED (ACN 099 761 289), County of Yancowinna, Map Sheet (7133), area of 3 units, for a further term until 17 May 2017. Renewal effective on and from 19 August 2015.

(14-2768)

Mining Lease No 1485 (Act 1992), RESOURCE PACIFIC PTY LIMITED (ACN 106 177 708) AND AGL MACQUARIE PTY LIMITED (ACN 167 859 494), Parish of Ravensworth, County of Durham; and Parish of Vane, County of Durham, Map Sheet (9133-3-S), area of 375.2 hectares, for a further term until 17 August 2036. Renewal effective on and from 27 August 2015.

The Hon ANTHONY ROBERTS, MP Minister for Industry, Resources and Energy

#### **ERRATUM**

#### RENEWAL OF CERTAIN AUTHORITIES

Notice was given in the *New South Wales Government Gazette* No 20 of 14 February 2014, folio 519, that the following authority had been renewed *with the effective date of 11 February 2018*. This notice should be disregarded. The correct notice for the renewal is as follows:

(13-3683)

Exploration Licence No 6447, PERILYA BROKEN HILL LIMITED (ACN 099 761 289), Map Sheet (7133, 7134), area of 4 units, for a further term until 31 October 2018. Renewal effective on and from 11 February 2014.

The Hon ANTHONY ROBERTS, MP Minister for Industry, Resources and Energy

#### **MINING ACT 1992**

MINING NOTICE

Coal Allocation – Public Exposure Test

Glendell Tenements Pty Limited has sought consent from the Minister for Industry, Resources and Energy under section 13 (3) of the *Mining Act 1992* to apply for an exploration licence for Group 9 minerals (coal) over an area of 186 hectares, from the surface to 15 metres below the Bayswater Seam, as shown in the diagram below. The area is located approximately 15 kilometres north northwest of Singleton, overlying Coal Lease 382 and wholly within and underlying Mining Purposes Lease 343. An exploration licence is being sought that could allow the application area to be developed into an open cut mine as part of the larger existing operation, Mt Owen Colliery.

A direct allocation for this area is being considered as it has been assessed to be a minor addition to an existing mine.

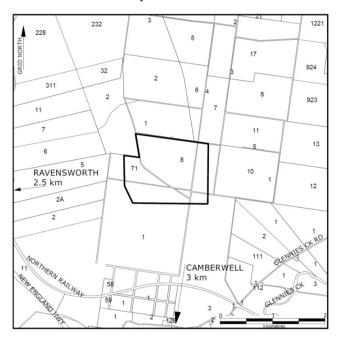
NSW Department of Industry has estimated the proposed area contains less than 20 million tonnes of in-situ coal and that it does not form part of a larger unallocated resource.

Any party that may have a legitimate interest in exploring the coal resources within this area may make a submission to the Minister. Submissions must be lodged within two weeks of

the publication of this notice and provide legitimate reasons in support of the interest being claimed. Submissions must be addressed to:

The Team Leader Coal & Petroleum Titles NSW Department of Industry – Division of Resources & Energy PO Box 344 Hunter Region MC NSW 2310

Any submissions received by the required date will be considered by the Minister in deciding whether to consent to an application for an exploration licence being lodged by **Glendell Tenements Pty Limited**.



# **Primary Industries Notices**

### ANIMAL DISEASES AND ANIMAL PESTS (EMERGENCY OUTBREAKS) ACT 1991

Section 28

9th Further Extension of Importation Order – Abalone (No 11)

I, Therese Margaret Wright, Deputy Chief Veterinary Officer, with the powers the Minister has delegated to me pursuant to section 67 of the *Animal Diseases and Animal Pests (Emergency Outbreaks) Act 1991* ('the Act') and pursuant to sections 28 and 29 of the Act extend the operation of the importation order titled "Importation Order – Abalone (No 11)" dated 15 December 2014 and published in the *NSW Government Gazette* No 121 on 15 December 2014 at pages 4569–4571 for a further period of 30 days from the date this notice is published in the Gazette.

Dated this 14th day of September 2015

THERESE MARGARET WRIGHT Deputy Chief Veterinary Officer

**Note:** The importation order titled "Importation Order – Abalone (No 11)" dated 15 December 2014, was previously extended by the extension notice titled "8th Further Extension of Importation Order – Abalone (No 11)" dated 18 July 2015 and published in *NSW Government Gazette* No 71 of 21 August 2015 at page 2669.

# FISHERIES MANAGEMENT ACT 1994 FISHERIES MANAGEMENT (AQUACULTURE) REGULATION 2012

Notification under Clause 27 (4)

Proposed Tender of Aquaculture Leases in Various Estuaries of NSW

NSW Department of Primary Industries (NSW DPI) is offering by public tender twenty four (24) areas of public water land in various estuaries of NSW, for the purpose of oyster aquaculture.

Lease No	Lease Area (ha)	Estuary	OISAS status	GIS survey required	Minimum Tender Premium
OL83/088	1.2198	Brisbane Water	POAA	No	\$200
OL86/039	0.8343	Brisbane Water	POAA	No	\$200
OL96/035	2.4395	Brisbane Water	POAA	No	\$200
OL69/432	1.1864	Hastings River	POAA	No	\$200
OL69/441	1.7565	Hastings River	POAA	No	\$200
OL70/182	0.4584	Hastings River	POAA	No	\$200
OL80/083	0.4905	Hastings River	POAA	No	\$200
OL80/248	0.3931	Hastings River	POAA	No	\$200
OL67/341	0.8022	Macleay River	POAA	No	\$200
OL67/394	0.9020	Macleay River	POAA	No	\$200
OL68/107	1.1219	Macleay River	POAA	No	\$200
OL68/233	0.8039	Macleay River	POAA	No	\$200
OL72/135	0.2866	Macleay River	POAA	No	\$200
OL73/218	0.4679	Macleay River	POAA	No	\$200
OL74/141	0.1915	Macleay River	POAA	No	\$200
OL74/204	0.8841	Macleay River	POAA	No	\$200
OL80/104	0.7071	Macleay River	POAA	No	\$200
OL83/012	0.6981	Macleay River	POAA	No	\$200
OL86/231	0.4587	Macleay River	POAA	No	\$200

Lease No	Lease Area (ha)	Estuary	OISAS status	GIS survey required	Minimum Tender Premium
OL91/011	0.9624	Macleay River	POAA	No	\$200
OL95/006	0.6337	Macleay River	POAA	No	\$200
OL96/038	0.8419	Macleay River	POAA	No	\$200
OL96/049	2.6866	Macleay River	POAA	No	\$200
OL97/025	0.2906	Macleay River	POAA	No	\$200

All tenders must be marked 'Confidential' and submitted to: Tender Box, Port Stephens Fisheries Institute, Locked Bag 1, Nelson Bay NSW 2315. Tenders must be received at this address no later than 4:30 pm on Friday 16 October 2015.

A minimum tender premium of \$200 per lease has been applied to all lease areas being offered.

Any lease granted as a result of the tender will be subject to standard covenants and conditions of an aquaculture lease and aquaculture permit as prescribed under the *Fisheries Management Act 1994*, including payment of prescribed annual fees and charges. Lease rent is charged annually, currently at \$56 per hectare (excl. GST), which is subject to an annual Consumer Price Index adjustment. Tenure of a lease will be up to 15 years.

Leases will be tendered "as is" condition, where any existing improvements have not been valued and will become the responsibility of the leaseholder. An information package, which contains the Terms and Conditions of the tender and a tender form, can be obtained by contacting an Aquaculture Officer at the Port Stephens Fisheries Institute on (02) 4982 1232, or by visiting the department's website at <a href="https://www.dpi.nsw.gov.au">www.dpi.nsw.gov.au</a>.

IAN LYALL

Manager, Aquaculture Commercial Fisheries & Aquaculture Fisheries Division NSW Department of Primary Industries

### LOCAL LAND SERVICES (APPROVAL OF FORM OF TRANSPORTED STOCK STATEMENT) ORDER 2015

under the

### LOCAL LAND SERVICES ACT 2013

I, Scott Hansen, Director General, Department of Primary Industries, with the delegated authority of the Secretary of the Department of Industry, Skills and Regional Development in pursuance of section 18 of the Local Lands Act 2013 ("the Act") and clause 18 of the Schedule 6 to the Act, and pursuant to section 127 (2) of the Act, for the purposes of approving the form of transport stock statement, make the following Order.

Dated this 19th day of September 2015.

SCOTT HANSEN

Director General

Department of Primary Industries

(an office within the Department of Industry, Skills and Regional Development)

by Delegation from the Secretary

### Explanatory note

This Instrument is made under section 18 of the *Local Land Services Act 2013* (the Act). Transported stock statements made under the now repealed *Rural Lands Protection Act 1998*, were preserved by virtue of clause 18 of Schedule 6 to the Act. The object of this Instrument is to revoke the transported stock statements made under the now repealed *Rural Lands Protection Act 1998*, and approve new transported stock statements for the purposes of Part 9 of the Act.

#### LOCAL LAND SERVICES (APPROVAL OF FORM OF TRANSPORTED STOCK STATEMENT) ORDER 2015

under the

#### LOCAL LAND SERVICES ACT 2013

### 1. Name of Order

This Order is the Local Land Services (Approval of Form of Transported Stock Statement) Order 2015.

### 2. Commencement

This Order commences on the date it is published in the NSW Government Gazette.

### 3. Interpretation

In this Order:

Rural Lands Protection Act 1998 means the Act in force immediately before its repeal by the Act.

the Act means the Local Lands Services Act 2013.

**Note:** Transported stock statement has the same meaning as in the Act.

### 4. Revoke approval of documents as a transported stock statement

Revoke the approval of the transported stock statements, as set out in Schedule 1, made under section 140J of the *Rural Lands Protection Act 1998*, that approved forms as transported stock statements for the purposes of Part 10A of the *Rural Lands Protection Act 1998*.

### 5. Approval of documents as a transported stock statement

The forms, as set out in Schedule 2, are approved as transported stock statements for the purposes of Part 9 of the Act.

### Schedule 1

Rural Lands Protection Act 1998 Section 140J

Orders to be Revoked

Act	NSW Government Gazette	Form/s
Rural Lands Protection Act 1998 s140J (2)	Gazette No 13, 10 January 2003, pp116–120	A, AA, AAA and AAB
Rural Lands Protection Act 1998 s140J (2)	Gazette No 120, 29 July 2003, pp7521–7525	National Vendor Declaration – Sheep and Lambs (Third Edition)
Rural Lands Protection Act 1998 s140J (2)	Gazette No 198, 24 December 2003, p11689	Permit to travel stock
Rural Lands Protection Act 1998 s140J (2)	Gazette No 47, 27 February 2004, p833	National Vendor Declaration (Sheep and Lambs) and Waybill
Rural Lands Protection Act 1998 s140J (2)	Gazette No 47, 27 February 2004, p834	National Vendor Declaration (Cattle) and Waybill
Rural Lands Protection Act 1998 s140J (2)	Gazette No 47, 27 February 2004, pp835–836	NSW Animal Health Statement
Rural Lands Protection Act 1998 s140J (2)	Gazette No 70, 8 April 2004, pp1971–1972	European Union Vendor Declaration (Cattle) and Waybill
Rural Lands Protection Act 1998 s140J (2)	Gazette No 88, 21 May 2004, pp3135, 3140 and 3141	National Vendor Declaration (Goats) and Waybill
Rural Lands Protection Act 1998 s140J (2)	Gazette No 94, (Erratum from 21.5.14), republished Gazette 4 June 2004 pp3418–3419	National Vendor Declaration (Goats) and Waybill
Rural Lands Protection Act 1998 s140J	Gazette No 9, 20 January 2006, pp 451–453	Approved National Vendor Declaration (Cattle)
Rural Lands Protection Act 1998 s140J (2) and (3)	Gazette No 66, 19 May 2006, pp 3127–3128	Form AAC
Rural Lands Protection Act 1998 s140J	Gazette No 27, 24 February 2006, p977	National Vendor Declaration (Cattle) and Waybill
Rural Lands Protection Act 1998 s140J	Gazette No 53, 16 May 2008, p3928	National Vendor Declaration (Bobby Calves) and Waybill,
Rural Lands Protection Act 1998 s140J (2) and (3)	Gazette No 58, 30 April 2010, pp2006–2007	TSS Form AAD

### **Government Notices**

Act	NSW Government Gazette	Form/s
Rural Lands Protection Act 1998 s140J (2)	Gazette No 37, 15 April 2011, p2623	Vendor Declaration for Horses and Waybill
Rural Lands Protection Act s140J	Gazette No 9, 27 January 2012 pp89–94, (Erratum from 15.4.2011 p2623)	Vendor Declaration for Horses and Waybill

### Schedule 2

### Local Lands Services Act 2013 Section 127 Approval of Form of Transported Stock Statement

Form
National Vendor Declaration (Cattle) and Waybill (C0413) (Livestock Production Assurance)
European Union Vendor Declaration (Cattle) and Waybill (E0413) (Livestock Production Assurance)
National Vendor Declaration (Sheep and Lambs) and Waybill (S0413) (Livestock Production Assurance)
National Vendor Declaration (Goats) and Waybill (G0413) (Livestock Production Assurance)
National Vendor Declaration (Bobby Calves) and Waybill (BC0412) (Livestock Production Assurance)
Australian Capital Territory Government Permit to Travel Stock
LLS TSS Form AAE
Vendor Declaration for Horses and Waybill (TSS)
eDec – electronic form of the LPA NVD and Waybill ( <a href="http://www.mla.com.au/Meat-safety-and-traceability/Livestock">http://www.mla.com.au/Meat-safety-and-traceability/Livestock</a> Production-Assurance/Vendor-declarations/eDECs-and-emergency-NVD-waybills)

### **Crown Lands Notices**

1300 886 235 www.crownland.nsw.gov.au

### ARMIDALE OFFICE

### APPOINTMENT OF ADMINISTRATOR TO MANAGE A RESERVE TRUST

Pursuant to section 117, Crown Lands Act 1989, the person specified in Column 1 of the Schedule hereunder is appointed as administrator for the term also specified in Column 1, of the reserve trust specified opposite thereto in Column 2, which is trustee of the reserve referred to in Column 3 of the Schedule.

The Hon NIALL BLAIR, MLC Minister for Lands and Water

#### Schedule

Column 1

Rodney O'BRIEN Armidale

For a term commencing 31 October 2015 and expiring 30 April 2016.

Column 2

Showground

Reserve Trust

1877 Reserve No 110029

Notified:

Column 3

Dedication

No 510024

Showground

30 November

Public Purpose:

Public Purpose: Showground Notified:

22 December 1989

File Reference: AE81R5

### **DUBBO OFFICE**

NOTICE OF PURPOSE OTHER THAN THE DECLARED PURPOSE PURSUANT TO SECTION 34A (2) (b) OF THE **CROWN LANDS ACT 1989** 

Pursuant to section 34A (2) (b) of the Crown Lands Act 1989, the Crown reserve(s) specified in Column 2 of the Schedule is to be used or occupied under a relevant interest granted for the purpose(s) specified in Column 1 of the Schedule where such use or occupation is other than the declared purpose of the reserve

The Hon NIALL BLAIR, MLC Minister for Lands and Water

### Schedule

Column 1

Pump and Pipeline

Column 2

Reserve No 23590

Public Purpose: Travelling

Stock

Notified: 1 February 1896 File Reference: 14/00370

Reserve No 84979 Public Purpose: Future **Public Requirements** Notified: 21 August 1964 File Reference: 14/00370

### **GRAFTON OFFICE**

NOTICE OF PURPOSE OTHER THAN THE DECLARED PURPOSE PURSUANT TO SECTION 34A (2) (b) OF THE **CROWN LANDS ACT 1989** 

Pursuant to section 34A (2) (b) of the Crown Lands Act 1989, the Crown reserve(s) specified in Column 2 of the Schedule is to be used or occupied under a relevant interest granted for the purpose(s) specified in Column 1 of the Schedule where such use or occupation is other than the declared purpose of the reserve

The Hon NIALL BLAIR, MLC Minister for Lands and Water

### Schedule

Column 1

Column 2

Storage Area; Car Parking; Outdoor Recreation Area

Reserve No 752399 Public Purpose: Future Public Requirements Notified: 29 June 2007

File Reference: 15/00172

### NOTIFICATION OF CLOSING OF A ROAD

In pursuance of the provisions of the Roads Act 1993, the road hereunder described is closed and the lands comprised therein cease to be public road and the rights of passage and access that previously existed in relation to the road is extinguished. Upon closing, title to the land, comprising the former public road, vests in the body specified in the Schedule hereunder.

The Hon NIALL BLAIR, MLC Minister for Lands and Water

### **Description**

Parish – Falconer; County – Sandon Land District – Armidale; LGA – Guyra

Road Closed: Lots 1-2 DP 1211268

File No: 15/02486

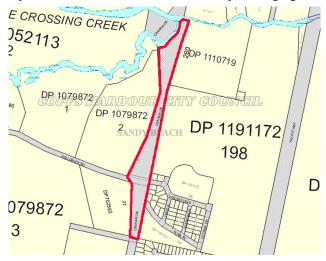
#### Schedule

On closing, the land within Lots 1–2 DP 1211268 remains vested in the State of New South Wales as Crown land.

### DECLARATION OF CROWN LAND AS PUBLIC ROAD

Pursuant to section 12 of the *Roads Act 1993*, the Crown land described hereunder is, from the date of publication of this notice, dedicated as public road. The public road is declared to be Crown road within the meaning of the *Roads Act 1993*.

Any Crown land within the area shown by red edging.



The Hon NIALL BLAIR, MLC Minister for Land and Water

Crown lands reference: 15/08750

#### ROADS ACT 1993

### **ORDER**

Transfer of a Crown Road to a Council

In pursuance of the provisions of section 151 Roads Act 1993, the Crown road specified in Schedule 1 is hereby transferred to the Roads Authority specified in Schedule 2 hereunder as from the date of publication of this notice, and as from the date, the road specified in Schedule 1 ceases to be Crown road.

The Hon NIALL BLAIR, MLC Minister for Lands and Water

#### Schedule 1

Parish – Butler; County – Sandon Shire – Armidale Dumaresq

Southernmost 30 metres of the Crown Public road east of Lot 128 DP 755811.

Width to be transferred: whole width

### Schedule 2

Roads Authority: Armidale Dumaresq Council

Council's Reference: AO2/0006-3 DPI Reference: 15/08760

### NOTIFICATION OF CLOSING OF A ROAD

In pursuance of the provisions of the *Roads Act 1993*, the road hereunder described is closed and the lands comprised therein cease to be public road and the rights of passage and access that previously existed in relation to the road is extinguished.

Upon closing, title to the land, comprising the former public road, vests in the body specified in the Schedule hereunder.

The Hon NIALL BLAIR, MLC Minister for Lands and Water

#### **Description**

Parish – Dickson; County – Clive Land District – Tenterfield; LGA – Tenterfield

Road Closed: Lots 1–2 DP 1209727

File No: 15/00788

#### Schedule

On closing, the land within Lots 1–2 DP 1209727 remains vested in the State of New South Wales as Crown land.

#### NOTIFICATION OF CLOSING OF A ROAD

In pursuance of the provisions of the *Roads Act 1993*, the road hereunder described is closed and the lands comprised therein cease to be public road and the rights of passage and access that previously existed in relation to the road is extinguished. Upon closing, title to the land, comprising the former public road, vests in the body specified in the Schedule hereunder.

The Hon NIALL BLAIR, MLC Minister for Lands and Water

#### **Description**

Parish – Kokomerican; County – Macquarie Land District – Taree; LGA – Greater Taree

Road Closed: Lots 1-2 DP 1198315

File No: 14/02398

#### Schedule

On closing, the land within Lots 1–2 DP 1198315 remains vested in the State of New South Wales as Crown land.

### NOTIFICATION OF CLOSING OF A ROAD

In pursuance of the provisions of the *Roads Act 1993*, the road hereunder described is closed and the lands comprised therein cease to be public road and the rights of passage and access that previously existed in relation to the road is extinguished. Upon closing, title to the land, comprising the former public road, vests in the body specified in the Schedule hereunder.

The Hon NIALL BLAIR, MLC Minister for Lands and Water

#### **Description**

Parish – Jiggi; County – Rous Land District – Lismore; LGA – Lismore

Road Closed: Lot 3 DP 1211435

File No: 15/05422

### Schedule

On closing, the land within Lot 3 DP 1211435 remains vested in the State of New South Wales as Crown land.

### **ROADS ACT 1993**

#### **ORDER**

Transfer of a Crown Road to a Council

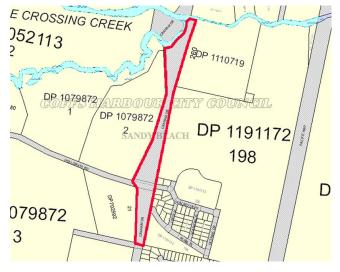
In pursuance of the provisions of section 151, *Roads Act* 1993, the Crown road specified in Schedule 1 is transferred to the Roads Authority specified in Schedule 2, hereunder, as from the date of publication of this notice and as from that date, the road specified in Schedule 1 ceases to be a Crown road.

The Hon NIALL BLAIR, MLC Minister for Land and Water

#### Schedule 1

Parish – Woolgoolga; County – Fitzroy Local Government Area – Coffs Harbour

Any Crown public road within the following area; starts at Double Creek Crossing and separates Lot 260, DP 1110719; Lot 198, DP 1191172; Seacrest Boulevard; Lot 104 DP 1165173; Lot 111 DP 1165173; Pearl Place; Lot 199 DP 1191172 from Lot 21, DP 702592; Holloways Road, Lot 2, DP 1079872 and Lot 1 DP 1079872 at Sandy Beach.



Schedule 2

Coffs Harbour City Council

Crown lands reference: 15/08750 – W467256 Council's reference: 2493195 – DA508/07

#### **ERRATUM**

The notice in *New South Wales Government Gazette* No 78 of 11 September 2015, folio 2853, under the heading of "Transfer of a Crown Road to a Council" and with the following references:

Crown lands reference: 15/08750 – W467256 Council's Reference: 2493195 – DA 508/07

is rescinded.

### **ROADS ACT 1993**

#### ORDER

Notification of Closing of Road

In pursuance of the provisions of the *Roads Act 1993*, the road hereunder described is closed and the land comprised therein ceases to be a public road and the rights of passage and access that previously existed in relation to the road are extinguished. On road closing, title to the land comprising the former public road vests in the body specified in the Schedule hereunder.

The Hon NIALL BLAIR, MLC Minister for Lands and Water

### **Description**

Parish – Lismore; County – Rous Land District – Lismore; LGA – Lismore City

Roads Closed: Lot 1 DP 1208871 at Lismore Heights

DPI File Reference: 13/11159

#### Schedule

On closing, the land within Lot 1 DP 1208871 remains vested in Lismore City Council as operational land for the purposes of the *Local Government Act 1993*.

Councils reference: P23825

#### NOTIFICATION OF CLOSING OF A ROAD

In pursuance of the provisions of the *Roads Act 1993*, the road hereunder described is closed and the lands comprised therein cease to be public road and the rights of passage and access that previously existed in relation to the road is extinguished. Upon closing, title to the land, comprising the former public road, vests in the body specified in the Schedule hereunder.

The Hon NIALL BLAIR, MLC Minister for Lands and Water

#### **Description**

Parish – Exmouth; County – Sandon Land District – Armidale; LGA – Guyra

Road Closed: Lot 3 DP 1211265

File No: 15/01865

#### Schedule

On closing, the land within Lot 3 DP 1211265 remains vested in the State of New South Wales as Crown land.

### **ROADS ACT 1993**

#### ORDER

Transfer of a Crown Road to a Council

In pursuance of the provisions of section 151, *Roads Act* 1993, the Crown road specified in Schedule 1 is transferred to the Roads Authority specified in Schedule 2, hereunder, as from the date of publication of this notice and as from that date, the road specified in Schedule 1 ceases to be a Crown road.

The Hon NIALL BLAIR, MLC Minister for Land and Water

Parish – Elland; County – Clarence Local Government Area – Clarence Valley

The Crown public road adjoining the western boundary of Lot 10 DP 840440; Lot 12 DP 1062130; Lot 11 DP 1062130 and Lot 8 DP 840440 at Rushforth.

#### Schedule 2

Clarence Valley Council

Crown lands reference: 15/08859 – W478364 Council's reference: Minute 13.177/10 DWS 641103

### NOTIFICATION OF CLOSING OF A ROAD

In pursuance of the provisions of the *Roads Act 1993*, the road hereunder described is closed and the lands comprised therein cease to be public road and the rights of passage and access that previously existed in relation to the road is extinguished. Upon closing, title to the land, comprising the former public road, vests in the body specified in the Schedule hereunder.

The Hon NIALL BLAIR, MLC Minister for Lands and Water

### **Description**

Parish – Exmouth; County – Sandon Land District – Armidale; LGA – Guyra

Road Closed: Lot 1 DP 1211267

File No: 15/01860

#### Schedule

On closing, the land within Lot 1 DP 1211267 remains vested in the State of New South Wales as Crown land.

#### NOTIFICATION OF CLOSING OF A ROAD

In pursuance of the provisions of the *Roads Act 1993*, the road hereunder described is closed and the lands comprised therein cease to be public road and the rights of passage and access that previously existed in relation to the road is extinguished. Upon closing, title to the land, comprising the former public road, vests in the body specified in the Schedule hereunder.

The Hon NIALL BLAIR, MLC Minister for Lands and Water

#### Description

Parishes – Strathmore, Stuart, Rocky Hole County – Burnett Land District – Warialda; LGA – Gwydir

Road Closed: Lots 2-3 DP 1210533

File No: 14/05619

#### Schedule

On closing, the land within Lots 2–3 DP 1210533 remains vested in the State of New South Wales as Crown land.

### NOTIFICATION OF CLOSING OF A ROAD

In pursuance of the provisions of the *Roads Act 1993*, the road hereunder described is closed and the lands comprised therein cease to be public road and the rights of passage and access that previously existed in relation to the road is extinguished. Upon closing, title to the land, comprising the former public road, vests in the body specified in the Schedule hereunder.

The Hon NIALL BLAIR, MLC Minister for Lands and Water

### **Description**

Parish – Metz; County – Sandon Land District – Armidale; LGA – Armidale Dumaresq

Road Closed: Lot 1 DP 1210806

File No: 15/03694

#### Schedule

On closing, the land within Lot 1 DP 1210806 remains vested in the State of New South Wales as Crown land.

#### NOTIFICATION OF CLOSING OF A ROAD

In pursuance of the provisions of the *Roads Act 1993*, the road hereunder described is closed and the lands comprised therein cease to be public road and the rights of passage and access that previously existed in relation to the road is extinguished. Upon closing, title to the land, comprising the former public road, vests in the body specified in the Schedule hereunder.

The Hon NIALL BLAIR, MLC Minister for Lands and Water

### **Description**

Parish – Butler; County – Sandon Land District – Armidale; LGA – Armidale Dumaresq

Road Closed: Lot 1 DP 1210006

File No: 15/01738

### Schedule

On closing, the land within Lot 1 DP 1210006 remains vested in the State of New South Wales as Crown land.

#### NOTIFICATION OF CLOSING OF A ROAD

In pursuance of the provisions of the *Roads Act 1993*, the road hereunder described is closed and the lands comprised therein cease to be public road and the rights of passage and access that previously existed in relation to the road is extinguished. Upon closing, title to the land, comprising the former public road, vests in the body specified in the Schedule hereunder.

The Hon NIALL BLAIR, MLC Minister for Lands and Water

### Description

Parish – Duval; County – Sandon Land District – Armidale; LGA – Armidale Dumaresq

Road Closed: Lot 1 DP 1208691

File No: 07/5347

#### Schedule

On closing, the land within Lot 1 DP 1208691 remains vested in the State of New South Wales as Crown land.

### NOTIFICATION OF CLOSING OF A ROAD

In pursuance of the provisions of the *Roads Act 1993*, the road hereunder described is closed and the lands comprised therein cease to be public road and the rights of passage and access that previously existed in relation to the road is extinguished. Upon closing, title to the land, comprising the former public road, vests in the body specified in the Schedule hereunder.

The Hon NIALL BLAIR, MLC Minister for Lands and Water

#### **Description**

Parish – Tarrabandra; County – Wynyard Land District – Gundagai; LGA – Gundagai

Road Closed: Lot 3 DP 1210008

File No: 15/02194

#### Schedule

On closing, the land within Lot 3 DP 1210008 remains vested in the State of New South Wales as Crown land.

#### NOTIFICATION OF CLOSING OF A ROAD

In pursuance of the provisions of the *Roads Act 1993*, the road hereunder described is closed and the lands comprised therein cease to be public road and the rights of passage and access that previously existed in relation to the road is extinguished. Upon closing, title to the land, comprising the former public road, vests in the body specified in the Schedule hereunder.

The Hon NIALL BLAIR, MLC Minister for Lands and Water

#### **Description**

Parishes – Wahgunyah, Denison; County – Denison Land District – Corowa; LGA – Corowa

Road Closed: Lots 1-3 DP 1210038

File No: 15/00793

### Schedule

On closing, the land within Lots 1–3 DP 1210038 remains vested in the State of New South Wales as Crown land.

#### NOTIFICATION OF CLOSING OF A ROAD

In pursuance of the provisions of the *Roads Act 1993*, the road hereunder described is closed and the lands comprised therein cease to be public road and the rights of passage and access that previously existed in relation to the road is extinguished. Upon closing, title to the land, comprising the former public road, vests in the body specified in the Schedule hereunder.

The Hon NIALL BLAIR, MLC Minister for Lands and Water

### Description

Parish – Kynnumboon; County – Rous Land District – Murwillumbah; LGA – Tweed

Road Closed: Lot 1 DP 1210805

File No: 14/02248

#### Schedule

On closing, the land within Lot 1 DP 1210805 remains vested in the State of New South Wales as Crown land.

### NOTIFICATION OF CLOSING OF A ROAD

In pursuance of the provisions of the *Roads Act 1993*, the road hereunder described is closed and the lands comprised therein cease to be public road and the rights of passage and access that previously existed in relation to the road is extinguished. Upon closing, title to the land, comprising the former public road, vests in the body specified in the Schedule hereunder.

The Hon NIALL BLAIR, MLC Minister for Lands and Water

#### **Description**

Parish – Russell; County – Hardinge Land District – Armidale; LGA – Guyra

Road Closed: Lot 1 DP 1211270

File No: 15/03706

#### Schedule

On closing, the land within Lot 1 DP 1211270 remains vested in the State of New South Wales as Crown land.

### **ROADS ACT 1993**

#### **ORDER**

Transfer of a Crown Road to a Council

In pursuance of the provisions of section 151, *Roads Act 1993*, the Crown roads specified in Schedule 1 are hereby transferred to the Roads Authority specified in Schedule 2 hereunder, and as from the date of publication of this notice, the roads specified in schedule 1 cease to be Crown roads.

The Hon NIALL BLAIR, MLC Minister for Lands and Water

### Schedule 1

Parish – Sherwood; County – Fitzroy Land District – Grafton; LGA – Clarence Valley

All those pieces of Crown road, being part Kungala road at Kungala, between the Northcoast Railway and the south western boundary of Lot 101 DP 1180192.

Width to be transferred: whole width

#### Schedule 2

Roads Authority: Clarence Valley Council

Council's Reference: Kungala Road DPI Reference: 12/00499

### GRIFFITH OFFICE

#### APPOINTMENT OF ADMINISTRATOR TO MANAGE A RESERVE TRUST

Pursuant to section 117, Crown Lands Act 1989, the person specified in Column 1 of the Schedule hereunder is appointed as administrator for the term also specified in Column 1, of the reserve trust specified opposite thereto in Column 2, which is trustee of the reserve referred to in Column 3 of the Schedule.

The Hon NIALL BLAIR, MLC Minister for Lands and Water

# Column 1

Christine STEAD Griffith

For a term commencing 26 September 2015 and expiring 25 March 2016.

# Column 2

Showground Trust

Column 3

Dedication No 559029 Public Purpose: Showground Notified: 22 November 1935

Dedication No 1000159 Public Purpose: Showground Notified: 5 July 1963

Dedication No 1000158 Public Purpose: Showground, Addition Notified: 16 December 1955

File Reference: GH89R18-004

#### Schedule

### Column 1 Gary Kevin **PUNCH**

For a term commencing 26 September 2015 and expiring 25 March 2016.

### Column 2

Leeton Showground Trustees

Column 3 Dedication No 559040 Public Purpose:

Public Recreation. Showground Notified: 6 July 1934

File Reference: LN87R7

### NOTICE OF PURPOSE OTHER THAN THE DECLARED PURPOSE PURSUANT TO SECTION 34A (2) (b) OF THE **CROWN LANDS ACT 1989**

Pursuant to section 34A (2) (b) of the Crown Lands Act 1989, the Crown reserve(s) specified in Column 2 of the Schedule is to be used or occupied under a relevant interest granted for the purpose(s) specified in Column 1 of the Schedule where such use or occupation is other than the declared purpose of the reserve

The Hon NIALL BLAIR, MLC Minister for Lands and Water

### Schedule

#### Column 1

Column 2

Access; Road Construction

Reserve No 94613 Public Purpose: Future **Public Requirements** Notified: 10 April 1981 File Reference: 15/03926

### **HAY OFFICE**

### NOTICE OF PURPOSE OTHER THAN THE DECLARED PURPOSE PURSUANT TO SECTION 34A (2) (b) OF THE **CROWN LANDS ACT 1989**

Pursuant to section 34A (2) (b) of the Crown Lands Act 1989, the Crown reserve(s) specified in Column 2 of the Schedule is to be used or occupied under a relevant interest granted for the purpose(s) specified in Column 1 of the Schedule where such use or occupation is other than the declared purpose of the reserve

The Hon NIALL BLAIR, MLC Minister for Lands and Water

#### Schedule

#### Column 1

Sewerage Pipeline

#### Column 2

Reserve No 16117 Public Purpose: Camping, Travelling Stock Notified: 13 August 1892 File Reference: 15/05688

Reserve No 91701 Public Purpose: Youth Centre, Public Recreation Notified: 25 January 1980 File Reference: 15/05688

Reserve No 98150 Public Purpose: Public

Recreation

Notified: 2 May 1986 File Reference: 15/05688

Reserve No 56146 Public Purpose: Generally Notified: 11 May 1923 File Reference: 15/05688 Reserve No 1011268 Public Purpose: Future **Public Requirements** Notified: 3 February 2006 File Reference: 15/05688

### Schedule

#### Column 1

Grazing

#### Column 2

Reserve No 92357 Public Purpose: Future **Public Requirements** Notified: 16 May 1980 File Reference: 15/02103

### **NEWCASTLE OFFICE**

#### NOTIFICATION OF CLOSING OF A ROAD

In pursuance of the provisions of the *Roads Act 1993*, the road hereunder described is closed and the lands comprised therein cease to be public road and the rights of passage and access that previously existed in relation to the road is extinguished. Upon closing, title to the land, comprising the former public road, vests in the body specified in the Schedule hereunder.

The Hon NIALL BLAIR, MLC Minister for Lands and Water

#### **Description**

Parish – Tywong; County – Wynyard Land District – Wagga Wagga; LGA – Wagga Wagga

Road Closed: Lot 1 DP 1209726 subject to easement created by Deposited Plan 1209726

File No: 13/09376

#### Schedule

On closing, the land within Lot 1 DP 1209726 remains vested in the State of New South Wales as Crown land.

#### NOTIFICATION OF CLOSING OF A ROAD

In pursuance of the provisions of the *Roads Act 1993*, the road hereunder described is closed and the lands comprised therein cease to be public road and the rights of passage and access that previously existed in relation to the road is extinguished. Upon closing, title to the land, comprising the former public road, vests in the body specified in the Schedule hereunder.

The Hon NIALL BLAIR, MLC Minister for Lands and Water

### Description

Parish – Bullinda; County – Lincoln Land District – Dunedoo Central; LGA – Warrumbungle

Road Closed: Lot 1 DP 1206221

File No: 09/11493

#### **Schedule**

On closing, the land within Lot 1 DP 1206221 remains vested in the State of New South Wales as Crown land.

### NOTIFICATION OF CLOSING OF A ROAD

In pursuance of the provisions of the *Roads Act 1993*, the road hereunder described is closed and the lands comprised therein cease to be public road and the rights of passage and access that previously existed in relation to the road is extinguished. Upon closing, title to the land, comprising the former public road, vests in the body specified in the Schedule hereunder.

The Hon NIALL BLAIR, MLC Minister for Lands and Water

### **Description**

Parish – Cooper; County – Hardinge Land District – Inverell; LGA – Uralla

Road Closed: Lot 3 DP 1210032

File No: 15/02075

#### Schedule

On closing, the land within Lot 3 DP 1210032 remains vested in the State of New South Wales as Crown land.

### NOTIFICATION OF CLOSING OF A ROAD

In pursuance of the provisions of the *Roads Act 1993*, the road hereunder described is closed and the lands comprised therein cease to be public road and the rights of passage and access that previously existed in relation to the road is extinguished. Upon closing, title to the land, comprising the former public road, vests in the body specified in the Schedule hereunder.

The Hon NIALL BLAIR, MLC Minister for Lands and Water

#### **Description**

Parish – South Wagga Wagga; County – Wynyard Land District – Wagga Wagga; LGA – Wagga Wagga

Road Closed: Lot 1 DP 1203789

File No: WA07H341

#### Schedule

On closing, the land within Lot 1 DP 1203789 remains vested in the State of New South Wales as Crown land.

#### NOTIFICATION OF CLOSING OF A ROAD

In pursuance of the provisions of the *Roads Act 1993*, the road hereunder described is closed and the lands comprised therein cease to be public road and the rights of passage and access that previously existed in relation to the road is extinguished. Upon closing, title to the land, comprising the former public road, vests in the body specified in the Schedule hereunder.

The Hon NIALL BLAIR, MLC Minister for Lands and Water

### **Description**

Parish – Walcha; County – Vernon Land District – Walcha; LGA – Walcha

Road Closed: Lot 3 DP 1210503

File No: 14/05272

### Schedule

On closing, the land within Lot 3 DP 1210503 remains vested in the State of New South Wales as Crown land.

### NOTIFICATION OF CLOSING OF A ROAD

In pursuance of the provisions of the *Roads Act 1993*, the road hereunder described is closed and the lands comprised therein cease to be public road and the rights of passage and access that previously existed in relation to the road is extinguished. Upon closing, title to the land, comprising the former public road, vests in the body specified in the Schedule hereunder.

The Hon NIALL BLAIR, MLC Minister for Lands and Water

### Description

Parish – Junee; County – Clarendon Land District – Wagga Wagga; LGA – Junee

Road Closed: Lot 1 DP 1210352

File No: 15/02076

#### Schedule

On closing, the land within Lot 1 DP 1210352 remains vested in the State of New South Wales as Crown land.

### NOTIFICATION OF CLOSING OF A ROAD

In pursuance of the provisions of the *Roads Act 1993*, the road hereunder described is closed and the lands comprised therein cease to be public road and the rights of passage and access that previously existed in relation to the road is extinguished. Upon closing, title to the land, comprising the former public road, vests in the body specified in the Schedule hereunder.

The Hon NIALL BLAIR, MLC Minister for Lands and Water

#### **Description**

Parish – Gwynne; County – Clarendon Land District – Wagga Wagga; LGA – Junee

Road Closed: Lot 3 DP 1210037

File No: 15/01198

#### Schedule

On closing, the land within Lot 3 DP 1210037 remains vested in the State of New South Wales as Crown land.

#### NOTIFICATION OF CLOSING OF A ROAD

In pursuance of the provisions of the *Roads Act 1993*, the road hereunder described is closed and the lands comprised therein cease to be public road and the rights of passage and access that previously existed in relation to the road is extinguished. Upon closing, title to the land, comprising the former public road, vests in the body specified in the Schedule hereunder.

The Hon NIALL BLAIR, MLC Minister for Lands and Water

### **Description**

Parish – Murrulebale; County – Bourke Land District – Wagga Wagga; LGA – Coolamon

Road Closed: Lots 11-12 DP 1210033

File No: 15/01193

### Schedule

On closing, the land within Lots 11–12 DP 1210033 remains vested in the State of New South Wales as Crown land.

#### NOTIFICATION OF CLOSING OF A ROAD

In pursuance of the provisions of the *Roads Act 1993*, the road hereunder described is closed and the lands comprised therein cease to be public road and the rights of passage and access that previously existed in relation to the road is extinguished. Upon closing, title to the land, comprising the former public road, vests in the body specified in the Schedule hereunder.

The Hon NIALL BLAIR, MLC Minister for Lands and Water

### **Description**

Parish – Moora Moora; County – Gipps Land District – Forbes; LGA – Forbes

Road Closed: Lot 3 DP 1199882

File No: 13/09353 RS

#### Schedule

On closing, the land within Lot 3 DP 1199882 remains vested in the State of New South Wales as Crown land.

### NOTIFICATION OF CLOSING OF A ROAD

In pursuance of the provisions of the *Roads Act 1993*, the road hereunder described is closed and the lands comprised therein cease to be public road and the rights of passage and access that previously existed in relation to the road is extinguished. Upon closing, title to the land, comprising the former public road, vests in the body specified in the Schedule hereunder.

The Hon NIALL BLAIR, MLC Minister for Lands and Water

#### **Description**

Parish – Moora Moora; County – Gipps Land District – Forbes; LGA – Forbes

Road Closed: Lot 1 DP 1199882

File No: 13/09354 RS

#### Schedule

On closing, the land within Lot 1 DP 1199882 remains vested in the State of New South Wales as Crown land.

#### NOTIFICATION OF CLOSING OF A ROAD

In pursuance of the provisions of the *Roads Act 1993*, the road hereunder described is closed and the lands comprised therein cease to be public road and the rights of passage and access that previously existed in relation to the road is extinguished. Upon closing, title to the land, comprising the former public road, vests in the body specified in the Schedule hereunder.

The Hon NIALL BLAIR, MLC Minister for Lands and Water

### **Description**

Parish – Couridjah; County – Camden Land District – Picton; LGA – Wollondilly

Road Closed: Lots 1–2 DP 1210433 (subject to easements created by Deposited Plan DP 1210433)

File No: 14/05680:JT

#### Schedule

On closing, the land within Lots 1–2 DP 1210433 remains vested in the State of New South Wales as Crown land.

### NOTIFICATION OF CLOSING OF A ROAD

In pursuance of the provisions of the *Roads Act 1993*, the road hereunder described is closed and the lands comprised therein cease to be public road and the rights of passage and access that previously existed in relation to the road is extinguished. Upon closing, title to the land, comprising the former public road, vests in the body specified in the Schedule hereunder.

The Hon NIALL BLAIR, MLC Minister for Lands and Water

### **Description**

Parish – Beaufort; County – Bathurst Land District – Blayney; LGA – Blayney

Road Closed: Lots 2–3 DP 1202953 (subject to right of carriageway created by Dealing AJ550196)

File No: 08/2998:JT

On closing, the land within Lots 2–3 DP 1202953 remains vested in the State of New South Wales as Crown land.

#### NOTIFICATION OF CLOSING OF A ROAD

In pursuance of the provisions of the *Roads Act 1993*, the road hereunder described is closed and the lands comprised therein cease to be public road and the rights of passage and access that previously existed in relation to the road is extinguished. Upon closing, title to the land, comprising the former public road, vests in the body specified in the Schedule hereunder.

The Hon NIALL BLAIR, MLC Minister for Lands and Water

#### **Description**

Parishes – Ruby, Buddabadah; County – Oxley Land District – Nyngan; LGA – Bogan

Road Closed: Lots 1-2 DP 1202646

File No: 14/06525

#### Schedule

On closing, the land within Lots 1–2 DP 1202646 remains vested in the State of New South Wales as Crown land.

### **NOWRA OFFICE**

#### NOTIFICATION OF CLOSING OF A ROAD

In pursuance of the provisions of the *Roads Act 1993*, the road hereunder described is closed and the lands comprised therein cease to be public road and the rights of passage and access that previously existed in relation to the road is extinguished. Upon closing, title to the land, comprising the former public road, vests in the body specified in the Schedule hereunder.

The Hon NIALL BLAIR, MLC Minister for Lands and Water

### Description

Parish – Mogendoura; County – St Vincent Land District – Moruya; LGA – Eurobodalla

Road Closed: Lot 1 DP 1209290

File No: 14/01755

#### Schedule

On closing, the land within Lot 1 DP 1209290 remains vested in the State of New South Wales as Crown land.

### NOTICE OF PURPOSE OTHER THAN THE DECLARED PURPOSE PURSUANT TO SECTION 34A (2) (b) OF THE CROWN LANDS ACT 1989

Pursuant to section 34A (2) (b) of the *Crown Lands Act 1989*, the Crown reserve(s) specified in Column 2 of the Schedule is to be used or occupied under a relevant interest granted for the purpose(s) specified in Column 1 of the Schedule where such use or occupation is other than the declared purpose of the reserve

The Hon NIALL BLAIR, MLC Minister for Lands and Water

#### Schedule

#### Column 1

Grazing; Electricity Supply

#### Column 2

Reserve No 23697

Public Purpose: Access Notified: 1 February 1896 File Reference: 15/04860 Reserve No 85303 Public Purpose: Future Public Requirements Notified: 23 April 1965 File Reference: 15/04860

#### Schedule

#### Column 1

Sporting Event

#### Column 2

Reserve No 45715 Public Purpose: Public Recreation, Access Notified: 31 August 1910 File Reference: 15/08573 Reserve No 180071

Public Purpose: Port Facilities and Services Notified: 28 June 1996 File Reference: 15/06509 Reserve No 180072

Public Purpose: Port Facilities and Services Notified: 28 June 1996 File Reference: 15/06509

Reserve No 56146 Public Purpose: Generally Notified: 11 May 1923 File Reference: 15/06509 Reserve No 1011268 Public Purpose: Future

Public Requirements Notified: 3 February 2006 File Reference: 15/06509 Reserve No 1013768 Public Purpose: Port

Facilities, Tourism
Facilities and Associated
Services

Notified: 29 June 2007 File Reference: 15/06509

#### Schedule

### Column 1

Access

### Column 2

Reserve No 755909 Public Purpose: Future Public Requirements Notified: 29 June 2007 File Reference: 15/07547 Reserve No 755931

Public Purpose: Future Public Requirements Notified: 29 June 2007 File Reference: 15/07547

### Column 1 Column 2

Boatshed; Mooring Piles; Wet Area; Jetty; Ramp

Reserve No 56146 Public Purpose: Generally Notified: 11 May 1923 File Reference: 15/04861 Reserve No 1011268 Public Purpose: Future Public Requirements Notified: 3 February 2006 File Reference: 15/04861 Reserve No 23697

Public Purpose: Access Notified: 1 February 1896 File Reference: 15/04861

### ORANGE OFFICE

### APPOINTMENT OF ADMINISTRATOR TO MANAGE A RESERVE TRUST

Pursuant to section 117, Crown Lands Act 1989, the person specified in Column 1 of the Schedule hereunder is appointed as administrator for the term also specified in Column 1, of the reserve trust specified opposite thereto in Column 2, which is trustee of the reserve referred to in Column 3 of the Schedule.

The Hon NIALL BLAIR, MLC Minister for Lands and Water

#### Schedule

Column 1 Column 2 Column 3 David Colin **Bathurst** Dedication **McKIBBIN** Showground No 590074 Trust Public Purpose: For a term Showground commencing Notified: 31 October 2015 19 October 1877 and expiring File Reference: 30 April 2016. OE80R245

### NOTICE OF PURPOSE OTHER THAN THE DECLARED PURPOSE PURSUANT TO SECTION 34A (2) (b) OF THE CROWN LANDS ACT 1989

Pursuant to section 34A (2) (b) of the *Crown Lands Act 1989*, the Crown reserve(s) specified in Column 2 of the Schedule is to be used or occupied under a relevant interest granted for the purpose(s) specified in Column 1 of the Schedule where such use or occupation is other than the declared purpose of the reserve

The Hon NIALL BLAIR, MLC Minister for Lands and Water

#### Schedule

#### Column 1 Column 2

Grazing Reserve No 43810 Public Purpose: Water,

Camping

Notified: 28 April 1909 File Reference: 14/08778 Reserve No 94715 Public Purpose: Future

Public Requirements Notified: 1 May 1981 File Reference: 14/08778

#### Schedule

#### Column 1 Column 2

Access; Road Construction Reserve No 83473

Reserve No 83473 Public Purpose: Public

Recreation

Notified: 29 September

1961

File Reference: 15/05614

Reserve No 87763 Public Purpose: College of Advanced Education

Notified: 15 May 1970 File Reference: 15/05614

### SYDNEY METROPOLITAN OFFICE

#### **ROADS ACT 1993**

### ORDER

Transfer of a Crown Road to Council

In pursuance of the provisions of section 151, *Roads Act* 1993, the Crown public road specified in Schedule 1 is transferred to the Roads Authority specified in Schedule 2, as from the date of publication of this notice and from that date the road specified in Schedule 1 ceases to be a Crown public road.

The Hon NIALL BLAIR, MLC Minister for Lands and Water

### Schedule 1

Land District – Metropolitan Local Government Area – The Hills Shire Parish – Castle Hill; County – Cumberland

Those parts of Crown public road extending off Foxhall Road at Kellyville as shown by solid black shading on the diagram hereunder.



Roads Authority: The Hills Shire Council

File No: 15/01593

#### Schedule 1

Land District – Windsor Local Government Area – The Hills Shire Parish – Maroota; County – Cumberland

Part Crown public road known as Blakers Road at Maroota as shown by solid black shading on the diagram hereunder.



**Note:** Transfer of ownership of the abovementioned road is binding and as such the Crown will not entertain any proposal for it to be returned to Crown ownership.

### Schedule 2

Roads Authority: The Hills Shire Council

File No: 14/05784

### **TAMWORTH OFFICE**

### NOTIFICATION OF CLOSING OF A ROAD

In pursuance of the provisions of the *Roads Act 1993*, the road hereunder described is closed and the lands comprised therein cease to be public road and the rights of passage and access that previously existed in relation to the road is extinguished. Upon closing, title to the land, comprising the former public road, vests in the body specified in the Schedule hereunder.

The Hon NIALL BLAIR, MLC Minister for Lands and Water

### **Description**

Parish – Holmes; County – Arrawatta Land District – Warialda; LGA – Inverell

Road Closed: Lot 1 DP 1211432

File No: 07/4908

#### Schedule

On closing, the land within Lot 1 DP 1211432 remains vested in the State of New South Wales as Crown land.

### TAREE OFFICE

#### NOTIFICATION OF CLOSING OF ROAD

In pursuance of the provisions of the *Roads Act 1993*, the road hereunder described is closed and the land comprised therein ceases to be a public road and the rights of passage and access that previously existed in relation to the road are extinguished. On road closing, title to the land comprising the former public road vests in the body specified in the Schedule hereunder.

The Hon NIALL BLAIR, MLC Minister for Lands and Water

#### **Description**

Parish – Congarinni; County – Raleigh Land District – Kempsey; LGA – Nambucca Shire

Roads Closed: Lot 1 DP 1208060 at Macksville

DPI File Reference: 12/04733

#### Schedule

On closing, the land within Lot 1 DP 1208060 remains vested in Nambucca Shire as operational land for the purposes of the *Local Government Act 1993*.

Councils reference: RF203, Short Street

# APPOINTMENT OF ADMINISTRATOR TO MANAGE A RESERVE TRUST

Pursuant to section 117, Crown Lands Act 1989, the person specified in Column 1 of the Schedule hereunder is appointed as administrator for the term also specified in Column 1, of the reserve trust specified opposite thereto in Column 2, which is trustee of the reserve referred to in Column 3 of the Schedule.

The Hon NIALL BLAIR, MLC Minister for Lands and Water

#### Schedule

Column 1 Column 2 Co

Steve ROWE Kempsey Showground No

For a term Trust Put
commencing the date of this notice and expiring No
17 September 7 Column 2
2016.

Column 3
Dedication
No 610019
Public Purpose:
Showground,
Addition
Notified:
7 October 1884
File Reference:
TE80R216-006

#### APPOINTMENT OF TRUST BOARD MEMBERS

Pursuant to section 93 of the *Crown Lands Act 1989*, the persons whose names are specified in Column 1 of the Schedule hereunder are appointed, for the terms of office specified in that Column, as members of the trust board for the reserve trust specified opposite thereto in Column 2, which has been established and appointed as trustee of the reserve referred to opposite thereto in Column 3 of the Schedule.

The Hon NIALL BLAIR, MLC Minister for Lands and Water

#### Schedule

Column 1	Column 2	Column 3
William Donald WILSON	Tuncurry Public Hall Reserve	Reserve No 54151
(re-appointment) Jane	Trust	Public Purpose: Public Hall Notified:
DARGAVILLE (new member)		10 September 1920
For a term commencing the date of this notice		File Reference: TE80R193-002
and expiring 19 April 2020.		

### NOTICE OF PURPOSE OTHER THAN THE DECLARED PURPOSE PURSUANT TO SECTION 34A (2) (b) OF THE CROWN LANDS ACT 1989

Pursuant to section 34A (2) (b) of the *Crown Lands Act 1989*, the Crown reserve(s) specified in Column 2 of the Schedule is to be used or occupied under a relevant interest granted for the purpose(s) specified in Column 1 of the Schedule where such use or occupation is other than the declared purpose of the reserve

The Hon NIALL BLAIR, MLC Minister for Lands and Water

### Schedule

#### Column 1

#### Column 2

Access To Water; Fuel Storage/Supply

Reserve No 81663 Public Purpose: Public Recreation Notified: 12 June 1959 File Reference: 14/00101 Reserve No 56146 Public Purpose: Generally Notified: 11 May 1923 File Reference: 14/00101 Reserve No 1011268 Public Purpose: Future Public Requirements Notified: 3 February 2006

File Reference: 14/00101

### WAGGA WAGGA OFFICE

#### APPOINTMENT OF ADMINISTRATOR TO MANAGE A RESERVE TRUST

Pursuant to section 117, Crown Lands Act 1989, the person specified in Column 1 of the Schedule hereunder is appointed as administrator for the term also specified in Column 1, of the reserve trust specified opposite thereto in Column 2, which is trustee of the reserve referred to in Column 3 of the Schedule.

The Hon NIALL BLAIR, MLC Minister for Lands and Water

#### Schedule

Column 1	Column 2	Column 3
Julie WALSH	Albury	Dedication
For a term	Showground Trust	No 1002198 Public Purpose:
commencing	Trust	Showground
26 September		Notified:
2015 and expiring 25 March 2016.		1 November 1957
		Dedication No 620063
		Public Purpose:
		Showground
		Notified:
		26 November 1948
		File Reference:
		WA80R109

#### Schedule

Column 1	Column 2	Column 3
Garry John	Temora	Dedication
WHITLEY	Showground	No 620071
	Trust	Public Purpose:
For a term		Showground
commencing		Notified:
26 September		10 September
2015 and expiring		1886
25 March 2016.		File Reference:
		WA80R191-05

### NOTICE OF PURPOSE OTHER THAN THE DECLARED PURPOSE PURSUANT TO SECTION 34A (2) (b) OF THE CROWN LANDS ACT 1989

Pursuant to section 34A (2) (b) of the *Crown Lands Act 1989*, the Crown reserve(s) specified in Column 2 of the Schedule is to be used or occupied under a relevant interest granted for the purpose(s) specified in Column 1 of the Schedule where such use or occupation is other than the declared purpose of the reserve

The Hon NIALL BLAIR, MLC Minister for Lands and Water

#### Column 1

Recreation

#### Column 2

Reserve No 85440 Public Purpose: Public Recreation, Preservation of Native Flora and Fauna, **Resting Place** Notified: 3 September 1965 File Reference: 15/03958 Reserve No 98033

Notified: 20 December 1985

File Reference: 15/03958

Public Purpose: Access

### The Hon NIALL BLAIR, MLC Minister for Lands and Water

#### Schedule

NOTICE OF PURPOSE OTHER THAN THE DECLARED PURPOSE PURSUANT

TO SECTION 34A (2) (b) OF THE **CROWN LANDS ACT 1989** 

Pursuant to section 34A (2) (b) of the Crown Lands Act 1989,

the Crown reserve(s) specified in Column 2 of the Schedule

is to be used or occupied under a relevant interest granted for

the purpose(s) specified in Column 1 of the Schedule where

such use or occupation is other than the declared purpose

#### Column 1

Sporting Event

of the reserve

#### Column 2

Reserve No 84117 Public Purpose: Racecourse, Public Recreation

Notified: 21 December

1962

File Reference: 15/08704 Reserve No 91317 Public Purpose: Village

**Purposes** 

Notified: 17 November

1978

File Reference: 15/08704 Reserve No 230078 Public Purpose: Urban

Services

File Reference: 15/08704 Reserve No 1012588 Public Purpose: Access and Public Requirements, Rural Services, Tourism Purposes and Environmental and Heritage Conservation

Notified: 1 November 1991

Notified: 10 November 2006

File Reference: 15/08704 Reserve No 1024168 Public Purpose: Opal Mining and Exploration and

Public Access

Notified: 4 December 2009 File Reference: 15/08704

### Schedule

### Column 1

Grazing

#### Column 2

Reserve No 1013830 Public Purpose: Future **Public Requirements** Notified: 29 June 2007 File Reference: 15/04863

### WESTERN REGION OFFICE

#### APPOINTMENT OF TRUST BOARD MEMBERS

Pursuant to section 93 of the Crown Lands Act 1989, the persons whose names are specified in Column 1 of the Schedule hereunder are appointed, for the terms of office specified in that Column, as members of the trust board for the reserve trust specified opposite thereto in Column 2, which has been established and appointed as trustee of the reserve referred to opposite thereto in Column 3 of the Schedule.

The Hon NIALL BLAIR, MLC Minister for Lands and Water

#### Schedule

Column 1	Column 2	Column 3
Jenny MOLYNEUX (new member) Barbara Beemer MORITZ (re-appointment) Graeme Albert ANDERSON (re-appointment) Len CRAM	Lightning Ridge Historical Society Trust	Public Purpose: Preservation of Historical Sites and Buildings Notified: 6 November 1981 Reserve No 96499
(re-appointment) Jennifer Rene BRAMMALL (new member) For a term commencing the date of this notice		Public Purpose: Preservation of Historical Sites and Buildings Notified: 10 December 1982 File Reference:
and expiring		09/04274

17 September

2020.

# **Other Government Notices**

### **ASSOCIATIONS INCORPORATION ACT 2009**

Cancellation of Incorporation Pursuant to Section 76

Take notice that the incorporation of the following associations is cancelled by this notice pursuant to section 76 of the *Associations Incorporation Act 2009*.

ACUPUNCTURE NETWORK AUSTRALIA INCORPORATED	INC9883010
AUS-CHINA CHARITY INCORPORATED	INC9891259
BECAUSE YOU CAN BEST BIRTH INCORPORATED	INC9891280
BEKAAKAFRA CHARITABLE ASSOCIATION INCORPORATED	INC9890054
BET MANDAEAN SOCIETY INCORPORATED	INC9890294
BOR YOUTH (NSW) INCORPORATED	INC9888109
BOURKE TOUCH FOOTBALL ASSOCIATION INCORPORATED	INC9890205
BRADBURY INN FISHING CLUB INCORPORATED	INC9889408
BRIGHT START COLLEGE INCORPORATED	INC9890296
CABROGAL INCORPORATED	INC9888568
CARRICK INSTITUTE ALUMNI ASSOCIATION OF AUSTRALIA INCORPORATED	INC9890980
CEBS-THE ANGLICAN BOYS SOCIETY (DIOCESE OF SYDNEY) INC	Y1243104
CENTER FOR EDUCATION RESEARCH AND DEVELOPMENT INCORPORATED	INC9890479
CENTRAL COAST AFL MASTERS INCORPORATED	INC9890776
CHINESE HEALTH & FREEDOM ASSOCIATION INCORPORATED	INC9889473
CIRCOLO BELLINI INCORPORATED	INC9891419
CITY EAST PRECINT COMMITTEE INCORPORATED	INC9887783
COMLEROY ROAD SCHOOL OF ARTS (MEMBERS) INCORPORATED	INC9887342
COMMUNITY WEST SPORTS ASSOCIATION INCORPORATED	INC9891494
CONGOLESE COMMUNITY OF AUSTRALIA INCORPORATED	INC9890785
DA HUNG WU SHU & SPORTS ASSOCIATION (SOUTHERN REGION) INCORPORATED	INC9890664

INC9890738
INC9885606
INC9891313
Y0997631
Y1827805
INC9885136
INC9886295
INC9888571
Y2651227
Y2831519
INC9882058
Y0899042
Y2160300
Y0481041
INC9877760
INC9882072
Y2090440

Cancellation is effective as at the date of gazettal.

Dated this 18th day of September 2015

CHRISTINE GOWLAND Delegate of the Commissioner NSW Fair Trading

#### **ASSOCIATIONS INCORPORATION ACT 2009**

Cancellation of Association Pursuant to Section 76

### **ERRATUM**

The notice that appeared in the *New South Wales Government Gazette* No 75 dated 4 September 2015, cancelling the COALFIELDS FAMILY 4X4 CLUB INCORPORATED, INC9889537 was published in error.

The above association remains an Incorporated Association under the *Associations Incorporation Act 2009*.

This notice corrects that error.

Dated this 16th day of September 2015

CHRISTINE GOWLAND Delegate of the Commissioner NSW Fair Trading

#### ASSOCIATIONS INCORPORATION ACT 2009

Cancellation of Association Pursuant to Section 76

#### **ERRATUM**

The notice that appeared in the *New South Wales Government Gazette* No 59 dated 17 July 2015, cancelling the SINGLETON WOODWORKERS CLUB INCORPORATED, INC9890144 was published in error.

The above association remains an Incorporated Association under the *Associations Incorporation Act 2009*.

This notice corrects that error.

Dated this 16th day of September 2015

CHRISTINE GOWLAND Delegate of the Commissioner NSW Fair Trading

#### ASSOCIATIONS INCORPORATION ACT 2009

Cancellation of Association Pursuant to Section 76

#### **ERRATUM**

The notice that appeared in the *New South Wales Government Gazette* No 72 dated 28 August 2015, cancelling the WYCARE INCORPORATED, INC9880501 was published in error

The above association remains an Incorporated Association under the *Associations Incorporation Act 2009*.

This notice corrects that error.

Dated this 16th day of September 2015

CHRISTINE GOWLAND Delegate of the Commissioner NSW Fair Trading

#### **COMPANION ANIMALS REGULATION 2008**

#### **ORDER**

Organisations Approved by the Chief Executive, Local Government under Clause 16 (d)

Pursuant to clause 16 (d) of the *Companion Animals Regulation 2008*, the organisation listed in Schedule 1 is hereby approved, subject to the conditions contained in Schedule 2.

### Schedule 1

Name of organisation	Address of organisation
Companion Animal Rescue & Adoption Inc (CARA)	23 Mayo Street Weetangera ACT 2614

#### Schedule 2

- 1. The exemption under clause 16 (d) of the *Companion Animals Regulation 2008* from the requirements of section 9 of the *Companion Animals Act 1998* only applies to an animal in the custody of an organisation listed in Schedule 1:
  - a) if the organisation is holding that animal for the sole purpose of re-housing the animal with a new owner; and
  - b) if the organisation maintains appropriate records that show compliance with the *Companion Animals Act 1998*, *Companion Animals Regulation 2008* and the Guidelines for Approval to be an Organisation Exempt from Companion Animal Registration under clause 16 (d) of the *Companion Animals Regulation 2008*; and
  - c) if the organisation maintains a register that is made available to the relevant local council and the Office of Local Government as requested. The Register must list the names of all carers involved in the rehoming of animals and the locations of all animals received under the exemption while in the custody of the organisation.
- 2. The exemption under clause 16 (d) of the *Companion Animals Regulation 2008* from the requirements of section 9 of the *Companion Animals Act 1998* expires five years from the date of this order, unless revoked or varied at an earlier time.

Date: 9 September 2015

MARCIA DOHENY Chief Executive

Office of Local Government

### **COMPANION ANIMALS REGULATION 2008**

### ORDER

Organisations Approved by the Chief Executive, Local Government under Clause 16 (d)

Pursuant to clause 16 (d) of the *Companion Animals Regulation 2008*, the organisation listed in Schedule 1 is hereby approved, subject to the conditions contained in Schedule 2.

#### Schedule 1

Name of organisation	Address of organisation
Domestic Animal Birth- Control Co-Operative Society Ltd	14 Alice Street South Wiley Park NSW 2195

#### Schedule 2

- . The exemption under clause 16 (d) of the *Companion Animals Regulation 2008* from the requirements of section 9 of the *Companion Animals Act 1998* only applies to an animal in the custody of an organisation listed in Schedule 1:
  - if the organisation is holding that animal for the sole purpose of re-housing the animal with a new owner; and
  - b) if the organisation maintains appropriate records that show compliance with the *Companion Animals Act 1998, Companion Animals Regulation*

- 2008 and the Guidelines for Approval to be an Organisation Exempt from Companion Animal Registration under clause 16 (d) of the Companion Animals Regulation 2008; and
- c) if the organisation maintains a register that is made available to the relevant local council and the Office of Local Government as requested. The Register must list the names of all carers involved in the rehoming of animals and the locations of all animals received under the exemption while in the custody of the organisation.
- 2. The exemption under clause 16 (d) of the *Companion Animals Regulation 2008* from the requirements of section 9 of the *Companion Animals Act 1998* expires five years from the date of this order, unless revoked or varied at an earlier time.

Date: 9 September 2015
MARCIA DOHENY
Chief Executive
Office of Local Government

### **COMPANION ANIMALS REGULATION 2008**

#### **ORDER**

Organisations Approved by the Chief Executive, Local Government under Clause 16 (d)

Pursuant to clause 16 (d) of the *Companion Animals Regulation 2008*, the organisation listed in Schedule 1 is hereby approved, subject to the conditions contained in Schedule 2.

#### Schedule 1

Name of organisation	Address of organisation
Hunter Animal Rescue	PO Box 166 Charlestown NSW 2290

#### Schedule 2

- 1. The exemption under clause 16 (d) of the *Companion Animals Regulation 2008* from the requirements of section 9 of the *Companion Animals Act 1998* only applies to an animal in the custody of an organisation listed in Schedule 1:
  - a) if the organisation is holding that animal for the sole purpose of re-housing the animal with a new owner; and
  - b) if the organisation maintains appropriate records that show compliance with the *Companion Animals Act 1998*, *Companion Animals Regulation 2008* and the Guidelines for Approval to be an Organisation Exempt from Companion Animal Registration under clause 16 (d) of the *Companion Animals Regulation 2008*; and
  - c) if the organisation maintains a register that is made available to the relevant local council and the Office of Local Government as requested. The Register must list the names of all carers involved in the rehoming of animals and the locations of all animals received under the exemption while in the custody of the organisation.

2. The exemption under clause 16 (d) of the *Companion Animals Regulation 2008* from the requirements of section 9 of the *Companion Animals Act 1998* expires five years from the date of this order, unless revoked or varied at an earlier time.

Date: 9 September 2015

MARCIA DOHENY

Chief Executive

Office of Local Government

### **COMPANION ANIMALS REGULATION 2008**

#### **ORDER**

Organisations Approved by the Chief Executive, Local Government under Clause 16 (d)

Pursuant to clause 16 (d) of the *Companion Animals Regulation 2008*, the organisation listed in Schedule 1 is hereby approved, subject to the conditions contained in Schedule 2.

#### Schedule 1

Name of organisation	Address of organisation
Labrador Rescue	1257 Cooks Hill Road
Incorporated	Yass NSW 2587

#### Schedule 2

- 1. The exemption under clause 16 (d) of the *Companion Animals Regulation 2008* from the requirements of section 9 of the *Companion Animals Act 1998* only applies to an animal in the custody of an organisation listed in Schedule 1:
  - if the organisation is holding that animal for the sole purpose of re-housing the animal with a new owner; and
  - b) if the organisation maintains appropriate records that show compliance with the *Companion Animals Act 1998*, *Companion Animals Regulation 2008* and the Guidelines for Approval to be an Organisation Exempt from Companion Animal Registration under clause 16 (d) of the *Companion Animals Regulation 2008*; and
  - c) if the organisation maintains a register that is made available to the relevant local council and the Office of Local Government as requested. The Register must list the names of all carers involved in the rehoming of animals and the locations of all animals received under the exemption while in the custody of the organisation.
- 2. The exemption under clause 16 (d) of the *Companion Animals Regulation 2008* from the requirements of section 9 of the *Companion Animals Act 1998* expires five years from the date of this order, unless revoked or varied at an earlier time.

Date: 9 September 2015

MARCIA DOHENY Chief Executive

Office of Local Government

### **COMPANION ANIMALS REGULATION 2008**

#### ORDER

Organisations Approved by the Chief Executive, Local Government under Clause 16 (d)

Pursuant to clause 16 (d) of the *Companion Animals Regulation 2008*, the organisation listed in Schedule 1 is hereby approved, subject to the conditions contained in Schedule 2.

#### Schedule 1

Name of organisation	Address of organisation
No Kill Pet Rescue	PO Box 202 Merrylands NSW 2160

#### Schedule 2

- 1. The exemption under clause 16 (d) of the *Companion Animals Regulation 2008* from the requirements of section 9 of the *Companion Animals Act 1998* only applies to an animal in the custody of an organisation listed in Schedule 1:
  - a) if the organisation is holding that animal for the sole purpose of re-housing the animal with a new owner; and
  - b) if the organisation maintains appropriate records that show compliance with the *Companion Animals Act 1998*, *Companion Animals Regulation 2008* and the Guidelines for Approval to be an Organisation Exempt from Companion Animal Registration under clause 16 (d) of the *Companion Animals Regulation 2008*; and
  - c) if the organisation maintains a register that is made available to the relevant local council and the Office of Local Government as requested. The Register must list the names of all carers involved in the rehoming of animals and the locations of all animals received under the exemption while in the custody of the organisation.
- 2. The exemption under clause 16 (d) of the *Companion Animals Regulation 2008* from the requirements of section 9 of the *Companion Animals Act 1998* expires five years from the date of this order, unless revoked or varied at an earlier time.

Date: 9 September 2015
MARCIA DOHENY
Chief Executive
Office of Local Government

### **COMPANION ANIMALS REGULATION 2008**

#### **ORDER**

Organisations Approved by the Chief Executive, Local Government under Clause 16 (d)

Pursuant to clause 16 (d) of the *Companion Animals Regulation 2008*, the organisation listed in Schedule 1 is hereby approved, subject to the conditions contained in Schedule 2.

#### Schedule 1

Name of organisation	Address of organisation
Paws Crossed Animal	3 Illusions Court
Rescue Inc	Hallidays Point NSW 2430

#### Schedule 2

- . The exemption under clause 16 (d) of the *Companion Animals Regulation 2008* from the requirements of section 9 of the *Companion Animals Act 1998* only applies to an animal in the custody of an organisation listed in Schedule 1:
  - if the organisation is holding that animal for the sole purpose of re-housing the animal with a new owner; and
  - b) if the organisation maintains appropriate records that show compliance with the *Companion Animals Act 1998*, *Companion Animals Regulation 2008* and the Guidelines for Approval to be an Organisation Exempt from Companion Animal Registration under clause 16 (d) of the *Companion Animals Regulation 2008*; and
  - c) if the organisation maintains a register that is made available to the relevant local council and the Office of Local Government as requested. The Register must list the names of all carers involved in the rehoming of animals and the locations of all animals received under the exemption while in the custody of the organisation.
- 2. The exemption under clause 16 (d) of the *Companion Animals Regulation 2008* from the requirements of section 9 of the *Companion Animals Act 1998* expires five years from the date of this order, unless revoked or varied at an earlier time.

Date: 9 September 2015
MARCIA DOHENY
Chief Executive

Office of Local Government

#### **COMPANION ANIMALS REGULATION 2008**

#### **ORDER**

Organisations Approved by the Chief Executive, Local Government under Clause 16 (d)

Pursuant to clause 16 (d) of the *Companion Animals Regulation 2008*, the organisation listed in Schedule 1 is hereby approved, subject to the conditions contained in Schedule 2.

### Schedule 1

Name of organisation	Address of organisation
Seniors and Silky Rescue Inc	PO Box 3026 Marrickville Metro NSW 2204

- 1. The exemption under clause 16 (d) of the *Companion Animals Regulation 2008* from the requirements of section 9 of the *Companion Animals Act 1998* only applies to an animal in the custody of an organisation listed in Schedule 1:
  - a) if the organisation is holding that animal for the sole purpose of re-housing the animal with a new owner; and
  - b) if the organisation maintains appropriate records that show compliance with the *Companion Animals Act 1998*, *Companion Animals Regulation 2008* and the Guidelines for Approval to be an Organisation Exempt from Companion Animal Registration under clause 16 (d) of the *Companion Animals Regulation 2008*; and
  - c) if the organisation maintains a register that is made available to the relevant local council and the Office of Local Government as requested. The Register must list the names of all carers involved in the rehoming of animals and the locations of all animals received under the exemption while in the custody of the organisation.
- 2. The exemption under clause 16 (d) of the *Companion Animals Regulation 2008* from the requirements of section 9 of the *Companion Animals Act 1998* expires five years from the date of this order, unless revoked or varied at an earlier time.

Date: 9 September 2015
MARCIA DOHENY
Chief Executive
Office of Local Government

#### **DISTRICT COURT ACT 1973**

District Court of New South Wales

#### **DIRECTION**

Pursuant to section 173 of the *District Court Act 1973*, I direct that the District Court shall sit in its criminal jurisdiction at the place and time shown as follows:

Wagga Wagga 10am 16 November 2015 (1 week)

Dated this 11th day of September 2015

D M PRICE Chief Judge

#### **GEOGRAPHICAL NAMES ACT 1966**

Pursuant to the provisions of section 10 of the *Geographical Names Act 1966*, the Geographical Names Board has this day assigned the name listed hereunder as a geographical name.

Light Horse Reserve for a reserve located at the intersection of Evans Avenue and Florence Avenue, Eastlakes in the Botany Bay LGA.

The position and extent for this feature is recorded and shown within the Geographical Names Register of New South Wales. This information can be accessed through the Board's website at <a href="https://www.gnb.nsw.gov.au">www.gnb.nsw.gov.au</a>.

D MOONEY Chairman Geographical Names Board

#### **HEALTH ADMINISTRATION ACT 1982**

### LAND ACQUISITION (JUST TERMS COMPENSATION) ACT 1991

Notice of Acquisition of Land by Compulsory Process for the Purposes of the Health Administration Act 1982

Pursuant to section 10 of the *Health Administration Act* 1982 and section 19 (1) of the *Land Acquisition (Just Terms Compensation) Act* 1991, the Health Administration Corporation by its delegate declares, with the approval of the Governor, that the land described in the Schedule below is by this notice acquired by compulsory process for the purposes of the *Health Administration Act* 1982.

Signed at Sydney this 16th day of September 2015.

**BRYSON WILSON** 

Manager, Asset Services NSW Ministry of Health a duly authorised delegate of the Health Administration Corporation

#### Schedule

#### **Bathurst Ambulance Station**

All that piece or parcel of freehold land situated in the Bathurst Region Local Government Area, Parish of Bathurst, County of Bathurst, being Volume 4133 Folio 4.

#### **Bondi Ambulance Station**

All that piece or parcel of freehold land situated in the Waverley Local Government Area, Parish of Alexandria, County of Cumberland, being Volume 6258 Folio 233.

#### **Evans Head Ambulance Station**

All that piece or parcel of freehold land situated in the Richmond Valley Local Government Area, Parish of Riley, County of Richmond, being Volume 5982 Folio 68.

### **Grafton Ambulance Station**

All that piece or parcel of freehold land situated in the Clarence Valley Local Government Area, Parish of Great Marlow, County of Clarence, being Volume 4371 Volume 54.

### **Griffith Ambulance Station**

All that piece or parcel of freehold land situated in the Griffith Local Government Area, Parish of Jondaryan, County of Cooper, being Volume 5480 Folio 59.

#### Lake Cargelligo Ambulance Station

All that piece or parcel of freehold land situated in the Lachlan Local Government Area, Parish of Gurangully, County of Dowling, being Volume 7284 Folio 134.

#### **Leeton Ambulance Station**

All that piece or parcel of freehold land situated in the Leeton Local Government Area, Parish of Willimbong, County of Cooper, being Volume 5702 Folio 231.

#### Narooma Ambulance Station

All that piece or parcel of freehold land situated in the Eurobodalla Shire Local Government Area, Parish of Narooma, County of Dampier, being Auto-Consol 10901-134.

### **Raymond Terrace Ambulance Station**

All that piece or parcel of freehold land situated in the Port Stephens Local Government Area, Parish of Eldon, County of Gloucester, being Volume 7268 Folio 189.

### **HEALTH ADMINISTRATION ACT 1982**

# LAND ACQUISITION (JUST TERMS COMPENSATION) ACT 1991

Notice of Acquisition of Land by Compulsory Process for the Purposes of the Health Administration Act 1982

Pursuant to section 10 of the *Health Administration Act* 1982 and section 19 (1) of the *Land Acquisition (Just Terms Compensation) Act* 1991, the Health Administration Corporation by its delegate declares, with the approval of the Governor, that the land described in the Schedule below is by this notice acquired by compulsory process for the purposes of the *Health Administration Act* 1982.

Signed at Sydney this 16th day of September 2015.

BRYSON WILSON Manager, Asset Services NSW Ministry of Health a duly authorised delegate of the Health Administration Corporation

#### Schedule

Land

All that piece or parcel of land situated at Orange in the Orange Local Government Area, Parish of Orange, County of Wellington comprising Lot 1 Section 4 in DP 758817.

### POISONS AND THERAPEUTIC GOODS REGULATION 2008

**ORDER** 

Withdrawal of Drug Authority

In accordance with the provisions of clause 175 (1) of the *Poisons and Therapeutic Goods Regulation 2008* an Order has been made on Dr Christian GHAN (MED0000967171) Eastwood, NSW prohibiting him, until further notice, as a medical practitioner from supplying, having possession of or issuing a prescription for a drug of addiction as authorised by clauses 101 and 77 of the Regulation.

This Order is to take effect on and from 17 September 2015.

Dated at Sydney, 9 September 2015

Dr MARY FOLEY Secretary NSW Health

### **HOMEBUSH MOTOR RACING (SYDNEY 400) ACT 2008**

Order Nominating the Declared Racing Area under the Homebush Motor Racing (Sydney 400) Act 2008

I, Stuart Ayres, Minister for Trade, Tourism and Major Events, in pursuance of section 12 (1) of the *Homebush Motor Racing (Sydney 400) Act 2008* (the Act) and having sought and obtained the advice of Destination NSW, do, by this Order declare that the area within the red line outlined in Schedule 1 but excluding the areas marked one (1) through six (6) within the yellow lines as the Declared Racing Area at Sydney Olympic Park under the Act.

Dated this 9th day of September 2015.

STUART AYRES, MP Minister for Trade, Tourism and Major Events

#### Schedule 1



### **HOMEBUSH MOTOR RACING (SYDNEY 400) ACT 2008**

Order Designating Homebush Motor Racing Period under the Homebush Motor Racing (Sydney 400) Act 2008

I, Stuart Ayres, Minister for Trade, Tourism and Major Events, in pursuance of section 12 (2) of the *Homebush Motor Racing (Sydney 400) Act 2008* (the Act) and having sought and obtained the advice of Destination NSW, do, by this Order designate the following as the period during which a Homebush motor race may be conducted at Sydney Olympic Park under the Act.

12:00 midnight Wednesday 2 December 2014 to 6:00 pm Monday 7 December 2015.

Dated this 9th day of September 2015.

STUART AYRES, MP Minister for Trade, Tourism and Major Events Minister for Sport

#### **HOMEBUSH MOTOR RACING (SYDNEY 400) ACT 2008**

Order Approving Person Who May Apply for an Authorisation to Conduct a Race under the Homebush Motor Racing (Sydney 400) Act 2008

I, Stuart Ayres, Minister for Trade, Tourism and Major Events, in pursuance of section 13 (1) of the *Homebush Motor Racing (Sydney 400) Act 2008* (the Act) and having sought and obtained the advice of Destination NSW, do, by this Order approve the person described in Schedule 1 as the person who may apply for an authorisation under section 15 of the Act.

The application must be made after 1 July 2015 for the Homebush Motor Racing Period for 2015.

The application must be made in a manner which is generally in accordance with Schedule 2.

Dated this 9th day of September 2015.

STUART AYRES, MP Minister for Trade, Tourism and Major Events Minister for Sport

### Order Approving Person Who May Apply For An Authorisation To Conduct A Race Under The Homebush Motor Racing (Sydney 400) Act 2008

#### Schedule 1

V8 Supercars Australia Pty Limited.

#### Schedule 2

Any application for an authorisation under section 15 of the Act must:

- 1. Be in writing
- 2. Be delivered to Destination NSW
- 3. Indicate the year or years for which the authorisation is sought
- 4. Contain details of all aspects of the proposed Homebush motor race, for which authorisation is sought, including all races, other events and ancillary activities, to the degree of detail as may reasonably be required by the Authority, including:
  - (a) A detailed description of all races, other events and ancillary activities
  - (b) Details of the type, number, duration and times of all races, other events and ancillary activities
  - (c) A detailed schedule of all activities proposed during the whole of the race period (within the meaning of that term in section 12 (2) of the Act)
  - (d) Detailed plans and diagrams showing the layout of all races, other events and ancillary activities
  - (e) Detailed access and traffic management plans showing how pedestrian, vehicular and other traffic will be managed, having regard to public safety and convenience, including:
    - (i) limiting access to the track, pits and other areas to be used by racing cars, and associated personnel and equipment
    - (ii) access to public areas
    - (iii) crowd control generally
    - (iv) traffic generated by patrons
    - (v) public parking and access to nearby public roads
    - (vi) access to public transport
    - (vii) access in and about the declared racing area generally; and
    - (viii) access in and about areas nearby to the declared racing area including any leased area.

### **HOMEBUSH MOTOR RACING (SYDNEY 400) ACT 2008**

Order to Declare Prohibition of Certain Advertising on Buildings and Structures under the Homebush Motor Racing (Sydney 400) Act 2008

I, Stuart Ayres, Minister for Trade, Tourism and Major Events, in pursuance of section 37 (1) of the *Homebush Motor Racing (Sydney 400) Act 2008* (the Act) and having sought and obtained the advice of Destination NSW, do, by this Order declare the area hatched in red and bounded by the outside of the red line in Schedule 1 to be an **advertising controlled site** at Sydney Olympic Park, under the provisions of section 37 of the Act, for the period 4 December to 7 December 2015 inclusive.

Dated this 9th day of September 2015.

STUART AYRES, MP Minister for Trade, Tourism and Major Events Minister for Sport



# **COUNCIL NOTICES**

#### **BEGA VALLEY SHIRE COUNCIL**

ROADS ACT 1993

Naming of Roads

Notice is hereby given that Bega Valley Shire Council, pursuant to section 162 of the *Roads Act 1993*, has officially re-named the section of road previously known as Upper Boggy Creek Road, Millingandi as shown hereunder:

Name Locality
BOGGY CREEK ROAD Millingandi

### **Description**

The section of road to be re-named is an extension of Boggy Creek Road at Millingandi accessed from Millingandi Road. Upon extension of Boggy Creek Road, this section has historically been referred to as Upper Boggy Creek Road; however there has been much confusion experienced since that time due to similarity of road names (Upper Boggy Creek Road and Boggy Creek Road). It is therefore proposed that the entire section of road be re-named as Boggy Creek Road.

LEANNE BARNES, General Manager, Bega Valley Shire Council, PO Box 492, Bega NSW 2550

GNB Ref: 0021 [8147]

#### **GOSFORD CITY COUNCIL**

ROADS ACT 1993

Naming of Roads

Notice is hereby given that Gosford City Council, pursuant to section 162 of the *Roads Act 1993*, has officially named the road(s) as shown hereunder:

NameLocalitySANDCASTLE CLOSEForresters Beach

### **Description**

Commencing at the north-westerly end of Henrys Road Forresters Beach and proceeding in a south westerly direction, ending in a cul-de-sac. This is classified as a Right of Access and Easement for Services Variable Width in the proposed subdivision of Lots 1 to 8 DP 23010. Council intends to name this accessway as a Private Road.

PAUL ANDERSON, Chief Executive Officer, Gosford City Council, PO Box 21, Gosford NSW 2250

GNB Ref: 0071 [8148]

### **HAY SHIRE COUNCIL**

ROADS ACT 1993

Naming of Roads

Notice is hereby given that Hay Shire Council, pursuant to section 162 of the *Roads Act 1993*, has officially named the road(s) as shown hereunder:

Name Locality
CEMETERY ROAD Hay

#### **Description**

Renaming a section of Ward Street from the Bourke Street intersection Lot 2 DP 448476 to the current Cemetery Road Ward Street intersection of Lot 168 DP 756755 Shire Road Number: Origin:

ALLEN DWYER, General Manager, Hay Shire Council, 134 Lachlan Street, Hay 2711

GNB Ref: 0069 [8149]

### LIVERPOOL CITY COUNCIL

**ERRATUM** 

ROADS ACT 1993

Naming of Public Roads

The road originally gazetted in the *NSW Government Gazette* of 2 July 2010, pp 3397–3398, for the suburb of Edmondson Park:

Headland Road should be spelt Port Hedland Road

C WULFF, Chief Executive Officer, Liverpool City Council, Locked Bag 7064, Liverpool BC NSW 1871. [8150]

#### PORT STEPHENS COUNCIL

ROADS ACT 1993

Naming of Roads

Notice is hereby given that Port Stephens Council, pursuant to section 162 of the *Roads Act 1993*, has officially named the road(s) as shown hereunder:

NameLocalityESTUARY WAYFern Bay

Description

Road is within a Private Subdivision Community Title within Lot 802 DP 789845

NameLocalityCASCADE AVENUEFern Bay

**Description** 

Road is within a Private Subdivision Community Title within Lot 802 DP 789845

Name Locality
BROOK AVENUE Fern Bay

**Description** 

Road is within a Private Subdivision Community Title within Lot 802 DP 789845

Name Locality

**BOATHOUSE PARADE** 

#### **Description**

New Private Roads being named within new subdivision of Lot 802 DP 789845 off Nelson Bay Road, Fern Bay NameLocalityBILLABONG WAYFern Bay

**Description** 

Road is within a Private Subdivision Community Title within Lot 802 DP 789845

Name Locality
AQUA AVENUE Fern Bay

**Description** 

Road is within a Private Subdivision Community Title within Lot 802 DP 789845

WAYNE WALLIS, General Manager, Port Stephens Council, 116 Adelaide Street, Raymond Terrace 2324. Council Ref: PSC2014-04335

GNB Ref: 0060 [8151]

PORT STEPHENS COUNCIL

ROADS ACT 1993

Naming of Roads

Notice is hereby given that Port Stephens Council, pursuant to section 162 of the *Roads Act 1993*, has officially named the road(s) as shown hereunder:

NameLocalitySUNRISE PARADEFern Bay

**Description** 

Road is within a Private Subdivision Community Title within Lot 802 DP 789845

NameLocalitySTREAM CRESCENTFern Bay

Description

Road is within a Private Subdivision Community Title within Lot 802 DP 789845

NameLocalitySTILLWATERS DRIVEFern Bay

**Description** 

Road is within a Private Subdivision Community Title within Lot 802 DP 789845

Name Locality
SPRINGWATER Fern Bay
CRESCENT

**Description** 

Road is within a Private Subdivision Community Title within Lot 802 DP 789845

Name Locality
SERENE WAY Fern Bay

**Description** 

Road is within a Private Subdivision Community Title within Lot 802 DP 789845

NameLocalitySAND DUNE CRESCENTFern Bay

**Description** 

Road is within a Private Subdivision Community Title within Lot 802 DP 789845

NameLocalityPONTOON AVENUEFern Bay

**Description** 

Road is within a Private Subdivision Community Title within Lot 802 DP 789845

WAYNE WALLIS, General Manager, Port Stephens Council, 116 Adelaide Street, Raymond Terrace 2324. Council Ref: PSC2014-04335

GNB Ref: 0061 [8152]

#### PORT STEPHENS COUNCIL

ROADS ACT 1993

Naming of Roads

Notice is hereby given that Port Stephens Council, pursuant to section 162 of the *Roads Act 1993*, has officially named the road(s) as shown hereunder:

NameLocalityWAVES STREETFern Bay

**Description** 

Road is within a Private Subdivision Community Title within Lot 802 DP 789845

Name Locality
WATERLILY WAY Fern Bay

**Description** 

Road is within a Private Subdivision Community Title within Lot 802 DP 789845

NameLocalityWATERFALL DRIVEFern Bay

Description

Road is within a Private Subdivision Community Title within Lot 802 DP 789845

WAYNE WALLIS, General Manager, Port Stephens Council, 116 Adelaide Street, Raymond Terrace 2324. Council Ref: PSC2014-04335

GNB Ref: 0062 [8153]

### PORT STEPHENS COUNCIL

ROADS ACT 1993

Naming of Roads

Notice is hereby given that Port Stephens Council, pursuant to section 162 of the *Roads Act 1993*, has officially named the road as shown hereunder:

Name Locality
HILLRIDGE CLOSE Glen Oak

**Description** 

New subdivision at Glen Oak, road generally east off the extension of Timbertop Road at Glen Oak within Lot 361 DP 1049425

WAYNE WALLIS, General Manager, Port Stephens Council, 116 Adelaide Street, Raymond Terrace 2324. Council Ref: PSC2015-02394

GNB Ref: 0075 [8154]

### SHOALHAVEN CITY COUNCIL

ROADS ACT 1993

Naming of Roads

Notice is hereby given that Shoalhaven City Council, pursuant to section 162 of the *Roads Act 1993*, has officially named the road(s) as shown hereunder:

Name Locality
BRONZEWING WAY South Nowra

**Description** 

Subdivision of Lot 451 DP 1194480 off Swallow Drive to Turnstone Vista

Name Locality
TURNSTONE VISTA South Nowra

Description

Subdivision of Lot 451 DP 1194480 off Swallow Drive & Bronzewing Way

RUSS PIGG, General Manager, Shoalhaven City Council, PO Box 42, Nowra NSW 2541

GNB Ref: 00640 [8155]

### THE HILLS SHIRE COUNCIL

**ROADS ACT 1993** 

Naming of Roads

Notice is hereby given that The Hills Shire Council, pursuant to section 162 of the *Roads Act 1993*, has officially named the road(s) as shown hereunder:

Name Locality
PICCO PLACE Glenorie

**Description** 

Private Road commencing at Miller Road and heads south into Lot 2 DP 554671

DAVE WALKER, General Manager, The Hills Shire Council, 3 Columbia Court, Baulkham Hills 2153
GNB Ref: 0067 [8156]

#### TUMBARUMBA SHIRE COUNCIL

ROADS ACT 1993

Naming of Roads

Notice is hereby given that Tumbarumba Shire Council, pursuant to section 162 of the *Roads Act 1993*, has officially named the road(s) as shown hereunder:

Name Locality
HORSLEY ROAD Tumbarumba

**Description** 

Short crown road travelling south from Pound Creek Road, Tumbarumba for 176m, providing access to a number of private residences.

KAY WHITEHEAD, General Manager, Tumbarumba Shire Council, PO Box 61, Tumbarumba 2653 GNB Ref: 0063 [8157]

2969