

Government Gazette

of the State of New South Wales Number 20 Friday, 18 March 2016

The *New South Wales Government Gazette* is the permanent public record of official notices issued by the New South Wales Government. It also contains local council and other notices and private advertisements.

The Gazette is compiled by the Parliamentary Counsel's Office and published on the NSW legislation website (<u>www.legislation.nsw.gov.au</u>) under the authority of the NSW Government. The website contains a permanent archive of past Gazettes.

To submit a notice for gazettal - see Gazette Information.

GOVERNMENT NOTICES Miscellaneous Instruments

WORKERS COMPENSATION ACT 1987

NOTICE

(Concerning Indexation of Death Benefits)

The State Insurance Regulatory Authority, pursuant to section 82 of the *Workers Compensation Act 1987*, declares, by this Notice, that each of the adjustable amounts specified in Column 1 of the following Table is, on and from **1st April 2016**, to be construed as the adjusted amount specified opposite it in Column 2 of the Table.

TABLE

Provision Specifying, or providing for, the adjustable amount	Column 1 Column 2	
	Adjustable Amount	Adjusted Amount
WORKERS COMPENSATION ACT 1987		
s25 (1) (a)	\$750,000.00	\$760,000.00
s25 (1) (b)	\$66.60	\$136.10

(Latest Index Number: 267.2)

ANTHONY LEAN Chief Executive State Insurance Regulatory Authority

WORKERS COMPENSATION ACT 1987

NOTICE

(Concerning Indexation of Weekly Benefits without Regard to Amendments to Weekly Benefits made by the Workers Compensation Legislation Amendment Act 2012)

The State Insurance Regulatory Authority, pursuant to section 82 of the *Workers Compensation Act 1987*, declares, by this Notice, that each of the adjustable amounts specified in Column 1 of the following Table is, on and from **1st April 2016**, to be construed as the adjusted amount specified opposite it in Column 2 of the Table.

TABLE

Provision Specifying, or providing for, the adjustable amount	Column 1	Column 2
	Adjustable Amount	Adjusted Amount
WORKERS COMPENSATION ACT 1987 (without regard to amendments to weekly benefits made by the Workers Compensation Legislation Amendment Act 2012)		
s35	\$1,000.00	\$2,042.80
s37 (1) (a) (i)	\$235.20	\$480.50
s37 (1) (a) (ii)	\$187.10	\$382.20
s37 (1) (a) (iii)	\$170.00	\$347.30
	\$153.00	\$312.60
s37 (1) (b)	\$62.00	\$126.70
s37 (1) (c)	\$44.30	\$90.50
	\$99.10	\$202.40
	\$164.16	\$335.30
	\$230.90	\$471.70
	\$66.60	\$136.10
s40	\$1,000.00	\$2,042.80
Sched 6 Part 4 clause 7	\$341.30	\$697.20

(Latest Index Number: 267.2)

WORKERS COMPENSATION ACT 1987

NOTICE

(Concerning Indexation of Weekly Benefits Applying to Amendments made by the Workers Compensation Legislation Amendment Act 2012)

The State Insurance Regulatory Authority, pursuant to section 82 of the *Workers Compensation Act 1987*, declares, by this Notice, that each of the adjustable amounts specified in Column 1 of the following Table is, on and from **1st April 2016**, to be construed as the adjusted amount specified opposite it in Column 2 of the Table.

TABLE

Provision Specifying, or providing for, the adjustable amount	Column 1	Column 2
	Adjustable Amount	Adjusted Amount
WORKERS COMPENSATION ACT 1987		
s34 (1)	\$1,838.70	\$2,042.80
Sched 6, Part 19H, Clause 2 (1)	\$906.25	\$1,006.90

(Latest Index Number: 267.2)

ANTHONY LEAN Chief Executive State Insurance Regulatory Authority

WORKERS' COMPENSATION (DUST DISEASES) ACT 1942

NOTICE

(Concerning Indexation of Death Benefits)

The State Insurance Regulatory Authority, pursuant to section 82 of the *Workers Compensation Act 1987* as applied by section 8 (3) (d) of the *Workers Compensation (Dust Diseases) Act 1942*, declares, by this Notice, that each of the adjustable amounts specified in Column 1 of the following Table is, on and from **1st April 2016**, to be construed as the adjusted amount specified opposite it in Column 2 of the Table.

TABLE

Provision Specifying, or providing for, the adjustable amount	Column 1	Column 2
	Adjustable Amount	Adjusted Amount
WORKERS COMPENSATION (DUST DISEASES) ACT 1942		
s8 (2B) (b) (i)	\$311,050.00	\$340,100.00
s8 (2B) (b) (ii)	\$137.30	\$280.50
s8 (2B) (b) (iii)	\$69.40	\$141.80

(Latest Index Number: 267.2)

WORKERS COMPENSATION ACT 1987

NOTICE

(Concerning Indexation of Benefits Covered by the Former Workers Compensation Act 1926)

The State Insurance Regulatory Authority, pursuant to Schedule 6 of the *Workers Compensation Act 1987*, declares, by this Notice, that each of the adjustable amounts specified in Column 1 of the following Table is, on and from **1st April 2016**, to be construed as the adjusted amount specified opposite it in Column 2 of the Table.

TABLE

Provision Specifying, or providing for, the adjustable amount	Column 1 Column 2	
	Adjustable Amount	Adjusted Amount
WORKERS COMPENSATION ACT 1987		
Sched 6 Part 3 clause 2 (2)	\$76,700.00	\$156,700.00
Sched 6 Part 3 clause 2 (3)	\$38.30	\$78.20
Sched 6 Part 4 clause 4 (1) (b) (i)	\$44.80	\$91.50
Sched 6 Part 4 clause 4 (1) (b) (ii)	\$22.50	\$46.00
Sched 6 Part 4 clause 4A (2) (a)	\$196.00	\$400.40
Sched 6 Part 4 clause 4A (2) (b)	\$155.90	\$318.50
Sched 6 Part 4 clause 4A (2) (c)	\$141.60	\$289.30
Sched 6 Part 4 clause 4A (2) (c)	\$127.50	\$260.50

(Latest Index Number: 267.2)

ANTHONY LEAN Chief Executive State Insurance Regulatory Authority

WORKPLACE INJURY MANAGEMENT AND WORKERS COMPENSATION ACT 1998

NOTICE

(Concerning Indexation of Interim Payment Direction for Payment of Medical Expenses Compensation)

The State Insurance Regulatory Authority, pursuant to section 82 of the *Workers Compensation Act 1987*, declares, by this Notice, that the adjustable amount specified in Column 1 of the following Table is, on and from **1st April 2016**, to be construed as the adjusted amount specified opposite it in Column 2 of the Table.

	TABLE			
Column 1	Column 2			
Adjustable Amount	Adjusted Amount			
\$7,500.00	\$8,808.80			
	Adjustable Amount			

(Latest Index Number: 267.2)

WORKERS COMPENSATION ACT 1987

NOTICE

(Concerning Indexation of Death Benefits without Regard to Amendments made by the Workers Compensation Amendment Act 2015)

The State Insurance Regulatory Authority, pursuant to section 82 of the *Workers Compensation Act 1987*, declares, by this Notice, that the adjustable amount specified in Column 1 of the following Table is, on and from **1st April 2016**, to be construed as the adjusted amount specified opposite it in Column 2 of the Table.

TABLE

Provision Specifying, or providing for, the adjustable amount	Column 1	Column 2
	Adjustable Amount	Adjusted Amount
<i>WORKERS COMPENSATION ACT 1987</i> (without regard to amendments to death benefits made by the <i>Workers Compensation Amendment Act 2015</i>)		
s25 (1) (a)	\$425,000.00	\$535,450.00

(Latest Index Number: 267.2)

Planning and Environment Notices

HERITAGE ACT 1977

Notice of Listing on the State Heritage Register under Section 37 (1) (b)

The Greek Orthodox Cathedral of Saint Sophia (Agia Sophia) 302–304 South Dowling Street, Paddington

SHR No 1968

In pursuance of section 37 (1) (b) of the *Heritage Act 1977* (NSW), the Heritage Council gives notice that the item of environmental heritage specified in Schedule "A" has been listed on the State Heritage Register in accordance with the decision of the Minister for Heritage made on 20 February 2016 to direct the listing. This listing applies to the curtilage or site of the item, being the land described in Schedule "B".

HERITAGE COUNCIL OF NEW SOUTH WALES

Schedule "A"

The item known as the Greek Orthodox Cathedral of Saint Sophia (Agia Sophia), situated on the land described in Schedule "B".

Schedule "B"

All those pieces or parcels of land known as Lot 1 DP 179371 in Parish of Alexandria, County of Cumberland shown on the plan catalogued HC 2618 in the office of the Heritage Council of New South Wales.

Roads and Maritime Notices

ROADS ACT 1993

LAND ACQUISITION (JUST TERMS COMPENSATION) ACT 1991

Notice of Compulsory Acquisition of Land at Beecroft and West Pennant Hills in the Hornsby Shire Council Area and at Wahroonga in the Ku-ring-gai Council Area

Roads and Maritime Services by its delegate declares, with the approval of His Excellency the Governor, that the land described in the schedule below is acquired by compulsory process under the provisions of the *Land Acquisition (Just Terms Compensation) Act 1991* for the purposes of the *Roads Act 1993*.

K DURIE

Manager, Compulsory Acquisition & Road Dedication Roads and Maritime Services

Schedule

All those pieces or parcels of land situated in the Hornsby Shire Council area, Parish of Field of Mars and County of Cumberland, shown as:

Lot 74 Deposited Plan 1212724, being part of the land in Certificate of Title Auto Consol 8234-26 and said to be in the possession of S Chilly Developments Pty Ltd (registered proprietor) and National Australia Bank Limited (mortgagee);

Lot 75 Deposited Plan 1212724, being part of the land in Certificate of Title 15/1205942 (formerly part of the land in Certificate of Title 6/22578) and said to be in the possession of S Chilly Developments Pty Ltd (registered proprietor) and Westpac Banking Corporation (mortgagee);

Lot 76 Deposited Plan 1212724, being part of the land in Certificate of Title 16/1205942 (formerly part of the land in Certificate of Title 7/22578) and said to be in the possession of Stefan Rutger Engsall and Vicki Lee Engsall (registered proprietors) and Commonwealth Bank of Australia (mortgagee);

Lot 77 Deposited Plan 1212724, being part of the land in Certificate of Title Auto Consol 7197-161 and said to be in the possession of Rodney Kevin Evenden (registered proprietor) and Commonwealth Bank of Australia (mortgagee);

Lot 78 Deposited Plan 1212724, being part of the land in Certificate of Title 18/1205942 (formerly part of the land in Certificate of Title 1/1180136) and said to be in the possession of Thurairetnam Sivaruban and Janani Sivaruban (registered proprietors) and Bendigo and Adelaide Bank Limited (mortgagee);

Lot 79 Deposited Plan 1212724, being part of the land in Certificate of Title 19/1205942 (formerly part of the land in Certificate of Title 2/1180136) and said to be in the possession of Renshu Yu (registered proprietor) and Commonwealth Bank of Australia (mortgagee);

Lot 159 Deposited Plan 1212765, being part of the land in Certificate of Title 40/1208316 (formerly part of the land in Certificate of Title 32/660286) and said to be in the possession of Nettie Yun Vogel;

Lot 160 Deposited Plan 1212765, being part of the land in Certificate of Title 41/1208316 (formerly part of the land in Certificate of Title 2/832332) and said to be in the possession of Yu Wang (registered proprietor) and National Australia Bank Limited (mortgagee); Lots 166 and 174 Deposited Plan 1212765, being parts of the land in Certificates of Title 47/1208316 and 55/1208316 respectively (formerly parts of the land in Certificates of Title 2/229499 and 3/229499 respectively) and said to be in the possession of Vairamuththu Thuraiappa Alaganar and Mahaladchumy Alaganar (registered proprietors) and National Australia Bank Limited (mortgagee);

Lot 176 Deposited Plan 1212765, being part of the land in Certificate of Title 57/1208316 (formerly part of the land in Certificate of Title 12/1174552) and said to be in the possession of Derek Der-Lee Chui and Minh Tan Chui (registered proprietors) and Perpetual Limited (mortgagee);

Lot 193 Deposited Plan 1212847, being part of the land in Certificate of Title 71/1208122 (formerly part of the land in Certificate of Title 26/217818) and said to be in the possession of Anthony Kim Pau Kok and Rosalind Siew Eng Ng (registered proprietors) and Australia and New Zealand Banking Group Limited (mortgagee);

Lot 194 Deposited Plan 1212847, being part of the land in Certificate of Title 72/1208122 (formerly part of the land in Certificate of Title 25/217818) and said to be in the possession of Jea Hwan Moon, Gum Hee Moon and In-Young Moon;

Lot 195 Deposited Plan 1212847, being part of the land in Certificate of Title 73/1208122 (formerly part of the land in Certificate of Title 24/217818) and said to be in the possession of Peng Zhao and Yun Hong Hou (registered proprietors) and National Australia Bank Limited (mortgagee);

Lot 196 Deposited Plan 1212847, being part of the land in Certificate of Title 74/1208122 (formerly part of the land in Certificate of Title 23/217818) and said to be in the possession of Han Wen Li and Huan Rong Chen (registered proprietors) and Westpac Banking Corporation (mortgagee);

Lot 188 Deposited Plan 1212847, being part of the land in Certificate of Title 60/1208122 (formerly part of the land in Certificate of Title 33/28503) and said to be in the possession of Chen Fu (registered proprietor) and Westpac Banking Corporation (mortgagee);

Lot 189 Deposited Plan 1212847, being part of the land in Certificate of Title 61/1208122 (formerly part of the land in Certificate of Title 34/28503) and said to be in the possession of Ching-Ping Gooi and Miwa Kitai;

Lots 167 and 173 Deposited Plan 1212765, being parts of the land in Certificates of Title 48/1208316 and 54/1208316 respectively (formerly parts of the land in Certificates of Title 6/229499 and 8/229499 respectively) and said to be in the possession of Maheswaran Viswanathan (registered proprietor) and Westpac Banking Corporation (mortgagee); Lot 168 Deposited Plan 1212765, being part of the land in Certificate of Title 49/1208316 (formerly part of the land in Certificate of Title 5/533404) and said to be in the possession of Kenneth Bruce McLennan and Janet Madge McLennan (registered proprietors) and National Australia Bank Limited (mortgagee);

Lot 169 Deposited Plan 1212765, being part of the land in Certificate of Title 50/1208316 (formerly part of the land in Certificate of Title 6/533404) and said to be in the possession of Jimitkumar Bhupeshkumar Shah and Rati Tandon (registered proprietors) and Commonwealth Bank of Australia (mortgagee); Lot 170 Deposited Plan 1212765, being part of the land in Certificate of Title 51/1208316 (formerly part of the land in Certificate of Title 7/533404) and said to be in the possession of Tun Aung Kyaw and Onmar Myo Sein Kyaw (registered proprietors) and National Australia Bank Limited (mortgagee);

Lot 171 Deposited Plan 1212765, being part of the land in Certificate of Title 52/1208316 (formerly part of the land in Certificate of Title 12/544719) and said to be in the possession of Peter Douglas Palesy and Sibel Palesy (registered proprietors) and Medfin Australia Pty Ltd (mortgagee);

Lot 172 Deposited Plan 1212765, being part of the land in Certificate of Title 53/1208316 (formerly part of the land in Certificate of Title Y/163362) and said to be in the possession of S A Weerasena Pty Ltd (registered proprietor) and Westpac Banking Corporation (mortgagee);

Lot 175 Deposited Plan 1212765, being part of the land in Certificate of Title 56/1208316 (formerly part of the land in Certificate of Title 5/229499) and said to be in the possession of John Keeble and Shelley Keeble (registered proprietors) and Commonwealth Bank of Australia (mortgagee);

Lot 178 Deposited Plan 1212847, being part of the land in Certificate of Title 51/1208122 (formerly part of the land in Certificate of Title 3/28503) and said to be in the possession of Xuefan Hu (registered proprietor) and Westpac Banking Corporation (mortgagee);

Lot 179 Deposited Plan 1212847, being part of the land in Certificate of Title 52/1208122 (formerly part of the land in Certificate of Title 4/28503) and said to be in the possession of Brian John Trudinger and Marie Joy Trudinger (registered proprietors) and Westpac Banking Corporation (mortgagee);

Lot 180 Deposited Plan 1212847, being part of the land in Certificate of Title 53/1208122 (formerly part of the land in Certificate of Title 5/28503) and said to be in the possession of Diana Emily Brough;

Lot 182 Deposited Plan 1212847, being part of the land in Certificate of Title 54/1208122 (formerly part of the land in Certificate of Title 7/28503) and said to be in the possession of Richard John Hungerford (registered proprietor) and National Australia Bank Limited (mortgagee);

Lot 190 Deposited Plan 1212847, being part of the land in Certificate of Title 62/1208122 (formerly part of the land in Certificate of Title 35/28503) and said to be in the possession of Margaret Yee-Tak Tang;

Lot 191 Deposited Plan 1212847, being part of the land in Certificate of Title 63/1208122 (formerly part of the land in Certificate of Title 36/28503) and said to be in the possession of Graeme Evans Brown and Narelle Gaye Steele;

Lot 64 Deposited Plan 1212994, being part of the land in Certificate of Title 30/1208064 (formerly part of the land in Certificate of Title 1/513950) and said to be in the possession of Joseph Duc Huy Trieu and Noreen Pei Yuen Chng (registered proprietors) and Westpac Banking Corporation (mortgagee);

Lot 122 Deposited Plan 1213697, being part of the land in Certificate of Title 13/1208066 (formerly part of the land in Certificate of Title 2/28887) and said to be in the possession of David John Frederic Hemming and Bettina Jane Hemming (registered proprietors) and ING Bank (Australia) Limited (mortgagee); Lot 123 Deposited Plan 1213697, being part of the land in Certificate of Title 14/1208066 (formerly part of the land in Certificate of Title 3/28887) and said to be in the possession of Neruka Byrow, Yulisha Byrow and Laven Ragupathy (registered proprietors) and Westpac Banking Corporation (mortgagee);

Lot 124 Deposited Plan 1213697, being part of the land in Certificate of Title 15/1208066 (formerly part of the land in Certificate of Title 1/862541) and said to be in the possession of Kim Cheong Leong and Ai Ling Lim (registered proprietors) and HSBC Bank Australia Limited (mortgagee);

Lot 125 Deposited Plan 1213697, being part of the land in Certificate of Title 16/1208066 (formerly part of the land in Certificate of Title 5/28887) and said to be in the possession of Lawrence Chan and Brenda Chan (registered proprietors) and AMP Bank Limited (mortgagee);

Lot 126 Deposited Plan 1213697, being part of the land in Certificate of Title 17/1208066 (formerly part of the land in Certificate of Title 6/28887) and said to be in the possession of John Boon Jin Low and Lai Cheng Leow (registered proprietors) and Credit Union Australia Ltd (mortgagee);

Lot 127 Deposited Plan 1213697, being part of the land in Certificate of Title 18/1208066 (formerly part of the land in Certificate of Title 7/28887) and said to be in the possession of Vincent Martin Blake (registered proprietor) and National Australia Bank Limited (mortgagee);

Lot 128 Deposited Plan 1213697, being part of the land in Certificate of Title 19/1208066 (formerly part of the land in Certificate of Title 8/28887) and said to be in the possession of Paulina Mary Nelson;

Lot 129 Deposited Plan 1213697, being part of the land in Certificate of Title 20/1208066 (formerly part of the land in Certificate of Title 9/28887) and said to be in the possession of Anthony Walter Day and Leanne Michelle Unie Day (registered proprietors) and St George Bank Limited (mortgagee);

Lot 130 Deposited Plan 1213697, being part of the land in Certificate of Title 21/1208066 (formerly part of the land in Certificate of Title 10/28887) and said to be in the possession of Symond Siu-Nan Lo and Anissa Chi Ping Yip (registered proprietors) and HSBC Bank Australia Limited (mortgagee);

Lot 139 Deposited Plan 1213697, being part of the land in Certificate of Title 30/1208066 (formerly part of the land in Certificate of Title 2/862541) and said to be in the possession of Jeffrey Michael Peake and Koreen Lee Donegan (registered proprietors) and ING Bank (Australia) Limited (mortgagee);

Lot 183 Deposited Plan 1212847, being part of the land in Certificate of Title 55/1208122 (formerly part of the land in Certificate of Title 8/28503) and said to be in the possession of Richard Eric Rayner and Karen Jane Rayner (registered proprietors) and Australia and New Zealand Banking Group Limited (mortgagee);

Lot 184 Deposited Plan 1212847, being part of the land in Certificate of Title 56/1208122 (formerly part of the land in Certificate of Title 9/28503) and said to be in the possession of John Gordon Gale and Mary Olivia Gale (registered proprietors) and Bankwest (mortgagee);

Lot 185 Deposited Plan 1212847, being part of the land in Certificate of Title 57/1208122 (formerly part of the land in Certificate of Title 10/28503) and said to be in the possession of Donald Richard Paskin; Lot 186 Deposited Plan 1212847, being part of the land in Certificate of Title 58/1208122 (formerly part of the land in Certificate of Title 11/28503) and said to be in the possession of Nicholas Phillip Ostle and Jennifer Margaret Ostle (registered proprietors) and St George Bank Limited (mortgagee);

Lot 65 Deposited Plan 1212994, being part of the land in Certificate of Title 31/1208064 (formerly part of the land in Certificate of Title 1/513936) and said to be in the possession of John Hamilton Wilson and Jan Wilson (registered proprietors) and Commonwealth Bank of Australia (mortgagee);

Lot 66 Deposited Plan 1212994, being part of the land in Certificate of Title 32/1208064 (formerly part of the land in Certificate of Title 3/523391) and said to be in the possession of Ahmad Akbari and Soudabeh Khadijeh Akbari (registered proprietors) and Citigroup Pty Limited (mortgagee);

Lot 67 Deposited Plan 1212994, being part of the land in Certificate of Title 33/1208064 (formerly part of the land in Certificate of Title 1/845385) and said to be in the possession of Dale Pauline Cox (registered proprietor) and Bankwest (mortgagee);

Lot 200 Deposited Plan 1212847, being part of the land in Certificate of Title 79/1208122 (formerly part of the land in Certificate of Title 16/217818) and said to be in the possession of Quoc Huy Nguyen and Liliane Than (registered proprietors) and Commonwealth Bank of Australia (mortgagee);

Lot 201 Deposited Plan 1212847, being part of the land in Certificate of Title 80/1208122 (formerly part of the land in Certificate of Title 17/217818) and said to be in the possession of John Cornish Dwyer;

Lot 202 Deposited Plan 1212847, being part of the land in Certificate of Title 81/1208122 (formerly part of the land in Certificate of Title 18/217818) and said to be in the possession of Ka Wai Cheung and Vivian Khietvan Tran (registered proprietors) and National Australia Bank Limited (mortgagee);

Lot 177 Deposited Plan 1212847, being part of the land in Certificate of Title 50/1208122 (formerly part of the land in Certificate of Title 2/28503) and said to be in the possession of Kevin Richard Turnbull and Christine Julie Turnbull (registered proprietors) and Commonwealth Bank of Australia (mortgagee);

Lot 197 Deposited Plan 1212847, being part of the land in Certificate of Title 67/1208122 (formerly part of the land in Certificate of Title 15/28503) and said to be in the possession of James Vernon Blackburn and Maxine Therese Blackburn (registered proprietors) and Commonwealth Bank of Australia (mortgagee);

Lot 198 Deposited Plan 1212847, being part of the land in Certificate of Title 68/1208122 (formerly part of the land in Certificate of Title 14/28503) and said to be in the possession of Andrew Roger Hooper and Christine Tian-En Hooper (registered proprietors) and Australia and New Zealand Banking Group Limited (mortgagee);

Lot 199 Deposited Plan 1212847, being part of the land in Certificate of Title 69/1208122 (formerly part of the land in Certificate of Title 13/28503) and said to be in the possession of Margaret Helen Maunder; Lot 41 Deposited Plan 1212998, being part of the land in Certificate of Title 1/1208156 (formerly part of the land in Certificate of Title 20/29005) and said to be in the possession of Chit Keung Tsang and Siu Wah Michelle Chan (registered proprietors) and Suncorp-Metway Limited (mortgagee);

Lot 42 Deposited Plan 1212998, being part of the land in Certificate of Title 2/1208156 (formerly part of the land in Certificate of Title 19/29005) and said to be in the possession of Timothy Bernard Keady and Judith Margaret Keady;

Lot 43 Deposited Plan 1212998, being part of the land in Certificate of Title 3/1208156 (formerly part of the land in Certificate of Title 14/29005) and said to be in the possession of John Andrew Ellis (registered proprietor) and AMP Bank Limited (mortgagee);

Lot 44 Deposited Plan 1212998, being part of the land in Certificate of Title 4/1208156 (formerly part of the land in Certificate of Title 15/29005) and said to be in the possession of Belinda Jane Futter and Bradley John Futter (registered proprietors) and ING Bank (Australia) Limited (mortgagee);

Lot 45 Deposited Plan 1212998, being part of the land in Certificate of Title 5/1208156 (formerly part of the land in Certificate of Title 16/29005) and said to be in the possession of Alice Mary Greenwood;

Lot 46 Deposited Plan 1212998, being part of the land in Certificate of Title 6/1208156 (formerly part of the land in Certificate of Title 17/29005) and said to be in the possession of Wendy Xiao;

Lot 47 Deposited Plan 1212998, being part of the land in Certificate of Title 7/1208156 (formerly part of the land in Certificate of Title 18/29005) and said to be in the possession of Nicolas Scott Turnbull Selby and Jane Selby (registered proprietors) and Westpac Banking Corporation (mortgagee);

Lot 49 Deposited Plan 1212998, being part of the land in Certificate of Title 9/1208156 (formerly part of the land in Certificate of Title 1/29005) and said to be in the possession of Loreta Margaret Dagg and Dominique Michelle Dagg (registered proprietors) and Commonwealth Bank of Australia (mortgagee);

Lot 50 Deposited Plan 1212998, being part of the land in Certificate of Title 10/1208156 (formerly part of the land in Certificate of Title 2/29005) and said to be in the possession of Xiang Zhan (registered proprietor) and Commonwealth Bank of Australia (mortgagee);

Lot 131 Deposited Plan 1213697, being part of the land in Certificate of Title 22/1208066 (formerly part of the land in Certificate of Title 11/28887) and said to be in the possession of Bruce Francis Parker;

Lot 132 Deposited Plan 1213697, being part of the land in Certificate of Title 23/1208066 (formerly part of the land in Certificate of Title 12/28887) and said to be in the possession of Shu Kee Chiu and Yee Shan Leung (registered proprietors) and Australia and New Zealand Banking Group Limited (mortgagee);

Lot 133 Deposited Plan 1213697, being part of the land in Certificate of Title 24/1208066 (formerly part of the land in Certificate of Title 13/28887) and said to be in the possession of Richard Edward Penze and Jacqueline Joy Penze (registered proprietors) and Firstmac Finance Pty Limited (mortgagee); Lot 134 Deposited Plan 1213697, being part of the land in Certificate of Title 25/1208066 (formerly part of the land in Certificate of Title 14/28887) and said to be in the possession of Poh Tak Chan and Lee Yun Chan (registered proprietors) and Australia and New Zealand Banking Group Limited (mortgagee);

Lot 135 Deposited Plan 1213697, being part of the land in Certificate of Title 26/1208066 (formerly part of the land in Certificate of Title 15/28887) and said to be in the possession of Albert Chan and Margaret Chan (registered proprietors) and ING Bank (Australia) Limited (mortgagee);

Lot 136 Deposited Plan 1213697, being part of the land in Certificate of Title 27/1208066 (formerly part of the land in Certificate of Title 16/28887) and said to be in the possession of Wai Keung Kenneth Li and Chuen Hing Alice Leung (registered proprietors) and Westpac Banking Corporation (mortgagee);

Lot 137 Deposited Plan 1213697, being part of the land in Certificate of Title CP/SP41548 and said to be in the possession of The Owners – Strata Plan No 41548;

Lot 138 Deposited Plan 1213697, being part of the land in Certificate of Title 29/1208066 (formerly part of the land in Certificate of Title 18/28887) and said to be in the possession of Basil Hugh McDonnell Talbot and Margaret Lynette Talbot; and

Lot 187 Deposited Plan 1212847, being part of the land in Certificate of Title 59/1208122 (formerly part of the land in Certificate of Title 12/28503) and said to be in the possession of Peter John Conway and Sharne Maree Conway.

And also all those pieces or parcels of land situated in the Ku-ring-gai Council area, Parish of Gordon and County of Cumberland, shown as:

Lot 56 Deposited Plan 1212986, being part of the land in Certificate of Title 6/1207949 (formerly part of the land in Certificate of Title 3/550357) and said to be in the possession of Jose Antonio Vieira (registered proprietor) and St George Bank Limited (mortgagee);

Lots 57 and 58 Deposited Plan 1212986, being parts of the land in Certificates of Title 7/1207949 and 8/1207949 respectively (formerly parts of the land in Certificates of Title 2/550357 and 1/550357 respectively) and said to be in the possession of Anne Christine Kaleski (registered proprietor) and Westpac Banking Corporation (mortgagee);

Lot 59 Deposited Plan 1212986, being part of the land in Certificate of Title 10/1207949 (formerly part of the land in Certificate of Title 3/394026) and said to be in the possession of Les Jack Farah (registered proprietor) and Westpac Banking Corporation and Mango Mortgages Pty Ltd (mortgagees);

Lot 60 Deposited Plan 1212986, being part of the land in Certificate of Title 11/1207949 (formerly part of the land in Certificate of Title 2/549844) and said to be in the possession of Roger John Weir and Margaret Ruth Weir;

Lot 61 Deposited Plan 1212986, being part of the land in Certificate of Title 12/1207949 (formerly part of the land in Certificate of Title 1/549844) and said to be in the possession of Caterina Shankland;

Lot 104 Deposited Plan 1213928, being part of the land in Certificate of Title 11/1208011 (formerly part of the land in Certificate of Title 23/561089) and said to be in the possession of Sonia Melissa Hughes (registered proprietor) and Commonwealth Bank of Australia (mortgagee); Lot 105 Deposited Plan 1213928, being part of the land in Certificate of Title 12/1208011 (formerly part of the land in Certificate of Title 22/561089) and said to be in the possession of Eric Tomas Felipe and Gertrudes Felipe (registered proprietors) and Commonwealth Bank of Australia (mortgagee);

Lot 106 Deposited Plan 1213928, being part of the land in Certificate of Title 13/1208011 (formerly part of the land in Certificate of Title 1/544807) and said to be in the possession of Sean Douglas Gilchrist and Patricia Moyano-Gilchrist (registered proprietors) and Commonwealth Bank of Australia (mortgagee);

Lot 103 Deposited Plan 1213871, being part of the land in Certificate of Title 52/1208074 (formerly part of the land in Certificate of Title 92/534261) and said to be in the possession of Hong Zhu and Wei Qi Liu (registered proprietors) and Commonwealth Bank of Australia (mortgagee);

Lot 92 Deposited Plan 1212985, being part of the land in Certificate of Title 17/1208201 (formerly part of the land in Certificate of Title 6/16374) and said to be in the possession of Joan Hoy (registered proprietor) and Commonwealth Bank of Australia (caveator);

Lot 93 Deposited Plan 1212985, being part of the land in Certificate of Title 18/1208201 (formerly part of the land in Certificate of Title 5/16374) and said to be in the possession of Andrew Fraser Martin and Janice Susan Francis (registered proprietors) and St George Bank Limited (mortgagee);

Lot 94 Deposited Plan 1212985, being part of the land in Certificate of Title 19/1208201 (formerly part of the land in Certificate of Title 4/16374) and said to be in the possession of Richelle Lee Geelan (registered proprietor) and Suncorp-Metway Limited (mortgagee);

Lot 95 Deposited Plan 1212985, being part of the land in Certificate of Title 20/1208201 (formerly part of the land in Certificate of Title 3/16374) and said to be in the possession of Richard Roy De Simone and Wu Zhang;

Lot 96 Deposited Plan 1212985, being part of the land in Certificate of Title 21/1208201 (formerly part of the land in Certificate of Title 1/16374) and said to be in the possession of John Scott Mackay and Suzanne Mackay (registered proprietors) and St George Bank Limited (mortgagee);

Lot 97 Deposited Plan 1212985, being part of the land in Certificate of Title 22/1208201 (formerly part of the land in Certificate of Title 2/16374) and said to be in the possession of Thevathason Thampapillai and Kirupai Ranee Thampapillai; and

Lot 102 Deposited Plan 1213871, being part of the land in Certificate of Title 51/1208074 (formerly part of the land in Certificate of Title A/380230) and said to be in the possession of Thi My Le Phan, Denise My Dzung Phan, Tien Duc Phan and Thi Anh Hong Phan.

(RMS papers SF2015/162278 RO: SF2014/076318)

ROADS ACT 1993

LAND ACQUISITION (JUST TERMS COMPENSATION) ACT 1991

Notice of Compulsory Acquisition of Land at Wardell in the Ballina Shire Council Area

Roads and Maritime Services by its delegate declares, with the approval of His Excellency the Governor, that the land described in the schedule below is acquired by compulsory process under the provisions of the *Land Acquisition (Just Terms Compensation) Act 1991* for the purposes of the *Roads Act 1993*.

K DURIE

Manager, Compulsory Acquisition & Road Dedication Roads and Maritime Services

Schedule

All those pieces or parcels of land situated in the Ballina Shire Council area, Parish of Broadwater and County of Rous shown as:

Lots 19, 20 and 22 Deposited Plan 1212613, being parts of the land in Certificate of Title Auto-Consol 7711-161;

Lot 23 Deposited Plan 1212613, being part of the land in Certificate of Title 24/755691; and

Lots 21, 24 and 25 Deposited Plan 1212613, being parts of the land in Certificate of Title Auto-Consol 2022-54.

The land and is said to be in the possession of Tonina Melino, Anna Colomba Bufalino, Domenica Margherita Fox and Michele Antonio Melino.

(RMS Papers: SF2015/173847; RO SF2012/001467)

Mining and Petroleum Notices

Notice is given that the following application has been received:

EXPLORATION LICENCE APPLICATION

(T16-1020)

No 5265, SIOUVILLE PTY LTD (ACN 009 263 987), area of 105 units, for Group 1, dated 7 March 2016. (Broken Hill Mining Division).

The Hon ANTHONY ROBERTS, MP Minister for Industry, Resources and Energy

Notice is given that the following application has been granted:

MINING LEASE APPLICATION

(13-1778)

Orange No 451, now Mining Lease No 1727 (Act 1992), CENTENNIAL SPRINGVALE PTY LIMITED (ACN 052 096 812) AND SPRINGVALE SK KORES PTY LIMITED (ACN 051 015 402), Parish of Clwydd, County of Cook; Parish of Cook, County of Cook; and Parish of Marrangaroo, County of Cook, Map Sheet (8931-3-S), area of 1256 hectares, to mine for coal, dated 4 February 2016, for a term until 4 February 2037. As a result of the grant of this title, Exploration Licence No 6974 has partly ceased to have effect.

The Hon ANTHONY ROBERTS, MP Minister for Industry, Resources and Energy

Notice is given that the following application has been withdrawn:

EXPLORATION LICENCE APPLICATION

(T15-1097)

No 5220, EMMERSON RESOURCES LTD (ACN 117 086 745) AND KENEX PTY LTD, County of King and County of Murray, Map Sheet (8628, 8728). Withdrawal took effect on 18 February 2016.

The Hon ANTHONY ROBERTS, MP Minister for Industry, Resources and Energy

RENEWAL OF CERTAIN AUTHORITIES

Notice is given that the following authorities have been renewed:

(15-2130)

Exploration Licence No 6901, CARPENTARIA EXPLORATION LIMITED (ACN 095 117 981), County of Bland, Map Sheet (8429), area of 21 units, for a further term until 8 October 2017. Renewal effective on and from 28 January 2016.

(T13-1125)

Exploration Licence No 8199, ANGLO AMERICAN EXPLORATION (AUSTRALIA) PTY LTD (ACN 006 195 982), County of Menindee, Map Sheet (7132, 7133, 7232, 7233), area of 100 units, for a further term until 5 November 2017. Renewal effective on and from 17 February 2016.

(T13-1126)

Exploration Licence No 8200, ANGLO AMERICAN EXPLORATION (AUSTRALIA) PTY LTD (ACN 006 195 982), Counties of Menindee and Windeyer, Map Sheet (7132, 7232), area of 100 units, for a further term until 5 November 2017. Renewal effective on and from 17 February 2016.

The Hon ANTHONY ROBERTS, MP Minister for Industry, Resources and Energy

TRANSFER

(15-2403)

Exploration Licence No 7390, formerly held by GOLDEN CROSS OPERATIONS PTY. LTD. (ACN 050 212 827) has been transferred to SIOUVILLE PTY LTD (ACN 009 263 987). The transfer was registered on 16 February 2016.

The Hon ANTHONY ROBERTS, MP Minister for Industry, Resources and Energy

REQUEST FOR CANCELLATION OF AUTHORITY

Notice is given that the following application has been received:

(T15-1015)

Exploration Licence No 8378, JODAMA PTY LTD, (ACN 095 440 547), County of Bathurst, area of 8 units.

Application for cancellation was received on 7 March 2016.

The Hon ANTHONY ROBERTS, MP Minister for Industry, Resources and Energy

Primary Industries Notices

FORESTRY ACT 2012

Notice under Section 16 Setting Apart State Forests as Flora Reserves

His Excellency General the Honourable David Hurley AC DSC (Ret'd) Governor of New South Wales,

I, General the Honourable David Hurley AC DSC (Ret'd), Governor of the State of New South Wales, in pursuance of section 16 of the *Forestry Act 2012*, and with the advice of the Executive Council, do, by this notification, set apart the whole of each of the State forests described in Schedule 1 to this notice and part of the State Forest described in Schedule 2 as flora reserves for the preservation of native flora.

Dated this 16th day of March 2016

By His Excellency's Command,

NIALL BLAIR, MLC Minister for Primary Industries

GOD SAVE THE QUEEN!

Schedule 1

Eastern Division

Land District of Bega; Bega Valley Shire

Mumbulla Flora Reserve No 187 having an area of about 6146 hectares being the whole of Mumbula State Forest No 605 in the Parishes of Brogo, Mumbulla, Murrah, Tanja and Wapengo, and Counties of Dampier and Aukland.

Tanja Flora Reserve No 188 having an area of about 868 hectares being the whole of Tanja State Forest No 544 in the Parish of Bega, Counties of Dampier and Aukland

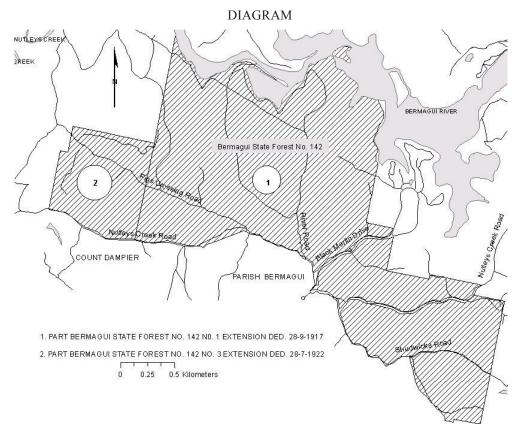
Murrah Flora Reserve No 189 having an area of about 4223 hectares being the whole of Murrah State Forest No 140 in the Parishes of Bermagee, Cadjangarry, Murrah and Narira, and County of Dampier.

Schedule 2

Eastern Division

Land District of Bega; Bega Valley Shire

Bermagui Flora Reserve No 190 having an area of about 574 hectares in the Parish of Bermagui County of Dampier, being that part of Bermagui State Forest No 142 situated to the south of the Bermagui River shown by hatching on the diagram below:



STOCK MEDICINES ACT 1989

ORDER

Authorisation of Inspector

I, Scott Hansen, Director General of the Department of Primary Industries, with the delegated authority of the Secretary of the Department of Industry, Skills and Regional Development, pursuant to section 64 of the *Stock Medicines Act 1989* ("the Act") and pursuant to section 48 of the Act, hereby authorise Kristy Lee STONE as an inspector for the purposes of the Act.

Dated this 11th day of March 2016

SCOTT HANSEN Director General Department of Primary Industries (an office within the Department of Industry, Skills and Regional Development)

Crown Lands Notices

1300 886 235 www.crownland.nsw.gov.au

ARMIDALE OFFICE

ROADS ACT 1993

ORDER

Transfer of a Crown Road to a Council

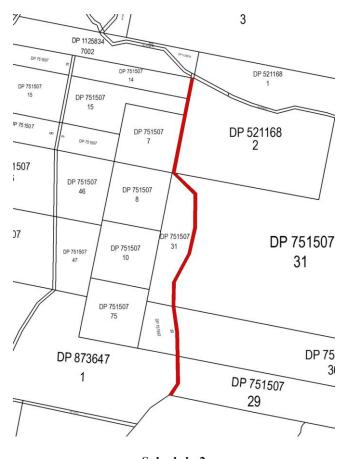
In pursuance of the provisions of section 151, *Roads Act* 1993, the Crown road specified in Schedule 1 is hereby transferred to the Roads Authority specified in Schedule 2 hereunder, and as from the date of publication of this notice, the road specified in schedule 1 ceases to be a Crown road.

The Hon NIALL BLAIR, MLC Minister for Lands and Water

Schedule 1

Parish – Dickson; County – Clive Land District – Tenterfield; LGA – Tenterfield Shire

Crown road shown coloured in red on diagram hereunder.



Schedule 2 Roads Authority: Tenterfield Shire Council Lands Reference: 16/00415

DUBBO OFFICE

NOTICE OF PURPOSE OTHER THAN THE DECLARED PURPOSE PURSUANT TO SECTION 34A (2) (b) OF THE CROWN LANDS ACT 1989

Pursuant to section 34A (2) (b) of the *Crown Lands Act 1989*, the Crown reserve(s) specified in Column 2 of the Schedule is to be used or occupied under a relevant interest granted for the purpose(s) specified in Column 1 of the Schedule where such use or occupation is other than the declared purpose of the reserve.

The Hon NIALL BLAIR, MLC Minister for Lands and Water

Schedule

Column 2

Grazing

Column 1

Reserve No 79676

Public Purpose: Future Public Requirements Notified: 21 June 1957 File Reference: 14/09071 Reserve No 750771 Public Purpose: Future Public Requirements Notified: 29 June 2007 File Reference: 14/09071

Schedule

Column 2

Column 1

Dam; Grazing

Reserve No 754247 Public Purpose: Future Public Requirements Notified: 29 June 2007 File Reference: 14/10916

GOULBURN OFFICE

NOTICE OF PURPOSE OTHER THAN THE DECLARED PURPOSE PURSUANT TO SECTION 34A (2) (b) OF THE CROWN LANDS ACT 1989

Pursuant to section 34A (2) (b) of the *Crown Lands Act 1989*, the Crown reserve(s) specified in Column 2 of the Schedule is to be used or occupied under a relevant interest granted for the purpose(s) specified in Column 1 of the Schedule where such use or occupation is other than the declared purpose of the reserve.

The Hon NIALL BLAIR, MLC Minister for Lands and Water

Schedule		
Column 1	Column 2	
Grazing	Reserve No 3878 Public Purpose: Quarry Notified: 16 July 1887 File Reference: 15/03710	
	Reserve No 166 Public Purpose: Quarry Notified: 6 November 1882 File Reference: 15/03710	
	Reserve No 754910 Public Purpose: Future Public Requirements Notified: 29 June 2007 File Reference: 15/03073	
	Reserve No 753048 Public Purpose: Future Public Requirements Notified: 29 June 2007 File Reference: 15/05957	
	Reserve No 94308 Public Purpose: Future Public Requirements Notified: 20 February 1981 File Reference: 15/03710	
So	chedule	
Column 1	Column 2	
Grazing; Environmental Protection	Reserve No 753053 Public Purpose: Future Public Requirements	

Public Purpose: Future Public Requirements Notified: 29 June 2007 File Reference: 15/05274

GRAFTON OFFICE

NOTIFICATION OF CLOSING OF A ROAD

In pursuance of the provisions of the *Roads Act 1993*, the road hereunder described is closed and the lands comprised therein cease to be public road and the rights of passage and access that previously existed in relation to the road is extinguished. Upon closing, title to the land, comprising the former public road, vests in the body specified in the Schedule hereunder.

The Hon NIALL BLAIR, MLC Minister for Lands and Water

Description

Parish – Richmond; County – Clarence Land District – Grafton; LGA – Clarence Valley

Road Closed: Lot 2 DP 1216016 File No: 15/09211

Schedule

On closing, the land within Lot 2 DP 1216016 remains vested in the State of New South Wales as Crown land.

NOTIFICATION OF CLOSING OF A ROAD

In pursuance of the provisions of the *Roads Act 1993*, the road hereunder described is closed and the lands comprised therein cease to be public road and the rights of passage and access that previously existed in relation to the road is extinguished. Upon closing, title to the land, comprising the former public road, vests in the body specified in the Schedule hereunder.

The Hon NIALL BLAIR, MLC Minister for Lands and Water

Description

Parishes – Drummond, Cooper; County – Hardinge Land District – Inverell; LGA – Uralla

Road Closed: Lots 1–6 DP 1216460 File No: 15/08143

Schedule

On closing, the land within Lots 1–6 DP 1216460 remains vested in the State of New South Wales as Crown land.

NOTIFICATION OF CLOSING OF A ROAD

In pursuance of the provisions of the *Roads Act 1993*, the road hereunder described is closed and the lands comprised therein cease to be public road and the rights of passage and access that previously existed in relation to the road is extinguished. Upon closing, title to the land, comprising the former public road, vests in the body specified in the Schedule hereunder.

The Hon NIALL BLAIR, MLC Minister for Lands and Water

Description

Parishes – Kildary, Quandary, Culingerai, Langi-Kal-Kal Counties – Bourke, Bland

Land District – Temora Central; LGA – Temor, Bland

Road Closed: Lots 1–2 DP 1214656, Lot 3 DP 1214657 File No: 14/07854

Schedule

On closing, the land within Lots 1–2 DP 1214656, Lot 3 DP 1214657 remains vested in the State of New South Wales as Crown land.

NOTIFICATION OF CLOSING OF A ROAD

In pursuance of the provisions of the *Roads Act 1993*, the road hereunder described is closed and the lands comprised therein cease to be public road and the rights of passage and access that previously existed in relation to the road is extinguished. Upon closing, title to the land, comprising the former public road, vests in the body specified in the Schedule hereunder.

The Hon NIALL BLAIR, MLC Minister for Lands and Water

Description

Parishes – Cullinga, Cowcumbala; County – Harden Land District – Cootamundra; LGA – Cootamundra

Road Closed: Lot 1 DP 1215653 File No: 15/05599

Schedule

On closing, the land within Lot 1 DP 1215653 remains vested in the State of New South Wales as Crown land.

NOTIFICATION OF CLOSING OF A ROAD

In pursuance of the provisions of the *Roads Act 1993*, the road hereunder described is closed and the lands comprised therein cease to be public road and the rights of passage and access that previously existed in relation to the road is extinguished. Upon closing, title to the land, comprising the former public road, vests in the body specified in the Schedule hereunder.

The Hon NIALL BLAIR, MLC Minister for Lands and Water

Description

Parish – Berry Jerry; County – Bourke Land District – Wagga Wagga; LGA – Coolamon

Road Closed: Lot 12 DP 1215658

File No: 15/08363

Schedule

On closing, the land within Lot 12 DP 1215658 remains vested in the State of New South Wales as Crown land.

ROADS ACT 1993

ORDER

Transfer of a Crown Road to a Council

In pursuance of the provisions of section 151, *Roads Act* 1993, the Crown road specified in Schedule 1 is transferred to the Roads Authority specified in Schedule 2, hereunder, as from the date of publication of this notice and as from that date, the road specified in Schedule 1 ceases to be a Crown road.

The Hon NIALL BLAIR, MLC Minister for Land and Water

Schedule 1

Parish – Jasper; County – Rous Local Government Area – Byron

The Crown public road separating Lot 6 DP 629234 from Council public road referred to as Federal Drive at Goonengerry.

Schedule 2

Byron Shire Council

Crown lands reference: 16/01387 – W565594 Council's reference: #E2016/9185 – Serventi

NEWCASTLE OFFICE

NOTIFICATION OF CLOSING OF A ROAD

In pursuance of the provisions of the *Roads Act 1993*, the road hereunder described is closed and the lands comprised therein cease to be public road and the rights of passage and access that previously existed in relation to the road is extinguished. Upon closing, title to the land, comprising the former public road, vests in the body specified in the Schedule hereunder.

The Hon NIALL BLAIR, MLC Minister for Lands and Water

Description

Parish – Terarra; County – Ashburnham Land District – Orange; LGA – Cabonne & Forbes

Road Closed: Lot 1 DP 1214505 (subject to easement for Transmission Line 45 Wide created by Deposited Plan 1214505)

File No: 15/03935

Schedule

On closing, the land within Lot 1 DP 1214505 remains vested in the State of New South Wales as Crown land.

NOTIFICATION OF CLOSING OF A ROAD

In pursuance of the provisions of the *Roads Act 1993*, the road hereunder described is closed and the lands comprised therein cease to be public road and the rights of passage and access that previously existed in relation to the road is extinguished. Upon closing, title to the land, comprising the former public road, vests in the body specified in the Schedule hereunder.

The Hon NIALL BLAIR, MLC Minister for Lands and Water

Description

Parish – Fitzroy; County – Kennedy Land District – Parkes; LGA – Lachlan

Road Closed: Lot 3 DP 1183230 File No: CL/00720

Schedule

On closing, the land within Lot 3 DP 1183230 remains vested in the State of New South Wales as Crown land.

NOTIFICATION OF CLOSING OF A ROAD

In pursuance of the provisions of the *Roads Act 1993*, the road hereunder described is closed and the lands comprised therein cease to be public road and the rights of passage and access that previously existed in relation to the road is extinguished. Upon closing, title to the land, comprising the former public road, vests in the body specified in the Schedule hereunder.

The Hon NIALL BLAIR, MLC Minister for Lands and Water

Description

Parishes – Jerralong & Oallen; County – Argyle Land District – Goulburn; LGA – Goulburn Mulwaree

Road Closed: Lot 2 DP 1186953 and Lot 1 DP 1205187 File No: 15/06731 & 15/06732

Schedule

On closing, the land within Lot 2 DP 1186953 and Lot 1 DP 1205187 remains vested in Goulburn Mulwaree Council as operational land for the purposes of the *Local Government Act 1993*.

In accordance with section 44 of the *Roads Act 1993*, the Crown consents to the land in Lot 2 DP 1186953 and Lot 1 DP 1205187 being vested in Goulburn Mulwaree Council as operational land, to be given by the Council as compensation for other land acquired by the Council for the purpose of the Roads Act.

Council Reference: Oallen Ford Rd realignment

NOTIFICATION OF CLOSING OF A ROAD

In pursuance of the provisions of the *Roads Act 1993*, the road hereunder described is closed and the lands comprised therein cease to be public road and the rights of passage and access that previously existed in relation to the road is extinguished. Upon closing, title to the land, comprising the former public road, vests in the body specified in the Schedule hereunder.

The Hon NIALL BLAIR, MLC Minister for Lands and Water

Description

Parish – Burra; County – Murray Land District – Queanbeyan; LGA – Palerang

Road Closed: Lot 1 DP 1215169 File No: 15/02616

Schedule

On closing, the land within Lot 1 DP 1215169 remains vested in Palerang Council as operational land for the purposes of the *Local Government Act 1993*.

Council Reference: part of Williamsdale Rd

NOTIFICATION OF CLOSING OF A ROAD

In pursuance of the provisions of the *Roads Act 1993*, the road hereunder described is closed and the lands comprised therein cease to be public road and the rights of passage and access that previously existed in relation to the road is extinguished. Upon closing, title to the land, comprising the former public road, vests in the body specified in the Schedule hereunder.

The Hon NIALL BLAIR, MLC Minister for Lands and Water

Description

Parish – Mozart & Norway; County – Westmoreland Land District – Bathurst; LGA – Oberon

Road Closed: Lots 1–2 DP 1215790 File No: CL/00310

Schedule

On closing, the land within Lots 1-2 DP 1215790 remains vested in the State of New South Wales as Crown land.

NOTIFICATION OF CLOSING OF A ROAD

In pursuance of the provisions of the *Roads Act 1993*, the road hereunder described is closed and the lands comprised therein cease to be public road and the rights of passage and access that previously existed in relation to the road is extinguished. Upon closing, title to the land, comprising the former public road, vests in the body specified in the Schedule hereunder.

The Hon NIALL BLAIR, MLC Minister for Lands and Water

Description

Parish – Brundah; County – Monteagle Land District – Grenfell; LGA – Weddin

Road Closed: Lot 4 DP 1213720 File No: 13/03349

Schedule

On closing, the land within Lot 4 DP 1213720 remains vested in the State of New South Wales as Crown land.

NOTIFICATION OF CLOSING OF A ROAD

In pursuance of the provisions of the *Roads Act 1993*, the road hereunder described is closed and the lands comprised therein cease to be public road and the rights of passage and access that previously existed in relation to the road is extinguished. Upon closing, title to the land, comprising the former public road, vests in the body specified in the Schedule hereunder.

The Hon NIALL BLAIR, MLC Minister for Lands and Water

Description

Parish – Derale; County – Phillip Land District – Mudgee; LGA – Mid-Western

Road Closed: Lot 100 DP 1212952 File No: 14/11087

Schedule

On closing, the land within Lot 100 DP 1212952 remains vested in Mid-Western Regional Council as operational land for the purposes of the *Local Government Act 1993*.

In accordance with section 44 of the *Roads Act 1993*, the Crown consents to the land in Lot 100 DP 1212952 being vested in Mid-Western Regional Council as operational land, to be given by the Council as compensation for other land acquired by the Council for the purpose of the Roads Act.

Council Reference: R0790175

NOTIFICATION OF CLOSING OF A ROAD

In pursuance of the provisions of the *Roads Act 1993*, the road hereunder described is closed and the lands comprised therein cease to be public road and the rights of passage and access that previously existed in relation to the road is extinguished. Upon closing, title to the land, comprising the former public road, vests in the body specified in the Schedule hereunder.

The Hon NIALL BLAIR, MLC Minister for Lands and Water

Description

Parish – Yarrunga; County – Camden Land District – Moss Vale; LGA – Wingecarribee

Road Closed: Lot 1 DP 1209206 (subject to easement for overhead powerlines created by Deposited Plan 1209206) File No: 12/04649 RS

Schedule

On closing, the land within Lot 1 DP 1209206 becomes vested in the State of New South Wales as Crown Land.

Council's reference: PN 1529102 1493/1

NOTIFICATION OF CLOSING OF A ROAD

In pursuance of the provisions of the *Roads Act 1993*, the road hereunder described is closed and the lands comprised therein cease to be public road and the rights of passage and access that previously existed in relation to the road is extinguished. Upon closing, title to the land, comprising the former public road, vests in the body specified in the Schedule hereunder.

The Hon NIALL BLAIR, MLC Minister for Lands and Water

Description

Parish – Munmorah; County – Northumberland Land District – Gosford; LGA – Wyong

Road Closed: Lots 22 & 23 DP 1217787 subject to easements created by Deposited Plan 1217787. File No: 15/03671

Schedule

On closing, the land within Lots 22 & 23 DP 1217787 remains vested in Wyong Shire Council as operational land for the purposes of the *Local Government Act 1993*.

Council Reference: F2012/02053

NOWRA OFFICE

ROADS ACT 1993

ORDER

Transfer of a Crown Road to a Council

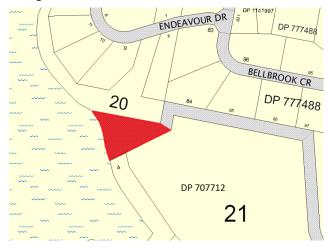
In pursuance of the provisions of section 151, *Roads Act* 1993, the Crown roads specified in Schedule 1 is transferred to the Roads Authority specified in Schedule 2 hereunder, as from the date of publication of this notice and as from that date the roads specified in Schedule 1 cease to be a Crown road.

The Hon NIALL BLAIR, MLC Minister for Lands and Water

Schedule 1

Parish – Bermagui; County – Dampier Land District – Bega; LGA – Bega Valley

Description: Crown roads (shown by red colour in diagram hereunder), being road north-west of Lot 21 DP 707712 at Wallaga Lake.



Schedule 2

Road Authority: Bega Valley Shire Council Crown Lands File Ref: 15/10592 – W560783 Council Ref: DA08.0582

NOTICE OF PURPOSE OTHER THAN THE DECLARED PURPOSE PURSUANT TO SECTION 34A (2) (b) OF THE CROWN LANDS ACT 1989

Pursuant to section 34A (2) (b) of the *Crown Lands Act 1989*, the Crown reserve(s) specified in Column 2 of the Schedule is to be used or occupied under a relevant interest granted for the purpose(s) specified in Column 1 of the Schedule where such use or occupation is other than the declared purpose of the reserve.

The Hon NIALL BLAIR, MLC Minister for Lands and Water

Schedule

Site Investigation

Column 1

Column 2

Reserve No 41430 Public Purpose: Asylum, Hospital Notified: 27 February 1907 File Reference: 15/08729 Reserve No 42252 Public Purpose: Cemetery Notified: 11 December 1907 File Reference: 15/08729

Schedule

Column 1

Festival Event

Column 2

Reserve No 755967 Public Purpose: Future Public Requirements Notified: 29 June 2007 File Reference: 16/01196

ORANGE OFFICE

REMOVAL FROM OFFICE OF A MEMBER OF A TRUST BOARD

Pursuant to clause 6 (4) of Schedule 3 to the *Crown Lands Act 1989*, the person whose name is specified in Schedule 1 hereunder, is removed from the office of member of the trust board managing the affairs of the reserve trust specified in Schedule 2, which reserve trust is trustee of the reserve referred to in Schedule 3.

The Hon NIALL BLAIR, MLC Minister for Lands and Water

Schedule 1

The person for the time being holding the office of President, Bathurst Agricultural Horticultural & Pastoral Association Inc (ex-officio member)

Schedule 2

Bathurst Showground Trust

Schedule 3

Dedication No 590074 Public Purpose: Showground Notified: 19 October 1877 File Reference: OE80R245-008

APPOINTMENT OF TRUST BOARD MEMBERS

Pursuant to section 93 of the *Crown Lands Act 1989*, the persons whose names are specified in Column 1 of the Schedule hereunder are appointed, for the terms of office specified in that Column, as members of the trust board for the reserve trust specified opposite thereto in Column 2, which has been established and appointed as trustee of the reserve referred to opposite thereto in Column 3 of the Schedule.

The Hon NIALL BLAIR, MLC Minister for Lands and Water

Schedule

Column 1

Column 2

Bathurst

Column 3

- The person for the time being holding the office of Executive Secretary, Bathurst Agricultural Horticultural & Pastoral Association Inc (ex-officio member)
- Showground Trust N Pu Sl
 - No 590074 Public Purpose: Showground Notified: 19 October 1877 File Reference: OE80R245-008

Dedication

Schedule

Site Investigation

Column 1

Column 1

Column 1

Training Purposes

Access

Column 2

Reserve No 7698 Public Purpose: Coal Mining Purposes Notified: 17 October 1888 File Reference: 15/08729 Reserve No 752033 Public Purpose: Future Public Requirements Notified: 29 June 2007 File Reference: 15/08729

Schedule

Column 2

Reserve No 89091 Public Purpose: Boy Scouts Notified: 23 November 1973 File Reference: 15/05611

Schedule

Column 2

Reserve No 751250 Public Purpose: Future Public Requirements Notified: 29 June 2007 File Reference: 16/01836

Reserve No 751271 Public Purpose: Future Public Requirements Notified: 29 June 2007 File Reference: 16/01836

Reserve No 751270 Public Purpose: Future Public Requirements Notified: 29 June 2007 File Reference: 16/01836 Reserve No 56146 Public Purpose: Generally Notified: 11 May 1923 File Reference: 16/01836

Reserve No 1011268 Public Purpose: Future Public Requirements Notified: 3 February 2006 File Reference: 16/01836

For a term commencing the date of this notice and expiring 3 December 2020.

SYDNEY METROPOLITAN OFFICE

NOTICE OF PURPOSE OTHER THAN THE DECLARED PURPOSE PURSUANT TO SECTION 34A (2) (b) OF THE CROWN LANDS ACT 1989

Pursuant to section 34A (2) (b) of the *Crown Lands Act 1989*, the Crown reserve(s) specified in Column 2 of the Schedule is to be used or occupied under a relevant interest granted for the purpose(s) specified in Column 1 of the Schedule where such use or occupation is other than the declared purpose of the reserve.

The Hon NIALL BLAIR, MLC Minister for Lands and Water

506

ROADS ACT 1993

ORDER

Transfer of a Crown Road to Council

In pursuance of the provisions of section 151, *Roads Act* 1993, the Crown public road specified in Schedule 1 is transferred to the Roads Authority specified in Schedule 2, as from the date of publication of this notice and from that date the road specified in Schedule 1 ceases to be a Crown public road.

The Hon NIALL BLAIR, MLC Minister for Lands and Water

Schedule 1

Land District – Windsor Local Government Area – The Hills Shire Parish – Nelson; County – Cumberland

Crown public road known as Davey Road at Dural as shown by orange outline on the diagram hereunder.

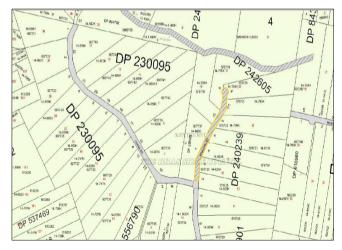


Schedule 2 Roads Authority: The Hills Shire Council File No: 16/01768

Schedule 1

Land District – Windsor Local Government Area – The Hills Shire Parish – Nelson; County – Cumberland

Crown public road known as Binalong Road at Kenthurst as shown by orange outline on the diagram hereunder.



Schedule 2

Roads Authority: The Hills Shire Council File No: 16/01768

Schedule 1

Land District – Windsor Local Government Area – The Hills Shire Parish – Nelson; County – Cumberland

Crown public road known as Sermelfi Drive at Glenorie as shown by orange outline on the diagram hereunder.



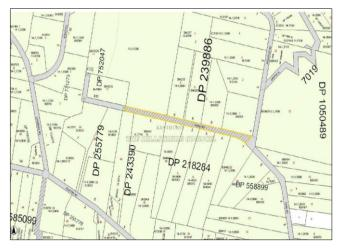
Schedule 2

Roads Authority: The Hills Shire Council File No: 16/01768

Schedule 1

Land District – Windsor Local Government Area – The Hills Shire Parish – Nelson; County – Cumberland

Crown public road known as Hafey Road at Kenthurst as shown by orange outline on the diagram hereunder.

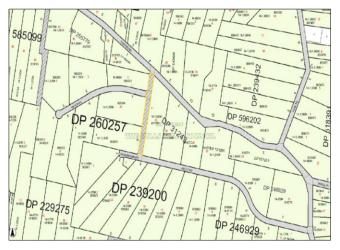


Schedule 2 Roads Authority: The Hills Shire Council File No: 16/01768

Schedule 1

Land District – Windsor Local Government Area – The Hills Shire Parish – Nelson; County – Cumberland

Crown public road known as Ascot Road at Dural as shown by orange outline on the diagram hereunder.



Schedule 2 Roads Authority: The Hills Shire Council File No: 16/01768

Schedule 1 Land District – Windsor Local Government Area – The Hills Shire Parish – Nelson; County – Cumberland

Crown public road known as Winnunga Road at Dural as shown by orange outline on the diagram hereunder.



Schedule 2

Roads Authority: The Hills Shire Council File No: 16/01768

Schedule 1

Land District – Windsor Local Government Area – The Hills Shire Parish – Nelson; County – Cumberland

Crown public road known as Nelson Road at Kenthurst as shown by orange outline on the diagram hereunder.



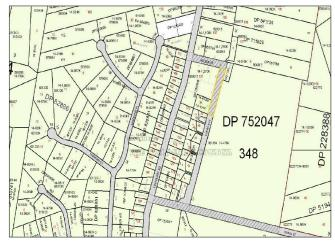
Schedule 2

Roads Authority: The Hills Shire Council File No: 16/01768

Schedule 1

Land District – Windsor Local Government Area – The Hills Shire Parish – Nelson; County – Cumberland

Crown public road known as Lukas Avenue at Kenthurst as shown by orange outline on the diagram hereunder.



Schedule 2

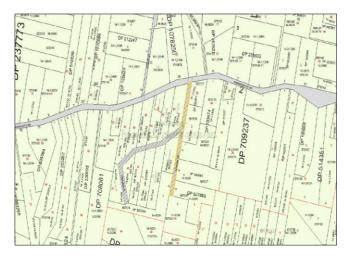
Roads Authority: The Hills Shire Council File No: 16/01768

Schedule 1

Land District – Windsor Local Government Area – The Hills Shire Parish – Castle Hill; County – Cumberland

Crown public road known as Denham Road at Kenthurst as shown by orange outline on the diagram hereunder.

Government Notices

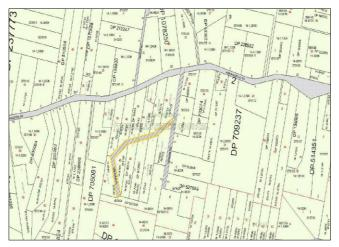


Schedule 2 Roads Authority: The Hills Shire Council File No: 16/01768

Schedule 1

Land District – Windsor Local Government Area – The Hills Shire Parish – Castle Hill; County – Cumberland

Crown public road known as Yeranda Place at Kenthurst as shown by orange outline on the diagram hereunder.



Schedule 2

Roads Authority: The Hills Shire Council File No: 16/01768

Schedule 1

Land District – Windsor Local Government Area – The Hills Shire Parish – Nelson; County – Cumberland

Crown public road known as Porters Road at Kenthurst as shown by orange outline on the diagram hereunder.

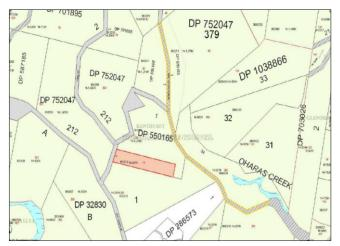


Schedule 2 Roads Authority: The Hills Shire Council File No: 16/01768

Schedule 1

Land District – Windsor Local Government Area – The Hills Shire Parish – Nelson; County – Cumberland

Crown public road known as Hidden Valley Lane at Kenthurst as shown by orange outline on the diagram hereunder.



Schedule 2

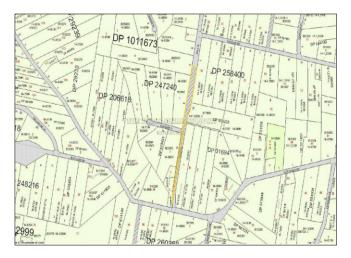
Roads Authority: The Hills Shire Council File No: 16/01768

Schedule 1

Land District – Windsor Local Government Area – The Hills Shire Parish – Nelson; County – Cumberland

Crown public road known as Thiele Place at Kenthurst as shown by orange outline on the diagram hereunder.

Government Notices



Schedule 2 Roads Authority: The Hills Shire Council File No: 16/01768

Schedule 1

Land District – Windsor Local Government Area – The Hills Shire Parish – Nelson; County – Cumberland;

Crown public road known as Dural Street at Kenthurst as shown by orange outline on the diagram hereunder.



Schedule 2

Roads Authority: The Hills Shire Council File No: 16/01768

Schedule 1

Land District – Picton Local Government Area – Wollondilly Shire Parish – Appin; County – Cumberland

Crown public road known as Brooks Point Road at Appin as shown by solid black shading on the diagram hereunder.



Schedule 2

Roads Authority: Wollondilly Shire Council File No: 16/01952

TAMWORTH OFFICE

NOTICE OF PURPOSE OTHER THAN THE DECLARED PURPOSE PURSUANT TO SECTION 34A (2) (b) OF THE CROWN LANDS ACT 1989

Pursuant to section 34A (2) (b) of the *Crown Lands Act 1989*, the Crown reserve(s) specified in Column 2 of the Schedule is to be used or occupied under a relevant interest granted for the purpose(s) specified in Column 1 of the Schedule where such use or occupation is other than the declared purpose of the reserve.

The Hon NIALL BLAIR, MLC Minister for Lands and Water

Schedule

Column 2

Column 1

Grazing; Cultivation

Reserve No 81944 Public Purpose: Aviation Purposes Notified: 11 September 1959 File Reference: 15/08550

TAREE OFFICE

REVOCATION OF RESERVATION OF CROWN LAND

Pursuant to section 90 of the *Crown Lands Act 1989*, the reservation of Crown land specified in Column 1 of the Schedule hereunder is revoked to the extent specified opposite thereto in Column 2 of the Schedule.

The Hon NIALL BLAIR, MLC Minister for Lands and Water

Purposes and Heritage

Notified: 28 July 2006 File Reference: TE06R30

Conservation

Sch	nedule	Column 1	Column 2	Column 3
Column 1	Column 2			Reserve: 83770.
Land District: Taree Local Government Area: Great Lakes Locality: Tuncurry Reserve No 71636 Public Purpose: Future Public Requirements Notified: 7 September 1945 File Reference: TE04R68	The whole being Lot 308 DP No 722578 Parish Tuncurry County Gloucester	Publi Com Notif 16 M File	Public Purpose: Commonage. Notified: 16 March 1962. File Reference: WL86R34-2	
Land District: Taree Local Government Area: Great Lakes Locality: Tuncurry Reserve No 1011970 Public Purpose: Access, Public Requirements, Tourism	Part being Lot 308 DP No 722578 Parish Tuncurry County Gloucester			

WESTERN REGION OFFICE

APPOINTMENT OF ADMINISTRATOR TO MANAGE A COMMON TRUST

Pursuant to section 48, *Commons Management Act 1989*, the person specified in Column 1 of the Schedule hereunder, is appointed as administrator for the term also specified in Column 1, of the trust specified opposite hereto in Column 2, which is trustee of the common referred to in Column 3 of the Schedule.

The Hon NIALL BLAIR, MLC Minister for Lands and Water

Schedule

Column 1	Column 2	Column 3
Shaun BARKER For a term commencing 18 March 2016 and expiring 17 September 2016.	Goodooga Common Trust	Reserve: 35. Public Purpose: Temporary Common. Notified: 28 July 1879. Reserve: 16047. Public Purpose: Temporary Common. Notified: 8 August 1892 Reserve: 72693. Public Purpose: Addition to Commonage. Notified: 14 May 1948

NSW Government Gazette No 20 of 18 March 2016

Other Government Notices

ASSOCIATIONS INCORPORATION ACT 2009

Cancellation of Incorporation Pursuant to Section 74

Take notice that the incorporation of the following associations is cancelled by this notice pursuant to section 74 of the *Associations Incorporation Act 2009*.

AUSTRALIAN LAW STUDENTS' ASSOCIATION CONFERENCE SYDNEY 2015 INCORPORATED	INC1400083
BETA SIGMA PHI, DELTA MASTER SYDNEY INCORPORATED	INC9878284
CANLEY HEIGHTS PROGRESS HALL INC	Y0954215
ENERGETIC HEALING ASSOCIATION INCORPORATED	INC9875354
GUS OF ORIGIN INCORPORATED	INC1300831
MENTAL HEALTH DEVELOPMENT INCORPORATED	INC1300031
THE NATIONAL ASSOCIATION OF EXTREMELY DISABLED WAR VETERANS INCORPORATED	INC9878922

Cancellation is effective as at the date of gazettal.

Dated this 16th day of March 2016.

ROBYNE LUNNEY Delegate of the Commissioner NSW Fair Trading

ASSOCIATIONS INCORPORATION ACT 2009

Cancellation of Registration Pursuant to Section 76

Take notice that the registration of the following associations is cancelled by this notice pursuant to section 76 of the *Associations Incorporation Act 2009*.

AUSTRALIA CHINESE TENNIS ASSOCIATION INCORPORATED	INC9880975
CCC INNOVATION INCORPORATED	INC1300253
HARRIS PARK CHAMBER OF BUSINESS & COMMUNITY INCORPORATED	INC9892672
LIFECARE SUDAN INCORPORATED	INC9889534
NATURAL MEDITATION OF AUSTRALIA INCORPORATED	INC9886643
POLISH AUSTRALIAN SPORTS COUNCIL IN NSW – OLIMPOL INCORPORATED	Y2732423
SYDNEY FIJIAN MULTICULTURAL COMMUNITY GROUP INCORPORATED	INC9889268

SYDNEY JETS TRIATHLON CLUB INCORPORATED	INC9889313
SYDNEY KOREAN CHURCH INCORPORATED	INC9887994
SYDNEY YOUTH ASSOCIATION INCORPORATED	INC9889399
SYDNEY YOUTH CHRISTIAN CULTURE CENTRE INCORPORATED	INC9888740
TEYAD INCORPORATED	INC9888150
THAI MASSAGE ASSOCIATION OF AUSTRALIA INCORPORATED	INC9888991
THAI SPA & MASSAGE ASSOCIATION OF AUSTRALIA INCORPORATED	INC9889245
THE ADDISON ROAD GALLERY ARTS ASSOCATION INCORPORATED	INC9888276
THE ASSOCIATION OF HENAN YOUTH, AUSTRALIA INCORPORATED	INC9887864
THE ASSOCIATION OF SERBS FROM SLAVONIA INCORPORATED	INC9888810
THE BEATS THAT GIVE BACK INCORPORATED	INC9888422
THE CARERS' VOICE INCORPORATED	INC9889631
THE COVENANT FAMILY CHRISTIAN CHURCH INCORPORATED	INC9889082
THE HEALTH ASSISTANCE GROUP OF (FIJI) INCORPORATED	INC9887758
THE LEBANESE AUSTRALIAN STUDENT SCHOLARSHIP ASSOCIATION INCORPORATED	INC9889224
THE POWERHOUSE MINISTRIES INCORPORATED	INC9887822
THE RIDE FOR AUTISM INCORPORATED	INC9888346
THE TEMPLE OF CHRIST FAUSTINA TAMAKLOE MINISTRIES INCORPORATED	INC9888693

Cancellation is effective as at the date of gazettal.

Dated this 18th day of March 2016

CHRISTINE GOWLAND Delegate of the Commissioner NSW Fair Trading

ASSOCIATIONS INCORPORATION ACT 2009

Cancellation of Registration Pursuant to Section 80

Take notice that STAND TALL – THE EVENT INCORPORATED (INC1500648) became registered under the *Corporations Act 2001* (of the Commonwealth) as STAND TALL – THE EVENT LIMITED – ACN 610 425 600, a public company limited by guarantee on the twenty-sixth day of February 2016 and accordingly its registration under the *Associations Incorporation Act 2009* is cancelled as of that date.

Dated: 10 March 2016

ROBYNE LUNNEY Delegate of the Commissioner NSW Fair Trading

COMBAT SPORTS ACT 2013

The following rule is made under section 107 of the *Combat* Sports Act 2013.

Timekeeper's role and responsibilities at professional contests

The timekeeper is responsible for providing their own time pieces for contests.

Sounding the bell at the end of each round.

Once a round has commenced, the timekeeper must stop the watch when:

- a contest has been stopped by the referee
- the referee calls "stop" (and restart when the referee calls "box/fight").

The internal or rest period between rounds is 1 minute for all disciplines except Muay Thai where a two minute break may be approved by the CSA upon written application

END OF REST PERIOD: Buzzer/whistle to sound approximately 10 seconds before the end of the rest period. Before sounding the buzzer/whistle, the timekeeper must advise the announcer to call "Seconds Down" and announce the number of the ensuing round.

Knockdown (excluding MMA): When a combatant is knocked down, the timekeeper should immediately start the "knockdown" watch and in a loud clear voice, call the elapsed seconds until the referee has taken up the count. After a combatant is knocked down and the count is commenced but regains his feet, the count must continue to eight.

The circumstances when a timekeeper would stop the call on a "down combatant":

- When the referee deems the "down" combatant was not knocked down
- When the referee deems a contest over as a result of a knockdown.

Sounding the bell (excluding MMA): At a professional contest, if a referee has commenced counting over a combatant (whether "down" or on his feet) and the round is due to end, a timekeeper must not sound the bell until the combatant is counted out and the referee gives the order to "box/fight".

If a referee is cautioning a combatant or has stopped the contest for any reason and the bell is due to sound to signify the end of the bout, the timekeeper shall not sound the bell at the end of the round until the referee has given the order to "box/fight".

End of a contest: When a contest is ceased by a referee in favour of a combatant, the timekeeper must immediately stop the (elapsed time) watch and tell the Recorder and announcer the stoppage time and the round of the stoppage.

No Foul Rule: If the referee sends one combatant to a neutral corner and the other to their own corner after the "No Foul" Rule has been invoked, the timekeeper should stop the watch.

Combatant knocked out of the ring: If a combatant is knocked out of the ring and on to the apron or floor, the timekeeper should not stop the watch. They must commence a call of 20 seconds for a combatant on the floor or 10 seconds for a combatant on the apron.

DISTRICT COURT ACT 1973

District Court of New South Wales

DIRECTION

Pursuant to section 32 of the *District Court Act 1973*, I direct that the District Court shall sit in its civil jurisdiction at the place and time shown as follows:

Bathurst	10.00am	18 April 2016 (1 week) Sittings Cancelled
D.4.141.1.1	C(1 1 C) (1	2016

Dated this 15th day of March 2016.

Judge G WOODS Acting Chief Judge

HOUSING ACT 2001

Notification of Compulsory Acquisition of Land

The New South Wales Land and Housing Corporation declares, with the approval of His Excellency the Governor, that the land described in the Schedule below is acquired by compulsory process under the provisions of the *Land Acquisition (Just Terms Compensation) Act 1991* for the purposes of the *Housing Act 2001*.

Dated this 9th day of March 2016

MICHAEL COUTTS-TROTTER Secretary

Department of Family and Community Services

Schedule

The land shown as Lots 509, 510 and 511 on the plan of land at Claymore, in the City of Campbelltown, Parish of St Peter, County of Cumberland, registered at Land and Property Information NSW as Deposited Plan No 1210126, and the land shown as Lot 19 on the plan of land at Claymore, in the City of Campbelltown, Parish of St Peter, County of Cumberland, registered at Land and Property Information NSW as Deposited Plan No 258940.

HOUSING ACT 2001

Notification of Compulsory Acquisition of Land

The New South Wales Land and Housing Corporation declares, with the approval of His Excellency the Governor, that the land described in the Schedule below is acquired by compulsory process under the provisions of the *Land Acquisition (Just Terms Compensation) Act 1991* for the purposes of the *Housing Act 2001*.

Dated this 9th day of March 2016

MICHAEL COUTTS-TROTTER Secretary Department of Family and Community Services

Schedule

The land shown as Lot 11 on the plan of land at Wagga Wagga, in the City of Wagga Wagga, Parish of South Wagga Wagga, County of Wynyard, registered at Land and Property Information NSW as Deposited Plan No 1213568.

HOUSING ACT 2001

ROADS ACT 1993

PROCLAMATION

His Excellency General The Honourable David Hurley, Companion of the Order of Australia, Distinguished Service Cross, (Retired), Governor of the State of New South Wales in the Commonwealth of Australia

I, General The Honourable David Hurley AC DSC (Ret'd), Governor of the State of New South Wales in the Commonwealth of Australia, with the advice of the Executive Council, on the recommendation of the Minister for Family and Community Services, and in pursuance of section 13 of the *Roads Act 1993*, do, by this my Proclamation, dedicate as public road the land referred to in the Schedule of this Proclamation.

Signed and sealed at Sydney, this 24th day of February 2016.

By His Excellency's Command,

The Hon BRAD HAZZARD, MP Minister for Family and Community Services Minister for Social Housing

GOD SAVE THE QUEEN!

Schedule

The Land shown as road widening at The Circle on the plan of land at Jannali, in the Local Government Area of Sutherland, Parish of Sutherland, County of Cumberland registered in the Land and Property Information NSW as Deposited Plan No 833190.

HOUSING ACT 2001

ROADS ACT 1993

PROCLAMATION

His Excellency General The Honourable David Hurley, Companion of the Order of Australia, Distinguished Service Cross, (Retired), Governor of the State of New South Wales in the Commonwealth of Australia

I, General The Honourable David Hurley AC DSC (Ret'd), Governor of the State of New South Wales in the Commonwealth of Australia, with the advice of the Executive Council, on the recommendation of the Minister for Family and Community Services, and in pursuance of section 13 of the *Roads Act 1993*, do, by this my Proclamation, dedicate as a public road the land referred to in the Schedule of this Proclamation.

Signed and sealed at Sydney, this 24th day of February 2016.

By His Excellency's Command,

The Hon BRAD HAZZARD, MP Minister for Family and Community Services Minister for Social Housing

GOD SAVE THE QUEEN!

Schedule

The Land shown as Isis Way on the plan of land at Muswellbrook, in the Local Government area of Muswellbrook, Parish of Brougham, County of Durham registered in the Land and Property Information NSW as Deposited Plan No 1172583.

HOUSING ACT 2001

ROADS ACT 1993

PROCLAMATION

His Excellency General The Honourable David Hurley, Companion of the Order of Australia, Distinguished Service Cross, (Retired), Governor of the State of New South Wales in the Commonwealth of Australia

I, General The Honourable David Hurley AC DSC (Ret'd), Governor of the State of New South Wales in the Commonwealth of Australia, with the advice of the Executive Council, on the recommendation of the Minister for Family and Community Services, and in pursuance of section 13 of the *Roads Act 1993*, do, by this my Proclamation, dedicate as a public road the land referred to in the Schedule of this Proclamation.

Signed and sealed at Sydney, this 24th day of February 2016.

By His Excellency's Command,

The Hon BRAD HAZZARD, MP Minister for Family and Community Services Minister for Social Housing

GOD SAVE THE QUEEN!

Schedule

The Land shown as Clarence Way on the plan of land at Muswellbrook, in the Local Government area of Muswellbrook, Parish of Brougham, County of Durham registered in the Land and Property Information NSW as Deposited Plan No 1170342.

HOUSING ACT 2001

ROADS ACT 1993

PROCLAMATION

His Excellency General The Honourable David Hurley, Companion of the Order of Australia, Distinguished Service Cross, (Retired), Governor of the State of New South Wales in the Commonwealth of Australia

I, General The Honourable David Hurley AC DSC (Ret'd), Governor of the State of New South Wales in the Commonwealth of Australia, with the advice of the Executive Council, on the recommendation of the Minister for Family and Community Services and in pursuance of section 13 of the *Roads Act 1993*, do, by this my Proclamation, dedicate as a public road the land referred to in the Schedule of this Proclamation.

Signed and sealed at Sydney, this 24th day of February 2016.

By His Excellency's Command,

The Hon BRAD HAZZARD, MP Minister for Family and Community Services Minister for Social Housing

GOD SAVE THE QUEEN!

Schedule

The Land shown as Wybong Way on the plan of land at Muswellbrook, in the Local Government area of Muswellbrook, Parish of Brougham, County of Durham registered in the Land and Property Information NSW as Deposited Plan No 1170171.

HOUSING ACT 2001

ROADS ACT 1993

PROCLAMATION

His Excellency General The Honourable David Hurley, Companion of the Order of Australia, Distinguished Service Cross, (Retired), Governor of the State of New South Wales in the Commonwealth of Australia

I, General The Honourable David Hurley AC DSC (Ret'd), Governor of the State of New South Wales in the Commonwealth of Australia, with the advice of the Executive Council, on the recommendation of the Minister for Family and Community Services, and in pursuance of section 13 of the *Roads Act 1993*, do, by this my Proclamation, dedicate as a public road the land referred to in the Schedule of this Proclamation.

Signed and sealed at Sydney, this 24th day of February 2016.

By His Excellency's Command,

The Hon BRAD HAZZARD, MP Minister for Family and Community Services Minister for Social Housing

GOD SAVE THE QUEEN!

Schedule

The Land shown as Valley Way and a 3m x 5m wide road widening strip abutting Wollombi Road on the plan of land at Muswellbrook, in the Local Government area of Muswellbrook, Parish of Brougham, County of Durham

registered in the Land and Property Information NSW as Deposited Plan No 1167678.

HOUSING ACT 2001

ROADS ACT 1993

PROCLAMATION

His Excellency General The Honourable David Hurley, Companion of the Order of Australia, Distinguished Service Cross, (Retired), Governor of the State of New South Wales in the Commonwealth of Australia

I, General The Honourable David Hurley AC DSC (Ret'd), Governor of the State of New South Wales in the Commonwealth of Australia, with the advice of the Executive Council, on the recommendation of the Minister for Family and Community Services and in pursuance of section 13 of the *Roads Act 1993*, do, by this my Proclamation, dedicate as a public road the land referred to in the Schedule of this Proclamation.

Signed and sealed at Sydney, this 24th day of February 2016.

By His Excellency's Command,

The Hon BRAD HAZZARD, MP Minister for Family and Community Services

Minister for Social Housing

GOD SAVE THE QUEEN!

Schedule

The Land shown as Rose Way on the plan of land at Muswellbrook, in the Local Government area of Muswellbrook, Parish of Brougham, County of Durham registered in the Land and Property Information NSW as Deposited Plan No 1170343.

HOUSING ACT 2001

ROADS ACT 1993

PROCLAMATION

His Excellency General The Honourable David Hurley, Companion of the Order of Australia, Distinguished Service Cross, (Retired), Governor of the State of New South Wales in the Commonwealth of Australia

I, General The Honourable David Hurley AC DSC (Ret'd), Governor of the State of New South Wales in the Commonwealth of Australia, with the advice of the Executive Council, on the recommendation of the Minister for Family and Community Services, and in pursuance of section 13 of the *Roads Act 1993*, do, by this my Proclamation, dedicate as a public road the land referred to in the Schedule of this Proclamation.

Signed and sealed at Sydney, this 24th day of February 2016.

By His Excellency's Command,

The Hon BRAD HAZZARD, MP Minister for Family and Community Services Minister for Social Housing

GOD SAVE THE QUEEN!

Schedule

The Land shown as Tamar Way on the plan of land at Muswellbrook, in the Local Government area of Muswellbrook, Parish of Brougham, County of Durham registered in the Land and Property Information NSW as Deposited Plan No 1175898.

HOUSING ACT 2001

ROADS ACT 1993

PROCLAMATION

His Excellency General The Honourable David Hurley, Companion of the Order of Australia, Distinguished Service Cross, (Retired), Governor of the State of New South Wales in the Commonwealth of Australia

I, General The Honourable David Hurley AC DSC (Ret'd), Governor of the State of New South Wales in the Commonwealth of Australia, with the advice of the Executive Council, on the recommendation of the Minister for Family and Community Services, and in pursuance of section 13 of the *Roads Act 1993*, do, by this my Proclamation, dedicate as a public road the land referred to in the Schedule of this Proclamation.

Signed and sealed at Sydney, this 24th day of February 2016.

By His Excellency's Command,

The Hon BRAD HAZZARD, MP Minister for Family and Community Services Minister for Social Housing

GOD SAVE THE QUEEN!

Schedule

The Land shown as Pacific Way and Reef Way on the plan of land at Muswellbrook, in the Local Government area of Muswellbrook, Parish of Brougham, County of Durham registered in the Land and Property Information NSW as Deposited Plan No 1175337.

HOUSING ACT 2001

ROADS ACT 1993

PROCLAMATION

His Excellency General The Honourable David Hurley, Companion of the Order of Australia, Distinguished Service Cross, (Retired), Governor of the State of New South Wales in the Commonwealth of Australia

I, General The Honourable David Hurley AC DSC (Ret'd), Governor of the State of New South Wales in the Commonwealth of Australia, with the advice of the Executive Council, on the recommendation of the Minister for Family and Community Services, and in pursuance of section 13 of the *Roads Act 1993*, do, by this my Proclamation, dedicate as a public road the land referred to in the Schedule of this Proclamation.

Signed and sealed at Sydney, this 24th day of February 2016.

By His Excellency's Command,

The Hon BRAD HAZZARD, MP Minister for Family and Community Services Minister for Social Housing

GOD SAVE THE QUEEN!

Schedule

The Land shown as Tocal Way on the plan of land at Muswellbrook, in the Local Government area of Muswellbrook, Parish of Brougham, County of Durham registered in the Land and Property Information NSW as Deposited Plan No 1171655.

HOUSING ACT 2001

ROADS ACT 1993

PROCLAMATION

His Excellency General The Honourable David Hurley, Companion of the Order of Australia, Distinguished Service Cross, (Retired), Governor of the State of New South Wales in the Commonwealth of Australia

I, General The Honourable David Hurley AC DSC (Ret'd), Governor of the State of New South Wales in the Commonwealth of Australia, with the advice of the Executive Council, on the recommendation of the Minister for Family and Community Services, and in pursuance of section 13 of the *Roads Act 1993*, do, by this my Proclamation, dedicate as a public road the land referred to in the Schedule of this Proclamation.

Signed and sealed at Sydney, this 24th day of February 2016.

By His Excellency's Command,

The Hon BRAD HAZZARD, MP Minister for Family and Community Services Minister for Social Housing

GOD SAVE THE QUEEN!

Schedule

The Land shown as Allyn Way on the plan of land at Muswellbrook, in the Local Government area of Muswellbrook, Parish of Brougham, County of Durham registered in the Land and Property Information NSW as Deposited Plan No 1172423.

HOUSING ACT 2001

ROADS ACT 1993

PROCLAMATION

His Excellency General The Honourable David Hurley, Companion of the Order of Australia, Distinguished Service Cross, (Retired), Governor of the State of New South Wales in the Commonwealth of Australia

I, General The Honourable David Hurley AC DSC (Ret'd), Governor of the State of New South Wales in the Commonwealth of Australia, with the advice of the Executive Council, on the recommendation of the Minister for Family and Community Services, and in pursuance of section 13 of the *Roads Act 1993*, do, by this my Proclamation, dedicate as public road the land referred to in the Schedule of this Proclamation.

Signed and sealed at Sydney, this 24th day of February 2016.

By His Excellency's Command,

The Hon BRAD HAZZARD, MP Minister for Family and Community Services Minister for Social Housing

GOD SAVE THE QUEEN!

Schedule

The Land shown as Kenny Drive, extension of Veness Street, Dewhurst Street and Road 18 metres wide on the plan of land at Tamworth, in the Local Government Area of Westdale, Parish of Murroon, County of Parry registered in the Land and Property Information NSW as Deposited Plan No 792420.

HOUSING ACT 2001

ROADS ACT 1993

PROCLAMATION

His Excellency General The Honourable David Hurley, Companion of the Order of Australia, Distinguished Service Cross, (Retired), Governor of the State of New South Wales in the Commonwealth of Australia

I, General The Honourable David Hurley AC DSC (Ret'd), Governor of the State of New South Wales in the Commonwealth of Australia, with the advice of the Executive Council, on the recommendation of the Minister for Family and Community Services, and in pursuance of section 13 of the *Roads Act 1993*, do, by this my Proclamation, dedicate as public road the land referred to in the Schedule of this Proclamation.

Signed and sealed at Sydney, this 24th day of February 2016.

By His Excellency's Command,

The Hon BRAD HAZZARD, MP Minister for Family and Community Services Minister for Social Housing

GOD SAVE THE QUEEN!

Schedule

The land shown as Flemming Crescent and extension of Kenny Drive on the plan of land at Tamworth, in the Local Government Area of Westdale, Parish of Murroon, County of Parry registered in the Land and Property Information NSW as Deposited Plan No 813631.

POISONS AND THERAPEUTIC GOODS REGULATION 2008

ORDER

Withdrawal of Drug Authority

In accordance with the provisions of clause 175 (1) of the *Poisons and Therapeutic Goods Regulation 2008* an Order has been made on Dr A N Hussain AHMED (MED0001634581) of Campbelltown NSW 2560, prohibiting him, until further notice, as a medical practitioner from supplying, having possession of or issuing a prescription for a drug of addiction as authorised by clauses 101 and 77 of the Regulation.

This Order is to take effect on and from 18 March 2016.

Dated at Sydney, 11 March 2016

Dr MARY FOLEY Secretary NSW Health

POISONS AND THERAPEUTIC GOODS REGULATION 2008

ORDER

Withdrawal of Drug Authority

In accordance with the provisions of clause 175 (1) of the *Poisons and Therapeutic Goods Regulation 2008* an Order has been made on Ms Janice Mary GREEN (NMW0001303254) of Copacabana NSW 2251, prohibiting her, until further notice, as a nurse from having possession of or supplying a drug of addiction as authorised by clause 101 (1) of the Regulation.

This Order is to take effect on and from 18 March 2016.

Dated at Sydney, 11 March 2016

Dr MARY FOLEY Secretary NSW Health

POISONS AND THERAPEUTIC GOODS REGULATION 2008

ORDER

Withdrawal of Drug Authority

In accordance with the provisions of clause 175 (1) of the *Poisons and Therapeutic Goods Regulation 2008* an Order has been made on Dr David William KIRBY (DEN0001235515) of Orange NSW 2800 prohibiting him until further notice, as a dental practitioner from supplying or having possession of drugs of addiction as authorised by clause 101 of the Regulation and issuing a prescription for a drug of addiction as authorised by clause 77 of the Regulation.

This Order is to take effect on and from 18 March 2016.

Dated at Sydney, 14 March 2016

Dr MARY FOLEY Secretary NSW Health

SURVEYING AND SPATIAL INFORMATION ACT 2002

Registration of Surveyors

Pursuant to the provisions of the *Surveying and Spatial Information Act 2002*, section 10 (1) (a), the undermentioned persons have been Registered as a Land Surveyor in New South Wales under the *Mutual Recognition Act 1992* from the dates shown.

Name	Address	Effective Date
COTTEE Duane Lindsay	595 Henry Lawson Drive East Hills 2213	23 February 2016
DIMONIEU		

DJ MOONEY President MC SPITERI Registrar

COUNCIL NOTICES

Lot 10 DP 704834

AUBURN CITY COUNCIL

ROADS ACT 1993 Section 16

Dedication of Land as Public Road

Notice is hereby given that Auburn City Council, in pursuance of section 16 of the *Roads Act 1993*, the land as described in the Schedule below is hereby dedicated as Public Road.

MARK BRISBY, General Manager, Auburn City Council, PO Box 118, Auburn NSW 1835.

Schedule

The land being the laneway off Raphael Street, Lidcombe described as the laneway provided for in DP 397 that runs between the southern boundary of Lot 12 in DP 397 and the northern boundaries of Lots 13–16 in DP 397 and being the junction of the laneway and Raphael Street to the eastern end and at the eastern boundary of SP 77366 to the western end. [8467]

KIAMA MUNCIPAL COUNCIL

LOCAL GOVERNMENT ACT 1993

LAND ACQUISITION (JUST TERMS COMPENSATION) ACT 1991

Notice of Compulsory Acquisition of Land

Kiama Municipal Council declares with the approval of His Excellency the Lieutenant Governor that the easement described in the Schedule below, excluding any mines or deposits of minerals in the land, is acquired by compulsory process in accordance with the provisions of the *Land Acquisition (Just Terms Compensation) Act 1991* for drainage.

Dated at Kiama this 15 day of March 2016

MICHAEL FORSYTH, General Manager

Schedule

Proposed Easement for drainage of Water 1.2 wide & variable over Lot 269 DP 728043 shown marked D on DP 1214665 [8468]

PORT MACQUARIE-HASTINGS COUNCIL

LOCAL GOVERNMENT ACT 1993

LAND ACQUISITION (JUST TERMS COMPENSATION) ACT 1991

Notice of Compulsory Acquisition of Land

Port Macquarie-Hastings Council declares with the approval of His Excellency the Governor that the land described in the Schedule below, excluding any mines or deposits of minerals in the land, is acquired by compulsory process in accordance with the provisions of the *Land Acquisition (Just Terms Compensation) Act 1991* for the North Shore Sewerage Scheme.

Dated at Port Macquarie this 16th day of March 2016.

CRAIG SWIFT-McNAIR, General Manager.

Schedule

[8469]

SHOALHAVEN CITY COUNCIL

ERRATUM

The following notice replaces one published on page no 482 of the *Government Gazette* of 11 March 2016.

LOCAL GOVERNMENT ACT 1993

LAND ACQUISITION (JUST TERMS COMPENSATION) ACT 1991

Notice of Compulsory Acquisition of Land

Shoalhaven City Council declares with the approval of His Excellency the Governor that the interest in the land described in the Schedule below, excluding any mines or deposits of minerals in the land, is acquired by compulsory process in accordance with the provisions of the *Land Acquisition (Just Terms Compensation) Act 1991* for drainage.

Dated at Shoalhaven City Council this 7th December 2015.

RUSSELL PIGG, General Manager, Shoalhaven City Council, Bridge Road Nowra NSW 2541.

Schedule 1

(A) Proposed easement to drain water 3 wide as shown in DP 1209956 [8470]

CITY OF SYDNEY COUNCIL

ROADS ACT 1993

Notice of Dedication of Land as Public Road at Rushcutters Bay in the Council of the City of Sydney Area

The Council of the City of Sydney:

- 1. declares that the land described in the Schedule below is held by it pursuant to Part V of the *Sydney Corporation Act of 1879*; and
- 2. dedicates the land described in the Schedule below as public road under section 10 of the *Roads Act 1993*.

MONICA BARONE, Chief Executive Officer, The Council of the City of Sydney, GPO Box 1591, Sydney NSW 2001.

Schedule

All those pieces or parcels of land situated in the Council of the City of Sydney area, Parish of Alexandria, County of Cumberland, shown as Lot 1 in Deposited Plan 1217417, known as Holdsworth Avenue, Rushcutters Bay. [8471]

WINGECARRIBEE SHIRE COUNCIL

ROADS ACT 1993

LAND ACQUISITION (JUST TERMS COMPENSATION) ACT 1991

Notice of Compulsory Acquisition of Land

Wingecarribee Shire Council declares with the approval of His Excellency the Governor that the land described in Schedule 1 below, excluding the interest shown in Schedule 2 and excluding any mines or deposits of minerals in the land, is acquired by compulsory process in accordance with the provisions of the *Land Acquisition (Just Terms Compensation) Act 1991* for road widening.

Dated at Moss Vale this 18th day of March 2016

ANN PRENDERGAST, General Manager

Schedule 1

Lot 11 DP 1192264

Schedule 2

Easements affecting Lot 1 DP 773382

6099038 Covenant

Easement to drain water 10 wide and 6 metres wide as shown in DP 1101186 [8472]

WOOLLAHRA COUNCIL

HERITAGE ACT 1977

Interim Heritage Order No 2

Under section 25 of the *Heritage Act 1977* Woollahra Municipal Council does by this order:

- i. make an Interim Heritage Order to cover the item of the environmental heritage specified or described in Schedule "A"; and
- ii. declare that the Interim Heritage Order shall apply to the curtilage or site of such item, being the land described in Schedule "B".

This Interim Heritage Order will lapse after six months from the date it is made unless the local Council has passed a resolution before that date; and:

- 1. in the case of an item which, in the Council's opinion, is of local significance, the resolution seeks to place the item on the heritage schedule of a local environmental plan with appropriate provisions for protecting and managing the item; or
- 2. in the case of an item which in the Council's opinion, is of State heritage significance, the resolution requests the Heritage Council to make a recommendation to the Minister for Heritage under section 32 (2) of the Heritage Act to include the item on the State Heritage Register.

Dated at Sydney 15 March 2016

Mr ALLAN COKER, Director Planning and Development, Woollahra Municipal Council

Schedule "A"

The property known as 9 Sutherland Crescent, Darling Point, on land described in Schedule B.

Schedule "B"

All those pieces or parcels of land known as Lot 2 DP 1189573 in Parish of Alexandria, County of Cumberland. [8473]

By Authority Government Printer