

Government Gazette

of the State of New South Wales Number 23 Friday, 17 February 2017

The *New South Wales Government Gazette* is the permanent public record of official notices issued by the New South Wales Government. It also contains local council and other notices and private advertisements.

The Gazette is compiled by the Parliamentary Counsel's Office and published on the NSW legislation website (www.legislation.nsw.gov.au) under the authority of the NSW Government. The website contains a permanent archive of past Gazettes.

To submit a notice for gazettal - see Gazette Information.

GOVERNMENT NOTICES

Planning and Environment Notices

NATIONAL PARKS AND WILDLIFE ACT 1974

Weddin Mountains National Park

Proposed Amendment to Plan of Management

The Weddin Mountains National Park Plan of Management Draft Amendment for Horse Riding is on exhibition until 3 April 2017.

The draft amendment may be viewed at:

- National Parks and Wildlife Service (NPWS) Bathurst Office (Level 2, 203-209 Russell Street, Bathurst)
- NPWS Forbes Office (Camp Street, Forbes)
- Grenfell and District Public Library (88 Main Street, Grenfell)
- Office of Environment and Heritage (OEH) Customer Centre (Level 14, 59–61 Goulburn St, Sydney)
- OEH 'Have your say' website https://engage.environment.nsw.gov.au/consult

Submissions on the draft amendment must be received by Monday 3 April 2017 via:

- email to npws.parkplanning@environment.nsw.gov.au; or
- mail to The Planner, Weddin Mountains NP PoM Draft Amendment, NPWS, PO Box 552, KATOOMBA NSW 2780; or
- the web using the online form on the OEH 'Have your say' website.

Your comments on the draft amendment may include 'personal information'. OEH must comply with the NSW *Privacy and Personal Information Protection Act 1998* which regulates the collection, storage, quality, use and disclosure of personal information. For details see OEH and your privacy. Information that in some way identifies you may be gathered when you use our website or send us an email.

PROTECTION OF THE ENVIRONMENT OPERATIONS (WASTE) REGULATION 2014

Notice of Exemption from Clause 79:

Reporting on transportation of asbestos waste solely within New South Wales

I, Stephen Beaman, Executive Director Waste and Resource Recovery, Environment Protection Authority, grant an exemption to any transporter or recipient of a load of asbestos waste from clause 79 of the *Protection of the Environment Operations (Waste) Regulation 2014* in relation to asbestos contaminated soil.

This exemption only applies to:

- excavated soil contaminated with asbestos waste; and
- soil contaminated with asbestos waste prior to excavation.

In this Exemption:

Asbestos contaminated soil means soil that is contaminated with asbestos waste and that consists predominantly of soil.

This exemption is granted under clauses 79(7) and 91 of the *Protection of the Environment Operations (Waste) Regulation 2014.* Words and expression used in this exemption have the same meaning as they have in the *Protection of the Environment Operations Act 1997* and the *Protection of the Environment Operations (Waste) Regulation 2014.*

This exemption has effect on and from the date that it is published in the Government Gazette to 30 September 2017 inclusive.

Stephen Beaman Executive Director, Waste and Resource Recovery ENVIRONMENT PROTECTION AUTHORITY

Roads and Maritime Notices

MARINE SAFETY ACT 1998

MARINE NOTICE

Section 12(2)

REGULATION OF VESSELS – EXCLUSION ZONE

Location

Brisbane Water, Koolewong – adjacent to Koolewong Marina and extending for a 300m radius east of the marina boundary.

Duration

8:30pm to 9:00pm Saturday 25 February 2017.

Detail

The Koolewong Marina grand opening fireworks display will be conducted on the waters of Brisbane Water as described above. The area directly around the fireworks barges may be dangerous and hazardous while fireworks are being launched.

An **EXCLUSION ZONE** is specified at the location described above for the duration of the event. Vessel operators must keep a proper lookout and should exercise caution when navigating near the exclusion zone.

Unauthorised vessels and persons are strictly prohibited from entering the exclusion zone, which will be patrolled by control vessels.

Penalties may apply (section 12(5) – Marine Safety Act 1998)

For full details visit the Roads and Maritime Services website - www.rms.nsw.gov.au/maritime

Marine Notice: SY1709

Date: 8 February 2017

Shayne Wilde Delegate

MARINE SAFETY ACT 1998

MARINE NOTICE

Section 12(2)

REGULATION OF VESSELS – EXCLUSION ZONE

Location

Richmond River – Between the areas of the Coraki Boat ramp downstream rounding near the locality of the Woodburn NSW, within an area bounded by:

- The Coraki Boatramp at the confluence of the Richmond and Wilson's River, then
- Downstream a distance of approximately twenty kilometres,
- The event rounding at a buoyed area approximately one kilometre upstream of the Woodburn Bridge.

Duration

12.00am to 4.00pm Saturday 4 March 2017, and

8.00am to 1.00pm on Sunday 5 March 2017

Detail

Competitive water ski racing will be conducted on the waters of the upper reaches of the Richmond River-Coraki – as specified above – involving the use of high speed power vessels which will be active in the area on both days during the above times.

There will also be support vessels on the water to manage the event. Competing vessels with skiers will race at high speed which will present a significant potential hazard to other waterway users.

An **EXCLUSION ZONE** for the course is specified during the event, which will be marked by buoys at the location specified above.

Unauthorised vessels and persons are strictly prohibited from entering the exclusion zone which will also be patrolled by Roads and Maritime and Police patrol vessels.

All vessel operators and persons using the waters of Richmond River, Coraki should keep a proper lookout, keep well clear of competing and support vessels, and exercise extreme caution.

Transit lane

Provision may be made (where necessary) for a patrol vessel to authorise local vessel traffic to pass safely through the course via a 'transit lane'. Pursuant to section 12(3) of the Act, vessels using the transit lane must do so at a speed not exceeding 4 knots, must produce minimal wash, and must comply with any direction given.

Penalties may apply (section 12(5) – Marine Safety Act 1998)

For full details visit the Roads and Maritime Services website - www.rms.nsw.gov.au/maritime

Marine Notice: NH1717

Date: 15 February 2017

Acting Principal Manager North (Boating Operations) Rodney McDonagh Delegate

MARINE SAFETY ACT 1998

MARINE NOTICE

Section 12(2)

REGULATION OF VESSELS – EXCLUSION ZONE

Location

Murray and Darling Rivers – in between the townships of Mildura (Victoria) and Wentworth (NSW) at the following locations:

- 7.30am to 2pm Saturday 4 March 2017 the Murray River between the 884km river marker (downstream of the Mildura Lock) downstream to the Wentworth Weir, and junction of the Murray and Darling Rivers, and upstream on the Darling River to the 4km river marker.
- 2pm to 7pm Saturday 4 March 2017 on the Murray River between the 856km river marker (1km upstream of the Coomealla boat ramp) downstream to the Wentworth Weir, and junction of the Murray and Darling Rivers, and upstream on the Darling River to the 4km river marker
- 7.30am to 7pm Sunday 5 March 2017 the Murray River between the 884km river marker (downstream of the Mildura Lock) downstream to the Wentworth Weir, and junction of the Murray and Darling Rivers, and upstream on the Darling River to the 4km river marker.

Duration

7.30am to 7pm Saturday 4 and Sunday 5 March 2017.

Detail

Competitive ski racing will be conducted on the waters of the Murray and Darling Rivers involving the use of high speed power vessels which will be active in the area on both days during the above times. There will also be support vessels present to manage the event, persons being towed at speed using tow-lines, and persons in the water from time to time – presenting a significant potential hazard to other waterway users.

An **EXCLUSION ZONE** is specified during the event between the times specified above and comprising the entirety of the Murray and Darling Rivers as detailed above.

No unauthorised vessels (i.e. vessels that are not already lawfully moored in the Zone) may enter the zone between the specified times. The Zone will be marked by the presence of official patrol and control vessels.

In addition, pursuant to section 12(3) of the *Marine Safety Act 1998*, for the duration of the event, **SPECIAL RESTRICTIONS** are imposed on vessels that are lawfully moored within the Zone as follows:

- Vessels lawfully moored within the Zone must remain at their moorings and MUST NOT be operated during the event.
- All houseboats are required to be moored in a safe location well away from river bends and corners. Failure to do this will delay the race.

Occupants of moored vessels are strongly urged to vacate their vessels during the event, and if they wish to view the race, to do so from shore.

Due to high speeds involved in the event, Roads and Maritime urges all spectators to exercise extreme caution when near the area. Be aware of approaching race vessels and exit route in case of an emergency.

Penalties may apply (section 12(5) – Marine Safety Act 1998)

For full details visit the Roads and Maritime Services website - www.rms.nsw.gov.au/maritime

Marine Notice: SO1724

Date: 14 February 2017

Mike Hammond Principal Manager South, Boating Operations Delegate

MARINE SAFETY ACT 1998

MARINE NOTICE

Section 12(2)

REGULATION OF VESSELS – EXCLUSION ZONE

Location

Murray River – near the township of Moama and between the Torrumbarry Weir (Lock 26) and 525 metres upstream of the 1662km river marker.

Duration

6am to 6pm Saturday 29 April 2017.

Detail

Competitive ski racing will be conducted on the waters of the Murray River involving the use of high speed power vessels which will be active in the area on both days during the above times. There will also be support vessels present to manage the event, persons being towed at speed using tow-lines, and persons in the water from time to time – presenting a significant potential hazard to other waterway users.

An **EXCLUSION ZONE** is specified during the event between the times specified above and comprising the entirety of the River between the Torrumbarry Weir (Lock 26) and 525 metres upstream of the 1662km river marker.

No unauthorised vessels (i.e. vessels that are not already lawfully moored in the Zone) may enter the zone between the specified times. The Zone will be marked by the presence of official patrol and control vessels.

In addition, pursuant to section 12(3) of the *Marine Safety Act 1998*, for the duration of the event, **SPECIAL RESTRICTIONS** are imposed on vessels that are lawfully moored within the exclusion zone as follows:

- Vessels lawfully moored within the area must remain at their moorings and MUST NOT be operated during the event.
- All houseboats are required to be moored parallel to the river bank, in a safe location well away from river bends and corners. Failure to do this will delay the race.

Occupants of moored vessels are strongly urged to vacate their vessels during the event, and if they wish to view the race, to do so from shore.

Due to high speeds involved in the event, Roads and Maritime urges all spectators to exercise extreme caution when near the area. Be aware of approaching race vessels and exit route in case of an emergency.

Penalties may apply (section 12(5) – Marine Safety Act 1998)

For full details visit the Roads and Maritime Services website - www.rms.nsw.gov.au/maritime

Marine Notice: SO1711

Date: 14 February 2017

Mike Hammond Principal Manager South, Boating Operations Delegate

ROADS ACT 1993

LAND ACQUISITION (JUST TERMS COMPENSATION) ACT 1991

Notice of Compulsory Acquisition of Land at Orchard Hills in the Penrith City Council Area

Roads and Maritime Services by its delegate declares, with the approval of His Excellency the Governor, that the land described in the schedule below is acquired by compulsory process under the provisions of the *Land Acquisition (Just Terms Compensation) Act 1991* for the purposes of the *Roads Act 1993*.

K DURIE

Manager, Compulsory Acquisition & Road Dedication Roads and Maritime Services

Schedule

All that piece or parcel of land situated in the Penrith City Council area, Parish of Claremont and County of Cumberland, shown as Lot 124 Deposited Plan 1224905, being part of the land in Certificate of Title 5/540425.

The land is said to be in the possession of Alexandra Moshonis.

(RMS Papers: SF2016/137519; RO SF2016/021305)

ROADS ACT 1993

Notice of Dedication of Land as Public Road at Wee Waa in the Narrabri Shire Council Area

Roads and Maritime Services, by its delegate, dedicates the land described in the schedule below as public road under section 10 of the *Roads Act 1993*.

K DURIE

Manager, Compulsory Acquisition & Road Dedication Roads and Maritime Services

Schedule

All those pieces or parcels of land situated in the Narrabri Shire Council area, Parishes of Wee Waa and Tulladunna and Counties of White and Jamison, shown as Lots 4, 5 and 6 Deposited Plan 1186478.

(RMS Papers: SF2017/029880; RO SF2012/003597)

ROADS ACT 1993

Order – Sections 46, 49, 54 and 257

The order published in Government Gazette No 120 of 23 December 2016 on pages 3789 and 3790, under the heading "Dedication of Land as Public Road and Declaration as a Controlled Access Road of part of the Hume Highway at Tarcutta" is corrected by making the following alterations:

In Schedule 2 delete the line:

"Lot 237 Deposited Plan 757225; and"

and substitute in lieu thereof:

"Lot 237 Deposited Plan 757255; and".

K DURIE Manager, Compulsory Acquisition & Road Dedication Roads and Maritime Services

(RMS Papers: SF2016/257410; 2/468.1103)

ROADS ACT 1993

Notice of Dedication of Land as Public Road at Merriwa in the Upper Hunter Shire Council Area

Roads and Maritime Services, by its delegate, dedicates the land described in the schedule below as public road under section 10 of the *Roads Act 1993*.

K DURIE

Manager, Compulsory Acquisition & Road Dedication Roads and Maritime Services

Schedule

All that piece or parcel of land situated in the Upper Hunter Shire Council area, Parish of Merriwa and County of Brisbane, shown as Lot 701 Deposited Plan 1217692.

(RMS Papers: SF2017/030097; RO SF2015/014732)

ROADS ACT 1993

Notice of Dedication of Land as Public Road at Erina in the Central Coast Council Area

Roads and Maritime Services, by its delegate, dedicates the land described in the schedule below as public road under section 10 of the *Roads Act 1993*.

K DURIE

Manager, Compulsory Acquisition & Road Dedication Roads and Maritime Services

Schedule

All that piece or parcel of land situated in the Central Coast Council area, Parish of Kincumber and County of Northumberland, shown as Lot 2 Deposited Plan 1220856.

(RMS Papers: SF2017/032312; RO SF2014/078021)

ROADS ACT 1993

Notice of Dedication of Land as Public Road at Old Junee in the Junee Shire Council Area

Roads and Maritime Services, by its delegate, dedicates the land described in the schedule below as public road under section 10 of the *Roads Act 1993*.

K DURIE Manager, Compulsory Acquisition & Road Dedication Roads and Maritime Services

Schedule

All those pieces or parcels of land situated in the Junee Shire Council area, Parish of Junee and County of Clarendon, shown as Lots 4, 5 and 6 Deposited Plan 1219268.

(RMS Papers: SF2017/032450; RO SF2015/082733)

Mining and Petroleum Notices

NOTICE is given that the following applications have been received:

EXPLORATION LICENCE APPLICATIONS

(T16-1183)

No. 5423, QUONDONG MINERALS PTY LTD (ACN 147 063 698), area of 5 units, for Group 1 and Group 2, dated 22 December, 2016. (Broken Hill Mining Division).

(T16-1184)

No. 5424, QUONDONG MINERALS PTY LTD (ACN 147 063 698), area of 12 units, for Group 1 and Group 2, dated 22 December, 2016. (Broken Hill Mining Division).

(T17-1034)

No. 5448, GOLD AND COPPER RESOURCES PTY LIMITED (ACN 124 534 863), area of 5 units, for Group 1, dated 14 February, 2017. (Orange Mining Division).

MINING (MINERAL OWNER) LEASE APPLICATION

(T17-1033)

No. 27, THE AUSTRAL BRICK CO PTY LTD (ACN 000 005 550), area of about 88.4 hectares, to mine for clay/shale, kaolin and structural clay, dated 7 February, 2017. (Sydney Mining Division).

The Honourable Donald Harwin MLC Minister for Resources

NOTICE is given that the following applications have been granted:

EXPLORATION LICENCE APPLICATIONS

(T15-1043)

No. 5173, now Exploration Licence No. 8510, ILUKA RESOURCES LIMITED (ACN 008 675 018), County of Kilfera, Map Sheet (7629, 7630), area of 42 units, for Group 10, dated 8 February, 2017, for a term until 8 February, 2019.

(T15-1056)

No. 5185, now Exploration Licence No. 8511, MARBLE CRAFT & GRANITE SUPPLIES PTY LTD (ACN 167 536 414), County of Ashburnham, Map Sheet (8531), area of 6 units, for Group 2, dated 8 February, 2017, for a term until 8 February, 2020.

(T16-1098)

No. 5339, now Exploration Licence No. 8507, PTR RESOURCES PTY LTD (ACN 153 851 702), Counties of Buller and Drake, Map Sheet (9340), area of 58 units, for Group 1, dated 6 February, 2017, for a term until 6 February, 2019.

(T16-1113)

No. 5354, now Exploration Licence No. 8506, KNOX MINERALS PTY LTD (ACN 601 502 087), Counties of King and Monteagle, Map Sheet (8629), area of 44 units, for Group 1, dated 6 February, 2017, for a term until 6 February, 2022.

The Honourable Donald Harwin MLC Minister for Resources

NOTICE is given that the following application has been withdrawn:

EXPLORATION LICENCE APPLICATION

(T17-1019)

No. 5434, BACCHUS RESOURCES PTY LTD (ACN 606340872), County of Ashburnham, Map Sheet (8531). Withdrawal took effect on 9 February, 2017.

The Honourable Donald Harwin MLC Minister for Resources NOTICE is given that the following applications for renewal have been received:

(V17-1246)

Exploration Licence No. 7452, RICHARD ARNOLD AND JANICE KAYE ARNOLD, area of 1 units. Application for renewal received 6 February, 2017.

(V17-1397)

Exploration Licence No. 7901, ZEOLITE AUSTRALIA PTY LIMITED (ACN 000 038 497), area of 3 units. Application for renewal received 13 February, 2017.

The Honourable Donald Harwin MLC Minister for Resources

RENEWAL OF CERTAIN AUTHORITIES

Notice is given that the following authorities have been renewed:

(Z11-5127)

Exploration Licence No. 5138, CENTENNIAL NEWSTAN PTY LIMITED (ACN 101 508 865), County of Northumberland, Map Sheet (9231, 9232), area of 1793 hectares, for a further term until 10 October, 2021. Renewal effective on and from 2 February, 2017.

(Z12-4873)

Exploration Licence No. 6001, PEREGRINE MINERAL SANDS PTY LTD (ACN 009 307 591), Counties of Caira and Taila, Map Sheet (7528, 7529), area of 62 units, for a further term until 30 September, 2018. Renewal effective on and from 8 February, 2017.

(Z16-1167)

Exploration Licence No. 6098, OMYA AUSTRALIA PTY LIMITED (ACN 001 682 533), County of Bathurst, Map Sheet (8830), area of 4 units, for a further term until 10 July, 2021. Renewal effective on and from 6 February, 2017.

(Z13-3188)

Exploration Licence No. 6126, TRITTON RESOURCES PTY LTD (ACN 100 095 494), Counties of Canbelego and Cowper, Map Sheet (8235, 8236), area of 270 units, for a further term until 14 September, 2021. Renewal effective on and from 7 February, 2017.

(Z16-1679)

Exploration Licence No. 6302, MANUKA RESOURCES LTD (ACN 611 963 225), Counties of Mouramba and Robinson, Map Sheet (8033, 8034), area of 96 units, for a further term until 23 September, 2021. Renewal effective on and from 8 February, 2017.

(Z05-0177)

Exploration Licence No. 6437, TRIAKO RESOURCES PTY LTD (ACN 008 498 119) AND MORNING STAR GOLD NL (ACN 003 312 721), County of Cunningham, Map Sheet (8332), area of 4 units, for a further term until 30 June, 2018. Renewal effective on and from 31 January, 2017.

(Z14-3350)

Exploration Licence No. 6479, ROCKWELL RESOURCES PTY LIMITED (ACN 107 798 998), County of Yungnulgra, Map Sheet (7436), area of 6 units, for a further term until 18 November, 2019. Renewal effective on and from 1 February, 2017.

(Z15-1865)

Exploration Licence No. 6604, CURLEWIS COAL & COKE PTY LIMITED (ACN 113 968 737), County of Pottinger, Map Sheet (8935), area of 1756 hectares, for a further term until 28 July, 2019. Renewal effective on and from 3 February, 2017.

(Z16-1667)

Exploration Licence No. 6638, CRISTAL MINING AUSTRALIA LIMITED (ACN 009 247 858), County of Caira, Map Sheet (7528, 7529, 7628), area of 35 units, for a further term until 24 September, 2018. Renewal effective on and from 7 February, 2017.

(T09-0109)

Exploration Licence No. 7438, OXLEY EXPLORATION PTY LTD (ACN 137 511 141), County of Flinders, Map Sheet (8233, 8234), area of 121 units, for a further term until 22 December, 2019. Renewal effective on and from 7 February, 2017.

(T09-0262)

Exploration Licence No. 7562, ANTHONY CLAUDE BERGER, Counties of Arrawatta and Gough, Map Sheet (9138), area of 5 units, for a further term until 4 June, 2018. Renewal effective on and from 6 February, 2017.

(T10-0290)

Exploration Licence No. 7756, NEO RESOURCES LIMITED (ACN 007 708 429), County of Wellington, Map Sheet (8832), area of 1 units, for a further term until 31 May, 2018. Renewal effective on and from 30 January, 2017.

(T11-0297)

Exploration Licence No. 7968, ARGENT (KEMPFIELD) PTY LTD (ACN 155 759 550), County of Georgiana, Map Sheet (8730), area of 4 units, for a further term until 25 September, 2019. Renewal effective on and from 8 February, 2017.

(T13-1068)

Exploration Licence No. 8170, ALKANE RESOURCES LTD (ACN 000 689 216), County of Bathurst, Map Sheet (8730), area of 8 units, for a further term until 1 October, 2022. Renewal effective on and from 8 February, 2017.

(Z16-1781)

Exploration Licence No. 8188, CENTENNIAL SPRINGVALE PTY LIMITED (ACN 052 096 812) AND SPRINGVALE SK KORES PTY LIMITED (ACN 051 015 402), County of Cook, Map Sheet (8931), area of 835.6 hectares, for a further term until 16 October, 2019. Renewal effective on and from 2 February, 2017.

(T14-1077)

Exploration Licence No. 8305, ANGLO AMERICAN EXPLORATION (AUSTRALIA) PTY LTD (ACN 006 195 982), Counties of Georgiana and Westmoreland, Map Sheet (8830), area of 20 units, for a further term until 24 September, 2022. Renewal effective on and from 7 February, 2017.

(T14-1085)

Exploration Licence No. 8306, ANGLO AMERICAN EXPLORATION (AUSTRALIA) PTY LTD (ACN 006 195 982), Counties of Georgiana and Westmoreland, Map Sheet (8830), area of 31 units, for a further term until 24 September, 2022. Renewal effective on and from 8 February, 2017.

(T14-1111)

Exploration Licence No. 8307, PEEL (CSP) PTY LTD (ACN 600550141), County of Mouramba, Map Sheet (8133), area of 49 units, for a further term until 8 October, 2019. Renewal effective on and from 8 February, 2017.

(Z15-0888)

Mining Lease No. 1394 (Act 1992), SIBELCO LIME (NSW) PTY LTD (ACN 004 776 989), Map Sheet (), area of 75.01 hectares, for a further term until 4 June, 2038. Renewal effective on and from 4 June, 2017.

The Honourable Donald Harwin MLC Minister for Resources

Notice is given that the following applications have been received:

REQUEST FOR TRANSFER OF AN AUTHORITY

(V17-1036)

Exploration Licence No. 5238, GOLDEN CROSS OPERATIONS PTY LTD (ACN 050 212 827) to DEEP ORE DISCOVERY PTY LTD (ACN 162 375 466).

County of Ashburnham, area of 16 units.

Application for transfer was received on 01 February 2017.

The Honourable Donald Harwin MLC Minister for Resources

Primary Industries Notices

Plant Diseases (Tomato Potato Psyllid) Order 2017

under the

Plant Diseases Act 1924

I, SATENDRA KUMAR, Director Plant Biosecurity and Product Integrity and Chief Plant Protection Officer, with the delegated authority of the Minister for Primary Industries in pursuance of section 3A of the *Plant Diseases Act 1924* ("the Act"), and in pursuance of section 4 and 3(2)(a) of the Act, being of the opinion that the importation, introduction or bringing of certain plant and other things into New South Wales is likely to introduce the pest tomato potato psyllid (*Bactericera cockerelli*) into New South Wales, make the following Order regulating the importation, introduction or bringing of certain plant and other things into New South Wales.

Dated this 10th day of February 2017

SATENDRA KUMAR, Director Plant Biosecurity and Product Integrity and Chief Plant Protection Officer Department of Primary Industries (an office within the Department of Industry, Skills and Regional Development)

Plant Diseases (Tomato Potato Psyllid) Order 2017

under the

Plant Diseases Act 1924

1 Name of Order

This Order is the Plant Diseases (Tomato Potato Psyllid) Order 2017.

2 Commencement

This Order commences on the date it is published on the Department's internet website.

3 Definitions

In this Order:

APVMA means the Australian Pesticides and Veterinary Medicines Authority.

Convolvulaceae host plant material means any plant or part of a plant (including fruit and vegetables) belonging to the Convolvulaceae family.

host plant material means Convolvulaceae host plant material and Solanaceae host plant material.

Plant Health Certificate means a document (known as a Plant Health Certificate) issued by:

- (a) an inspector or a person authorised under section 11(3) of the Act; or
- (b) a person authorised to issue such a certificate under a law of another State or Territory that relates to plant biosecurity.

planting media means soil or growing media that has contained host plant material and is from a State or Territory in which tomato potato psyllid has been detected or is suspected to be present.

secure conditions means one of the following:

- (a) unvented packages; or
- (b) vented packages with the vents secured with gauze or mesh with a maximum aperture of 1.0mm; or
- (c) fully enclosed under tarpaulins, hessian, shade cloth, mesh or other covering which provides a maximum aperture of 1.0mm; or
- (d) fully enclosed or screened buildings, rooms, vehicles or other facilities free from gaps or other entry points greater than 1.0mm.

Solanaceae host plant material means any plant or part of a plant (including fruit and vegetables) belonging to the Solanaceae family.

the Act means the Plant Diseases Act 1924.

tomato potato psyllid means the pest Bactericera cockerelli.

used agricultural machinery means any machinery or equipment that has been used in the growing, handling, harvesting or processing of host plant material in a State or Territory in which tomato potato psyllid has been detected or is suspected to be present.

used packaging means any covering or packaging that has contained host plant material grown in a State or Territory in which tomato potato psyllid has been detected or is suspected to be present.

Note: *covering or package, fruit, inspector, pest, plant* and *vegetable* have the same meaning as in the Act.

4 Prohibition on the introduction of tomato potato psyllid

Pursuant to section 4(1) of the Act, the importation, introduction or bringing of these things into New South Wales is prohibited:

- (a) tomato potato psyllid;
- (b) any thing that is infested with tomato potato psyllid; and
- (c) any Solanaceae host plant material grown in a State or Territory in which tomato potato psyllid has been detected or is suspected to be present.

5 Regulation of the movement of Convolvulaceae host plant material

Pursuant to section 4(1) of the Act, Convolvulaceae host plant material must not be imported, introduced or brought into New South Wales unless:

- (a) the Convolvulaceae host plant material was grown in a State or Territory in which tomato potato psyllid has not been detected and is not suspected to be present; or
- (b) the Convolvulaceae host plant material is accompanied by a Plant Health Certificate certifying that the Convolvulaceae host plant material has been:
 - (i) treated with an APVMA approved insecticide for the control of psyllids in accordance with all label and APVMA permit directions for the control of psyllids;
 (ii) inspected and no tomete potete psyllid has been detected; and
 - (ii) inspected and no tomato potato psyllid has been detected; and
 - (iii)placed in secure conditions before it is dispatched from the property on which it was grown and it remains in secure conditions until it arrives in New South Wales; or

- (c) the Convolvulaceae host plant material is a vegetable and is accompanied by a Plant Health Certificate certifying that the Convolvulaceae host plant material which is a vegetable has been:
 - (i) brushed and washed free of soil whilst traversing on rollers using water and mechanical brushes or high pressure jets; and
 - (ii) inspected and no tomato potato psyllid has been detected.

6 Regulation of the movement of used agricultural machinery or used packaging

Pursuant to section 4(1) of the Act, used agricultural machinery or used packaging must not be imported, introduced or brought into New South Wales unless it is accompanied by a Plant Health Certificate certifying that:

- (a) the used agricultural machinery or used packaging has been thoroughly cleaned and is free from all planting media, organic material and tomato potato psyllids; and
- (b) the used agricultural machinery has been washed with high pressure hot water heated to a temperature of at least 70°C.

7 Regulation of the movement of planting media

Pursuant to section 4(1) of the Act, planting media must not be imported, introduced or brought into New South Wales unless the planting media is accompanied by a Plant Health Certificate certifying that it has been treated with an APVMA approved insecticide for the control of psyllids in accordance with all label and APVMA permit directions for the control of psyllids.

Crown Lands Notices

1300 886 235 www.crownland.nsw.gov.au

DUBBO OFFICE

REVOCATION OF RESERVATION OF CROWN LAND

Pursuant to section 90 of the *Crown Lands Act 1989*, the reservation of Crown land specified in Column 1 of the Schedule hereunder is revoked to the extent specified opposite thereto in Column 2 of the Schedule.

The Hon PAUL TOOLE, MP Minister for Lands and Forests

SCHEDULE

COLUMN 1	COLUMN 2
Land District: Dubbo Local Government Area: Dubbo Regional Locality: Dubbo	The whole being Lot 3 DP No 1128529 Parish Dubbo County Lincoln
Reserve No. 24309 Public Purpose: Public Buildings Notified: 27 June 1896	
File Reference: PMIN14/188	

NOTICE OF PURPOSE OTHER THAN THE DECLARED PURPOSE PURSUANT TO SECTION 34A(2)(b) OF THE CROWN LANDS ACT 1989

Pursuant to section 34A(2)(b) of the *Crown Lands Act 1989*, the Crown reserve(s) specified in Column 2 of the Schedule is to be used or occupied under a relevant interest granted for the purpose(s) specified in Column 1 of the Schedule where such use or occupation is other than the declared purpose of the reserve

The Hon Paul Toole, MP Minister for Lands and Forestry

SCHEDULE

COLUMN 1	COLUMN 2
GRAZING; PUMP SITE	Reserve No. 22152
	Public Purpose: From Sale Generally
	Notified: 9 March 1895
	File Reference: 16/06651

GOULBURN OFFICE

NOTICE OF PURPOSE OTHER THAN THE DECLARED PURPOSE PURSUANT TO SECTION 34A(2)(b) OF THE CROWN LANDS ACT 1989

Pursuant to section 34A(2)(b) of the *Crown Lands Act 1989*, the Crown reserve(s) specified in Column 2 of the Schedule is to be used or occupied under a relevant interest granted for the purpose(s) specified in Column 1 of the Schedule where such use or occupation is other than the declared purpose of the reserve

The Hon Paul Toole, MP Minister for Lands and Forestry

SCHEDULE

COLUMN 1	COLUMN 2
ENVIRONMENTAL PROTECTION	Reserve No. 18744
	Public Purpose: Trigonometrical Purposes
	Notified: 7 October 1893
	File Reference: 16/10089

SCHEDULE

COLUMN 1	COLUMN 2
GRAZING; PUMP SITE	Reserve No. 130002
	Public Purpose: Future Public Requirements
	Notified: 26 September 1986
	File Reference: 13/13513
	Reserve No. 750012
	Public Purpose: Future Public Requirements
	Notified: 29 June 2007
	File Reference: 13/13513

GRAFTON OFFICE

NOTIFICATION OF CLOSING OF A ROAD

In pursuance of the provisions of the *Roads Act 1993*, the road hereunder described is closed and the lands comprised therein cease to be public road and the rights of passage and access that previously existed in relation to the road is extinguished. Upon closing, title to the land, comprising the former public road, vests in the body specified in the Schedule hereunder.

The Hon Paul Toole, MP Minister for Lands and Forestry

DESCRIPTION

Parishes – Ryanda, Mackenzie; Counties – Clarke, Hardinge Land District – Armidale; LGA – Armidale Regional

Road Closed: Lots 2-3 DP 1224910

File No: 16/00732

SCHEDULE

On closing, the land within Lots 2-3 DP 1224910 remains vested in the State of New South Wales as Crown land.

NOTIFICATION OF CLOSING OF A ROAD

In pursuance of the provisions of the *Roads Act 1993*, the road hereunder described is closed and the lands comprised therein cease to be public road and the rights of passage and access that previously existed in relation to the road is extinguished. Upon closing, title to the land, comprising the former public road, vests in the body specified in the Schedule hereunder.

The Hon Paul Toole, MP Minister for Lands and Forestry

DESCRIPTION

Parish – Mackenzie; County – Hardinge

Land District – Inverell; LGA – Armidale Regional

Road Closed: Lot 3 DP 1224909 File No: 16/00733

SCHEDULE

On closing, the land within Lot 3 DP 1224909 remains vested in the State of New South Wales as Crown land.

In pursuance of the provisions of the *Roads Act 1993*, the road hereunder described is closed and the lands comprised therein cease to be public road and the rights of passage and access that previously existed in relation to the road is extinguished. Upon closing, title to the land, comprising the former public road, vests in the body specified in the Schedule hereunder.

The Hon Paul Toole, MP Minister for Lands and Forestry

DESCRIPTION

Parish – Wentworth; County – Sandon Land District – Armidale; LGA – Armidale Regional

Road Closed: Lot 1 DP 1225140

File No: 16/05695

SCHEDULE

On closing, the land within Lot 1 DP 1225140 remains vested in the State of New South Wales as Crown land.

NOTIFICATION OF CLOSING OF A ROAD

In pursuance of the provisions of the *Roads Act 1993*, the road hereunder described is closed and the lands comprised therein cease to be public road and the rights of passage and access that previously existed in relation to the road is extinguished. Upon closing, title to the land, comprising the former public road, vests in the body specified in the Schedule hereunder.

The Hon Paul Toole, MP Minister for Lands and Forestry

DESCRIPTION

Parish – Congou; County – Bland

Land District – Cootamundra; LGA – Cootamundra-Gundagai Regional

Road Closed: Lot 1 DP 1226662

File No: 15/03806

SCHEDULE

On closing, the land within Lot 1 DP 1226662 remains vested in the State of New South Wales as Crown land.

NOTIFICATION OF CLOSING OF A ROAD

In pursuance of the provisions of the *Roads Act 1993*, the road hereunder described is closed and the lands comprised therein cease to be public road and the rights of passage and access that previously existed in relation to the road is extinguished. Upon closing, title to the land, comprising the former public road, vests in the body specified in the Schedule hereunder.

The Hon Paul Toole, MP Minister for Lands and Forestry

DESCRIPTION

Parish – Adams; County – Stapylton

Land District – Moree; LGA – Moree Plains

Road Closed: Lot 3 DP 1217451 File No: 15/09248

SCHEDULE

On closing, the land within Lot 3 DP 1217451 remains vested in the State of New South Wales as Crown land.

In pursuance of the provisions of the *Roads Act 1993*, the road hereunder described is closed and the lands comprised therein cease to be public road and the rights of passage and access that previously existed in relation to the road is extinguished. Upon closing, title to the land, comprising the former public road, vests in the body specified in the Schedule hereunder.

The Hon Paul Toole, MP Minister for Lands and Forestry

DESCRIPTION

Parish – Mandoe; County – Burnett Land District – Warialda; LGA – Gwydir

Road Closed: Lot 1 DP 1227901 File No: 16/05991

SCHEDULE

On closing, the land within Lot 1 DP 1227901 remains vested in the State of New South Wales as Crown land.

NOTIFICATION OF CLOSING OF A ROAD

In pursuance of the provisions of the *Roads Act 1993*, the road hereunder described is closed and the lands comprised therein cease to be public road and the rights of passage and access that previously existed in relation to the road is extinguished. Upon closing, title to the land, comprising the former public road, vests in the body specified in the Schedule hereunder.

The Hon Paul Toole, MP Minister for Lands and Forestry

DESCRIPTION

Parish – Billinudgel; County – Rous Land District – Murwillumbah; LGA – Byron

Road Closed: Lot 1 DP 1223930 File No: 16/02696

SCHEDULE

On closing, the land within Lot 1 DP 1223930 remains vested in the State of New South Wales as Crown land.

NOTIFICATION OF CLOSING OF A ROAD

In pursuance of the provisions of the *Roads Act 1993*, the road hereunder described is closed and the lands comprised therein cease to be public road and the rights of passage and access that previously existed in relation to the road is extinguished. Upon closing, title to the land, comprising the former public road, vests in the body specified in the Schedule hereunder.

The Hon Paul Toole, MP Minister for Lands and Forestry

DESCRIPTION

Parish – Piedmont; County – Murchison Land District – Bingara; LGA – Gwydir

Road Closed: Lot 2 DP 1227299 File No: 16/08036

SCHEDULE

On closing, the land within Lot 2 DP 1227299 remains vested in the State of New South Wales as Crown land.

In pursuance of the provisions of the *Roads Act 1993*, the road hereunder described is closed and the lands comprised therein cease to be public road and the rights of passage and access that previously existed in relation to the road is extinguished. Upon closing, title to the land, comprising the former public road, vests in the body specified in the Schedule hereunder.

The Hon Paul Toole, MP Minister for Lands and Forestry

DESCRIPTION

Parish – Vautier; County – Goulburn Land District – Albury; LGA – Greater Hume

Road Closed: Lots 1-2 DP 1226150

File No: 15/06491

SCHEDULE

On closing, the land within Lots 1 DP 1226150 remains vested in the State of New South Wales as Crown land.

On closing, that part of the land within Lot 2 DP1226150 which was formerly Council road becomes vested in the State of New South Wales as Crown Land. On closing, the land within Lot 2 DP1226150 remains vested in the State of New South Wales as Crown land.

Council's reference: MO:jl

NOTIFICATION OF CLOSING OF A ROAD

In pursuance of the provisions of the *Roads Act 1993*, the road hereunder described is closed and the lands comprised therein cease to be public road and the rights of passage and access that previously existed in relation to the road is extinguished. Upon closing, title to the land, comprising the former public road, vests in the body specified in the Schedule hereunder.

The Hon Paul Toole, MP Minister for Lands and Forestry

DESCRIPTION

Parishes – Mundowey, Lowry, Fleming; County – Darling

Land District – Tamworth; LGA – Tamworth Regional

Road Closed: Lots 1-2 DP 1225150, Lot 3 DP 1225151

File No: 14/01634

SCHEDULE

On closing, the land within Lots 1-2 DP 1225150, Lot 3 DP 1225151 remains vested in the State of New South Wales as Crown land.

NOTIFICATION OF CLOSING OF A ROAD

In pursuance of the provisions of the *Roads Act 1993*, the road hereunder described is closed and the lands comprised therein cease to be public road and the rights of passage and access that previously existed in relation to the road is extinguished. Upon closing, title to the land, comprising the former public road, vests in the body specified in the Schedule hereunder.

The Hon Paul Toole, MP Minister for Lands and Forestry

DESCRIPTION

Parish – Hamilton; County – Gough

Land District – Glen Innes; LGA – Glen Innes Severn Shire

Road Closed: Lot 1 DP 1209585

File No: 15/01858

SCHEDULE

On closing, the land within Lot 1 DP 1209585 remains vested in the State of New South Wales as Crown land.

NOTIFICATION OF CLOSING OF A ROAD

In pursuance of the provisions of the *Roads Act 1993*, the road hereunder described is closed and the lands comprised therein cease to be public road and the rights of passage and access that previously existed in relation to the road is extinguished. Upon closing, title to the land, comprising the former public road, vests in the body specified in the Schedule hereunder.

The Hon Paul Toole, MP Minister for Lands and Forestry

DESCRIPTION

Parish – Billinudgel; County – Rous Land District – Murwillumbah; LGA – Byron

Road Closed: Lot 2 DP 1203836

File No: 08/4236

SCHEDULE

On closing, the land within Lot 2 DP 1203836 remains vested in the State of New South Wales as Crown land.

NOTIFICATION OF CLOSING OF A ROAD

In pursuance of the provisions of the *Roads Act 1993*, the road hereunder described is closed and the lands comprised therein cease to be public road and the rights of passage and access that previously existed in relation to the road is extinguished. Upon closing, title to the land, comprising the former public road, vests in the body specified in the Schedule hereunder.

The Hon Paul Toole, MP Minister for Lands and Forestry

DESCRIPTION

Parish – Coff; County – Fitzroy

Land District – Bellingen; LGA – Coffs Harbour

Road Closed: Lot 1 DP 1225191 File No: 16/05016

SCHEDULE

On closing, the land within Lot 1 DP 1225191 remains vested in the State of New South Wales as Crown land.

NOTIFICATION OF CLOSING OF A ROAD

In pursuance of the provisions of the *Roads Act 1993*, the road hereunder described is closed and the lands comprised therein cease to be public road and the rights of passage and access that previously existed in relation to the road is extinguished. Upon closing, title to the land, comprising the former public road, vests in the body specified in the Schedule hereunder.

The Hon Paul Toole, MP Minister for Lands and Forestry

DESCRIPTION

Parish – Kimo; County – Clarendon

Land District – Gundagai; LGA – Cootamundra – Gundagai Regional

Road Closed: Lot 3 DP 1223272

File No: 15/03828

SCHEDULE

On closing, the land within Lot 3 DP 1223272 remains vested in the State of New South Wales as Crown land.

NOTIFICATION OF CLOSING OF A ROAD

In pursuance of the provisions of the *Roads Act 1993*, the road hereunder described is closed and the lands comprised therein cease to be public road and the rights of passage and access that previously existed in relation to the road is extinguished. Upon closing, title to the land, comprising the former public road, vests in the body specified in the Schedule hereunder.

The Hon Paul Toole, MP Minister for Lands and Forestry

DESCRIPTION

Parish – Willala; County – Pottinger Land District – Gunnedah; LGA – Narrabri

Road Closed: Lot 1 DP 1220403 File No: 16/01210

SCHEDULE

On closing, the land within Lot 1 DP 1220403 remains vested in the State of New South Wales as Crown land.

NOTICE OF PURPOSE OTHER THAN THE DECLARED PURPOSE PURSUANT TO SECTION 34A(2)(b) OF THE CROWN LANDS ACT 1989

Pursuant to section 34A(2)(b) of the *Crown Lands Act 1989*, the Crown reserve(s) specified in Column 2 of the Schedule is to be used or occupied under a relevant interest granted for the purpose(s) specified in Column 1 of the Schedule where such use or occupation is other than the declared purpose of the reserve

The Hon Paul Toole, MP Minister for Lands and Forestry

SCHEDULE

COLUMN 1	COLUMN 2
GRAZING	Reserve No. 91618
	Public Purpose: Access
	Notified: 9 November 1979
	File Reference: 16/01624

SCHEDULE

COLUMN 1	COLUMN 2
PUMP AND PIPELINE; GRAZING	Reserve No. 95801
	Public Purpose: Access
	Notified: 12 February 1982
	File Reference: 17/00583
	Reserve No. 755554
	Public Purpose: Future Public Requirements
	Notified: 29 June 2007
	File Reference: 17/00583

GRIFFITH OFFICE

ESTABLISHMENT OF RESERVE TRUST

Pursuant to section 92(1) of the *Crown Lands Act 1989*, the reserve trust specified in Column 1 of the Schedule hereunder is established under the name stated in that Column and is appointed as trustee of the reserve specified opposite thereto in Column 2 of the Schedule.

The Hon Paul Toole, MP Minister for Lands and Forestry

SCHEDULE COLUMN 1 COLUMN 2 Rankin Springs Golf Club Reserve Trust Reserve No. 1038949 Public Purpose: Public Recreation Notified: This Day File Reference: GH89H730 File Reference: GH89H730

APPOINTMENT OF CORPORATION TO MANAGE RESERVE TRUST

Pursuant to section 95 of the *Crown Lands Act 1989*, the corporation specified in Column 1 of the Schedule hereunder is appointed to manage the affairs of the reserve trust specified opposite thereto in Column 2, which is trustee of the reserve referred to in Column 3 of the Schedule.

The Hon Paul Toole, MP Minister for Lands and Forestry

SCHEDULE

COLUMN 1	COLUMN 2	COLUMN 3
Rankin Springs Golf Club Inc	Rankin Springs Golf Club Reserve	
	Trust	Public Purpose: Public Recreation
For a term commencing the date of		Notified: This Day
this notice		File Reference: GH89H730

ADDITION TO RESERVED CROWN LAND

Pursuant to section 88 of the Crown Lands Act 1989, the Crown land specified in Column 1 of the Schedule hereunder is added to the reserved land specified opposite thereto in Column 2 of the Schedule.

The Hon Paul Toole, MP Minister for Lands and Forestry

SCHEDULE

COLUMN 1	COLUMN 2	
Land District: Mirrool	Reserve No. 159010	
Local Government Area: Griffith City Council	Public Purpose: Urban Services	
Locality: Griffith	Notified: 14 February 1992	
Lot 3927 DP No 1203708	Lot 7018 DP No 1124516	
Parish Jondaryan	Parish Jondaryan	
County Cooper	County Cooper	
Area: 2339m2	New Area: 2844m2	
File Reference: 17/00097		

ORDER – AUTHORISATION OF ADDITIONAL PURPOSE UNDER \$121A

Pursuant to section 121A of the *Crown Lands Act 1989*, I authorise by this Order, the purpose specified in Column 1 to be an additional purpose to the declared purpose of the reserves specified opposite thereto in Column 2 of the Schedule.

The Hon Paul Toole, MP Minister for Lands and Forestry

SCHEDULE

COLUMN 1	COLUMN 2
URBAN SERVICES	Reserve No. 86945
	Public Purpose: Generally
	Notified: 22 November 1968
	File Reference: 17/00097

APPOINTMENT OF RESERVE TRUST AS TRUSTEE OF A RESERVE

Pursuant to section 92(1) of the *Crown Lands Act 1989*, the reserve trust specified in Column 1 of the Schedule hereunder is appointed as trustee of the reserve specified opposite thereto in Column 2 of the Schedule.

The Hon Paul Toole, MP Minister for Lands and Forestry

SCHEDULE

COLUMN 1	COLUMN 2
Griffith City Council Crown Reserves (R1002930)	Reserve No. 86945
Trust	Public Purpose: Generally
	Notified: 22 November 1968
	File Reference: 17/00097

RESERVATION OF CROWN LAND

Pursuant to section 87 of the Crown Lands Act 1989, the Crown land specified in Column 1 of the schedule hereunder is reserved as specified opposite thereto in Column 2 of the Schedule.

The Hon Paul Toole, MP Minister for Lands and Forestry

SCHEDULE

COLUMN 1	COLUMN 2
Land District: Narrandera Local Government Area: Carrathool Shire Council Locality: Rankin Springs	Reserve No. 1038949 Public Purpose: Public Recreation
Lot PT 7310 DP No 1154028 Parish Conapaira County Cooper	
Area: About 23.6ha File Reference: GH89H730	

SCHEDULE

COLUMN 1	COLUMN 2
Land District: Narrandera	Reserve No. 1038951
Local Government Area: Murrumbidgee Council	Public Purpose: Heritage Purposes, Aboriginal Burial
Locality: Darlington Point	Ground
Lot 7309 DP No 1153883 Parish Waddi County Boyd	
Lot 1039 DP No 1204264	
Parish Waddi	
County Boyd	
Area: About 1098m2	
File Reference: 08/8996	

HAY OFFICE

NOTICE OF PURPOSE OTHER THAN THE DECLARED PURPOSE PURSUANT TO SECTION 34A(2)(B) OF THE CROWN LANDS ACT 1989

Pursuant to section 34A(2)(b) of the *Crown Lands Act 1989*, the Crown reserve(s) specified in Column 2 of the Schedule is to be used or occupied under a relevant interest granted for the purpose(s) specified in Column 1 of the Schedule where such use or occupation is other than the declared purpose of the reserve

The Hon Paul Toole, MP Minister for Lands and Forestry

SCHEDULE

COLUMN 1	COLUMN 2
GRAZING; DAM	Reserve No. 751144
	Public Purpose: Future Public Requirements
	Notified: 29 June 2007
	File Reference: 16/04708

MAITLAND OFFICE

ORDER – AUTHORISATION OF ADDITIONAL PURPOSE UNDER S121A

Pursuant to section 121A of the *Crown Lands Act 1989*, I authorise by this Order, the purpose specified in Column 1 to be an additional purpose to the declared purpose of the reserves specified opposite thereto in Column 2 of the Schedule.

The Hon Paul Toole, MP Minister for Lands and Forestry

SCHEDULE

COLUMN 1	COLUMN 2
HERITAGE PURPOSES; TOURIST FACILITIES	Reserve No. 20743
AND SERVICES; URBAN DEVELOPMENT	Public Purpose: Gaol, Lockup Site
	Notified: 12 May 1894
	File Reference: 16/01089

ORDER – AUTHORISATION OF ADDITIONAL PURPOSE UNDER \$121A

Pursuant to section 121A of the *Crown Lands Act 1989*, I authorise by this Order, the purpose specified in Column 1 to be an additional purpose to the declared purpose of the reserves specified opposite thereto in Column 2 of the Schedule.

The Hon Paul Toole, MP Minister for Lands and Forestry

SCHEDULE

COLUMN 1	COLUMN 2
COMMUNITY PURPOSES	Reserve No. 91454
	Public Purpose: Police Boys' Club
	Notified: 1 June 1979
	File Reference: MD80R107-003

NOTICE OF PURPOSE OTHER THAN THE DECLARED PURPOSE PURSUANT TO SECTION 34A(2)(B) OF THE CROWN LANDS ACT 1989

Pursuant to section 34A(2)(b) of the *Crown Lands Act 1989*, the Crown reserve(s) specified in Column 2 of the Schedule is to be used or occupied under a relevant interest granted for the purpose(s) specified in Column 1 of the Schedule where such use or occupation is other than the declared purpose of the reserve

The Hon Paul Toole, MP Minister for Lands and Forestry

SCHEDULE

COLUMN 1	COLUMN 2
RECREATION	Reserve No. 88949
	Public Purpose: Rubbish Depot
	Notified: 13 July 1973
	File Reference: 17/00050
	Reserve No. 170127 Public Purpose: After Auction Purchase Notified: 1 December 1989 File Reference: 17/00050

NEWCASTLE OFFICE

NOTIFICATION OF CLOSING OF A ROAD

In pursuance of the provisions of the *Roads Act 1993*, the road hereunder described is closed and the lands comprised therein cease to be public road and the rights of passage and access that previously existed in relation to the road is extinguished. Upon closing, title to the land, comprising the former public road, vests in the body specified in the Schedule hereunder.

The Hon PAUL TOOLE, MP Minister for Lands and Forestry

DESCRIPTION

Parish – Howard; County – Brisbane

Land District – Muswellbrook; LGA – Upper Hunter

Road Closed: Lots 1-4 DP 1223829

File No: 12/01842

SCHEDULE

On closing, the land within Lots 1-4 DP 1223829 remains vested in the State of New South Wales as Crown land.

NOTIFICATION OF CLOSING OF A ROAD

In pursuance of the provisions of the *Roads Act 1993*, the road hereunder described is closed and the lands comprised therein cease to be public road and the rights of passage and access that previously existed in relation to the road is extinguished. Upon closing, title to the land, comprising the former public road, vests in the body specified in the Schedule hereunder.

The Hon PAUL TOOLE, MP Minister for Lands and Forestry

DESCRIPTION

Parish – Forbes; County – Ashburnham Land District – Forbes; LGA – Forbes

Road Closed: Lot 1 DP 1226743 File No: 15/05896

SCHEDULE

On closing, the land within Lot 1 DP 1226743 remains vested in the State of New South Wales as Crown land.

In pursuance of the provisions of the *Roads Act 1993*, the road hereunder described is closed and the lands comprised therein cease to be public road and the rights of passage and access that previously existed in relation to the road is extinguished. Upon closing, title to the land, comprising the former public road, vests in the body specified in the Schedule hereunder.

The Hon Paul Toole, MP Minister for Lands and Forestry

DESCRIPTION

Parish – Manildra; County – Ashburnham Land District – Molong; LGA – Cabonne

Road Closed: Lot 1 DP 1227605 File No: CL/00505

SCHEDULE

On closing, the land within Lot 1 DP 1227605 remains vested in the State of New South Wales as Crown land.

NOTIFICATION OF CLOSING OF A ROAD

In pursuance of the provisions of the *Roads Act 1993*, the road hereunder described is closed and the lands comprised therein cease to be public road and the rights of passage and access that previously existed in relation to the road is extinguished. Upon closing, title to the land, comprising the former public road, vests in the body specified in the Schedule hereunder.

The Hon Paul Toole, MP Minister for Lands and Forestry

DESCRIPTION

Parish – Tomaree; County – Gloucester

Land District – Newcastle; LGA – Port Stephens

Road Closed: Lots 1-2 DP1226636

File No: 15/10837

SCHEDULE

On closing, the land within 1-2 DP1226636 remains vested in Port Stephens Council as operational land for the purposes of the *Local Government Act 1993*.

Council Reference: PSC2015-00987

NOTIFICATION OF CLOSING OF A ROAD

In pursuance of the provisions of the *Roads Act 1993*, the road hereunder described is closed and the lands comprised therein cease to be public road and the rights of passage and access that previously existed in relation to the road is extinguished. Upon closing, title to the land, comprising the former public road, vests in the body specified in the Schedule hereunder.

The Hon PAUL TOOLE, MP Minister for Lands and Forestry

DESCRIPTION

Parish – Pulletop; County – Mitchell Land District – Wagga Wagga; LGA – Wagga Wagga

Road Closed: Lot 1 DP 1224577

File No: 16/02743

SCHEDULE

On closing, the land within Lot 1 DP 1224577 remains vested in the State of New South Wales as Crown land.

In pursuance of the provisions of the *Roads Act 1993*, the road hereunder described is closed and the lands comprised therein cease to be public road and the rights of passage and access that previously existed in relation to the road is extinguished. Upon closing, title to the land, comprising the former public road, vests in the body specified in the Schedule hereunder.

The Hon PAUL TOOLE, MP Minister for Lands and Forestry

DESCRIPTION

Parishes – Beni, Warrie; County – Lincoln Land District – Dubbo; LGA – Dubbo

Road Closed: Lot 1 DP 1227391 File No: 15/08762

SCHEDULE

On closing, the land within Lot 1 DP 1227391 remains vested in the State of New South Wales as Crown land.

NOTIFICATION OF CLOSING OF A ROAD

In pursuance of the provisions of the *Roads Act 1993*, the road hereunder described is closed and the lands comprised therein cease to be public road and the rights of passage and access that previously existed in relation to the road is extinguished. Upon closing, title to the land, comprising the former public road, vests in the body specified in the Schedule hereunder.

The Hon Paul Toole, MP Minister for Lands and Forestry

DESCRIPTION

Parish – Lidsdale; County – Cook Land District – Lithgow; LGA – Lithgow

Road Closed: Lot 1 DP 1227602 File No: 16/07403 RS

SCHEDULE

On closing, the land within Lot 1 DP 1227602 remains vested in the State of New South Wales as Crown land.

NOTIFICATION OF CLOSING OF A ROAD

In pursuance of the provisions of the *Roads Act 1993*, the road hereunder described is closed and the lands comprised therein cease to be public road and the rights of passage and access that previously existed in relation to the road is extinguished. Upon closing, title to the land, comprising the former public road, vests in the body specified in the Schedule hereunder.

The Hon PAUL TOOLE, MP Minister for Lands and Forestry

DESCRIPTION

Parishes – Napier, Boree Cabonne; Counties – Bathurst, Ashburnham

Land Districts – Blayney, Molong; LGAs – Blayney, Cabonne

Road Closed: Lot 1 DP 1226601, Lot 1 DP 1227821

File No: CL/00574

SCHEDULE

On closing, the land within Lot 1 DP 1226601, Lot 1 DP 1227821 remains vested in the State of New South Wales as Crown land.

In pursuance of the provisions of the *Roads Act 1993*, the road hereunder described is closed and the lands comprised therein cease to be public road and the rights of passage and access that previously existed in relation to the road is extinguished. Upon closing, title to the land, comprising the former public road, vests in the body specified in the Schedule hereunder.

The Hon Paul Toole, MP Minister for Lands and Forestry

DESCRIPTION

Parishes – Bulga, Garrawilla, Mucca Mucca; County – Pottinger Land District – Gunnedah; LGA – Warrumbungle

Road Closed: Lot 1 DP 1225899

File No: 16/06108

SCHEDULE

On closing, the land within Lot 1 DP 1225899 remains vested in the State of New South Wales as Crown land.

NOTIFICATION OF CLOSING OF A ROAD

In pursuance of the provisions of the *Roads Act 1993*, the road hereunder described is closed and the lands comprised therein cease to be public road and the rights of passage and access that previously existed in relation to the road is extinguished. Upon closing, title to the land, comprising the former public road, vests in the body specified in the Schedule hereunder.

The Hon PAUL TOOLE, MP Minister for Lands and Forestry

DESCRIPTION

Parish – Myall Camp; County – Narromine Land District – Dubbo; LGA – Narromine

Road Closed: Lot 2 DP 1225455 File No: 16/00926

SCHEDULE

On closing, the land within Lot 2 DP 1225455 remains vested in the State of New South Wales as Crown land.

NOTIFICATION OF CLOSING OF A ROAD

In pursuance of the provisions of the *Roads Act 1993*, the road hereunder described is closed and the lands comprised therein cease to be public road and the rights of passage and access that previously existed in relation to the road is extinguished. Upon closing, title to the land, comprising the former public road, vests in the body specified in the Schedule hereunder.

The Hon Paul Toole, MP Minister for Lands and Forestry

DESCRIPTION

Parishes – Bulga, Garrawilla, Mucca Mucca; County – Pottinger

Land District – Gunnedah; LGA – Warrumbungle

Road Closed: Lot 1 DP 1225899

File No: 16/06108

SCHEDULE

On closing, the land within Lot 1 DP 1225899 remains vested in the State of New South Wales as Crown land.

In pursuance of the provisions of the *Roads Act 1993*, the road hereunder described is closed and the lands comprised therein cease to be public road and the rights of passage and access that previously existed in relation to the road is extinguished. Upon closing, title to the land, comprising the former public road, vests in the body specified in the Schedule hereunder.

The Hon Paul Toole, MP Minister for Lands and Forestry

DESCRIPTION

Parishes – Crawney, Wombramurra; Counties – Brisbane, Parry Land Districts – Scone, Tamworth; LGAs – Upper Hunter, Tamworth Regional

Road Closed: Lot 1 DP 1227118

File No: 09/02945:JT

SCHEDULE

On closing, the land within Lot 1 DP 1227118 remains vested in the State of New South Wales as Crown land.

NOTIFICATION OF CLOSING OF A ROAD

In pursuance of the provisions of the *Roads Act 1993*, the road hereunder described is closed and the lands comprised therein cease to be public road and the rights of passage and access that previously existed in relation to the road is extinguished. Upon closing, title to the land, comprising the former public road, vests in the body specified in the Schedule hereunder.

The Hon Paul Toole, MP Minister for Lands and Forestry

DESCRIPTION

Parish – Brundah; County – Monteagle Land District – Grenfell; LGA – Weddin

Road Closed: Lot 1 DP 1222459 File No: 08/0069

SCHEDULE

On closing, the land within Lot 1 DP 1222459 remains vested in the State of New South Wales as Crown land.

NOTIFICATION OF CLOSING OF A ROAD

In pursuance of the provisions of the *Roads Act 1993*, the road hereunder described is closed and the lands comprised therein cease to be public road and the rights of passage and access that previously existed in relation to the road is extinguished. Upon closing, title to the land, comprising the former public road, vests in the body specified in the Schedule hereunder.

The Hon Paul Toole, MP Minister for Lands and Forestry

DESCRIPTION

Parish – Wallaroo; County – Lincoln

Land District – Dunedoo Central; LGA – Warrumbungle

Road Closed: Lot 1 DP 1226791 File No: 09/11635

SCHEDULE

On closing, the land within Lot 1 DP 1226791 remains vested in the State of New South Wales as Crown land.

In pursuance of the provisions of the *Roads Act 1993*, the road hereunder described is closed and the lands comprised therein cease to be public road and the rights of passage and access that previously existed in relation to the road is extinguished. Upon closing, title to the land, comprising the former public road, vests in the body specified in the Schedule hereunder.

The Hon Paul Toole, MP Minister for Lands and Forestry

DESCRIPTION

Parishes – Quidong, Tombong; County – Wellesley Land District – Bombala; LGA – Snowy Monaro Regional

Road Closed: Lots 1-4 DP 1225337 File No: 16/00765

SCHEDULE

On closing, the land within Lots 1-4 DP 1225337 remains vested in the State of New South Wales as Crown land.

NOTIFICATION OF CLOSING OF A ROAD

In pursuance of the provisions of the *Roads Act 1993*, the road hereunder described is closed and the lands comprised therein cease to be public road and the rights of passage and access that previously existed in relation to the road is extinguished. Upon closing, title to the land, comprising the former public road, vests in the body specified in the Schedule hereunder.

The Hon Paul Toole, MP Minister for Lands and Forestry

DESCRIPTION

Parish – Botobolar; County – Phillip Land District – Mudgee; LGA – Mid-Western Regional

Road Closed: Lot 1 DP 1226948 File No: 09/10154

SCHEDULE

On closing, the land within Lot 1 DP 1226948 remains vested in the State of New South Wales as Crown land.

NOTIFICATION OF CLOSING OF A ROAD

In pursuance of the provisions of the *Roads Act 1993*, the road hereunder described is closed and the lands comprised therein cease to be public road and the rights of passage and access that previously existed in relation to the road is extinguished. Upon closing, title to the land, comprising the former public road, vests in the body specified in the Schedule hereunder.

The Hon Paul Toole, MP Minister for Lands and Forestry

DESCRIPTION

Parish – Wangellic; County – Wellesley

Land District – Bombala; LGA – Snowy Monaro Regional

Road Closed: Lot 1 DP 1227825 File No: 16/08633

SCHEDULE

On closing, the land within Lot 1 DP 1227825 remains vested in the State of New South Wales as Crown land.

In pursuance of the provisions of the *Roads Act 1993*, the road hereunder described is closed and the lands comprised therein cease to be public road and the rights of passage and access that previously existed in relation to the road is extinguished. Upon closing, title to the land, comprising the former public road, vests in the body specified in the Schedule hereunder.

The Hon Paul Toole, MP Minister for Lands and Forestry

DESCRIPTION

Parish – Yetholme; County – Roxburgh Land District – Bathurst; LGA – Bathurst Regional

Road Closed: Lot 1 DP 1215876 File No: 15/07895

SCHEDULE

On closing, the land within Lot 1 DP 1215876 remains vested in the State of New South Wales as Crown land.

NOTIFICATION OF CLOSING OF A ROAD

In pursuance of the provisions of the *Roads Act 1993*, the road hereunder described is closed and the lands comprised therein cease to be public road and the rights of passage and access that previously existed in relation to the road is extinguished. Upon closing, title to the land, comprising the former public road, vests in the body specified in the Schedule hereunder.

The Hon Paul Toole, MP Minister for Lands and Forestry

DESCRIPTION

Parish – Mucca Mucca; County – Pottinger Land District – Gunnedah; LGA – Warrumbungle

Road Closed: Lot 1 DP 1226508 File No: 07/1718

SCHEDULE

On closing, the land within Lot 1 DP 1226508 remains vested in the State of New South Wales as Crown land.

NOTIFICATION OF CLOSING OF A ROAD

In pursuance of the provisions of the *Roads Act 1993*, the road hereunder described is closed and the lands comprised therein cease to be public road and the rights of passage and access that previously existed in relation to the road is extinguished. Upon closing, title to the land, comprising the former public road, vests in the body specified in the Schedule hereunder.

The Hon Paul Toole, MP Minister for Lands and Forestry

DESCRIPTION

Parish – Numby; County – King

Land District – Boorowa; LGA – Hilltops

Road Closed: Lot 1 DP 1226510 File No: 07/4561

SCHEDULE

On closing, the land within Lot 1 DP 1226510 remains vested in the State of New South Wales as Crown land.

In pursuance of the provisions of the *Roads Act 1993*, the road hereunder described is closed and the lands comprised therein cease to be public road and the rights of passage and access that previously existed in relation to the road is extinguished. Upon closing, title to the land, comprising the former public road, vests in the body specified in the Schedule hereunder.

The Hon Paul Toole, MP Minister for Lands and Forestry

DESCRIPTION

Parish – Thara; County – Leichhardt

Land District – Coonamble; LGA – Coonamble

Road Closed: Lots 1-2 DP 1226745 File No: 10/14444

SCHEDULE

On closing, the land within Lots 1-2 DP 1226745 remains vested in the State of New South Wales as Crown land.

NOTIFICATION OF CLOSING OF A ROAD

In pursuance of the provisions of the *Roads Act 1993*, the road hereunder described is closed and the lands comprised therein cease to be public road and the rights of passage and access that previously existed in relation to the road is extinguished. Upon closing, title to the land, comprising the former public road, vests in the body specified in the Schedule hereunder.

The Hon Paul Toole, MP Minister for Lands and Forestry

DESCRIPTION

Parish – Bulgogar; County – Leichhardt Land District – Coonamble; LGA – Coonamble

Road Closed: Lot 3 DP 1226745 File No: 16/06675

SCHEDULE

On closing, the land within Lot 3 DP 1226745 remains vested in the State of New South Wales as Crown land.

NOTIFICATION OF CLOSING OF A ROAD

In pursuance of the provisions of the *Roads Act 1993*, the road hereunder described is closed and the lands comprised therein cease to be public road and the rights of passage and access that previously existed in relation to the road is extinguished. Upon closing, title to the land, comprising the former public road, vests in the body specified in the Schedule hereunder.

The Hon Paul Toole, MP Minister for Lands and Forestry

DESCRIPTION

Parish – Abington; County – Wallace

Land District - Cooma; LGA - Snowy Monaro Regional

Road Closed: Lot 1 DP 1226736 File No: 07/5473

SCHEDULE

On closing, the land within Lot 1 DP 1226736 remains vested in the State of New South Wales as Crown land.

In pursuance of the provisions of the *Roads Act 1993*, the road hereunder described is closed and the lands comprised therein cease to be public road and the rights of passage and access that previously existed in relation to the road is extinguished. Upon closing, title to the land, comprising the former public road, vests in the body specified in the Schedule hereunder.

The Hon Paul Toole, MP Minister for Lands and Forestry

DESCRIPTION

Parish – Laggan; County – Georgiana

Land District – Crookwell; LGA – Upper Lachlan Shire

Road Closed: Lots 1-2 DP 1227125

File No: 16/05253

SCHEDULE

On closing, the land within Lots 1-2 DP 1227125 remains vested in the State of New South Wales as Crown land.

NOTIFICATION OF CLOSING OF A ROAD

In pursuance of the provisions of the *Roads Act 1993*, the road hereunder described is closed and the lands comprised therein cease to be public road and the rights of passage and access that previously existed in relation to the road is extinguished. Upon closing, title to the land, comprising the former public road, vests in the body specified in the Schedule hereunder.

The Hon Paul Toole, MP Minister for Lands and Forestry

DESCRIPTION

Parish – Bymue; County – Wakool

Land District – Balranald South; LGA – Murray River

Road Closed: Lot 1 DP 1226336

File No: 16/07746

SCHEDULE

On closing, the land within Lot 1 DP 1226336 remains vested in the State of New South Wales as Crown land.

NOTIFICATION OF CLOSING OF A ROAD

In pursuance of the provisions of the *Roads Act 1993*, the road hereunder described is closed and the lands comprised therein cease to be public road and the rights of passage and access that previously existed in relation to the road is extinguished. Upon closing, title to the land, comprising the former public road, vests in the body specified in the Schedule hereunder.

The Hon Paul Toole, MP Minister for Lands and Forestry

DESCRIPTION

Parish – Youlbung; County – Gowen Land District – Coonamble; LGA – Gilgandra

Road Closed: Lot 1 DP 1227407

File No: 09/15519

SCHEDULE

On closing, the land part within Lot 1 DP 1227407 remains vested in the State of New South Wales as Crown land. On closing, the land part within Lot 1 DP1227407 becomes vested in the State of New South Wales as Crown Land.

Council's reference: CO39329

In pursuance of the provisions of the *Roads Act 1993*, the road hereunder described is closed and the lands comprised therein cease to be public road and the rights of passage and access that previously existed in relation to the road is extinguished. Upon closing, title to the land, comprising the former public road, vests in the body specified in the Schedule hereunder.

The Hon Paul Toole, MP Minister for Lands and Forestry

DESCRIPTION

Parish – Thornshope; County – Westmoreland Land District – Lithgow; LGA – Lithgow

Road Closed: Lot 1 DP 1226263 File No: 10/19154

SCHEDULE

On closing, the land within Lot 1 DP 1226263 remains vested in the State of New South Wales as Crown land.

NOTIFICATION OF CLOSING OF A ROAD

In pursuance of the provisions of the *Roads Act 1993*, the road hereunder described is closed and the lands comprised therein cease to be public road and the rights of passage and access that previously existed in relation to the road is extinguished. Upon closing, title to the land, comprising the former public road, vests in the body specified in the Schedule hereunder.

The Hon Paul Toole, MP Minister for Lands and Forestry

DESCRIPTION

Parishes – Boona East, Corella; County – Cunningham Land District – Condobolin; LGA – Lachlan

Road Closed: Lot 1 DP 1225562 File No: 16/04691

SCHEDULE

On closing, the land within Lot 1 DP 1225562 remains vested in the State of New South Wales as Crown land.

NOTIFICATION OF CLOSING OF A ROAD

In pursuance of the provisions of the *Roads Act 1993*, the road hereunder described is closed and the lands comprised therein cease to be public road and the rights of passage and access that previously existed in relation to the road is extinguished. Upon closing, title to the land, comprising the former public road, vests in the body specified in the Schedule hereunder.

The Hon Paul Toole, MP Minister for Lands and Forestry

DESCRIPTION

Parish – Teridgerie; County – Leichhardt

Land District – Coonamble; LGA – Coonamble

Road Closed: Lot 1 DP 1226267 File No: 15/05609

SCHEDULE

On closing, the land within Lot 1 DP 1226267 remains vested in the State of New South Wales as Crown land.

In pursuance of the provisions of the *Roads Act 1993*, the road hereunder described is closed and the lands comprised therein cease to be public road and the rights of passage and access that previously existed in relation to the road is extinguished. Upon closing, title to the land, comprising the former public road, vests in the body specified in the Schedule hereunder.

The Hon Paul Toole, MP Minister for Lands and Forestry

DESCRIPTION

Parish – Woolingar; County – Leichhardt Land District – Coonamble; LGA – Coonamble

Road Closed: Lot 1 DP 1226273 File No: 16/04695

SCHEDULE

On closing, the land within Lot 1 DP 1226273 remains vested in the State of New South Wales as Crown land.

NOTIFICATION OF CLOSING OF A ROAD

In pursuance of the provisions of the *Roads Act 1993*, the road hereunder described is closed and the lands comprised therein cease to be public road and the rights of passage and access that previously existed in relation to the road is extinguished. Upon closing, title to the land, comprising the former public road, vests in the body specified in the Schedule hereunder.

The Hon Paul Toole, MP Minister for Lands and Forestry

DESCRIPTION

Parish – Goodiman; County – Bligh Land District – Dunedoo; LGA – Mid-Western Regional

Road Closed: Lot 1 DP 1227225 File No: 16/06447

SCHEDULE

On closing, the land within Lot 1 DP 1227225 remains vested in the State of New South Wales as Crown land.

NOTIFICATION OF CLOSING OF A ROAD

In pursuance of the provisions of the *Roads Act 1993*, the road hereunder described is closed and the lands comprised therein cease to be public road and the rights of passage and access that previously existed in relation to the road is extinguished. Upon closing, title to the land, comprising the former public road, vests in the body specified in the Schedule hereunder.

The Hon Paul Toole, MP Minister for Lands and Forestry

DESCRIPTION

Parish – Teridgerie; County – Leichhardt

Land District – Coonamble; LGA – Coonamble

Road Closed: Lots 1-2 DP 1223517 File No: 16/02704

SCHEDULE

On closing, the land within Lots 1-2 DP1223517 becomes vested in the State of New South Wales as Crown Land. Council's reference: R8-11

In pursuance of the provisions of the *Roads Act 1993*, the road hereunder described is closed and the lands comprised therein cease to be public road and the rights of passage and access that previously existed in relation to the road is extinguished. Upon closing, title to the land, comprising the former public road, vests in the body specified in the Schedule hereunder.

The Hon Paul Toole, MP Minister for Lands and Forestry

DESCRIPTION

Parish – South Marowie; County – Nicholson Land District – Hillston; LGA – Carrathool

Road Closed: Lot 2 DP 1223416 File No: 16/00170

SCHEDULE

On closing, the land within Lot 2 DP 1223416 remains vested in the State of New South Wales as Crown land.

NOTIFICATION OF CLOSING OF A ROAD

In pursuance of the provisions of the *Roads Act 1993*, the road hereunder described is closed and the lands comprised therein cease to be public road and the rights of passage and access that previously existed in relation to the road is extinguished. Upon closing, title to the land, comprising the former public road, vests in the body specified in the Schedule hereunder.

The Hon Paul Toole, MP Minister for Lands and Forestry

DESCRIPTION

Parish – Napier; County – Bathurst Land District – Blayney; LGA – Blayney

Road Closed: Lot 1 DP 1224307 File No: 16/02838

SCHEDULE

On closing, the land within Lot 1 DP 1224307 remains vested in the State of New South Wales as Crown land.

NOTIFICATION OF CLOSING OF A ROAD

In pursuance of the provisions of the *Roads Act 1993*, the road hereunder described is closed and the lands comprised therein cease to be public road and the rights of passage and access that previously existed in relation to the road is extinguished. Upon closing, title to the land, comprising the former public road, vests in the body specified in the Schedule hereunder.

The Hon Paul Toole, MP Minister for Lands and Forestry

DESCRIPTION

Parish – Kalingan; County – Gipps Land District – Wyalong; LGA – Bland

Road Closed: Lot 1 DP 1224793 File No: GH07H130

SCHEDULE

On closing, the land within Lot 1 DP 1224793 remains vested in the State of New South Wales as Crown land.

NOTIFICATION OF CLOSING OF A ROAD

In pursuance of the provisions of the *Roads Act 1993*, the road hereunder described is closed and the lands comprised therein cease to be public road and the rights of passage and access that previously existed in relation to the road is extinguished. Upon closing, title to the land, comprising the former public road, vests in the body specified in the Schedule hereunder.

The Hon Paul Toole, MP Minister for Lands and Forestry

DESCRIPTION

Parish – Forbes; County – Ashburnham Land District – Forbes; LGA – Forbes

Road Closed: Lot 1 DP 1227221 File No: 15/05200

SCHEDULE

On closing, the land within Lot 1 DP1227221 becomes vested in the State of New South Wales as Crown Land. Council's reference: Res. 2015/517

NOTIFICATION OF CLOSING OF A ROAD

In pursuance of the provisions of the *Roads Act 1993*, the road hereunder described is closed and the lands comprised therein cease to be public road and the rights of passage and access that previously existed in relation to the road is extinguished. Upon closing, title to the land, comprising the former public road, vests in the body specified in the Schedule hereunder.

The Hon Paul Toole, MP Minister for Lands and Forestry

DESCRIPTION

Parish – Napier; County – Bathurst Land District – Blayney; LGA – Blayney

Road Closed: Lot 2 DP 1224361

File No: 16/02837

SCHEDULE

On closing, the land within Lot 2 DP 1224361 remains vested in the State of New South Wales as Crown land.

NOTIFICATION OF CLOSING OF A ROAD

In pursuance of the provisions of the *Roads Act 1993*, the road hereunder described is closed and the lands comprised therein cease to be public road and the rights of passage and access that previously existed in relation to the road is extinguished. Upon closing, title to the land, comprising the former public road, vests in the body specified in the Schedule hereunder.

The Hon Paul Toole, MP Minister for Lands and Forestry

DESCRIPTION

Parish – Kinilibah; County – Bourke Land District – Wagga Wagga; LGA – Coolamon

Road Closed: Lot 1 DP 1228312

File No: 15/07558

SCHEDULE

On closing, the land within Lot 1 DP 1228312 remains vested in Coolamon Shire Council as operational land for the purposes of the *Local Government Act 1993*.

Council Reference: TK:MHP:SC344

NOTIFICATION OF CLOSING OF A ROAD

In pursuance of the provisions of the *Roads Act 1993*, the road hereunder described is closed and the lands comprised therein cease to be public road and the rights of passage and access that previously existed in relation to the road is extinguished. Upon closing, title to the land, comprising the former public road, vests in the body specified in the Schedule hereunder.

The Hon Paul Toole, MP Minister for Lands and Forestry

DESCRIPTION

Parish – Widgeland; County – Flinders Land District – Nyngan; LGA – Bogan

Road Closed: Lot 3 DP 1214806 File No: 14/11236

SCHEDULE

On closing, the land within Lot 3 DP 1214806 remains vested in the State of New South Wales as Crown land.

NOWRA OFFICE

NOTIFICATION OF CLOSING OF A ROAD

In pursuance of the provisions of the *Roads Act 1993*, the road hereunder described is closed and the lands comprised therein cease to be public road and the rights of passage and access that previously existed in relation to the road is extinguished. Upon closing, title to the land, comprising the former public road, vests in the body specified in the Schedule hereunder.

The Hon Paul Toole, MP Minister for Lands and Forestry

DESCRIPTION

Parishes – Bellaleppa, Collaroy; County – Bligh Land District – Mudgee; LGA – Upper Hunter

Road Closed: Lot 1 DP 1226477

File No: 09/02382

SCHEDULE

On closing, the land within Lot 1 DP 1226477 remains vested in the State of New South Wales as Crown land.

NOTIFICATION OF CLOSING OF A ROAD

In pursuance of the provisions of the *Roads Act 1993*, the road hereunder described is closed and the lands comprised therein cease to be public road and the rights of passage and access that previously existed in relation to the road is extinguished. Upon closing, title to the land, comprising the former public road, vests in the body specified in the Schedule hereunder.

The Hon Paul Toole, MP Minister for Lands and Forestry

DESCRIPTION

Parish – Wallaya; County – Camden Land District – Kiama; LGA – Kiama

Road Closed: Lot 1 DP 1224961 File No: 10/04636

SCHEDULE

On closing, the land within Lot 1 DP 1224961 remains vested in the State of New South Wales as Crown land.

NOTIFICATION OF CLOSING OF A ROAD

In pursuance of the provisions of the *Roads Act 1993*, the road hereunder described is closed and the lands comprised therein cease to be public road and the rights of passage and access that previously existed in relation to the road is extinguished. Upon closing, title to the land, comprising the former public road, vests in the body specified in the Schedule hereunder.

The Hon Paul Toole, MP Minister for Lands and Forestry

DESCRIPTION

Parish – Yarrow; County – Lincoln Land District – Dunedoo Central; LGA – Warrumbungle

Road Closed: Lot 1 DP 1227220 File No: 09/11670

SCHEDULE

On closing, the land within Lot 1 DP 1227220 remains vested in the State of New South Wales as Crown land.

NOTIFICATION OF CLOSING OF A ROAD

In pursuance of the provisions of the *Roads Act 1993*, the road hereunder described is closed and the lands comprised therein cease to be public road and the rights of passage and access that previously existed in relation to the road is extinguished. Upon closing, title to the land, comprising the former public road, vests in the body specified in the Schedule hereunder.

The Hon Paul Toole, MP Minister for Lands and Forestry

DESCRIPTION

Parishes – Uffington, Barford, Butterwick; County – Durham Land District – Maitland; LGA – Port Stephens

Road Closed: Lots 1 and 2 DP 1225953

File No: 16/01513

SCHEDULE

On closing, the land within Lot 1 DP 1225953 remains vested in the State of New South Wales as Crown land and part of the land within Lot 2 DP 1225953 remains and part becomes vested in the State of New South Wales as Crown land.

Council's reference: PSC2005-3870

TAMWORTH OFFICE

NOTIFICATION OF CLOSING OF A ROAD

In pursuance of the provisions of the *Roads Act 1993*, the road hereunder described is closed and the lands comprised therein cease to be public road and the rights of passage and access that previously existed in relation to the road is extinguished. Upon closing, title to the land, comprising the former public road, vests in the body specified in the Schedule hereunder.

The Hon Paul Toole, MP Minister for Lands and Forestry

DESCRIPTION

Parish – The Springs; County – Gordon Land District – Dubbo; LGA – Dubbo Regional

Road Closed: Lot 1 DP 1226702 File No: 16/01863

On closing, the land within Lot 1 DP 1226702 remains vested in the State of New South Wales as Crown land.

WAGGA WAGGA OFFICE

ORDER – AUTHORISATION OF ADDITIONAL PURPOSE UNDER S121A

Pursuant to section 121A of the *Crown Lands Act 1989*, I authorise by this Order, the purpose specified in Column 1 to be an additional purpose to the declared purpose of the reserves specified opposite thereto in Column 2 of the Schedule.

The Hon Paul Toole, MP Minister for Lands and Forestry

SCHEDULE

COLUMN 1	COLUMN 2
COMMUNITY PURPOSES	Reserve No. 220020
	Public Purpose: Promotion of the Study and the
	Preservation of Native Flora and Fauna
	Notified: 1 July 1988
	File Reference: WA89R21-03

REMOVAL FROM OFFICE OF CORPORATION MANAGER OF RESERVE TRUST

Pursuant to section 96(2) of the *Crown Lands Act 1989*, the corporation specified in Schedule 1 hereunder is removed from the office of manager of the reserve trust specified in Schedule 2, which is trustee of the reserve referred to in Schedule 3.

The Hon Paul Toole, MP Minister for Lands and Forestry

SCHEDULE 1

Lands Administration Ministerial Corporation

SCHEDULE 2

Tumut Ecology Reserve Trust

SCHEDULE 3

Reserve No. 220020

Public Purpose: Promotion of the Study and the Preservation of Native Flora and Fauna

Notified: 1 July 1988

File Reference: WA89R21-03

APPOINTMENT OF CORPORATION TO MANAGE RESERVE TRUST

Pursuant to section 95 of the *Crown Lands Act 1989*, the corporation specified in Column 1 of the Schedule hereunder is appointed to manage the affairs of the reserve trust specified opposite thereto in Column 2, which is trustee of the reserve referred to in Column 3 of the Schedule.

The Hon Paul Toole, MP Minister for Lands and Forestry

COLUMN 1	COLUMN 2	COLUMN 3
Brungle Tumut Local Aboriginal	Tumut Ecology Reserve Trust	Reserve No. 220020
Land Council		Public Purpose: Promotion of
		the Study and the Preservation of
For a term commencing the date of		Native Flora and Fauna
this notice		Notified: 1 July 1988
		File Reference: WA89R21-03

RESERVATION OF CROWN LAND

Pursuant to section 87 of the Crown Lands Act 1989, the Crown land specified in Column 1 of the schedule hereunder is reserved as specified opposite thereto in Column 2 of the Schedule.

The Hon Paul Toole, MP Minister for Lands and Forestry

SCHEDULE

COLUMN 1	COLUMN 2
Land District: Wagga Wagga	Reserve No. 1038952
Local Government Area: Wagga Wagga City Council	Public Purpose: Rural Services
Locality: Tarcutta	
Lot PT 82 DP No 757255	
Parish Umutbee	
County Wynyard	
Area: About 1320m2 File Reference: 15/02945 Notes: Reservation does not revoke the underlying	
Reservation	

APPOINTMENT OF RESERVE TRUST AS TRUSTEE OF A RESERVE

Pursuant to section 92(1) of the *Crown Lands Act 1989*, the reserve trust specified in Column 1 of the Schedule hereunder is appointed as trustee of the reserve specified opposite thereto in Column 2 of the Schedule.

The Hon Paul Toole, MP Minister for Lands and Forestry

SCHEDULE

COLUMN 1	COLUMN 2
Wagga Wagga City Council Crown Reserves	Reserve No. 1038952
Reserve Trust	Public Purpose: Rural Services
	Notified: This Day
	File Reference: 15/02945

WESTERN REGION OFFICE

NOTICE OF PURPOSE OTHER THAN THE DECLARED PURPOSE PURSUANT TO SECTION 34A(2)(B) OF THE CROWN LANDS ACT 1989

Pursuant to section 34A(2)(b) of the *Crown Lands Act 1989*, the Crown reserve(s) specified in Column 2 of the Schedule is to be used or occupied under a relevant interest granted for the purpose(s) specified in Column 1 of the Schedule where such use or occupation is other than the declared purpose of the reserve

The Hon Paul Toole, MP Minister for Lands and Forestry

COLUMN 1	COLUMN 2
PIPELINE	Reserve No. 5602
	Public Purpose: Roadway
	Notified: 25 February 1888
	File Reference: 16/08207

COLUMN 1	COLUMN 2
SPORTING EVENT	Reserve No. 40503
	Public Purpose: Trigonometrical Purposes
	Notified: 9 May 1906
	File Reference: 17/00632
	Reserve No. 1013789
	Public Purpose: Future Public Requirements
	Notified: 29 June 2007
	File Reference: 17/00632

COLUMN 1	COLUMN 2
JETTY	Reserve No. 84334
	Public Purpose: Generally
	Notified: 22 March 1963
	File Reference: 13/13033

Other Government Notices

ANTI-DISCRIMINATION ACT 1977

EXEMPTION ORDER

Under the provisions of section 126 of the *Anti-Discrimination Act 1977* (NSW), an exemption is given from sections 25 and 51 of the *Anti-Discrimination Act 1977* (NSW), to Fox Sports Australia Pty Limited, to advertise and provide a graduate employment program in sports media for women only.

This exemption will remain in force for 5 years.

Dated this 14th day of February 2017

Elizabeth Wing Acting President Anti-Discrimination Board of NSW

ANTI-DISCRIMINATION ACT 1977

EXEMPTION ORDER

Under the provisions of section 126 of the *Anti-Discrimination Act 1977* (NSW), an exemption is given from sections 8, 25 and 51 of the *Anti-Discrimination Act 1977* (NSW), to Railtrain Pty Ltd to conduct targeted recruitment programs for women only and for Aboriginal and Torres Strait Islander persons only.

This exemption will remain in force for 5 years.

Dated this 8th day of February 2017

Elizabeth Wing Acting President Anti-Discrimination Board of NSW

ASSOCIATIONS INCORPORATION ACT 2009

Cancellation of incorporation pursuant to section 74

TAKE NOTICE that the incorporation of the following associations is cancelled by this notice pursuant to section 74 of the *Associations Incorporation Act 2009*.

AUSTRALIA-SINO EDUCATION SERVICES AND CULTURE EXCHANGE CENTRE INCORPORATED	INC9893389
BELLANGRY CRAFT CENTRE INC	Y0270009
BLAND SHIRE HORTICULTURAL AND FLORAL ART SOCIETY INCORPORATED	INC9888242
CBD OIL AUSTRALIA INCORPORATED	INC1501013
CLARENCE SINGLES SOCIAL GROUP INCORPORATED	INC9876814
FAR NORTH COAST AMATEUR BOXING ASSOCIATION INC	Y0936609
GOULBURN EVENING GARDEN CLUB INCORPORATED	INC9876383
HARRINGTON COMMUNITY ACTION GROUP INC	INC9897694
PARRAMATTA COMMUNITY SERVICES AND INFORMATION CENTRE INC	Y0216211
RELIANCE CHURCH INCORPORATED	INC1400081
SAPPHIRE ALLROUND HORSE ASSOCIATION INCORPORATED	INC9892629
WOLLONGONG CHINESE STUDENTS & SCHOLARS ASSOCIATION INCORPORATED	INC9895328

Cancellation is effective as at the date of gazettal.

Dated this 15th day of February 2017.

Jodie Matheson Delegate of the Commissioner NSW Fair Trading

ASSOCIATIONS INCORPORATION ACT 2009

Cancellation of Registration pursuant to Section 76

TAKE NOTICE that the registration of the following associations is cancelled by this notice pursuant to section 76 of the *Associations Incorporation Act 2009*.

CHARLESTOWN & DISTRICT LITTLE ATHLETICS CENTRE INC	Y1244640
CHILDRENS ACTIVITIES PROGRAMME LOFTUS INCORPORATED	Y1984540
CUMNOCK AMATEUR SWIMMING CLUB INCORPORATED	INC9890289
EGG FARMERS OF AUSTRALIA INCORPORATED	INC9895711
FORBES COMMUNITY VOLUNTEERS INCORPORATED	INC1300250
GOORIANAWA LANDCARE GROUP INCORPORATED	Y2870114
HARVEST-TIME CHRISTIAN MINISTRIES INCORPORATED	INC9875691
INDIAN STUDENTS ASSOCIATION INCORPORATED	INC9890495
INGLESIDE BAPTIST CHURCH INC	Y1221020
INNER JOURNEY MISSION INCORPORATED	INC1301487
KARELLE LIFE ENRICHMENT SERVICE INCORPORATED	INC9879575
KYOGLE BASEBALL CLUB INCORPORATED	Y2053104
KYTHERIAN HISTORICAL INSTITUTE INCORPORATED	INC9892248
LIVE TO RIDE LYNDHURST RODEO INCORPORATED	INC1300395
MEDOWIE JUNIOR CRICKET CLUB INCORPORATED	INC9885938
OVERSEAS STUDENTS ASSOCIATION INCORPORATED	INC9885505
PUAH IRRIGATION SCHEME INCORPORATED	INC9877498
RAYMOND TERRACE OCCASIONAL CARE CENTRE INC	Y0263543
SHIRE WATCH INCORPORATED	INC1301167
WESTERN PLAINS CHRISTIAN FELLOWSHIP INCORPORATED	Y1894737
WESTERN TEAMS CHRISTIAN FELLOW SHIT INCORTORATED	11074/3/

Cancellation is effective as at the date of gazettal.

Dated this 17th day of February 2017.

Christine Gowland Delegate of the Commissioner NSW Fair Trading

ASSOCIATIONS INCORPORATION ACT 2009

Cancellation of registration pursuant to section 80

TAKE NOTICE that KEY EMPLOYMENT ASSOCIATION INC Y1521544 became registered under the *Corporations Act 2001* as KEY EMPLOYMENT ASSOCIATION LIMITED 616 661 495, a company limited by guarantee, on the day 23rd Day of January 2017, and accordingly its registration under the *Associations Incorporation Act 2009* is cancelled as of that date.

Robyne Lunney Delegate of the Commissioner, NSW Fair Trading

08/02/2017

ASSOCIATIONS INCORPORATION ACT 2009

Cancellation of registration pursuant to section 80

TAKE NOTICE that BUILDINGSMART AUSTRALASIA INCORPORATED Y2677201 became registered under the *Corporations Act 2001* as BUILDINGSMART AUSTRALASIA LIMITED 616 714 982, a company limited by guarantee, on the twenty-fourth day of January 2017, and accordingly its registration under the *Associations Incorporation Act 2009* is cancelled as of that date.

Robyne Lunney Delegate of the Commissioner, NSW Fair Trading

09/02/2017

CEMETERIES AND CREMATORIA ACT 2013

APPOINTMENT OF A BOARD TO MANAGE A CROWN CEMETERY TRUST

THE ROOKWOOD NECROPOLIS TRUST

PURSUANT to section 74 of the *Cemeteries and Crematoria Act 2013*, Minister for Primary Industries, Lands and Water, Niall Blair, has appointed the persons specified in Schedule 1 hereunder to the board of the Rookwood Necropolis Trust. Instruments of Appointments have been issued by the Minister and signed by those members. Their term of office commenced on the 1st December 2016 and will expire on 30th June 2018.

SCHEDULE 1

David Harley AM as Chair of the board

Peter O Meara, CEO Catholic Metropolitan Cemeteries Trust

George Simpson, Acting CEO Rookwood General Cemeteries Reserve Trust.

COMPANION ANIMALS REGULATION 2008

ORDER

Organisations approved by the Chief Executive, Local Government under clause 16(d) of the Companion Animals Regulation 2008

Pursuant to clause 16(d) of the *Companion Animals Regulation 2008*, the organisation listed in Schedule 1 is hereby approved, subject to the conditions contained in Schedule 2.

SCHEDULE 1

Name of organisation	Address of organisation
Fonzies Friends Inc.	2/90 Kurrajong Street
	WINDANG NSW 2528

SCHEDULE 2

- 1. The exemption under clause 16(d) of the *Companion Animals Regulation 2008* from the requirements of section 9 of the *Companion Animals Act 1998* only applies to an animal in the custody of an organisation listed in Schedule 1:
 - a) if the organisation is holding that animal for the sole purpose of re-housing the animal with a new owner; and
 - b) if the organisation maintains appropriate records that show compliance with the *Companion Animals Act 1998, Companion Animals Regulation 2008* and the Guidelines for Approval to be an Organisation Exempt from Companion Animal Registration under clause 16(d) of the *Companion Animals Regulation 2008*; and
 - c) if the organisation maintains a register that is made available to the relevant local council and the Office of Local Government as requested. The Register must list the names of all carers involved in the rehoming of animals and the locations of all animals received under the exemption while in the custody of the organisation.
- 2. The exemption under clause 16(d) of the *Companion Animals Regulation 2008* from the requirements of section 9 of the *Companion Animals Act 1998* expires five years from the date of this order, unless revoked or varied at an earlier time.

Mark Hely Manager, Performance Office of Local Government Date: 13 February 2017

COMPANION ANIMALS REGULATION 2008

ORDER

Organisations approved by the Chief Executive, Local Government under clause 16(d) of the Companion Animals Regulation 2008

Pursuant to clause 16(d) of the *Companion Animals Regulation 2008*, the organisation listed in Schedule 1 is hereby approved, subject to the conditions contained in Schedule 2.

SCHEDULE 1

Name of organisation	Address of organisation
Northern Rivers Animal Services Inc.	PO Box 447
	BALLINA NSW 2478

SCHEDULE 2

- 1. The exemption under clause 16(d) of the *Companion Animals Regulation 2008* from the requirements of section 9 of the *Companion Animals Act 1998* only applies to an animal in the custody of an organisation listed in Schedule 1:
 - a) if the organisation is holding that animal for the sole purpose of re-housing the animal with a new owner; and
 - b) if the organisation maintains appropriate records that show compliance with the *Companion Animals Act 1998*, *Companion Animals Regulation 2008* and the Guidelines for Approval to be an Organisation Exempt from Companion Animal Registration under clause 16(d) of the *Companion Animals Regulation 2008*; and
 - c) if the organisation maintains a register that is made available to the relevant local council and the Office of Local Government as requested. The Register must list the names of all carers involved in the rehoming of animals and the locations of all animals received under the exemption while in the custody of the organisation.
- 2. The exemption under clause 16(d) of the *Companion Animals Regulation 2008* from the requirements of section 9 of the *Companion Animals Act 1998* expires five years from the date of this order, unless revoked or varied at an earlier time.

Mark Hely Manager, Performance Office of Local Government Date: 13 February 2017

COMPANION ANIMALS REGULATION 2008

ORDER

Organisations approved by the Chief Executive, Local Government under clause 16(d) of the Companion Animals Regulation 2008

Pursuant to clause 16(d) of the *Companion Animals Regulation 2008*, the organisation listed in Schedule 1 is hereby approved, subject to the conditions contained in Schedule 2.

SCHEDULE 1

Name of organisation	Address of organisation
Rescue Hub Inc	4 Hester Place
	LEURA NSW 2780

- 1. The exemption under clause 16(d) of the *Companion Animals Regulation 2008* from the requirements of section 9 of the *Companion Animals Act 1998* only applies to an animal in the custody of an organisation listed in Schedule 1:
 - a) if the organisation is holding that animal for the sole purpose of re-housing the animal with a new owner; and
 - b) if the organisation maintains appropriate records that show compliance with the *Companion Animals Act 1998*, *Companion Animals Regulation 2008* and the Guidelines for Approval to be an Organisation

Exempt from Companion Animal Registration under clause 16(d) of the *Companion Animals Regulation* 2008; and

- c) if the organisation maintains a register that is made available to the relevant local council and the Office of Local Government as requested. The Register must list the names of all carers involved in the rehoming of animals and the locations of all animals received under the exemption while in the custody of the organisation.
- 2. The exemption under clause 16(d) of the *Companion Animals Regulation 2008* from the requirements of section 9 of the *Companion Animals Act 1998* expires five years from the date of this order, unless revoked or varied at an earlier time.

Mark Hely Manager, Performance Office of Local Government Date: 13 February 2017

DISTRICT COURT ACT 1973

District Court of New South Wales

Direction

Pursuant to section 173 of the *District Court Act 1973*, I direct that the District Court shall sit in its criminal jurisdiction at the place and time shown as follows:

Port Macquarie	10am	27 March 2017 (1 week)
Armidale	10am	4 September 2017 (3 weeks)
		Special Fixture

Dated this 15th day of February 2017

Justice D Price AM Chief Judge

GEOGRAPHICAL NAMES ACT 1966

PURSUANT to the provisions of Section 8 of the *Geographical Names Act 1966*, the Geographical Names Board hereby notifies that it proposes to assign the name:

Maybury Peace Park for a reserve located at Cessnock Road, Weston, in the Cessnock LGA.

The position and extent for this feature is recorded and shown within the Geographical Names Register of New South Wales. The proposal can also be viewed and submissions lodged on the Geographical Names Board website at www.gnb.nsw.gov.au from 15 February to 15 March 2017. Alternatively, written submissions may be lodged with the Secretary, Geographical Names Board, 346 Panorama Ave, Bathurst, NSW 2795.

In accordance with Section 9 of the *Geographical Names Act 1966*, all submissions lodged may be subject to a freedom of information application and may be viewed by a third party to assist the Board in considering this proposal.

NARELLE UNDERWOOD Chair Geographical Names Board PO Box 143 BATHURST NSW 2795

HOUSING ACT 2001

ROADS ACT 1993

PROCLAMATION

His Excellency General The Honourable David Hurley, Companion of the Order of Australia, Distinguished Service Cross, (Retired), Governor of the State of New South Wales in the Commonwealth of Australia

I, General The Honourable David Hurley AC DSC (Ret'd), Governor of the State of New South Wales in the Commonwealth of Australia, with the advice of the Executive Council, on the recommendation of the Minister for Family and Community Services, and in pursuance of section 13 of the *Roads Act 1993*, do, by this my Proclamation, dedicate as public road the land referred to in the Schedule of this Proclamation.

Signed and sealed at Sydney, this 14th day of October 2015.

By His Excellency's Command,

THE HON. BRAD HAZZARD MP Minister for Family and Community Services Minister for Social Housing

GOD SAVE THE QUEEN!

SCHEDULE

The Land shown as Moresby Street on the plan of land at Nowra, in the Local Government Area of Shoalhaven, Parish of Nowra, County of St Vincent registered in the Land and Property Information NSW as Deposited Plan No.809625.

HOUSING ACT 2001

ROADS ACT 1993

PROCLAMATION

His Excellency General The Honourable David Hurley, Companion of the Order of Australia, Distinguished Service Cross, (Retired), Governor of the State of New South Wales in the Commonwealth of Australia

I, General The Honourable David Hurley AC DSC (Ret'd), Governor of the State of New South Wales in the Commonwealth of Australia, with the advice of the Executive Council, on the recommendation of the Minister for Family and Community Services, and in pursuance of section 13 of the *Roads Act 1993*, do, by this my Proclamation, dedicate as public road the land referred to in the Schedule of this Proclamation.

Signed and sealed at Sydney, this 14th day of October 2015.

By His Excellency's Command,

THE HON. BRAD HAZZARD MP Minister for Family and Community Services Minister for Social Housing

GOD SAVE THE QUEEN!

SCHEDULE

The Land shown as the splay corner at the corner of Newman Street and Addlestone Road on the plan of land at Merrylands, in the Local Government Area of Holroyd, Parish of St John, County of Cumberland registered in the Land and Property Information NSW as Deposited Plan No.815387.

HOUSING ACT 2001

ROADS ACT 1993

PROCLAMATION

His Excellency General The Honourable David Hurley, Companion of the Order of Australia, Distinguished Service Cross, (Retired), Governor of the State of New South Wales in the Commonwealth of Australia

I, General The Honourable David Hurley AC DSC (Ret'd), Governor of the State of New South Wales in the Commonwealth of Australia, with the advice of the Executive Council, on the recommendation of the Minister

for Family and Community Services, and in pursuance of section 13 of the *Roads Act 1993*, do, by this my Proclamation, dedicate as public road the land referred to in the Schedule of this Proclamation.

Signed and sealed at Sydney, this 14th day of October 2015.

By His Excellency's Command,

THE HON. BRAD HAZZARD MP Minister for Family and Community Services Minister for Social Housing

GOD SAVE THE QUEEN!

SCHEDULE

The Land shown as road widening at Clarence Street on the plan of land at Blacktown, in the Local Government Area of Blacktown, Parish of Prospect, County of Cumberland registered in the Land and Property Information NSW as Deposited Plan No.842574.

HOUSING ACT 2001

ROADS ACT 1993

PROCLAMATION

His Excellency General The Honourable David Hurley, Companion of the Order of Australia, Distinguished Service Cross, (Retired), Governor of the State of New South Wales in the Commonwealth of Australia

I, General The Honourable David Hurley AC DSC (Ret'd), Governor of the State of New South Wales in the Commonwealth of Australia, with the advice of the Executive Council, on the recommendation of the Minister for Family and Community Services, and in pursuance of section 13 of the *Roads Act 1993*, do, by this my Proclamation, dedicate as public road the land referred to in the Schedule of this Proclamation.

Signed and sealed at Sydney, this 14th day of October 2015.

By His Excellency's Command,

THE HON. BRAD HAZZARD MP Minister for Family and Community Services Minister for Social Housing

GOD SAVE THE QUEEN!

SCHEDULE

The Land shown as road widening of a splay corner at the corner of Hassall Street and Mowle Street on the plan of land at Westmead in the Local Government Area of Holroyd, Parish of St John, County of Cumberland registered in the Land and Property Information NSW as Deposited Plan No.803973.

HOUSING ACT 2001

ROADS ACT 1993

PROCLAMATION

His Excellency General The Honourable David Hurley, Companion of the Order of Australia, Distinguished Service Cross, (Retired), Governor of the State of New South Wales in the Commonwealth of Australia

I, General The Honourable David Hurley AC DSC (Ret'd), Governor of the State of New South Wales in the Commonwealth of Australia, with the advice of the Executive Council, on the recommendation of the Minister for Family and Community Services, and in pursuance of section 13 of the *Roads Act 1993*, do, by this my Proclamation, dedicate as public road the land referred to in the Schedule of this Proclamation.

Signed and sealed at Sydney, this 14th day of October 2015.

By His Excellency's Command,

The Hon. Brad Hazzard MP Minister for Family and Community Services Minister for Social Housing

GOD SAVE THE QUEEN!

The Land shown as Morris Street and Ewin Close on the plan of land at Ulladulla, in the Local Government Area of Shoalhaven, Parish of Ulladulla, County of St. Vincent registered in the Land and Property Information NSW as Deposited Plan No. 736154.

HOUSING ACT 2001

ROADS ACT 1993

PROCLAMATION

His Excellency General The Honourable David Hurley, Companion of the Order of Australia, Distinguished Service Cross, (Retired), Governor of the State of New South Wales in the Commonwealth of Australia

I, General The Honourable David Hurley AC DSC (Ret'd), Governor of the State of New South Wales in the Commonwealth of Australia, with the advice of the Executive Council, on the recommendation of the Minister for Family and Community Services, and in pursuance of section 13 of the *Roads Act 1993*, do, by this my Proclamation, dedicate as a public road the land referred to in the Schedule of this Proclamation.

Signed and sealed at Sydney, this 14th day of October 2015.

By His Excellency's Command,

THE HON. BRAD HAZZARD MP Minister for Family and Community Services Minister for Social Housing

GOD SAVE THE QUEEN!

SCHEDULE

The Land shown as Hargreaves Crescent and Twynam Court on the plan of land at Young, in the Local Government area of Young, Parish of Young, County of Monteagle registered in the Land and Property Information NSW as Deposited Plan No. 817978.

HOUSING ACT 2001

ROADS ACT 1993

PROCLAMATION

His Excellency General The Honourable David Hurley, Companion of the Order of Australia, Distinguished Service Cross, (Retired), Governor of the State of New South Wales in the Commonwealth of Australia

I, General The Honourable David Hurley AC DSC (Ret'd), Governor of the State of New South Wales in the Commonwealth of Australia, with the advice of the Executive Council, on the recommendation of the Minister for Family and Community Services, and in pursuance of section 13 of the *Roads Act 1993*, do, by this my Proclamation, dedicate as public road the land referred to in the Schedule of this Proclamation.

Signed and sealed at Sydney, this 14th day of October 2015

By His Excellency's Command,

Brad Hazzard MP Minister for Family and Community Services Minister for Social Housing

GOD SAVE THE QUEEN!

SCHEDULE

The Land shown as Fisher Street, Deakin Crescent and Hughes Street on the plan of land at Taree, in the Local Government Area of Greater Taree, Parish of Taree, County of Macquarie registered in the Land and Property Information NSW as Deposited Plan No. 788665 and 793279.

TRANSPORT ADMINISTRATION ACT 1988

LAND ACQUISITION (JUST TERMS COMPENSATION) ACT 1991

Notice of Compulsory Acquisition of Land in the Local Government Area of North Sydney

Transport for NSW by its delegate declares, with the approval of His Excellency the Governor, that the land described in the Schedule below is acquired by compulsory process under the provisions of the *Land Acquisition* (Just Terms Compensation) Act 1991 as authorised by clause 11 of Schedule 1 of the Transport Administration Act 1988 for the purposes of the Transport Administration Act 1988.

Rodd Staples Program Director Sydney Metro Transport for NSW

SCHEDULE

All that piece of land situated in the Local Government Area of North Sydney, Parish of Willoughby and County of Cumberland shown as Lot 1 in DP1223850 identified in the plan of acquisition registered at Land and Property Information NSW, being part of the land in Certificate of Title CP/SP52547 and said to be in the possession of The Owners – Strata Plan No. 52547, and the whole of the land in Certificate of Title 1/SP52547 and said to be in the possession of the possession of Transport for NSW.

The part of the said land that is not common property (being Lot 1 in SP52547) is excluded from the strata scheme that is based on Strata Plan 52547.

(Transport for NSW Document Number: SM16/09474 A5790800)

TRANSPORT ADMINISTRATION ACT 1988

LAND ACQUISITION (JUST TERMS COMPENSATION) ACT 1991

Notice of Compulsory Acquisition of Land in the Local Government Area of North Sydney

Transport for NSW by its delegate declares, with the approval of His Excellency the Governor, that the land described in the schedule below is acquired by compulsory process under the provisions of the *Land Acquisition* (Just Terms Compensation) Act 1991 as authorised by clause 11 of Schedule 1 of the Transport Administration Act 1988 for the purposes of the Transport Administration Act 1988.

Rodd Staples Program Director Sydney Metro Transport for NSW

SCHEDULE

All that piece of land situated in the Local Government Area of North Sydney, Parish of Willoughby and County of Cumberland, comprising Lot A in DP 374468 and Lot B in DP 374468, being the whole of the land in Certificates of Title A/374468 and B/374468, said to be in the possession of D & A Oxley Pty Ltd ACN 165 644 388 (registered proprietor) and Commonwealth Bank of Australia (mortgagee).

(Transport for NSW Document Number: SM16/09472 and A5722002)

TRANSPORT ADMINISTRATION ACT 1988

LAND ACQUISITION (JUST TERMS COMPENSATION) ACT 1991

Notice of Compulsory Acquisition of Land in the Local Government Area of North Sydney

Transport for NSW by its delegate declares, with the approval of His Excellency the Governor, that the land described in Schedule 1 below, excepting the interests in land described in Schedule 2 below, is acquired by compulsory process under the provisions of the *Land Acquisition (Just Terms Compensation) Act 1991* as authorised by clause 11 of Schedule 1 of the *Transport Administration Act 1988* for the purposes of the *Transport Administration Act 1988*.

Rodd Staples Program Director Sydney Metro Transport for NSW

All that piece of land situated in the Local Government Area of North Sydney, Parish of Willoughby and County of Cumberland, comprising Lot 1 in SP71539, being the whole of land in Certificate of Title 1/SP71539, said to be in the possession of Haigouhii Sariyan and Garbis Sariyan (registered proprietors) Commonwealth Bank of Australia (mortgagee) and European Design Pty Ltd (lessee).

All that piece of land situated in the Local Government Area of North Sydney, Parish of Willoughby and County of Cumberland, comprising Lot 2 in SP71539, being the whole of land in Certificate of Title 2/SP71539, said to be in the possession of Haigouhii Sariyan and Garbis Sariyan (registered proprietors) Commonwealth Bank of Australia (mortgagee) and ABC Discount Carpets Pty Ltd (lessee)

SCHEDULE 2

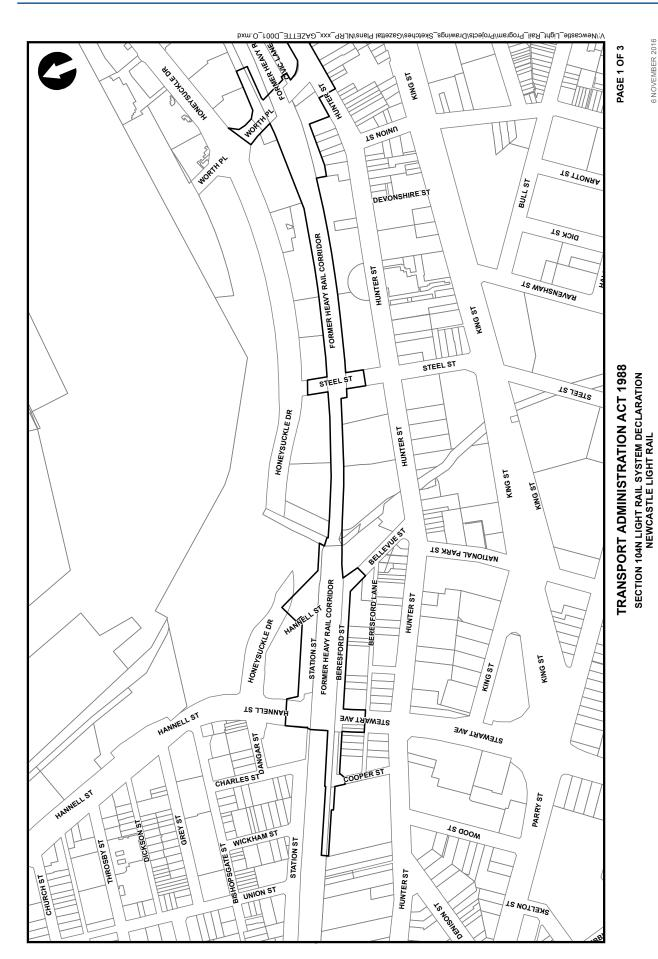
Registered lease AI986417K to European Design Pty Ltd.

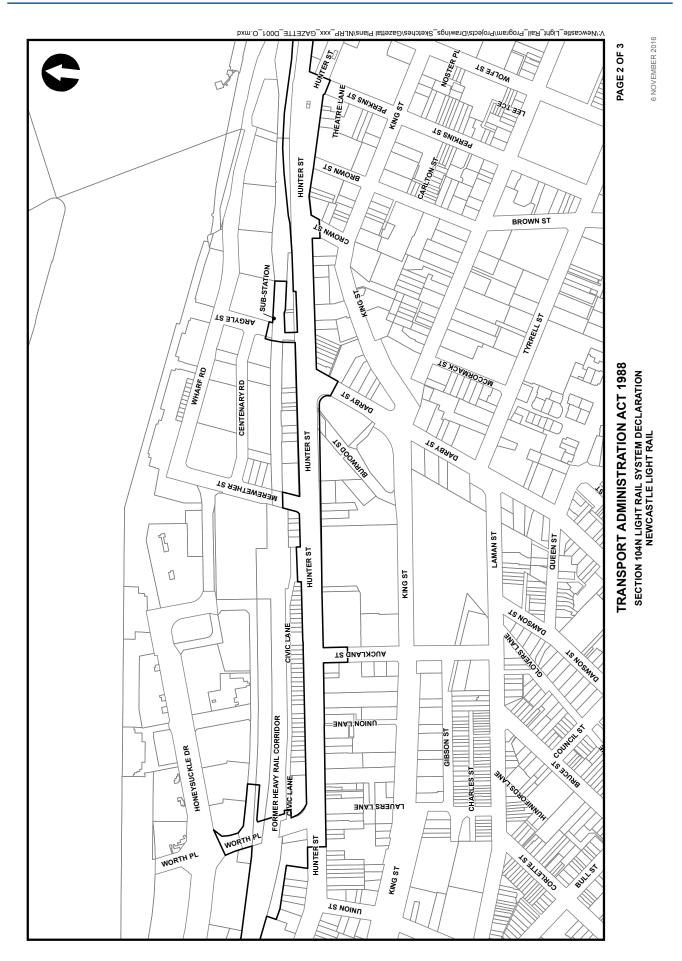
(Transport for NSW Document Number: SM16/08013 A5764806)

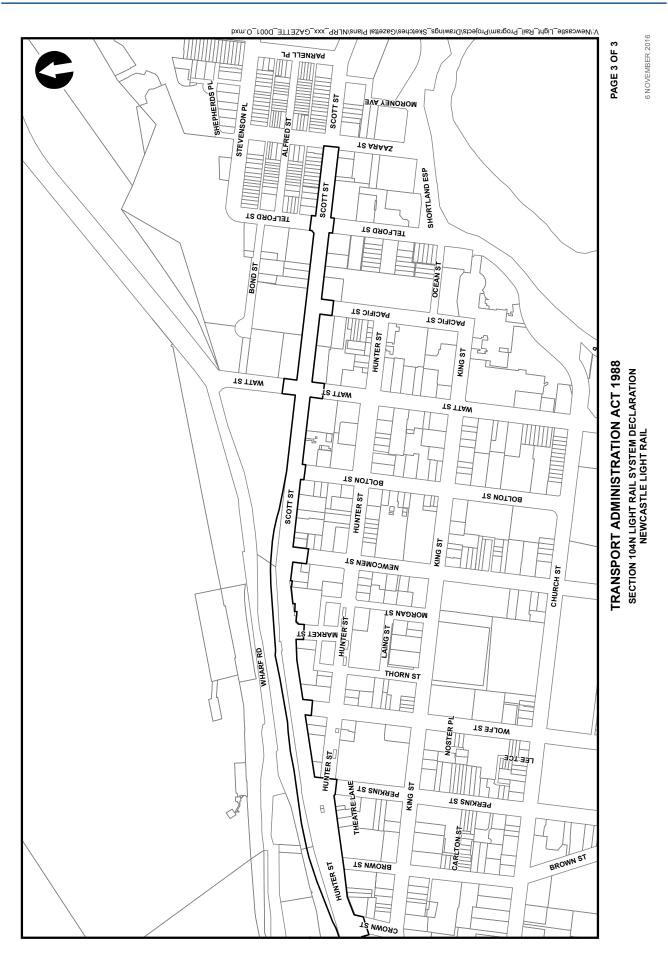
TRANSPORT ADMINISTRATION (GENERAL) REGULATION 2013

Clause 82B Declaration of Newcastle Light Rail System

THE following map comprising three sheets is a copy of the map marked "Section 104N Light Rail System Declaration Newcastle Light Rail" required to be published by Transport for NSW in the Gazette under clause 82B(2) of the *Transport Administration (General) Regulation 2013*.







COUNCIL NOTICES

BEGA VALLEY SHIRE COUNCIL

ERRATUM

In the New South Wales Government Gazette of 3 February 2017, folio 313, under the heading of BEGA VALLEY SHIRE COUNCIL, LOCAL GOVERNMENT ACT 1993, LAND ACQUISITION (JUST TERMS COMPENSATION) ACT 1991, NOTICE OF COMPULSORY ACOUISITION OF LAND and relating to Crown land with the following reference in the Schedule:

Proposed easement for overhead electricity 3 wide within Lots 2 and 3 DP1216534

should read:

Proposed easement for underground electricity 3 wide within Lots 2 and 3 DP1216534

A Woodley, Acting General Manager, Bega Valley Shire Council, PO Box 492 Bega NSW 2550

COFFS HARBOUR CITY COUNCIL

ROADS ACT 1993

Naming of Roads

Notice is hereby given that Coffs Harbour City Council, pursuant to section 162 of the Roads Act 1993, has officially named the road(s) as shown hereunder:

Name	Locality	
BROTHERS DRIVE	Emerald Beach	
Description		
Off Solitary Islands Way		

Off Solitary Islands way

STEPHEN MCGRATH, General Manager, Coffs Harbour City Council, Locked Bag 155, COFFS HARBOUR NSW 2450 GNB Ref: 0025

[9013]

[9012]

FEDERATION COUNCIL

ERRATUM

In the notice referring to the Naming of Public Roads in the Corowa Local Government Area, Folio 3392 and 3393, 27 May 2011, the road name Warmata Road was incorrectly spelt. The correct spelling for this road name is Warmatta Road. This notice corrects that error. [9014]

MAITLAND CITY COUNCIL

ROADS ACT 1993

Naming of Roads

Notice is hereby given that Maitland City Council, pursuant to section 162 of the Roads Act 1993, has officially named the road(s) as shown hereunder:

Name	Locality
RED ARROW CLOSE	Chisholm

Description From the intersection of Nighthawk Way and Swiftwing Close turn left and travel south along Swiftwing Close. Take the first corner on the right into Red Arrow Close.

DAVID EVANS, General Manager, Maitland City Council, 285-287 High Street, MAITLAND NSW 2320 GNB Ref: 0013 [9015]

THE HILLS SHIRE COUNCIL

ROADS ACT 1993

Naming of Roads

Notice is hereby given that The Hills Shire Council, pursuant to section 162 of the Roads Act 1993, has officially named the road(s) as shown hereunder:

Locality
Kellyville

Description

Extending in a north easterly direction into Lot 121 DP 1212432 from Kooraban Crescent turning in a crescent shape direction before meeting Kooraban Crescent again further down the road.

Name	Locality
NEST HILL APPROACH	Kellyville
Description	

Extending in a north easterly direction from Stringer Road into Lot 3 DP 203947 ending in a cul-de-sac

DAVE WALKER, General Manager, The Hills Shire Council, 3 Columbia Court, BAULKHAM HILLS NSW 2153 GNB Ref: 0024 [9016]

WARRUMBUNGLE SHIRE COUNCIL

ROADS ACT 1993

Naming of Roads

Notice is hereby given that Warrumbungle Shire Council, pursuant to section 162 of the Roads Act 1993, has officially named the road(s) as shown hereunder:

Name	Locality
VINEGAROY ROAD	-
Description	

Intersection of Golden Highway to intersection of Binnia Street (Black Stump Way MR55). Road is currently sign posted as Vinegaroy Road on the Golden Highway.

STEVE LOANE, General Manager, Warrumbungle Shire Council, PO Box 191, 14-22 John Street, **COONABARABRAN NSW 2357** GNB Ref: 0307

[9017]