

Government Gazette

of the State of
New South Wales
Number 38
Friday, 24 March 2017

The New South Wales Government Gazette is the permanent public record of official notices issued by the New South Wales Government. It also contains local council and other notices and private advertisements.

The Gazette is compiled by the Parliamentary Counsel's Office and published on the NSW legislation website (www.legislation.nsw.gov.au) under the authority of the NSW Government. The website contains a permanent archive of past Gazettes.

To submit a notice for gazettal – see Gazette Information.

GOVERNMENT NOTICES

Miscellaneous Instruments

HEALTH INSURANCE LEVIES ACT 1982

NOTICE OF PRESCRIBED RATE

Pursuant to the *Health Insurance Levies Act 1982*, the prescribed rate for the purposes of the Act for the period commencing on 1 April 2017 will be \$1.49.

Stephen R Brady Chief Commissioner of State Revenue

16 March 2017

Roads and Maritime Notices

ROADS ACT 1993

Notice of Dedication of Land as Public Road at Mayfield in the Newcastle City Council Area

Roads and Maritime Services, by its delegate, dedicates the land described in the schedule below as public road under section 10 of the *Roads Act 1993*.

K DURIE

Manager, Compulsory Acquisition & Road Dedication Roads and Maritime Services

Schedule

All those pieces or parcels of land situated in the Newcastle City Council area, Parish of Newcastle and County of Northumberland, shown as

Lot 1 Deposited Plan 523584;

Lots 1, 7, 8 and 9 Deposited Plan 230015;

Lots 1 to 10 inclusive Deposited Plan 228794;

Lot 1 Deposited Plan 546598; and

Lots 4 and 5 Deposited Plan 232423.

(RMS Papers: SF2015/112612; RO SF2015/006341)

ROADS ACT 1993

Notice of Dedication of Land as Public Road at Terrigal in the Central Coast Council Area

Roads and Maritime Services, by its delegate, dedicates the land described in the schedule below as public road under section 10 of the *Roads Act 1993*.

K DURIE

Manager, Compulsory Acquisition & Road Dedication Roads and Maritime Services

Schedule

All those pieces or parcels of land situated in the Central Coast Council area, Parish of Kincumber and County of Northumberland, shown as:

Lots 20, 23 and 24 Deposited Plan 1187594; and

Lot 28 Deposited Plan 1223375.

(RMS Papers: SF2017/060906; RO SF2012/049276)

ROADS ACT 1993

Notice of Dedication of Land as Public Road at Llandilo in the Penrith City Council Area

Roads and Maritime Services, by its delegate, dedicates the land described in the schedule below as public road under section 10 of the *Roads Act 1993*.

K DURIE

Manager, Compulsory Acquisition & Road Dedication Roads and Maritime Services

Schedule

All that piece or parcel of land situated in the Penrith City Council area, Parish of Londonderry and County of Cumberland, delineated for acquisition in RMS Plan 0154 083 SS 0105 and shown therein to have the area of 35 perches.

(RMS Papers: SF2017/060985; RO SF2013/005019)

ROADS ACT 1993

Notice of Dedication of Land as Public Road at Kanwal in the Central Coast Council Area

Roads and Maritime Services, by its delegate, dedicates the land described in the schedule below as public road under section 10 of the *Roads Act 1993*.

K DURIE

Manager, Compulsory Acquisition & Road Dedication Roads and Maritime Services

Schedule

All that piece or parcel of land situated in the Central Coast Council area, Parish of Munmorah and County of Northumberland, shown as Lot 2 Deposited Plan 1223721.

(RMS Papers: SF2014/080501; RO SF2014/064804)

ROADS ACT 1993

Notice of Dedication of Land as Public Road at Beresfield in the Newcastle City Council Area

Roads and Maritime Services, by its delegate, dedicates the land described in the schedule below as public road under section 10 of the *Roads Act 1993*.

K DURIE

Manager, Compulsory Acquisition & Road Dedication Roads and Maritime Services

Schedule

All those pieces or parcels of land situated in the Newcastle City Council area, Parish of Alnwick and County of Northumberland, shown as Lots 11 and 12 Deposited Plan 1051613 and Lots 25 to 29 inclusive Deposited Plan 1070843.

(RMS Papers: SF2017/037529; RO SF2015/006341)

ROADS ACT 1993

LAND ACQUISITION (JUST TERMS COMPENSATION) ACT 1991

Notice of Compulsory Acquisition of Land at Kingsgrove in the Georges River Council Area, at Kingsgrove, Bardwell Park, and Bardwell Valley in the Bayside Council Area, at Sydenham in the Inner West Council Area and at Kingsgrove in the Canterbury-Bankstown Council Area

Roads and Maritime Services by its delegate declares, with the approval of His Excellency the Governor, that the land described in the schedule below is acquired by compulsory process under the provisions of the *Land Acquisition (Just Terms Compensation) Act 1991* for the purposes of the *Roads Act 1993*.

K DURIE

Manager, Compulsory Acquisition & Road Dedication Roads and Maritime Services

Schedule

All those pieces or parcels of land situated in the Georges River Council area, Bayside Council area, Inner West Council area, and Canterbury-Bankstown Council area, Parishes of St George and Petersham and County of Cumberland, shown as:

Lots 51 and 72 Deposited Plan 1227067, being parts of the land in Certificate of Title 29/15660, Lots 52 and 73 Deposited Plan 1227067, being parts of the land in Certificate of Title 28/15660, Lots 53 and 74 Deposited Plan 1227067, being parts of the land in Certificate of Title 27/15660, Lots 54 and 75 Deposited Plan 1227067, being parts of the land in Certificate of Title 26/15660, Lots 55 and 76 Deposited Plan 1227067, being parts of the land in Certificate of Title 25/15660, and Lots 56 and 77 Deposited Plan 1227067, being parts of the land in Certificate of Title 24/15660, and said to be in the possession of One Ar Pty Ltd (registered proprietor) and Perpetual Trustee Company Limited (mortgagee);

Lots 71 and 92 Deposited Plan 1227067, being parts of the land in Certificate of Title 1/669192 and said to be in the possession of The Minister for Public Works;

Lots 57 and 78 Deposited Plan 1227067, being parts of the land in Certificate of Title 23/15660 and said to be in the possession of Brendon James Baker and Christopher Robert Sinclair (registered proprietors) and Commonwealth Bank of Australia (mortgagee);

Lots 58 and 79 Deposited Plan 1227067, being parts of the land in Certificate of Title 22/15660 and said to be in the possession of Geoffrey James Robinson and Sandra Lee Hart-Robinson (registered proprietors) and Westpac Banking Corporation (mortgagee);

Lots 59 and 80 Deposited Plan 1227067, being parts of the land in Certificate of Title 21/15660 and said to be in the possession of Glenn Thomas and Sonya Thomas;

Lots 60 and 81 Deposited Plan 1227067, being parts of the land in Certificate of Title 20/15660 and said to be in the possession of Merwan Salameh, Khaled Salameh, Jamal Salameh and Anna Salameh;

Lots 61 and 82 Deposited Plan 1227067, being parts of the land in Certificate of Title 19/15660 and said to be in the possession of Evangelia Sfikas (registered proprietor) and Signaction Pty Limited and B Baker Holdings Pty Limited (lessee);

Lots 63 to 69 inclusive and Lots 84 to 90 inclusive Deposited Plan 1227067, being parts of the land in Certificate of Title Auto Consol 5740-66 and said to be in the possession of Dimitrios Chalkiotis, Helen Chalkiotis, Panagiotis Chalkiotis and Socrates Chalkiotis;

Lots 70 and 91 Deposited Plan 1227067, being parts of the land in Certificate of Title 419/752056 and said to be in the possession of Dimitrios Chalkiotis, Helen Chalkiotis, Panagiotis Chalkiotis and Socrates Chalkiotis;

Lots 45 and 64 Deposited Plan 1226831, being parts of the land in Deed of Conveyance Book 2 Number 825 and said to be in the possession of Bayside Council;

Lots 47 and 66 Deposited Plan 1226831, being parts of the land in Certificate of Title 1/663245 and said to be in the possession of Eng Goodarzi (registered proprietor) and St George Bank Limited (mortgagee);

Lots 49 and 68 Deposited Plan 1226831, being parts of the land in Certificate of Title 3/1229245 and said to be in the possession of Bill Lee;

Lots 50 and 69 Deposited Plan 1226831, being parts of the land in Certificate of Title 1/571823 and said to be in the possession of David Siu Kin Wong (registered proprietor) and National Australia Bank Limited (mortgagee);

Lots 48, 55, 67 and 74 Deposited Plan 1226831, being parts of the land in Certificate of Title Auto Consol 7233-248 and said to be in the possession of Michael Melfi and Kirsty Ann Melfi (registered proprietors) and National Australia Bank Limited (mortgagee);

Lots 46 and 65 Deposited Plan 1226831, being parts of the land in Certificate of Title Auto Consol 10561-36 and said to be in the possession of Bayside Council;

Lots 52 and 71 Deposited Plan 1226831, being parts of the land in Certificate of Title 11/15431 and said to be in the possession of Hendo Erwanto Kusen and Ernawati Kusen (registered proprietors) and Westpac Banking Corporation (mortgagee);

Lots 51 and 70 Deposited Plan 1226831, being parts of the land in Certificate of Title CP/SP65981 and said to be in the possession of The Owners – Strata Plan No 65981;

Lots 53 and 72 Deposited Plan 1226831, being parts of the land in Certificate of Title 10/15431 and said to be in the possession of Michael Melfi (registered proprietor) and National Australia Bank Limited (mortgagee);

Lots 56 and 75 Deposited Plan 1226831, being parts of the land in Certificate of Title 8/15431 and said to be in the possession of Ty Tran and Patricia Sea Cheng Tran;

Lots 54 and 73 Deposited Plan 1226831, being parts of the land in Certificate of Title A/440526 and said to be in the possession of Ardelia Subrata and Nathania Subrata (registered proprietors) National Australia Bank Limited (mortgagee) and Benny Subrata and Wahjuni Santoso (caveators);

Lots 57 and 76 Deposited Plan 1226831, being parts of the land in Certificate of Title 2/571823 and said to be in the possession of Kalliope Enriquez;

Lots 101 and 102 Deposited Plan 1225495, being parts of the land in Certificate of Title 1/1132188 and said to be in the possession of Rail Corporation of New South Wales;

Lots 38 and 55 Deposited Plan 1226622, being parts of the land in Certificate of Title 9/1068869 and said to be in the possession of Bayside Council;

Lots 39 and 56 Deposited Plan 1226622, being parts of the land in Certificate of Title 1/662937 and said to be in the possession of Bayside Council;

Lots 40 and 57 Deposited Plan 1226622, being parts of the land in Certificate of Title 5/504377 and said to be in the possession of Eric Emmanuel Passaris;

Lots 41 and 58 Deposited Plan 1226622, being parts of the land in Certificate of Title 7/504379 and said to be in the possession of Peter James Kelly;

Lots 42 and 59 Deposited Plan 1226622, being parts of the land in Certificate of Title 9/504380 and said to be in the possession of Yuk Sang Wu and Wai Fan Wu (registered proprietors) and St George Bank Limited (mortgagee);

Lots 43, 44, 60 and 61 Deposited Plan 1226622, being parts of the land in Certificate of Title Auto Consol 7345-22 and said to be in the possession of Corey Adam Divola and Melissa Jayne Divola (registered proprietors) and ING Bank (Australia) Limited (mortgagee);

Lots 49, 50, 66 and 67 Deposited Plan 1226622, being parts of the land in Certificate of Title Auto Consol 7345-21 and said to be in the possession of Hok Keung Yu and Yau Kiu Cheung (registered proprietors) and National Australia Bank Limited (mortgagee);

Lots 45 and 62 Deposited Plan 1226622, being parts of the land in Certificate of Title 4/504378 and said to be in the possession of Lam Que Hoang and Trang Le Hoang (registered proprietors) and Westpac Banking Corporation (mortgagee);

Lots 46 and 63 Deposited Plan 1226622, being parts of the land in Certificate of Title 6/504377 and said to be in the possession of Sausan Tafech and Emile Toufic Tafech (registered proprietors) and ING Bank (Australia) Limited (mortgagee);

Lots 47 and 64 Deposited Plan 1226622, being parts of the land in Certificate of Title 8/504379 and said to be in the possession of Thomas Helmut Nolte and Zewdi Nolte (registered proprietors) and St George Bank Limited (mortgagee);

Lots 48 and 65 Deposited Plan 1226622, being parts of the land in Certificate of Title 10/504380 and said to be in the possession of Bruce John Comline and Catherine Rose Comline;

Lots 78 and 86 Deposited Plan 1226818, being parts of the land in Certificate of Title 32/15431 and said to be in the possession of Robert Matthew Townsend and Annette Maree Townsend (registered proprietors) and Westpac Banking Corporation (mortgagee);

Lots 79 and 87 Deposited Plan 1226818, being parts of the land in Certificate of Title 31/15431 and said to be in the possession of Theo Ioakimidis;

Lots 81 and 89 Deposited Plan 1226818, being parts of the land in Certificate of Title 1/432972 and said to be in the possession of Feng Mei Luo and Shui Kat Tsang;

Lots 80 and 88 Deposited Plan 1226818, being parts of the land in Certificate of Title 30/15431 and said to be in the possession of Kusuma Suryawan and Lieliawati Thio (registered proprietors) and Westpac Banking Corporation (mortgagee);

Lots 83 and 91 Deposited Plan 1226818, being parts of the land in Certificate of Title 44/15431 and said to be in the possession of Nawaporn Intamanon (registered proprietors) and Suncorp-Metway Limited (mortgagee);

Lots 85 and 93 Deposited Plan 1226818, being parts of the land in Certificate of Title 1/432231 and said to be in the possession of Flocerfina Nucum Valencia (registered proprietor), Australia and New Zealand Banking Group Limited (mortgagee) and Renato Valencia (caveator);

Lots 84 and 92 Deposited Plan 1226818, being parts of the land in Certificate of Title 45/15431 and said to be in the possession of Mark North and Elizabeth Mary North (registered proprietors) and St George Bank Limited (mortgagee);

Lots 37 and 44 Deposited Plan 1225921, being parts of the land in Certificate of Title 19/16353 and said to be in the possession of Yi Ying and Guo Qiang Lu (registered proprietors) and Commonwealth Bank of Australia (mortgagee);

Lots 38 and 45 Deposited Plan 1225921, being parts of the land in Certificate of Title 20/16353 and said to be in the possession of Jiu Kang Chen and Yue Gui Huang;

Lots 39 and 46 Deposited Plan 1225921, being parts of the land in Certificate of Title 21/16353 and said to be in the possession of Michael Krishna Nair and Jodie Ann Nair (registered proprietors) and Commonwealth Bank of Australia (mortgagee);

Lots 40 and 47 Deposited Plan 1225921, being parts of the land in Certificate of Title 22/16353 and said to be in the possession of William Blackwood Keats;

Lots 42 and 49 Deposited Plan 1225921, being parts of the land in Certificate of Title 23/16353 and said to be in the possession of Peter Gabriel (registered proprietor) and Commonwealth Bank of Australia (mortgagee);

Lots 39, 40, 41, 67, 68 and 69 Deposited Plan 1227231, being parts of the land in Certificate of Title Auto Consol 5239-156 and said to be in the possession of Bayside Council (registered proprietor) and Registrar General (caveator);

Lots 37, 38, 51, 65, 66 and 79 Deposited Plan 1227231, being parts of the land in Certificate of Title Auto Consol 6647-67 and said to be in the possession of Bayside Council;

Lots 35, 36, 63 and 64 Deposited Plan 1227231, being parts of the land in Certificate of Title Auto Consol 6558-110 and said to be in the possession of Peter Papadopoulos and Anne Christine Papadopoulos;

Lots 34 and 62 Deposited Plan 1227231, being parts of the land in Certificate of Title 36/16044 and said to be in the possession of Ottavio Di Benedetto and Flora Di Benedetto (registered proprietors) and National Australia Bank Limited (mortgagee);

Lots 33 and 61 Deposited Plan 1227231, being parts of the land in Certificate of Title 37/16044 and said to be in the possession of John Charles Jennings and Lynette Ann Dunford;

Lots 50 and 78 Deposited Plan 1227231, being parts of the land in Certificate of Title 52/16044 and said to be in the possession of Anna Ancora (registered proprietor) and St George Bank Limited (mortgagee);

Lots 32 and 60 Deposited Plan 1227231, being parts of the land in Certificate of Title 38/16044 and said to be in the possession of Anthony Charles Ashby and Margaret Ann Ashby;

Lots 49 and 77 Deposited Plan 1227231, being parts of the land in Certificate of Title 51/16044 and said to be in the possession of James George Kospetas (registered proprietor) and Commonwealth Bank of Australia (mortgagee);

Lots 31 and 59 Deposited Plan 1227231, being parts of the land in Certificate of Title 39/16044 and said to be in the possession of Peter George Hingee and Robyn Ivy Hingee;

Lots 48 and 76 Deposited Plan 1227231, being parts of the land in Certificate of Title 50/16044 and said to be in the possession of Karen Lee Wachholz (registered proprietor) and Australia and New Zealand Banking Group Limited (mortgagee);

Lots 30 and 58 Deposited Plan 1227231, being parts of the land in Certificate of Title 40/16044 and said to be in the possession of Evonne Kalafatas and Anthony Challita (registered proprietors) and Australia and New Zealand Banking Group Limited (mortgagee);

Lots 47 and 75 Deposited Plan 1227231, being parts of the land in Certificate of Title 49/16044 and said to be in the possession of Panagiotis Nouris (registered proprietor) and Bendigo and Adelaide Bank Limited and Investec Professional Finance Pty Ltd (mortgagees);

Lots 46 and 74 Deposited Plan 1227231, being parts of the land in Certificate of Title 48/16044 and said to be in the possession of Lia Yu (registered proprietor) and Westpac Banking Corporation (mortgagee);

Lots 45 and 73 Deposited Plan 1227231, being parts of the land in Certificate of Title 47/16044 and said to be in the possession of Joanne Louise Wong and Graeme Roy Wong (registered proprietors) and ING Bank (Australia) Limited (mortgagee);

Lots 44 and 72 Deposited Plan 1227231, being parts of the land in Certificate of Title 46/16044 and said to be in the possession of Edmond Elvis Santucci and Michelle Franco Santucci (registered proprietors) and Commonwealth Bank of Australia (mortgagee);

Lots 43 and 71 Deposited Plan 1227231, being parts of the land in Certificate of Title 45/16044 and said to be in the possession of Pengfei Cheng and Yiran Li;

Lots 42 and 70 Deposited Plan 1227231, being parts of the land in Certificate of Title 44/16044 and said to be in the possession of Hugh Seeto and Mary Seeto (registered proprietors) and Commonwealth Bank of Australia (mortgagee);

Lots 56 and 84 Deposited Plan 1227231, being parts of the land in Certificate of Title 114/16044 and said to be in the possession of Tonino Palumbo and Nicoleta Aurelia Palumbo (registered proprietors) and ING Bank (Australia) Limited (mortgagee);

Lots 55 and 83 Deposited Plan 1227231, being parts of the land in Certificate of Title 115/16044 and said to be in the possession of George Stamocostas and Danielle Nicole Stamocostas (registered proprietors) and Commonwealth Bank of Australia (mortgagee);

Lots 54 and 82 Deposited Plan 1227231, being parts of the land in Certificate of Title 116/16044 and said to be in the possession of Edward Maria Hollink and Wei Hua Feng (registered proprietors) and Commonwealth Bank of Australia (mortgagee);

Lots 53 and 81 Deposited Plan 1227231, being parts of the land in Certificate of Title 117/16044 and said to be in the possession of Uno Tonto and Asta Tonto;

Lots 39 and 64 Deposited Plan 1227131, being parts of the land in Certificate of Title 29/15625 and said to be in the possession of Robert John Russon and Adele Ruth Russon;

Lots 40 and 65 Deposited Plan 1227131, being parts of the land in Certificate of Title 30/15625 and said to be in the possession of Ciro Cesarano and Sandra Cesarano;

Lots 41 and 66 Deposited Plan 1227131, being parts of the land in Certificate of Title 31/15625 and said to be in the possession of Evangelos Anestis and Irene Anestis;

Lots 47 and 70 Deposited Plan 1227131, being parts of the land in Certificate of Title 56/15625 and said to be in the possession of Andrew Andronas and Sandra Nancey Andronas (registered proprietors) and Westpac Banking Corporation (mortgagee);

Lots 42 and 67 Deposited Plan 1227131, being parts of the land in Certificate of Title 32/15625 and said to be in the possession of John Savvakis and Antonia Savvakis (registered proprietors) and Permanent Custodians Limited (mortgagee);

Lots 48 and 71 Deposited Plan 1227131, being parts of the land in Certificate of Title 55/15625 and said to be in the possession of Joseph Zeitoun and Jennifer Ellen Zeitoun (registered proprietors) and National Australia Bank Limited (mortgagee);

Lots 43 and 68 Deposited Plan 1227131, being parts of the land in Certificate of Title 33/15625 and said to be in the possession of Romayne Shakespeare (registered proprietor) and Australia and New Zealand Banking Group Limited (mortgagee);

Lots 44 and 69 Deposited Plan 1227131, being parts of the land in Certificate of Title 34/15625 and said to be in the possession of Norman John Ayoub and Anna Lazarou (registered proprietors) and Arab Bank Australia Limited (mortgagee);

Lots 49 and 72 Deposited Plan 1227131, being parts of the land in Certificate of Title 54/15625 and said to be in the possession of David William King;

Lot 45 Deposited Plan 1227131, being part of the land in Certificate of Title 28/875394 and said to be in the possession of Glory Newcombe Forsythe;

Lots 50 and 73 Deposited Plan 1227131, being parts of the land in Certificate of Title 53/15625 and said to be in the possession of Gregory Leslie Harper and Linda Anne Harper (registered proprietors) and St George Bank Limited (mortgagee);

Lot 46 Deposited Plan 1227131, being part of the land in Certificate of Title 29/875394 and said to be in the possession of Julianne Helen Longhurst (registered proprietor) and Australia and New Zealand Banking Group Limited (mortgagee);

Lots 51 and 74 Deposited Plan 1227131, being parts of the land in Certificate of Title 52/15625 and said to be in the possession of Craig Andrew Stevens and Lisa Ann Westcott (registered proprietors) and Commonwealth Bank of Australia (mortgagee);

Lots 52 and 75 Deposited Plan 1227131, being parts of the land in Certificate of Title A/389213 and said to be in the possession of Elizabeth Patricia Conway;

Lots 54 and 77 Deposited Plan 1227131, being parts of the land in Certificate of Title 50/15625 and said to be in the possession of Christos Sofokleous and Brenda Emily Sofokleous (registered proprietors) and Suncorp-Metway Limited (mortgagee);

Lots 55 and 78 Deposited Plan 1227131, being parts of the land in Certificate of Title 701/1147777 and said to be in the possession of Michael Ross Henriques and Roula Seferlis (registered proprietors) and Commonwealth Bank of Australia (mortgagee);

Lots 56 and 79 Deposited Plan 1227131, being parts of the land in Certificate of Title 700/1147777 and said to be in the possession of John Naumovski and Elizabeth Naumovski (registered proprietors) and Commonwealth Bank of Australia (mortgagee):

Lots 57, 58, 80 and 81 Deposited Plan 1227131, being parts of the land in Certificate of Title Auto Consol 6222-87 and said to be in the possession of Chun Nin Franklin Choi;

Lots 59 and 82 Deposited Plan 1227131, being parts of the land in Certificate of Title 1/124254 and said to be in the possession of Bayside Council (registered proprietor) and The Registrar General (caveator);

Lot 60 Deposited Plan 1227131, being part of the land in Certificate of Title Auto Consol 8381-127 and said to be in the possession of Bayside Council (registered proprietor) and The Registrar General (caveator);

Lot 61 Deposited Plan 1227131, being part of the land in Certificate of Title 2/875393 and said to be in the possession of Bayside Council (registered proprietor) and The Registrar General (caveator);

Lots 35 and 36 Deposited Plan 1227131, being parts of the land in Certificate of Title 1/875400 and said to be in the possession of Bayside Council;

Lots 53 and 76 Deposited Plan 1227131, being parts of the land in Certificate of Title B/389213 and said to be in the possession of Bayside Council (registered proprietor) and The Registrar General (caveator);

Lots 201 and 202 Deposited Plan 1227065, being parts of the land in Certificate of Title Auto Consol 8367-2 and said to be in the possession of Bayside Council (registered proprietor) and The Registrar General and St George Bank Limited (caveators);

Lots 101 and 102 Deposited Plan 1227060, being parts of the land in Certificate of Title Auto Consol 7835-162 and said to be in the possession of Bayside Council (registered proprietor) and The Registrar General (caveator);

Lots 34 and 38 Deposited Plan 1226823, being parts of the land in Certificate of Title 1/552174 and said to be in the possession of Yong Tai Zhao and Gui Fang Shuai;

Lots 35 and 39 Deposited Plan 1226823, being parts of the land in Certificate of Title 2/552174 and said to be in the possession of Paul Richard Johnson and Loreena Ann Johnson (registered proprietors) and Citigroup Pty Limited (mortgagee);

Lots 36 and 40 Deposited Plan 1226823, being parts of the land in Certificate of Title A/102227 and said to be in the possession of Benjamin Paul Booler (registered proprietor) and Westpac Banking Corporation (mortgagee);

Lots 37 and 41 Deposited Plan 1226823, being parts of the land in Certificate of Title B/102227 and said to be in the possession of Lee Malcolm Sanders and Nadine Louise Frith (registered proprietors) and ING Bank (Australia) Limited (mortgagee);

Lots 25 and 29 Deposited Plan 1226822, being parts of the land in Certificate of Title 43/750 and said to be in the possession of Michael Christopher Ward (registered proprietor) and Westpac Banking Corporation (mortgagee);

Lots 26 and 30 Deposited Plan 1226822, being parts of the land in Certificate of Title 39/750 and said to be in the possession of Mario Sant;

Lots 27 and 31 Deposited Plan 1226822, being parts of the land in Certificate of Title 38/750 and said to be in the possession of Olga Wan-Sien Margherita Eileen Long (registered proprietor) and Newcastle Permanent Building Society Limited (mortgagee);

Lots 15 and 19 Deposited Plan 1226821, being parts of the land in Certificate of Title 5/878225 and said to be in the possession of Inner West Council;

Lots 16 and 20 Deposited Plan 1226821, being parts of the land in Certificate of Title 2/554466 and said to be in the possession of Inner West Council;

Lots 85 and 95 Deposited Plan 1225377, being parts of the land in Certificate of Title 3/878225 and said to be in the possession of Inner West Council;

Lots 29 and 57 Deposited Plan 1227231, being parts of the land in Certificate of Title 41/16044 and said to be in the possession of Maria Mexis (registered proprietor) and St George Bank Limited (mortgagee);

Lots 102 and 104 Deposited Plan 1226484, being parts of the bed of the former Wolli Creek and said to be in the possession of The State of New South Wales; and

Lots 103 and 105 Deposited Plan 1226484, being parts of the land in Certificate of Title 1/727968 and said to be in the possession of Transgrid (registered proprietor) and NSW Electricity Networks Operations Pty Limited (lessee).

(RMS papers: SF2016/259390; RO SF2016/072315)

Notice of Compulsory Acquisition of Land in the Local Government Area of Sydney

Transport for NSW by its delegate declares, with the approval of His Excellency the Governor, that the land described in the schedule below is acquired by compulsory process under the provisions of the *Land Acquisition* (*Just Terms Compensation*) *Act 1991* as authorised by clause 11 of Schedule 1 of the *Transport Administration Act 1988* for the purposes of the *Transport Administration Act 1988*.

TOM GELLIBRAND Deputy Program Director Sydney Metro Transport for NSW

SCHEDULE

All that piece of land situated in the Local Government Area of Sydney, Parish of St James and County of Cumberland, comprising Lot 1 in Deposited Plan 982663, being the whole of land in Certificate of Title Folio Identifier 1/982663, said to be in the ownership of Chrisanthe Mouroukas and Anastasia Mouroukas, but excluding from the acquisition:

- Dealing 379703 Cross Easements for Support affecting the party wall shown so burdened in Deposited Plan 982663:
- Monthly tenancy pursuant to Lease AF720247 to Rick Marinus Vermunt of the whole of the First and Second Floors, 44 Park Street, Sydney. Expired 30/6/2013; and
- Lease AI84713 to Hosny Hassan Ali Sayed of Ground Floor Shop, 44 Park Street, Sydney. Expires: 31/5/2017 and with an option to renew of four years.

(Transport for NSW Document Number: SM17/00262; A5937581)

TRANSPORT ADMINISTRATION ACT 1988 LAND ACQUISITION (JUST TERMS COMPENSATION) ACT 1991

Notice of Compulsory Acquisition of Land in the Local Government Area of Sydney

Transport for NSW by its delegate declares, with the approval of His Excellency the Governor, that the interest in land described in the schedule below is acquired by compulsory process under the provisions of the *Land Acquisition (Just Terms Compensation) Act 1991* as authorised by clause 11 of Schedule 1 of the *Transport Administration Act 1988*.

Tom Gellibrand Deputy Program Director Sydney Metro Transport for NSW

SCHEDULE 1

All that piece of land situated in the Local Government Area of Sydney, Parish of Alexandria and County of Cumberland, comprising Lot 4 in DP215751 being the whole of land in Folio Identifier 4/215751 said to be in the ownership of Transport for NSW, ABN 18 804 239 602.

(Transport for NSW Document Number: SM17/00299/A5868361)

Notice of Compulsory Acquisition of Land in the Local Government Area of Sydney

Transport for NSW by its delegate declares, with the approval of His Excellency the Governor, that the land described in the schedule below is acquired by compulsory process under the provisions of the *Land Acquisition* (Just Terms Compensation) Act 1991 as authorised by clause 11 of Schedule 1 of the Transport Administration Act 1988 for the purposes of the Transport Administration Act 1988.

Tom Gellibrand Deputy Program Director Sydney Metro Transport for NSW

SCHEDULE

All that piece of land situated in the Local Government Area of Sydney, Parish of Alexandria and County of Cumberland, comprising Lot 5 in Deposited Plan 215751, being the whole of land in Certificate of Title Folio Identifier 5/215751, said to be in the ownership of Parnell Strathfield Pty Limited ACN 153 795 567.

(Transport for NSW Document Number: SM17/00299/A5868364)

TRANSPORT ADMINISTRATION ACT 1988 LAND ACQUISITION (JUST TERMS COMPENSATION) ACT 1991

Notice of Compulsory Acquisition of Land in the Local Government Area of Sydney

Transport for NSW by its delegate declares, with the approval of His Excellency the Governor, that the land described in the schedule below is acquired by compulsory process under the provisions of the *Land Acquisition* (*Just Terms Compensation*) *Act 1991* as authorised by clause 11 of Schedule 1 of the *Transport Administration Act 1988* for the purposes of the *Transport Administration Act 1988*.

Tom Gellibrand Deputy Program Director Sydney Metro Transport for NSW

SCHEDULE

All that piece of land situated in the Local Government Area of Sydney, Parish of Alexandria and County of Cumberland, comprising Lot 1 in Deposited Plan 814205, being the whole of land in Certificate of Title Folio Identifier 1/814205, said to be in the ownership of Lymquartz Pty. Limited ACN 003 508 450.

(Transport for NSW Document Number SM17/00299/A5868360)

TRANSPORT ADMINISTRATION ACT 1988 LAND ACQUISITION (JUST TERMS COMPENSATION) ACT 1991

Notice of Compulsory Acquisition of Land in the Local Government Area of Sydney

Transport for NSW by its delegate declares, with the approval of His Excellency the Governor, that the land described in the schedule below is acquired by compulsory process under the provisions of the *Land Acquisition* (*Just Terms Compensation*) *Act 1991* as authorised by clause 11 of Schedule 1 of the *Transport Administration Act 1988* for the purposes of the *Transport Administration Act 1988*.

Tom Gellibrand Deputy Program Director Sydney Metro Transport for NSW

SCHEDULE

All that piece of land situated in the Local Government Area of Sydney, Parish of Alexandria and County of Cumberland, comprising Lot 12 in DP399757, being the whole of land in Certificate of Title Folio Identifier 12/399757, said to be in the ownership of Edgar Bragg & Sons Pty Ltd ACN 000 073 549, **but excluding from the acquisition** covenant G586575.

(Transport for NSW Document Number: SM17/00299/A5866044)

Notice of Compulsory Acquisition of Land in the Local Government Area of Sydney

Transport for NSW by its delegate declares, with the approval of His Excellency the Governor, that the land described in the schedule below is acquired by compulsory process under the provisions of the *Land Acquisition* (*Just Terms Compensation*) *Act 1991* as authorised by clause 11 of Schedule 1 of the *Transport Administration Act 1988* for the purposes of the *Transport Administration Act 1988*.

Tom Gellibrand Deputy Program Director Sydney Metro Transport for NSW

SCHEDULE

All that piece of land situated in the Local Government Area of Sydney, Parish of Alexandria and County of Cumberland, comprising Lot 1 in Deposited Plan 27454, being the whole of land in Certificate of Title Folio Identifier 1/27454, said to be in the ownership of Chris Christodoulou and Effie Christodoulou as joint tenants, **but excluding from the acquisition** right of carriageway G860000 appurtenant to the land above described affecting the land shown within Lots 4 and 10 inclusive in DP27454.)

(Transport for NSW Document Number: SM17/00299/A5865941)

TRANSPORT ADMINISTRATION ACT 1988 LAND ACQUISITION (JUST TERMS COMPENSATION) ACT 1991

Notice of Compulsory Acquisition of Land in the Local Government Area of Sydney

Transport for NSW by its delegate declares, with the approval of His Excellency the Governor, that the land described in the schedule below is acquired by compulsory process under the provisions of the *Land Acquisition* (*Just Terms Compensation*) *Act 1991* as authorised by clause 11 of Schedule 1 of the *Transport Administration Act 1988* for the purposes of the *Transport Administration Act 1988*.

Tom Gellibrand Deputy Program Director Sydney Metro Transport for NSW

SCHEDULE

All that piece of land situated in the Local Government Area of Sydney, Parish of Alexandria and County of Cumberland, comprising Lot 2 in Deposited Plan 27454, being the whole of land in Certificate of Title Folio Identifier 2/27454, said to be in the ownership of Tho Boon Lim and Maggie Lim as joint tenants.

(Transport for NSW Document Number: SM17/00299/A5865946)

TRANSPORT ADMINISTRATION ACT 1988 LAND ACQUISITION (JUST TERMS COMPENSATION) ACT 1991

Notice of Compulsory Acquisition of Land in the Local Government Area of Sydney

Transport for NSW by its delegate declares, with the approval of His Excellency the Governor, that the land described in the schedule below is acquired by compulsory process under the provisions of the *Land Acquisition* (*Just Terms Compensation*) *Act 1991* as authorised by clause 11 of Schedule 1 of the *Transport Administration Act 1988* for the purposes of the *Transport Administration Act 1988*.

Tom Gellibrand Deputy Program Director Sydney Metro Transport for NSW

SCHEDULE

All that piece of land situated in the Local Government Area of Sydney, Parish of Alexandria and County of Cumberland, comprising Lot 1 in Deposited Plan 996765, being the whole of land in Certificate of Title Folio identifier 1/996765, said to be in the ownership of Transport for NSW, ABN 18 804 239 602.

(Transport for NSW Document Number: SM17/00299/A5865960)

TRANSPORT ADMINISTRATION ACT 1988 LAND ACQUISITION (JUST TERMS COMPENSATION) ACT 1991

Notice of Compulsory Acquisition of Land in the Local Government Area of Sydney

Transport for NSW by its delegate declares, with the approval of His Excellency the Governor, that the land described in the schedule below is acquired by compulsory process under the provisions of the *Land Acquisition* (*Just Terms Compensation*) *Act 1991* as authorised by clause 11 of Schedule 1 of the *Transport Administration Act 1988* for the purposes of the *Transport Administration Act 1988*.

Tom Gellibrand Deputy Program Director Sydney Metro Transport for NSW

SCHEDULE

All that piece of land situated in the Local Government Area of Sydney, Parish of Alexandria and County of Cumberland, comprising Lot A in Deposited Plan 108312, Lot B in Deposited Plan 108312, Lot C in Deposited Plan 108312, Lot D in Deposited Plan 108312 and Lot E in Deposited Plan 108312, being the whole of land in Certificate of Title Auto Consol 7325-227, said to be in the ownership of Transport for NSW, ABN 18 804 239 602, **but excluding from the acquisition** cross easements D989195 affecting the party wall(s) shown in Vol 7325 Fol 227

(Transport for NSW Document Number: SM17/00299/A5866061)

TRANSPORT ADMINISTRATION ACT 1988 LAND ACQUISITION (JUST TERMS COMPENSATION) ACT 1991

Notice of Compulsory Acquisition of Land in the Local Government Area of Sydney

Transport for NSW by its delegate declares, with the approval of His Excellency the Governor, that the land described in the schedule below is acquired by compulsory process under the provisions of the *Land Acquisition* (*Just Terms Compensation*) *Act 1991* as authorised by clause 11 of Schedule 1 of the *Transport Administration Act 1988* for the purposes of the *Transport Administration Act 1988*.

Tom Gellibrand Deputy Program Director Sydney Metro Transport for NSW

SCHEDULE

All that piece of land situated in the Local Government Area of Sydney, Parish of Alexandria and County of Cumberland, comprising Lot 1 in DP228641, being the whole of land in Certificate of Title 1/228641, said to be in the ownership of R W Basham Pty, ACN 000 134 467, **but excluding from the acquisition**

- Lease AE411600 to Australian Wing Tsun Network Pty Limited of Level 2, 67 Botany Road, Waterloo;
- Right of footway and easement for light and air K317643 affecting that part of the land within described shown as 5 feet wide in plan with K317643.

(Transport for NSW Document Number: SM17/00299/A5865922)

Notice of Compulsory Acquisition of Land in the Local Government Area of Sydney

Transport for NSW by its delegate declares, with the approval of His Excellency the Governor, that the land described in the schedule below is acquired by compulsory process under the provisions of the *Land Acquisition* (*Just Terms Compensation*) *Act 1991* as authorised by clause 11 of Schedule 1 of the *Transport Administration Act 1988* for the purposes of the *Transport Administration Act 1988*.

Tom Gellibrand Deputy Program Director Sydney Metro Transport for NSW

SCHEDULE

All that piece of land situated in the Local Government Area of Sydney, Parish of Alexandria and County of Cumberland, comprising Lot 1 in Deposited Plan 738891, being the whole of land in Certificate of Title Folio Identifier 1/738891, Lot 1 in Deposited Plan 433969 being the whole of the land in Certificate of Title Folio Identifier 1/433969 and Lot 31 in Deposited Plan 805384 being the whole of the land in Certificate of Title Folio Identifier 31/805384 said to be in the ownership of R W Basham Pty Ltd ACN 000 134 467, **but excluding from the acquisition**:

- Cross easements D973113 affecting the party wall shown so burdened in Vol 6010 Fol 83.
- Cross easements D989195 affecting the party wall shown so burdened in Vol 6010 Fol 83.
- Easement G516100 for sewer pipes, being 2.44 metres wide affecting Lot 31 in DP805384 shown so burdened in the title diagram.
- Covenant Z553027 affecting the part of Lot 31 in DP805384 shown so burdened in plan with Z553027.

(Transport for NSW Document Number: SM17/00299/A5865975)

TRANSPORT ADMINISTRATION ACT 1988 LAND ACQUISITION (JUST TERMS COMPENSATION) ACT 1991

Notice of Compulsory Acquisition of Land in the Local Government Area of Sydney

Transport for NSW by its delegate declares, with the approval of His Excellency the Governor, that the land described in the schedule below is acquired by compulsory process under the provisions of the *Land Acquisition* (*Just Terms Compensation*) *Act 1991* as authorised by clause 11 of Schedule 1 of the *Transport Administration Act 1988* for the purposes of the *Transport Administration Act 1988*.

Tom Gellibrand Deputy Program Director Sydney Metro Transport for NSW

SCHEDULE

All that piece of land situated in the Local Government Area of Sydney, Parish of Alexandria and County of Cumberland, comprising Lot 32 in Deposited Plan 805384, being the whole of land in Certificate of Title Folio Identifier 32/805384, and Lot A in Deposited Plan 408116, being the whole of the land in Certificate of Title Folio Identifier A/408116, said to be in the ownership of Transport for NSW, ABN 18 804 239 602.

(Transport for NSW Document Number: SM17/00299/A5866005)

Notice of Compulsory Acquisition of Land in the Local Government Area of Sydney

Transport for NSW by its delegate declares, with the approval of His Excellency the Governor, that the land described in the schedule below is acquired by compulsory process under the provisions of the *Land Acquisition* (Just Terms Compensation) Act 1991 as authorised by clause 11 of Schedule 1 of the Transport Administration Act 1988 for the purposes of the Transport Administration Act 1988.

Tom Gellibrand Deputy Program Director Sydney Metro Transport for NSW

SCHEDULE

All that piece of land situated in the Local Government Area of Sydney, Parish of Alexandria and County of Cumberland, comprising Lot 1 in Deposited Plan 436831, being the whole of land in Certificate of Title Folio Identifier 1/436831, and Lot 1 in Deposited Plan 205942, being the whole of the land in Certificate of Title Folio Identifier 1/205942, said to be in the ownership of Rimika Nominees Pty Ltd ACN 001 098 737 (in ¼ quarter share) and Robert James Chalmers and Lynette Margaret Chalmers (as joint tenants in ¾ share) as tenants in common), **but excluding from the acquisition** the unregistered lease to Obitus IRA Nominees Pty Limited, ACN 005 638 111.

(Transport for NSW Document Number: SM17/00299/A5866021)

TRANSPORT ADMINISTRATION ACT 1988 LAND ACQUISITION (JUST TERMS COMPENSATION) ACT 1991

Notice of Compulsory Acquisition of Land in the Local Government Area of Sydney

Transport for NSW by its delegate declares, with the approval of His Excellency the Governor, that the land described in the schedule below is acquired by compulsory process under the provisions of the *Land Acquisition* (*Just Terms Compensation*) *Act 1991* as authorised by clause 11 of Schedule 1 of the *Transport Administration Act 1988* for the purposes of the *Transport Administration Act 1988*.

Tom Gellibrand Deputy Program Director Sydney Metro Transport for NSW

SCHEDULE

All that piece of land situated in the Local Government Area of Sydney, Parish of Alexandria and County of Cumberland, comprising Lot 2 in Deposited Plan 205942, being the whole of land in Certificate of Title Folio Identifier 2/205942, said to be in the ownership of Fotini Tsavdaridis, **but excluding from the acquisition**:

• Lease AJ491412 to Kyle Seckold and Nick Beck of mechanical workshop, 129 Wellington Street Waterloo. Expires 18 May with an option of renewal of 3 years.

(Transport for NSW Document Number: SM17/00299/A5866073)

TRANSPORT ADMINISTRATION ACT 1988 LAND ACQUISITION (JUST TERMS COMPENSATION) ACT 1991

Notice of Compulsory Acquisition of Land in the Local Government Area of Sydney

Transport for NSW by its delegate declares, with the approval of His Excellency the Governor, that the land described in the schedule below is acquired by compulsory process under the provisions of the *Land Acquisition* (*Just Terms Compensation*) *Act 1991* as authorised by clause 11 of Schedule 1 of the *Transport Administration Act 1988* for the purposes of the *Transport Administration Act 1988*.

Tom Gellibrand Deputy Program Director Sydney Metro Transport for NSW

SCHEDULE

All that piece of land situated in the Local Government Area of Sydney, Parish of Alexandria and County of Cumberland, comprising Lot 2 in Deposited Plan 228641, being the whole of land in Certificate of Title Folio Identifier 2/228641, said to be in the ownership of Bursill Cope Street Pty Ltd, ACN 608 303 840, **but excluding from the acquisition** right of footway and easement K317643 for light and air affecting the piece of land 1.525 metres wide shown within Lot 1 in DP228641 appurtenant to the land above described.

(Transport for NSW Document Number: SM17/00299/A5866029)\

Mining and Petroleum Notices

NOTICE is given that the following applications have been received:

EXPLORATION LICENCE APPLICATIONS

(T17-1059)

No. 5472, PEEL MINING LIMITED (ACN 119 343 734), area of 9 units, for Group 1, dated 15 March, 2017. (Cobar Mining Division).

(T17-1060)

No. 5473, OCHRE RESOURCES PTY LTD (ACN 112 833 351), area of 53 units, for Group 1, dated 16 March, 2017. (Sydney Mining Division).

(T17-1061)

No. 5474, OCHRE RESOURCES PTY LTD (ACN 112 833 351), area of 28 units, for Group 1, dated 17 March, 2017. (Sydney Mining Division).

The Honorable Don Harwin MLC Minister for Resources

NOTICE is given that the following applications have been granted:

EXPLORATION LICENCE APPLICATIONS

(T16-1025)

No. 5269, now Exploration Licence No. 8536, EASTERN FEEDER HOLDINGS PTY LTD (ACN 091 850 298), County of Arrawatta, Map Sheet (9138), area of 1 units, for Group 6, dated 15 March, 2017, for a term until 15 March, 2019.

(T16-1102)

No. 5343, now Exploration Licence No. 8534, PEEL (CSP) PTY LTD (ACN 600550141), County of Blaxland, Map Sheet (8132), area of 50 units, for Group 1, dated 10 March, 2017, for a term until 10 March, 2020.

(T16-1151)

No. 5379, now Exploration Licence No. 8519, DAVID ORIEL INDUSTRIES PTY LTD (ACN 001 571 544), County of Clive, Map Sheet (9239), area of 6 units, for Group 1, dated 21 February, 2017, for a term until 21 February, 2020.

(V16-7437)

No. 5391, now Exploration Licence No. 8520, PROVIDENCE METALS PTY LTD (ACN 612933981), Counties of Flinders and Kennedy, Map Sheet (8333), area of 12 units, for Group 1, dated 21 February, 2017, for a term until 21 February, 2019.

(V16-7514)

No. 5396, now Exploration Licence No. 8523, PEAK GOLD MINES PTY LTD (ACN 001 533 777), County of Robinson, Map Sheet (), area of 16 units, for Group 1, dated 1 March, 2017, for a term until 1 March, 2023.

(T16-1163)

No. 5403, now Exploration Licence No. 8527, ALKANE RESOURCES LTD (ACN 000 689 216), County of Bathurst, Map Sheet (8830), area of 15 units, for Group 1, dated 7 March, 2017, for a term until 7 March, 2023.

MINING LEASE APPLICATION

(T16-1503)

Singleton No. 524, now Mining Lease No. 1750 (Act 1992), MACH ENERGY AUSTRALIA PTY LTD (ACN 608 495 441), Parish of Ellis, County of Brisbane, Map Sheet (9033-2-N), area of 31.24 hectares, to mine for coal, dated 3 March, 2017, for a term until 3 March, 2038. As a result of the grant of this title, Authorisation No. 459 has partly ceased to have effect.

The Honorable Don Harwin MLC Minister for Resources

NOTICE is given that the following applications for renewal have been received:

(V17-2402)

Exploration Licence No. 5565, RIMFIRE PACIFIC MINING N.L. (ACN 006 911 744), area of 4 units. Application for renewal received 17 March, 2017.

(V17-2372)

Exploration Licence No. 6224, THOMSON RESOURCES LTD (ACN 138 358 728), area of 10 units. Application for renewal received 16 March, 2017.

(V17-2380)

Exploration Licence No. 6407, ILUKA RESOURCES LIMITED (ACN 008 675 018), area of 39 units. Application for renewal received 16 March, 2017.

The Honorable Don Harwin MLC Minister for Resources

RENEWAL OF CERTAIN AUTHORITIES

Notice is given that the following authorities have been renewed:

(06-0148)

Exploration Licence No. 6623, MANUKA RESOURCES LTD (ACN 611 963 225), County of Robinson, Map Sheet (7934, 7935, 8034), area of 19 units, for a further term until 31 August, 2018. Renewal effective on and from 21 March, 2017.

(T08-0241)

Exploration Licence No. 7323, GOLDEN CROSS OPERATIONS PTY. LTD. (ACN 050 212 827), County of Mouramba, Map Sheet (8133), area of 15 units, for a further term until 16 March, 2019. Renewal effective on and from 15 March, 2017.

(16-0841)

Exploration Licence No. 7549, NEO RESOURCES LIMITED (ACN 007 708 429), County of Wellington, Map Sheet (8832), area of 12 units, for a further term until 21 May, 2019. Renewal effective on and from 21 March, 2017.

(T10-0139)

Exploration Licence No. 7703, PERILYA BROKEN HILL LIMITED (ACN 099 761 289), County of Yancowinna, Map Sheet (7234), area of 4 units, for a further term until 14 February, 2018. Renewal effective on and from 19 March, 2017.

(T11-0082)

Exploration Licence No. 7746, VARISCAN MINES LIMITED (ACN 003 254 395), Counties of Blaxland and Dowling, Map Sheet (8131), area of 45 units, for a further term until 23 May, 2019. Renewal effective on and from 10 March, 2017.

(T12-1179)

Exploration Licence No. 8270, GOLDEN CROSS OPERATIONS PTY. LTD. (ACN 050 212 827), County of Blaxland, Map Sheet (8132), area of 23 units, for a further term until 6 May, 2019. Renewal effective on and from 19 March, 2017.

(15-0841)

Mining Purposes Lease No. 268 (Act 1973), GERHARD WIESENBERGER, Parish of Wallangulla, County of Finch, Map Sheet (8439-2-S), area of 3.033 hectares, for a further term until 7 April, 2021. Renewal effective on and from 10 March, 2017.

(06-4314)

Mining Purposes Lease No. 487 (Act 1906), KANDOS DEVELOPMENT CORPORATION PTY LTD (ACN 004 158 972), Parish of Never Never, County of Phillip; Parish of Burrowoury, County of Roxburgh; Parish of Ganguddy, County of Roxburgh; and Parish of Rylstone, County of Roxburgh, Map Sheet (8932-3-N), area of 13.46 hectares, for a further term until 23 November, 2021. Renewal effective on and from 3 March, 2017.

(06-4315)

Mining Purposes Lease No. 564 (Act 1906), KANDOS DEVELOPMENT CORPORATION PTY LTD (ACN 004 158 972), Parish of Kelgoola, County of Phillip; Parish of Never Never, County of Phillip; and Parish of Ganguddy, County of Roxburgh, Map Sheet (8932-3-N), area of 296.2 hectares, for a further term until 23 November, 2021. Renewal effective on and from 3 March, 2017.

(T02-0597)

Private Lands (Mining Purposes) Lease No. 2061 (Act 1906), KANDOS DEVELOPMENT CORPORATION PTY LTD (ACN 004 158 972), Parish of Never Never, County of Phillip, Map Sheet (8932-3-N), area of 5311 square metres, for a further term until 23 November, 2021. Renewal effective on and from 3 March, 2017.

The Honorable Don Harwin MLC Minister for Resources

WITHDRAWAL OF APPLICATION FOR RENEWAL

Notice is given that the application for renewal in respect of the following authority has been withdrawn:

(12-4188)

Exploration Licence No. 5979, TEMPLAR RESOURCES PTY LTD (ACN 085 644 944), County of Ashburnham, Map Sheet (8631), area of 4 units. The authority ceased to have effect on 17 March, 2017.

The Honorable Don Harwin MLC Minister for Resources

TRANSFER OF PART OF AN AUTHORITY

(12-1660)

Coal Lease No. 382 (Act 1973), held by HV COKING COAL PTY LIMITED (ACN 605 492 804) has been transferred in part to MT OWEN PTY LIMITED (ACN 003 827 361). The transfer was registered on 4 November, 2016.

Pursuant to Section 123 of the Mining Act 1992:

- (1) Coal Lease No. 382 (Act 1973) has been cancelled as to the area transferred; and
- (2) Mining Lease No. 1673 (Act 1992) has been granted to MT OWEN PTY LIMITED (ACN 003 827 361) over the area transferred for a period until 11 November, 2033.

Description of area part transferred

An area of about 65.2 hectares,. For further information contact Titles Branch.

The Honorable Don Harwin MLC Minister for Resources

Primary Industries Notices

APIARIES ACT 1985

ERRATUM

The notice placed in the Government Gazette No. 31 of 10 March 2017, page 644

Where the appointment reads:

"I, PETER DAY, Director General of the, Department of Primary Industries" should have read:

"I, PETER DAY, Director, Biosecurity & Food Safety Compliance, Department of Primary Industries"

STOCK FOODS ACT 1940

Appointment of Inspectors

I, BRUCE CHRISTIE, Deputy Director General, Biosecurity & Food Safety of the Department of Primary Industries, with the delegated authority of the Secretary of the Department of Industry, pursuant to Section 30 of the *Stock Foods Act 1940* ('the Act') and pursuant to section 20(1)(a) of the Act, hereby authorise Darren BUTT and David HASLETT as inspectors for the purposes of this Act.

Dated this 22nd day March 2017

BRUCE CHRISTIE
Deputy Director General, Biosecurity & Food Safety
Department of Primary Industries
(an office within the Department of Industry)

Plant Diseases (Tomato Potato Psyllid) Order (No. 3) 2017

under the

Plant Diseases Act 1924

I, SATENDRA KUMAR, Director Plant Biosecurity and Product Integrity and Chief Plant Protection Officer, with the delegated authority of the Minister for Primary Industries in pursuance of section 3A of the *Plant Diseases Act 1924* ("the Act"), and in pursuance of section 4 and 3(2)(a) of the Act, being of the opinion that the importation, introduction or bringing of certain plant and other things into New South Wales is likely to introduce the pest tomato potato psyllid (*Bactericera cockerelli*) and the disease caused by the bacterium *Candidatus* Liberibacter solanacearum (Zebra chip) into New South Wales, make the following Order regulating the importation, introduction or bringing of certain plant and other things into New South Wales.

Dated this 21st day of March 2017

SATENDRA KUMAR,

Director Plant Biosecurity and Product Integrity and Chief Plant Protection Officer

Department of Primary Industries

(an office within the Department of Industry,

Skills and Regional Development)

Plant Diseases (Tomato Potato Psyllid) Order (No. 3) 2017

under the

Plant Diseases Act 1924

1 Name of Order

This Order is the *Plant Diseases (Tomato Potato Psyllid) Order (No. 3) 2017.*

2 Commencement

This Order commences on 27 March 2017.

3 Definitions

In this Order:

Area Freedom Certificate means a certificate:

- (a) issued by an officer responsible for plant biosecurity in the State or Territory; and
- (b) certifying that the State or Territory is free from the pest, tomato potato psyllid and the disease, Zebra chip.

Convolvulaceae host plant material means any plant or part of a plant (including fruit and tubers) belonging to the Convolvulaceae family.

fruit means the developed ovary of a flower containing seeds and any associated structures and includes tomatoes, truss tomatoes, capsicum, eggplant, chilli and tamarillo.

host plant material means these types of plant material (but excluding processed material):

- (a) Convolvulaceae host plant material;
- (b) Lamiaceae host plant material;
- (c) Solanaceae host plant material;
- (d) any plant or part of a plant belonging to any of the following plant families:

Amaranthaceae	Poaceae
Asclepiadaceae	Polygonaceae
Asteraceae	Ranunculaceae
Brassicaceae	Rosaceae
Chenopodiaceae	Salicaceae
Fabaceae	Scrophulariaceae
Malvaceae,	Violaceae
Menthaceae	Zygophyllaceae
Pinaceae	

(e) any commercially produced plant, but not a part of a plant; and

(f) any fresh cut flowers, herbs or leafy vegetables.

Lamiaceae host material means any plant or part of a plant belonging to the Lamiaceae family.

Plant Health Certificate means a document (known as a Plant Health Certificate) issued by:

- (a) an inspector or a person authorised under section 11(3) of the Act; or
- (b) a person authorised to issue such a certificate under a law of another State or Territory that relates to plant biosecurity.

processed material means host plant material that has been processed in a manner that makes it incapable of introducing tomato potato psyllid or Zebra chip into the State.

Solanaceae host plant material means any plant or part of a plant (including fruit and tubers) belonging to the Solanaceae family.

the Act means the Plant Diseases Act 1924.

tomato potato psyllid means the pest insect Bactericera cockerelli.

used agricultural machinery means any machinery or equipment that has been used in the cultivation, handling, harvesting, processing or packaging of host plant material.

used packaging means any covering or packaging that has contained host plant material.

Zebra chip means the disease caused by the bacterium Candidatus Liberibacter solanacearum.

Note: *covering or package, Department, disease, inspector, pest,* and *plant* have the same meaning as in the Act.

4 Revocation of Plant Diseases (Tomato Potato Psyllid) Order 2017

Pursuant to section 3(2)(a) of the Act, the *Plant Diseases (Tomato Potato Psyllid) Order* (No. 2) 2017 published on the Department's internet website on 24 February 2017 and in NSW Government Gazette No. 30 of 3 March 2017 at pages 558 to 561 is revoked, as is any Order revived as a result of this revocation.

5 Prohibition on the introduction of tomato potato psyllid

Pursuant to section 4(1) of the Act, the importation, introduction or bringing of these things into New South Wales is prohibited:

- (a) tomato potato psyllid;
- (b) any thing that is infested with tomato potato psyllid;
- (c) any thing that is infected with the bacterium *Candidatus* Liberibacter solanacearum;

- (d) any Solanaceae host plant material (but excluding fruit), grown in a State or Territory for which an Area Freedom Certificate is not currently in force;
- (e) any Convolvalaceae host plant material (but excluding tubers), grown in a State or Territory for which an Area Freedom Certificate is not currently in force; and
- (f) any Lamiaceae host plant material grown in a State or Territory for which an Area Freedom Certificate is not currently in force.

Note: For the purposes of clause 5, Solanaceae host plant material includes potatoes (*Solanum tuberosum*).

6 Regulation of the movement of Solanaceae host plant material

Pursuant to section 4(1) of the Act, Solanaceae host plant material must not be imported, introduced or brought into New South Wales unless:

- (a) the Solanaceae host plant material was grown in a State or Territory for which an Area Freedom Certificate is currently in force; or
- (b) the Solanaceae host plant material is fruit and is accompanied by a Plant Health Certificate certifying that:
 - (i) it has been treated by fumigation with methyl bromide for two hours at the rate of:
 - A. 32g/m³ at or above 21°C at normal atmospheric pressure; or
 - B. 40g/m³ at between 16°C and 20.9°C at normal atmospheric pressure; or
 - C. 48g/m³ at between 11°C and 15.9°C at normal atmospheric pressure; or
 - D. $56g/m^3$ at between $10^{\circ}C$ and $10.9^{\circ}C$ at normal atmospheric pressure; and
 - (ii) it has been inspected at the greater of these rates and found to be free of tomato potato psyllid and symptoms of Zebra chip:
 - A. 2 percent of any consignment of Solanaceae host plant material; or
 - B. 600 items.

7 Regulation of the movement of Convolvulaceae host plant material

Pursuant to section 4(1) of the Act, Convolvulaceae host plant material must not be imported, introduced or brought into New South Wales unless:

(a) the Convolvulaceae host plant material was grown in a State or Territory for which an Area Freedom Certificate is currently in force; or

- (b) the Convolvulaceae host plant material is a tuber and is accompanied by a Plant Health Certificate certifying that:
 - (i) it has been brushed and washed free of soil whilst traversing on rollers using water and mechanical brushes or high pressure jets; and
 - (ii) it has been inspected at the greater of these rates and found to be free of tomato potato psyllid and symptoms of Zebra chip:
 - A. 2 percent of any consignment of Convolvulaceae host plant material: or
 - B. 600 items.

8 Regulation of the movement of host plant material

Pursuant to section 4(1) of the Act, host plant material (but excluding Convolvulaceae host plant material, Lamiaceae host plant material, and Solanaceae host plant material) must not be imported, introduced or brought into New South Wales unless it is accompanied by a Plant Health Certificate certifying that:

- (a) it has been treated by fumigation with methyl bromide for two hours at the rate of:
 - (i) 32g/m³ at or above 21°C at normal atmospheric pressure; or
 - (ii) 40g/m³ at between 16°C and 20.9°C at normal atmospheric pressure; or
 - (iii) 48g/m³ at between 11°C and 15.9°C at normal atmospheric pressure; or
 - (iv) 56g/m³ at between 10°C and 10.9°C at normal atmospheric pressure; or
- (b) it has been treated with an insecticide regime that is effective against all life stages of tomato potato psyllid in accordance with Australian Pesticides and Veterinary Medicines Authority ("APVMA") label and permit requirements; and
- (c) it has been inspected at the greater of these rates and found to be free of tomato potato psyllid and symptoms of Zebra chip:
 - (i) 2 percent of any consignment of host plant material; or
 - (ii) 600 items.

9 Regulation of the movement of used agricultural machinery or used packaging

Pursuant to section 4(1) of the Act, used agricultural machinery or used packaging must not be imported, introduced or brought into New South Wales unless:

- (a) for the whole of the 12 month period before it was imported, introduced or brought into New South Wales, it was located in an State or Territory for which an Area Freedom Certificate is currently in force; or
- (b) it is accompanied by a Plant Health Certificate certifying that:
 - (i) it has been thoroughly cleaned and is free from all planting media, organic material and tomato potato psyllids; and
 - (ii) any used agricultural machinery has been washed with high pressure hot water heated to a temperature of at least 70°C.

Crown Lands Notices

1300 886 235 www.crownland.nsw.gov.au

ARMIDALE OFFICE

REVOCATION OF RESERVATION OF CROWN LAND

Pursuant to section 90 of the *Crown Lands Act 1989*, the reservation of Crown land specified in Column 1 of the Schedule hereunder is revoked to the extent specified opposite thereto in Column 2 of the Schedule.

The Hon Paul Toole, MP Minister for Lands and Forestry

SCHEDULE

COLUMN 1	COLUMN 2
Land District: Armidale	The part being
Local Government Area: Armidale Regional Council	
Locality: Armidale	Lots 1088 & 1089 DP No 755808
Reserve No. 755808	Parish: Armidale
Public Purpose: Future Public Requirements	County: Sandon
Notified: 29 June 2007	
File Reference: AE03H266	

NOTICE OF PURPOSE OTHER THAN THE DECLARED PURPOSE PURSUANT TO SECTION 34A(2)(b) OF THE CROWN LANDS ACT 1989

Pursuant to section 34A(2)(b) of the *Crown Lands Act 1989*, the Crown reserve(s) specified in Column 2 of the Schedule is to be used or occupied under a relevant interest granted for the purpose(s) specified in Column 1 of the Schedule where such use or occupation is other than the declared purpose of the reserve

The Hon Paul Toole, MP Minister for Lands and Forestry

SCHEDULE

COLUMN 1	COLUMN 2
DAM; GRAZING	Reserve No. 92248
	Public Purpose: Future Public Requirements
	Notified: 24 April 1980
	File Reference: 16/07974

DUBBO OFFICE

NOTICE OF PURPOSE OTHER THAN THE DECLARED PURPOSE PURSUANT TO SECTION 34A(2)(b) OF THE CROWN LANDS ACT 1989

Pursuant to section 34A(2)(b) of the *Crown Lands Act 1989*, the Crown reserve(s) specified in Column 2 of the Schedule is to be used or occupied under a relevant interest granted for the purpose(s) specified in Column 1 of the Schedule where such use or occupation is other than the declared purpose of the reserve

The Hon Paul Toole, MP Minister for Lands and Forestry

SCHEDULE

COLUMN 1	COLUMN 2
AGRICULTURE	Reserve No. 90189
	Public Purpose: Future Public Requirements
	Notified: 10 November 1972
	File Reference: 16/04190

SCHEDULE

COLUMN 1	COLUMN 2
PIPELINE; PUMP SITE	Reserve No. 753233
	Public Purpose: Future Public Requirements
	Notified: 29 June 2007
	File Reference: 16/00053

SCHEDULE

COLUMN 1	COLUMN 2
GRAZING; PUMP SITE; PIPELINE	Reserve No. 753380
	Public Purpose: Future Public Requirements
	Notified: 29 June 2007
	File Reference: 16/07142

GOULBURN OFFICE

NOTICE OF PURPOSE OTHER THAN THE DECLARED PURPOSE PURSUANT TO SECTION 34A(2)(b) OF THE CROWN LANDS ACT 1989

Pursuant to section 34A(2)(b) of the *Crown Lands Act 1989*, the Crown reserve(s) specified in Column 2 of the Schedule is to be used or occupied under a relevant interest granted for the purpose(s) specified in Column 1 of the Schedule where such use or occupation is other than the declared purpose of the reserve

The Hon Paul Toole, MP Minister for Lands and Forestry

SCHEDULE

COLUMN 1	COLUMN 2
AGRICULTURE	Reserve No. 93545
	Public Purpose: Future Public Requirements
	Notified: 12 September 1980
	File Reference: 16/04600

SCHEDULE

COLUMN 1	COLUMN 2
CAR PARK	Reserve No. 750008
	Public Purpose: Future Public Requirements
	Notified: 29 June 2007
	File Reference: 17/01597

GRAFTON OFFICE

ERRATUM

In the Government Gazette 11 November 2016 folio 3128 under the heading Roads Act 1993 ORDER Transfer of a Crown Road to a Council, Schedule 1.

Parish should be amended from Tyndale to Gulmarrad

Crown Lands reference: 16/09066 - W574528

Councils reference: DA2016/0499

The Hon Paul Toole, MP

Minister for Lands and Forestry

ROADS ACT 1993

ORDER

Transfer of a Crown Road to a Council

IN pursuance of the provisions of Section 151, *Roads Act 1993*, the Crown road specified in Schedule 1 is transferred to the Roads Authority specified in Schedule 2, hereunder, as from the date of publication of this notice and as from that date, the road specified in Schedule 1 ceases to be a Crown road.

The Hon Paul Toole, MP Minister for Lands and Forestry

SCHEDULE 1

Parish – Eaton

County - Clarence

Local Government Area – Clarence Valley

The whole width of Crown public road separating Lot 7 DP 1164379 and Lot 1 DP 881134 from Lot 51 DP 751369 and Lot 64 DP 751369 at Whiteman Creek.

SCHEDULE 2

Clarence Valley Council

Crown lands reference: 17/02708 - W581793

Council's reference: DA2016/0700

NOTIFICATION OF CLOSING OF A ROAD

In pursuance of the provisions of the *Roads Act 1993*, the road hereunder described is closed and the lands comprised therein cease to be public road and the rights of passage and access that previously existed in relation to the road is extinguished. Upon closing, title to the land, comprising the former public road, vests in the body specified in the Schedule hereunder.

The Hon Paul Toole, MP Minister for Lands and Forestry

DESCRIPTION

Parish - Lanitza; County - Clarence

Land District – Grafton; LGA – Clarence Valley

Road Closed: Lot 2 DP 1228734

File No: 13/11602

SCHEDULE

On closing, the land within Lot 2 DP 1228734 remains vested in the State of New South Wales as Crown land.

NOTIFICATION OF CLOSING OF A ROAD

In pursuance of the provisions of the *Roads Act 1993*, the road hereunder described is closed and the lands comprised therein cease to be public road and the rights of passage and access that previously existed in relation to the road is extinguished. Upon closing, title to the land, comprising the former public road, vests in the body specified in the Schedule hereunder.

The Hon Paul Toole, MP Minister for Lands and Forestry

DESCRIPTION

Parish – Lanitza; County – Clarence

Land District – Grafton; LGA – Clarence Valley

Road Closed: Lot 1 DP 1228734

File No: 14/09413

SCHEDULE

On closing, the land within Lot 1 DP 1228734 remains vested in the State of New South Wales as Crown land.

NOTIFICATION OF CLOSING OF A ROAD

In pursuance of the provisions of the *Roads Act 1993*, the road hereunder described is closed and the lands comprised therein cease to be public road and the rights of passage and access that previously existed in relation to the road is extinguished. Upon closing, title to the land, comprising the former public road, vests in the body specified in the Schedule hereunder.

The Hon Paul Toole, MP Minister for Lands and Forestry

DESCRIPTION

Parish – Byron; County – Rous Land District – Lismore; LGA – Byron

Road Closed: Lot 1 DP 1225335

File No: 16/04051

SCHEDULE

On closing, the land within Lot 1 DP 1225335 remains vested in the State of New South Wales as Crown land.

NOTIFICATION OF CLOSING OF A ROAD

In pursuance of the provisions of the *Roads Act 1993*, the road hereunder described is closed and the lands comprised therein cease to be public road and the rights of passage and access that previously existed in relation to the road is extinguished. Upon closing, title to the land, comprising the former public road, vests in the body specified in the Schedule hereunder.

The Hon Paul Toole, MP Minister for Lands and Forestry

DESCRIPTION

 $Parish-Ponson by;\ County-Bathurst$

Land District – Bathurst; LGA – Bathurst Regional

Road Closed: Lot 1 DP 1228912

File No: 16/08474

SCHEDULE

On closing, the land within Lot 1 DP 1228912 remains vested in the State of New South Wales as Crown land.

NOTIFICATION OF CLOSING OF A ROAD

In pursuance of the provisions of the *Roads Act 1993*, the road hereunder described is closed and the lands comprised therein cease to be public road and the rights of passage and access that previously existed in relation to the road is extinguished. Upon closing, title to the land, comprising the former public road, vests in the body specified in the Schedule hereunder.

The Hon Paul Toole, MP Minister for Lands and Forestry

DESCRIPTION

Parish – South Codrington; County – Richmond Land District – Casino; LGA – Richmond Valley

Road Closed: Lot 1 DP 1228425

File No: 14/10086

SCHEDULE

On closing, the land within Lot 1 DP 1228425 remains vested in the State of New South Wales as Crown land.

NOTIFICATION OF CLOSING OF A ROAD

In pursuance of the provisions of the *Roads Act 1993*, the road hereunder described is closed and the lands comprised therein cease to be public road and the rights of passage and access that previously existed in relation to the road is extinguished. Upon closing, title to the land, comprising the former public road, vests in the body specified in the Schedule hereunder.

The Hon Paul Toole, MP Minister for Lands and Forestry

DESCRIPTION

Parish – Buchanan; County – Hardinge

Land District - Inverell; LGA - Armidale Regional

Road Closed: Lot 1 DP 1225458

File No: 16/04653

SCHEDULE

On closing, the land within Lot 1 DP 1225458 remains vested in the State of New South Wales as Crown land.

NOTICE OF PURPOSE OTHER THAN THE DECLARED PURPOSE PURSUANT TO SECTION 34A(2)(b) OF THE CROWN LANDS ACT 1989

Pursuant to section 34A(2)(b) of the *Crown Lands Act 1989*, the Crown reserve(s) specified in Column 2 of the Schedule is to be used or occupied under a relevant interest granted for the purpose(s) specified in Column 1 of the Schedule where such use or occupation is other than the declared purpose of the reserve

The Hon Paul Toole, MP Minister for Lands and Forestry

SCHEDULE

COLUMN 1	COLUMN 2
ACCESS TO WATER; PUMP SITE	Reserve No. 755732
	Public Purpose: Future Public Requirements
	Notified: 29 June 2007
	File Reference: 16/01280

NEWCASTLE OFFICE

NOTIFICATION OF CLOSING OF A ROAD

In pursuance of the provisions of the *Roads Act 1993*, the road hereunder described is closed and the lands comprised therein cease to be public road and the rights of passage and access that previously existed in relation to the road is extinguished. Upon closing, title to the land, comprising the former public road, vests in the body specified in the Schedule hereunder.

The Hon Paul Toole, MP Minister for Lands and Forestry

DESCRIPTION

 $Parish-Meehan;\ County-Cook$

Land District – Windsor; LGA – Hawkesbury

Road Closed: Lot 1 DP 1227392

File No: 15/06968

SCHEDULE

On closing, the land within Lot 1 DP 1227392 remains vested in the State of New South Wales as Crown land.

In pursuance of the provisions of the *Roads Act 1993*, the road hereunder described is closed and the lands comprised therein cease to be public road and the rights of passage and access that previously existed in relation to the road is extinguished. Upon closing, title to the land, comprising the former public road, vests in the body specified in the Schedule hereunder.

The Hon Paul Toole, MP Minister for Lands and Forestry

DESCRIPTION

Parish – Rumker; County – Phillip

Land District - Rylstone; LGA - Mid-Western Regional

Road Closed: Lot 1 DP 1224420

File No: CL/00157

SCHEDULE

On closing, the land within Lot 1 DP 1224420 remains vested in the State of New South Wales as Crown land.

NOTIFICATION OF CLOSING OF A ROAD

In pursuance of the provisions of the *Roads Act 1993*, the road hereunder described is closed and the lands comprised therein cease to be public road and the rights of passage and access that previously existed in relation to the road is extinguished. Upon closing, title to the land, comprising the former public road, vests in the body specified in the Schedule hereunder.

The Hon Paul Toole, MP Minister for Lands and Forestry

DESCRIPTION

Parish – Boona East; County – Cunningham Land District – Condobolin; LGA – Lachlan

Road Closed: Lot 1 DP 1223330

File No: 11/05820

SCHEDULE

On closing, the land within Lot 1 DP 1223330 remains vested in the State of New South Wales as Crown land.

NOTIFICATION OF CLOSING OF A ROAD

In pursuance of the provisions of the *Roads Act 1993*, the road hereunder described is closed and the lands comprised therein cease to be public road and the rights of passage and access that previously existed in relation to the road is extinguished. Upon closing, title to the land, comprising the former public road, vests in the body specified in the Schedule hereunder.

The Hon Paul Toole, MP Minister for Lands and Forestry

DESCRIPTION

Parish – Nelson; County – Narromine Land District – Dubbo; LGA – Narromine

Road Closed: Lot 1 DP 1228250

File No: 09/11660

SCHEDULE

On closing, the land within Lot 1 DP 1228250 remains vested in the State of New South Wales as Crown land.

In pursuance of the provisions of the *Roads Act 1993*, the road hereunder described is closed and the lands comprised therein cease to be public road and the rights of passage and access that previously existed in relation to the road is extinguished. Upon closing, title to the land, comprising the former public road, vests in the body specified in the Schedule hereunder.

The Hon Paul Toole, MP Minister for Lands and Forestry

DESCRIPTION

Parish – Currowong; County – Forbes Land District – Forbes; LGA – Forbes

Road Closed: Lot 2 DP 1228768

File No: 15/11545

SCHEDULE

On closing, the land within Lot 2 DP 1228768 remains vested in the State of New South Wales as Crown land.

NOTIFICATION OF CLOSING OF A ROAD

In pursuance of the provisions of the *Roads Act 1993*, the road hereunder described is closed and the lands comprised therein cease to be public road and the rights of passage and access that previously existed in relation to the road is extinguished. Upon closing, title to the land, comprising the former public road, vests in the body specified in the Schedule hereunder.

The Hon Paul Toole, MP Minister for Lands and Forestry

DESCRIPTION

Parish – Stowe; County – Northumberland Land District – Gosford; LGA – Central Coast

Road Closed: Lot 1 DP 1228582

File No: 16/10453

SCHEDULE

On closing, the land within Lot 1 DP 1228582 remains vested in the State of New South Wales as Crown land.

NOTIFICATION OF CLOSING OF A ROAD

In pursuance of the provisions of the *Roads Act 1993*, the road hereunder described is closed and the lands comprised therein cease to be public road and the rights of passage and access that previously existed in relation to the road is extinguished. Upon closing, title to the land, comprising the former public road, vests in the body specified in the Schedule hereunder.

The Hon Paul Toole, MP Minister for Lands and Forestry

DESCRIPTION

Parish – Wolabler; County – Ashburnham Land District – Molong; LGA – Cabonne

Road Closed: Lot 1 DP 1224318

File No: CL/00529

SCHEDULE

On closing, the land within Lot 1 DP 1224318 remains vested in the State of New South Wales as Crown land.

In pursuance of the provisions of the *Roads Act 1993*, the road hereunder described is closed and the lands comprised therein cease to be public road and the rights of passage and access that previously existed in relation to the road is extinguished. Upon closing, title to the land, comprising the former public road, vests in the body specified in the Schedule hereunder.

The Hon Paul Toole, MP Minister for Lands and Forestry

DESCRIPTION

Parish – Burke; County – Mitchell

Land District – Wagga Wagga; LGA – Lockhart

Road Closed: Lot 1 DP 1228468

File No: 14/05147

SCHEDULE

On closing, the land within Lot 1 DP 1228468 remains and becomes vested in the State of New South Wales as Crown land.

Council's reference: R40-010

NOTIFICATION OF CLOSING OF A ROAD

In pursuance of the provisions of the *Roads Act 1993*, the road hereunder described is closed and the lands comprised therein cease to be public road and the rights of passage and access that previously existed in relation to the road is extinguished. Upon closing, title to the land, comprising the former public road, vests in the body specified in the Schedule hereunder.

The Hon Paul Toole, MP Minister for Lands and Forestry

DESCRIPTION

Parish – Bayly; County – Phillip

Land District – Mudgee; LGA – Mid-Western Regional

Road Closed: Lot 1 DP 1225766

File No: 16/02338

SCHEDULE

On closing, the land within Lot 1 DP 1225766 remains vested in the State of New South Wales as Crown land.

NOTIFICATION OF CLOSING OF A ROAD

In pursuance of the provisions of the *Roads Act 1993*, the road hereunder described is closed and the lands comprised therein cease to be public road and the rights of passage and access that previously existed in relation to the road is extinguished. Upon closing, title to the land, comprising the former public road, vests in the body specified in the Schedule hereunder.

The Hon Paul Toole, MP Minister for Lands and Forestry

DESCRIPTION

Parish – Willawong; County – Monteagle Land District – Young; LGA – Hilltops

Road Closed: Lot 1 DP 1228789

File No: 08/1696 RS

SCHEDULE

On closing, the land within Lot 1 DP 1228789 remains vested in the State of New South Wales as Crown land.

In pursuance of the provisions of the *Roads Act 1993*, the road hereunder described is closed and the lands comprised therein cease to be public road and the rights of passage and access that previously existed in relation to the road is extinguished. Upon closing, title to the land, comprising the former public road, vests in the body specified in the Schedule hereunder.

The Hon Paul Toole, MP Minister for Lands and Forestry

DESCRIPTION

Parish – Kamandra; County – Ashburnham Land District – Parkes; LGA – Parkes

Road Closed: Lot 2 DP 1220013

File No: 15/09411

SCHEDULE

On closing, the land within Lot 2 DP 1220013 remains vested in the State of New South Wales as Crown land.

NOTIFICATION OF CLOSING OF A ROAD

In pursuance of the provisions of the *Roads Act 1993*, the road hereunder described is closed and the lands comprised therein cease to be public road and the rights of passage and access that previously existed in relation to the road is extinguished. Upon closing, title to the land, comprising the former public road, vests in the body specified in the Schedule hereunder.

The Hon Paul Toole, MP Minister for Lands and Forestry

DESCRIPTION

Parish – Weejasper; County – Buccleuch Land District – Yass; LGA – Yass Valley

Road Closed: Lot 1 DP 1228556

File No: 16/09979

SCHEDULE

On closing, the land within Lot 1 DP 1228556 remains vested in the State of New South Wales as Crown land.

NOTIFICATION OF CLOSING OF A ROAD

In pursuance of the provisions of the *Roads Act 1993*, the road hereunder described is closed and the lands comprised therein cease to be public road and the rights of passage and access that previously existed in relation to the road is extinguished. Upon closing, title to the land, comprising the former public road, vests in the body specified in the Schedule hereunder.

The Hon Paul Toole, MP Minister for Lands and Forestry

DESCRIPTION

Parish – Gardiner; County – Gregory Land District – Warren; LGA – Warren

Road Closed: Lot 1 DP 1226507

File No: 16/06492 RS

SCHEDULE

On closing, the land within Lot 1 DP 1226507 remains vested in the State of New South Wales as Crown land.

In pursuance of the provisions of the *Roads Act 1993*, the road hereunder described is closed and the lands comprised therein cease to be public road and the rights of passage and access that previously existed in relation to the road is extinguished. Upon closing, title to the land, comprising the former public road, vests in the body specified in the Schedule hereunder.

The Hon Paul Toole, MP Minister for Lands and Forestry

DESCRIPTION

Parish – Patonga; County – Northumberland Land District – Gosford; LGA – Central Coast

Road Closed: Lot 1 DP1228100

File No: 15/01589

SCHEDULE

On closing, the land within Lot 1 DP1228100 remains vested in Central Coast Council as operational land for the purposes of the *Local Government Act 1993*.

Council Reference: 18361RD

NOTIFICATION OF CLOSING OF A ROAD

In pursuance of the provisions of the *Roads Act 1993*, the road hereunder described is closed and the lands comprised therein cease to be public road and the rights of passage and access that previously existed in relation to the road is extinguished. Upon closing, title to the land, comprising the former public road, vests in the body specified in the Schedule hereunder.

The Hon Paul Toole, MP Minister for Lands and Forestry

DESCRIPTION

Parish – Bulgarres; County – Westmoreland Land District – Lithgow; LGA – Oberon

Road Closed: Lot 1 DP 1224870

File No: 12/05412

SCHEDULE

On closing, the land within Lot 1 DP 1224870 remains vested in the State of New South Wales as Crown land.

NOTIFICATION OF CLOSING OF A ROAD

In pursuance of the provisions of the *Roads Act 1993*, the road hereunder described is closed and the lands comprised therein cease to be public road and the rights of passage and access that previously existed in relation to the road is extinguished. Upon closing, title to the land, comprising the former public road, vests in the body specified in the Schedule hereunder.

The Hon Paul Toole, MP Minister for Lands and Forestry

DESCRIPTION

Parish – Brundah; County – Monteagle Land District – Grenfell; LGA – Weddin

Road Closed: Lot 1 DP 1225036

File No: 15/02139

SCHEDULE

On closing, the land within Lot 1 DP1225036 becomes vested in the State of New South Wales as Crown Land.

Council's reference: WT:NB: R2.1.4

In pursuance of the provisions of the *Roads Act 1993*, the road hereunder described is closed and the lands comprised therein cease to be public road and the rights of passage and access that previously existed in relation to the road is extinguished. Upon closing, title to the land, comprising the former public road, vests in the body specified in the Schedule hereunder.

The Hon Paul Toole, MP Minister for Lands and Forestry

DESCRIPTION

Parish – Narragal; County – Gordon

Land District – Molong; LGA – Dubbo Regional

Road Closed: Lot 1 DP 1224865

File No: 10/08463

SCHEDULE

On closing, the land within Lot 1 DP 1224865 remains vested in the State of New South Wales as Crown land.

NOTIFICATION OF CLOSING OF A ROAD

In pursuance of the provisions of the *Roads Act 1993*, the road hereunder described is closed and the lands comprised therein cease to be public road and the rights of passage and access that previously existed in relation to the road is extinguished. Upon closing, title to the land, comprising the former public road, vests in the body specified in the Schedule hereunder.

The Hon Paul Toole, MP Minister for Lands and Forestry

DESCRIPTION

Parish – Newham; County – King Land District – Boorowa; LGA – Hilltops

Road Closed: Lot 1 DP 1226383

File No: 15/02051

SCHEDULE

On closing, the land within Lot 1 DP 1226383 remains vested in the State of New South Wales as Crown land.

NOTIFICATION OF CLOSING OF A ROAD

In pursuance of the provisions of the *Roads Act 1993*, the road hereunder described is closed and the lands comprised therein cease to be public road and the rights of passage and access that previously existed in relation to the road is extinguished. Upon closing, title to the land, comprising the former public road, vests in the body specified in the Schedule hereunder.

The Hon Paul Toole, MP Minister for Lands and Forestry

Road Closed: Lot 1 DP 1215611

DESCRIPTION

Parishes – Mamanga, Benongal, Chadwick; County – Caira Land District – Balranald South; LGA – Balranald

Lana Districi – Batranata South, LGA – Batranata

File No: HY80H1310

SCHEDULE

On closing, the land within Lot 1 DP 1215611 remains vested in the State of New South Wales as Crown land.

ORANGE OFFICE

NOTICE OF PURPOSE OTHER THAN THE DECLARED PURPOSE PURSUANT TO SECTION 34A(2)(b) OF THE CROWN LANDS ACT 1989

Pursuant to section 34A(2)(b) of the *Crown Lands Act 1989*, the Crown reserve(s) specified in Column 2 of the Schedule is to be used or occupied under a relevant interest granted for the purpose(s) specified in Column 1 of the Schedule where such use or occupation is other than the declared purpose of the reserve

The Hon Paul Toole, MP Minister for Lands and Forestry

SCHEDULE

COLUMN 1	COLUMN 2
ACCESS	Reserve No. 97960
	Public Purpose: Public Recreation
	Notified: 25 October 1985
	File Reference: 16/02568

SCHEDULE

COLUMN 1	COLUMN 2
AGRICULTURE; GRAZING	Reserve No. 750158
	Public Purpose: Future Public Requirements
	Notified: 29 June 2007
	File Reference: 16/08902

SYDNEY METROPOLITAN OFFICE

ROADS ACT 1993

ORDER

Transfer of a Crown Road to Council

In pursuance of the provisions of Section 151, *Roads Act 1993*, the Crown public road specified in Schedule 1 is transferred to the Roads Authority specified in Schedule 2, as from the date of publication of this notice and from that date the road specified in Schedule 1 ceases to be a Crown public road.

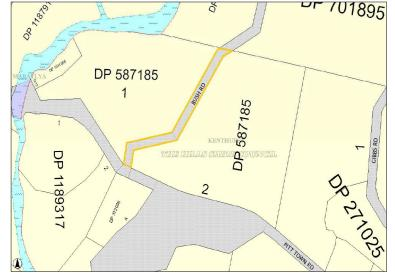
THE HON PAUL TOOLE, MP Minister for Lands and Forestry

SCHEDULE 1

Land District – Windsor; Local Government Area – The Hills Shire;

Parish – Nelson; County – Cumberland;

That part of Crown public road known as Bush Road at Kenthurst as shown by orange outline on the diagram hereunder.



SCHEDULE 2

Roads Authority: The Hills Shire Council

File No: 10/10021

ORDER - AUTHORISATION OF ADDITIONAL PURPOSE UNDER S121A

Pursuant to section 121A of the *Crown Lands Act 1989*, I authorise by this Order, the purpose specified in Column 1 to be an additional purpose to the declared purpose of the reserves specified opposite thereto in Column 2 of the Schedule.

The Hon Paul Toole, MP Minister for Lands and Forestry

SCHEDULE

COLUMN 1	COLUMN 2
COASTAL ENVIRONMENTAL PROTECTION	Reserve No. 35736
	Public Purpose: Public Recreation, Access
	Notified: 9 May 1903
	File Reference: 13/03752

SCHEDULE

COLUMN 1	COLUMN 2
COASTAL ENVIRONMENTAL PROTECTION	Reserve No. 59970
	Public Purpose: Public Recreation
	Notified: 9 September 1927
	File Reference: 13/03752

SCHEDULE

COLUMN 1	COLUMN 2
COASTAL ENVIRONMENTAL PROTECTION	Reserve No. 61854
	Public Purpose: Public Recreation
	Notified: 9 May 1930
	File Reference: 13/03752

SCHEDULE

COLUMN 1	COLUMN 2
COASTAL ENVIRONMENTAL PROTECTION	Reserve No. 66741
	Public Purpose: Public Recreation
	Notified: 21 May 1937
	File Reference: 13/03752

SCHEDULE

CO	LUMN 1	COLUMN 2
COA	ASTAL ENVIRONMENTAL PROTECTION	Reserve No. 67607
		Public Purpose: Public Recreation
		Notified: 20 May 1938
		File Reference: 13/03752

SCHEDULE

COLUMN 1	COLUMN 2
COASTAL ENVIRONMENTAL PROTECTION	Reserve No. 85849
	Public Purpose: Public Recreation
	Notified: 24 June 1966
	File Reference: 13/03752

SCHEDULE

COLUMN 1	COLUMN 2
COASTAL ENVIRONMENTAL PROTECTION	Reserve No. 89191
	Public Purpose: Public Recreation
	Notified: 10 May 1974
	File Reference: 13/03752

SCHEDULE

COLUMN 1	COLUMN 2
COMMUNITY PURPOSES	Dedication No. 1000569
	Public Purpose: Town Hall
	Notified: 28 January 1891
	File Reference: MN93R46-003

DISSOLUTION OF RESERVE TRUST

Pursuant to section 92(3) of the *Crown Lands Act 1989*, the reserve trust specified in Column 1 of the Schedule hereunder, which was established in respect of the reserve specified opposite thereto in Column 2 of the Schedule, is dissolved.

The Hon Paul Toole, MP Minister for Lands and Forestry

SCHEDULE

COLUMN 1	COLUMN 2
Billarong Park (R.59970) Reserve Trust	Reserve No. 59970
	Public Purpose: Public Recreation
	Notified: 9 September 1927
	File Reference: 13/03752

SCHEDULE

COLUMN 1	COLUMN 2
Jamieson Park (R.85849) Reserve Trust	Reserve No. 85849
	Public Purpose: Public Recreation
	Notified: 24 June 1966
	File Reference: 13/03752

SCHEDULE

COLUMN 1	COLUMN 2
Lake Park Oval (R61854) Reserve Trust	Reserve No. 61854
	Public Purpose: Public Recreation
	Notified: 9 May 1930
	File Reference: 13/03752

SCHEDULE

COLUMN 1	COLUMN 2
Wakehurst Parkway (R89191) Reserve Trust	Reserve No. 89191
	Public Purpose: Public Recreation
	Notified: 10 May 1974
	File Reference: 13/03752

APPOINTMENT OF RESERVE TRUST AS TRUSTEE OF A RESERVE

Pursuant to section 92(1) of the *Crown Lands Act 1989*, the reserve trust specified in Column 1 of the Schedule hereunder is appointed as trustee of the reserve specified opposite thereto in Column 2 of the Schedule.

The Hon Paul Toole, MP Minister for Lands and Forestry

SCHEDULE

COLUMN 1	COLUMN 2
Narrabeen Lagoon State Park Reserve Trust	Reserve No. 61854 Public Purpose: Public Recreation Notified: 9 May 1930
	Reserve No. 85849 Public Purpose: Public Recreation Notified: 24 June 1966
	Reserve No. 35736 Public Purpose: Public Recreation, Access Notified: 9 May 1903
	Reserve No. 89191 Public Purpose: Public Recreation Notified: 10 May 1974
	Reserve No. 67607 Public Purpose: Public Recreation Notified: 20 May 1938
	Reserve No. 59970 Public Purpose: Public Recreation Notified: 9 September 1927
	Reserve No. 66741 Public Purpose: Public Recreation Notified: 21 May 1937
	File Reference: 13/03752

NOTICE OF PURPOSE OTHER THAN THE DECLARED PURPOSE PURSUANT TO SECTION 34A(2)(b) OF THE CROWN LANDS ACT 1989

Pursuant to section 34A(2)(b) of the *Crown Lands Act 1989*, the Crown reserve(s) specified in Column 2 of the Schedule is to be used or occupied under a relevant interest granted for the purpose(s) specified in Column 1 of the Schedule where such use or occupation is other than the declared purpose of the reserve

The Hon Paul Toole, MP Minister for Lands and Forestry

SCHEDULE

COLUMN 1	COLUMN 2
ACCESS	Reserve No. 84557
	Public Purpose: Future Public Requirements
	Notified: 4 October 1963
	File Reference: 16/04607

SCHEDULE

COLUMN 1	COLUMN 2
RECREATION	Reserve No. 752014
	Public Purpose: Future Public Requirements
	Notified: 29 June 2007
	File Reference: 17/02333

SCHEDULE

COLUMN 1	COLUMN 2
RECREATION	Reserve No. 752040
	Public Purpose: Future Public Requirements
	Notified: 29 June 2007
	File Reference: 17/02333

TAMWORTH OFFICE

NOTIFICATION OF CLOSING OF A ROAD

In pursuance of the provisions of the *Roads Act 1993*, the road hereunder described is closed and the lands comprised therein cease to be public road and the rights of passage and access that previously existed in relation to the road is extinguished. Upon closing, title to the land, comprising the former public road, vests in the body specified in the Schedule hereunder.

The Hon Paul Toole, MP Minister for Lands and Forestry

DESCRIPTION

Parishes – Gill, Gulligal; Counties – Inglis, Darling
Land District – Tamworth; LGA – Tamworth Regional

Road Closed: Lot 1 DP 1204648

File No: 07/0808

SCHEDULE

On closing, the land within Lot 1 DP 1204648 remains vested in the State of New South Wales as Crown land.

TAREE OFFICE

ALTERATION OF CORPORATE NAME OF RESERVE TRUST

Pursuant to section 92(3) of the *Crown Lands Act 1989*, the corporate name of the reserve trust specified in Schedule 1 hereunder, which is trustee of the reserve referred to in Schedule 2, is altered to the corporate name specified in Schedule 3.

The Hon Paul Toole, MP Minister for Lands and Forestry

SCHEDULE 1

Stuarts Point (R74599) Holiday Park Reserve Trust

SCHEDULE 2

Reserve No. 74599

Public Purpose: Public Recreation, Resting Place

Notified: 23 November 1951 File Reference: TE80R33-003

SCHEDULE 3

Stuarts Point Public Recreation (R74599) Reserve Trust

SCHEDULE 1

Stuarts Point Public Recreation (R61657) Reserve Trust

SCHEDULE 2

Reserve No. 61657

Public Purpose: Public Recreation

Notified: 24 January 1930

File Reference: TE80R33-003

SCHEDULE 3

Stuarts Point (R61657) Holiday Park Reserve Trust

WAGGA WAGGA OFFICE

NOTICE OF PURPOSE OTHER THAN THE DECLARED PURPOSE PURSUANT TO SECTION 34A(2)(b) OF THE CROWN LANDS ACT 1989

Pursuant to section 34A(2)(b) of the *Crown Lands Act 1989*, the Crown reserve(s) specified in Column 2 of the Schedule is to be used or occupied under a relevant interest granted for the purpose(s) specified in Column 1 of the Schedule where such use or occupation is other than the declared purpose of the reserve

The Hon Paul Toole, MP Minister for Lands and Forestry

SCHEDULE

COLUMN 1	COLUMN 2
GRAZING	Reserve No. 3379
	Public Purpose: Public Buildings
	Notified: 4 June 1887
	File Reference: 14/05004

SCHEDULE

COLUMN 1	COLUMN 2
GRAZING	Reserve No. 3380
	Public Purpose: Public Buildings
	Notified: 4 June 1887
	File Reference: 14/05004

WESTERN REGION OFFICE

ALTERATION OF PURPOSE/CONDITIONS OF A WESTERN LANDS LEASE

It is hereby notified that in pursuance of the provisions of Section 18J Western Lands Act 1901, the purpose and conditions of the undermentioned Western Lands Lease have been altered as shown.

The Hon PAUL TOOLE, MP Minister for Lands and Forestry

Administrative District - Cobar

Shire - Cobar, County - Canbelego

The purpose of Western Lands Leases 373, 375 & 386, being the land contained within Folio Identifier 6000/768865, 5991/768858 & 5990/768857 have been altered from "Pastoral Purposes" to "Grazing & Cultivation (Dryland)" effective from 17 March 2017.

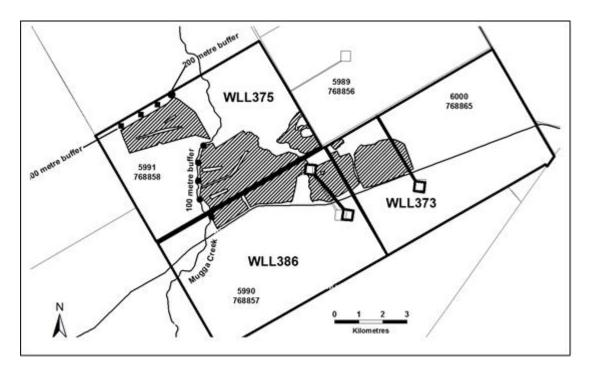
As a consequence of the alteration of purpose/conditions rent will be assessed annually in line with the *Western Lands Act 1901* and Regulations.

The conditions have been altered by the inclusion of the special conditions following.

SPECIAL CONDITIONS ATTACHED TO WESTERN LAND LEASES 373, 375 & 386

- 1. The land leased shall only be used for the purpose of Grazing & Cultivation (Dryland).
- 2. The lessee must ensure that sandhills and other soils with a surface texture of loamy sand or coarser are left uncultivated unless specifically approved by the Commissioner.
- 3. The lessee must ensure land within 60 metres of any texture contrast or duplex soil area remains uncultivated except in accordance with a plan approved by the Commissioner. Texture contrast (or duplex) soils are soil types which have sandy to loamy topsoil abruptly overlying a clay subsoil and are prone to scalding (producing clay pans and hummocks).

- 4. The lessee must ensure areas with a slope greater than 2% remain uncultivated until any soil conservation measures documented in a plan approved by the Commissioner have been implemented at the lessee's expense.
- 5. The lessee must ensure incised drainage lines, other than man-made structures, which carry water after storms are left uncultivated in the channels and for a distance of at least 20 metres on either side of the banks of the channels except when the Commissioner specifies otherwise.
- 6. The lessee must ensure stubble is retained on the soil surface and must not be burnt, except with the approval of the Commissioner or his delegate.
- 7. The lessee must undertake any appropriate measures, at his/her own expense, ordered by the Commissioner to rehabilitate any degraded cultivated areas.
- 8. The lessee must establish windbreaks at his/her expense as may be ordered by the Commissioner to provide adequate protection of the soil.
- 9. The lessee must ensure no cultivation or ancillary works associated with cultivation are undertaken within 100 metres of Mugga Creek (as indicated on the attached diagram) except with the specific approval of the Commissioner.
- 10. The lessee must ensure no cultivation occurs within a range of 200 metres and 300 metres (as indicated on the attached diagram) of the north eastern boundary.
- 11. The lessee must only Dryland cultivate an area of 2,142 hectares as indicated by the hatched area shown on the diagram hereunder, and must ensure that no cultivation or ancillary works associated with any cultivation occurs outside of these areas.



File No:12/07387

Water Notices

SYDNEY WATER ACT 1994 LAND ACQUISITION (JUST TERMS COMPENSATION) ACT 1991

SYDNEY WATER CORPORATION ABN 49 776 225 038

Notice of Compulsory Acquisition of Land at Kellyville

SYDNEY WATER CORPORATION declares, with the approval of His Excellency the Governor and the Executive Council, that the interest in the land described in Schedule 1 of this notice affecting the land described in Schedule 2 of this notice are acquired by compulsory process in accordance with the provisions of the *Land Acquisition (Just Terms Compensation) Act 1991*, for the purposes of the *Sydney Water Act 1994*.

Dated: 16th February 2017

Signed for and on behalf of SYDNEY WATER CORPORATION of 1 Smith Street, Parramatta by GRANT MAY, its duly authorised delegate under section 50(3)(a) of the *Interpretation Act 1987*.

SCHEDULE 1

Freehold land.

SCHEDULE 2

Lot 3 Deposited Plan 1210647

SYDNEY WATER ACT 1994 LAND ACQUISITION (JUST TERMS COMPENSATION) ACT 1991

SYDNEY WATER CORPORATION ABN 49 776 225 038

Notice of Compulsory Acquisition of Land and Easement at Marsfield

SYDNEY WATER CORPORATION declares, with the approval of His Excellency the Governor and the Executive Council, that the interest in the lands described in Schedule 1 of this notice affecting the land described in Schedule 2 of this notice are acquired by compulsory process in accordance with the provisions of the *Land Acquisition (Just Terms Compensation) Act 1991*, for the purposes of the *Sydney Water Act 1994*.

Dated: 29 November 2016

Signed for and on behalf of SYDNEY WATER CORPORATION of 1 Smith Street, Parramatta by GRANT MAY, its duly authorised delegate under section 50(3)(a) of the *Interpretation Act 1987*.

SCHEDULE 1

Freehold land.

Easement for services.

SCHEDULE 2

Freehold land comprising Lot 11 Deposited Plan 1220947

Easement for services on the terms set out in Memorandum AE292282 filed at Land & Property Information over that part of Lot 1 Deposited Plan 522822 shown as 'PROPOSED EASEMENT FOR SERVICES 4.5 WIDE' and designated '(A)' on Deposited Plan 1220947, excepting thereout the easement benefiting Ausgrid created on registration of notice of resumption M519627 filed at Land & Property Information.

WATER ACT 1912

NOTICE OF NSW CIVIL & ADMINISTRATIVE TRIBUNAL HEARING

The NSW Civil & Administrative Tribunal (NCAT) will be convening for a hearing (public inquiry) at Grafton Court House 47 Victoria Street Grafton on Friday 31st March 2017, commencing at approximately 11am. The hearing is in regard to an administrative review of the desirability of granting a licence under the *Water Act 1912* by way of permanent transfer to Dosanjh Investments Pty Ltd & Golden Eagle Berry Farms Corp Pty Ltd for a 150mm pump on the Orara River on Lot 262 DP751383 Parish of Clarenza County of Clarence for irrigation & farming purposes (Ref 1610720).

Other Government Notices

ASSOCIATIONS INCORPORATION ACT 2009

Cancellation of incorporation pursuant to section 74

TAKE NOTICE that the incorporation of the following associations is cancelled by this notice pursuant to section 74 of the *Associations Incorporation Act 2009*.

BELMONT DISTRICT CHAMBER OF COMMERCE INC	Y1400805
GRIFFITH EVANGELICAL BAPTIST MINISTRIES INCORPORATED	INC1301372
THE HOLLANDS FAMILY ASSOCIATION INCORPORATED	INC9879691
LIVING WATER FREEDIVERS INCORPORATED	INC9877803
TENTERFIELD AND DISTRICT BUSINESS ASSOCIATION INCORPORATED	INC9885377

Cancellation is effective as at the date of gazettal.

Dated this 22nd day of March 2017.

Robyne Lunney Delegate of the Commissioner NSW Fair Trading

ASSOCIATIONS INCORPORATION ACT 2009

Cancellation of Registration pursuant to Section 76

TAKE NOTICE that the registration of the following associations is cancelled by this notice pursuant to section 76 of the *Associations Incorporation Act 2009*.

"ASSOCIATION OF THE HOLY SHROUD" INCORPORATED	INC9880239
6TH LIGHT HORSE REGIMENT CUMBERLAND TROOP INCORPORATED	INC9889888
AUSTRALIA INJURY ASSISTANCE ASSOCIATION INCORPORATED	INC9888617
AUSTRALIAN ASSOCIATION OF PROFESSIONAL MANAGERS	INC9880683
INCORPORATED	
AUSTRALIAN CHINESE CULTURE PROMOTION SOCIETY INCORPORATED	INC9881933
AUSTRALIAN NETWORK OF TEAM SERVICES (AUNTS) INC	INC9895276
AUSTRALIAN PRIVATE MIDWIVES ASSOCIATION INCORPORATED	INC9891718
BANGALOW CRICKET CLUB INCORPORATED	Y1798044
CAMDEN TOWN FARM COMMUNITY GARDENS ASSOCIATION	INC9892508
INCORPORATED	
CATTLE CREEK PROGRESS ASSOCIATION INCORPORATED	Y1789339
CHINESE FIRST ALUMNI ASSOCIATION INCORPORATED	INC1401637
CONCORD WEST CRICKET CLUB INCORPORATED	INC9882571
COOBANG VALLEY LANDCARE GROUP INCORPORATED	Y2187614
COOMATOWN INCORPORATED	Y2164239
DERRIWONG – OOTHA LANDCARE GROUP INCORPORATED	Y2096324
EUSTON & DISTRICT SHOW SOCIETY INCORPORATED	INC9874177
GRACE CHRISTIAN COMMUNITY CENTRE INCORPORATED	Y2994628
GULMARRAD RESIDENTS ASSOCIATION INCORPORATED	INC9891774
HOLY GRACE PRESBYTERIAN CHURCH INCORPORATED	INC9888415
HORNSBY ARTS COUNCIL INCORPORATED	INC9882847
KIWANIS CLUB OF DENILIQUIN INCORPORATED	Y1784844
LIONS CLUB OF WOOLI INC	Y0611941
LIVERPOOL AUSTRALIAN SUDANESE COMMUNITY INCORPORATED	INC9881316
MA'UFANGA COMMUNITY OF AUSTRALIA INCORPORATED	INC9888805
MISSION TO SYDNEY MINISTRIES INCORPORATED	INC9893299
NAYIKA INDIAN DANCE INCORPORATED	INC9885977
NETZARIM ANTOECIE INCORPORATED	INC1501280
NEW LIFE CHRISTIAN CENTRE SYDNEY INCORPORATED	INC9890428

NORTH CONARGO LAND MANAGEMENT GROUP INCORPORATED	INC9874840
OXLEY HERITAGE HORSES INCORPORATED	INC9885909
PATIENT CARE TECHNOLOGY GROUP INCORPORATED	Y1687840
PICTON MAGPIES CRICKET CLUB INCORPORATED	INC9888037
POWER – UP MINISTRIES INCORPORATED	INC9887007
REACH FOR OUR STARS INCORPORATED	INC9896911
REDBANK RIPARIAN LANDCARE GROUP INCORPORATED	Y2415829
RIVERINA TORANA CLUB INCORPORATED	INC9883831
SHANDONG FRIENDSHIP ASSOCIATION OF AUSTRALIA INCORPORATED	INC9889217
SHREE KANAGARATNAM SOCIETY INCORPORATED	INC9886587
SOLE PARENTS' UNION INCORPORATED	INC9885318
STOCKTON BIGHT DUNE OPERATORS ASSOCIATION INCORPORATED	INC9876398
SYDNEY MOBILE USER GROUP INCORPORATED	INC9883590
TANELAWN TENNIS CLUB INC	Y1038544
THE BLACK PANTHERS INCORPORATED	INC1300169
THE BUCCANEERS RUGBY UNION CLUB INCORPORATED	INC9889997
THE CHILDREN'S KITCHEN GARDEN INCORPORATED	INC9887763
ULMARRA COMMUNITY ACTION GROUP INCORPORATED	INC9882271
UPPER MACLEAY SPORTS CLUB INC	Y0534341
WAKOOL LAWN TENNIS ASSOCIATION INCORPORATED	Y0475621
WEST COLEAMBALLY WATER MANAGEMENT ASSOCIATION	Y2738601
INCORPORATED	
WESTERN SYDNEY INFORMATION TECHNOLOGY CLUSTER	INC9892094
INCORPORATED	

Cancellation is effective as at the date of gazettal.

Dated this 24th day of March 2017.

Christine Gowland Delegate of the Commissioner NSW Fair Trading

ASSOCIATIONS INCORPORATION ACT 2009

Cancellation of registration pursuant to section 80

TAKE NOTICE that THE AUSTRALIAN & NEW ZEALAND HEAD AND NECK CANCER SOCIETY INCORPORATED INC3425212 became registered under the *Corporations Act 2001* as AUSTRALIAN & NEW ZEALAND HEAD AND NECK CANCER SOCIETY LIMITED CAN 617 606 587, a company limited by guarantee, on the 27th day of FEBRUARY 2017, and accordingly its registration under the *Associations Incorporation Act 2009* is cancelled as of that date.

Robyne Lunney Delegate of the Commissioner, NSW Fair Trading 22nd MARCH 2017

ASSOCIATIONS INCORPORATION ACT 2009

Cancellation of registration pursuant to section 80

TAKE NOTICE that CHRISTIAN CITY CHURCH- GOD IN THE CITY INCORPORATED INC9887066 became registered under the *Corporations Act 2001* as C3 – God in the City Ltd 617 785 949, a company limited by guarantee, on the 6th day of March 2017, and accordingly its registration under the *Associations Incorporation Act 2009* is cancelled as of that date.

Robyne Lunney Delegate of the Commissioner, NSW Fair Trading 17th March 2017

ASSOCIATIONS INCORPORATION ACT 2009

Cancellation of registration pursuant to section 80

TAKE NOTICE that HABONIM DROR AUSTRALIA INCORPORATED INC9879419 became registered under the *Corporations Act 2001* as HABONIM DROR AUSTRALIA LIMITED CAN 153 812 321, a company limited by guarantee, on the 9th day of FEBRUARY 2017, and accordingly its registration under the *Associations Incorporation Act 2009* is cancelled as of that date.

Robyne Lunney Delegate of the Commissioner, NSW Fair Trading 22nd MARCH 2017

COMPANION ANIMALS REGULATION 2008

ORDER

Organisations approved by the Chief Executive, Local Government under clause 16(d) of the Companion Animals Regulation 2008

Pursuant to clause 16(d) of the *Companion Animals Regulation 2008*, the organisation listed in Schedule 1 is hereby approved, subject to the conditions contained in Schedule 2.

SCHEDULE 1

Name of organisation	Address of organisation
Herd2Homes Dog Rescue Inc	PO Box 566
	DENILIQUIN NSW 2710

SCHEDULE 2

- 1. The exemption under clause 16(d) of the *Companion Animals Regulation 2008* from the requirements of section 9 of the *Companion Animals Act 1998* only applies to an animal in the custody of an organisation listed in Schedule 1:
 - a) if the organisation is holding that animal for the sole purpose of re-housing the animal with a new owner; and
 - b) if the organisation maintains appropriate records that show compliance with the *Companion Animals Act 1998*, *Companion Animals Regulation 2008* and the Guidelines for Approval to be an Organisation Exempt from Companion Animal Registration under clause 16(d) of the *Companion Animals Regulation 2008*; and
 - c) if the organisation maintains a register that is made available to the relevant local council and the Office of Local Government as requested. The Register must list the names of all carers involved in the rehoming of animals and the locations of all animals received under the exemption while in the custody of the organisation.
- 2. The exemption under clause 16(d) of the *Companion Animals Regulation 2008* from the requirements of section 9 of the *Companion Animals Act 1998* expires five years from the date of this order, unless revoked or varied at an earlier time.

Sonja Hammond Acting Manager, Performance Office of Local Government

Date: 22 March 2017

CO-OPERATIVES NATIONAL LAW (NSW)

Section 601AA(4) of the Corporations Act 2001 as applied by section 453 of the Co-operatives National Law (NSW)

NOTICE OF PROPOSED DEREGISTRATION – Voluntary

CO-OPERATIVE DETAILS

Co-operative: Future Co-op Ltd Co-operative Number: NSWC31913

NOTICE

The Registrar has received an application to deregister the Co-operative under section 601AA of the *Corporations Act 2001* as applied by section 453 of the *Co-Operatives National Law (NSW)*

The Registrar may deregister the Co-operative when two months have passed since publication of this Notice in the NSW Government Gazette

Dated this 17th day of March 2017 at Bathurst.

Christine Gowland
Director, Registry Services
DELEGATE OF THE REGISTRAR OF CO-OPERATIVES

CO-OPERATIVES NATIONAL LAW (NSW)

Section 601AA(4) of the Corporations Act 2001 as applied by section 453 of the Co-operatives National Law (NSW)

NOTICE OF PROPOSED DEREGISTRATION – Voluntary

CO-OPERATIVE DETAILS

Co-operative: TTL Co-operative Ltd Co-operative Number: NSWC31903

NOTICE

The Registrar has received an application to deregister the Co-operative under section 601AA of the *Corporations Act 2001* as applied by section 453 of the *Co-Operatives National Law (NSW)*

The Registrar may deregister the Co-operative when two months have passed since publication of this Notice in the NSW Government Gazette

Dated this 17th day of March 2017 at Bathurst.

Christine Gowland
Director, Registry Services

DELEGATE OF THE REGISTRAR OF CO-OPERATIVES

ICARE DUST DISEASES CARE

icare dust diseases care, also known as the Dust Diseases Authority (DDA), provides financial compensation and support to people who have a NSW work-related dust disease, and their dependents.

Along with compensation, we also fund ongoing assistance to support quality of life. This can include mobility aids, personal care, medication and treatment from health professionals, as well as general assistance such as domestic support and respite care for families.

icare dust diseases care provides grant funding to groups and organisations that provide support to people with a dust disease and their families.

We now invite applications for funding from eligible support organisations

To apply or for more information, please visit our website at www.icare.nsw.gov.au/ddc

POISONS AND THERAPEUTIC GOODS REGULATION 2008

ORDER

Withdrawal of Drug Authority

In accordance with the provisions of clause 175(1) of the *Poisons and Therapeutic Goods Regulation 2008* an Order has been made on **Dr Peter David Carr (DEN0000999572)**, of Rose Bay NSW 2029, prohibiting him until further notice, as a dental practitioner, from supplying or having possession of drugs of addiction as authorised by clause 101 of the Regulation and issuing a prescription for a drug of addiction as authorised by clause 77 of the Regulation.

This Order is to take effect on and from 20 March 2017.

Dated at Sydney, 15 March 2017.

Dr Nigel Lyons Acting Secretary NSW Health

POISONS AND THERAPEUTIC GOODS REGULATION 2008

ORDER

Withdrawal of Drug Authority

In accordance with the provisions of clause 175(1) of the *Poisons and Therapeutic Goods Regulation 2008* an Order has been made on **Mr Tony Saab (PHA0001061094) of Granville NSW 2142** prohibiting him, until further notice, as a pharmacist, from supplying or having possession of, or manufacturing any preparation, admixture or extract of a drug of addiction as authorised by Clauses 85 and 102 of the Regulation.

This Order is to take effect on and from 31 March 2017.

Dated at Sydney, 10 March 2017

Dr Nigel Lyons Acting Secretary, NSW Health

COUNCIL NOTICES

HAWKESBURY CITY COUNCIL

ROADS ACT 1993

Naming of Roads

Notice is hereby given that Hawkesbury City Council, pursuant to section 162 of the *Roads Act 1993*, has officially named the road(s) as shown hereunder:

Name	Locality	
ALTITUDE STREET	North Richmond	
Description		
Altitude Street is bounded by Lots 101 – 113 DP 1199664, Lots 77, 55 – 56 DP 270758, Plateau Street North		
Richmond, Lots 114 – 129 DP 1199664 and Elevation Street North Richmond.		

NameLocalityCOLLINS STREETNorth Richmond

Description

Collins Street is bounded by Plateau Street North Richmond, Lots 172 – 173 DP 1199658, Pathfinder Way North Richmond (Private Road), Lot 100 DP 1199664, Lot 1 DP 270758 and Highland Entrance North Richmond.

Name	Locality
ELEVATION STREET	North Richmond
Description	

Elevation Street is bounded by Altitude Street North Richmond, Lots 130 – 133 DP 1199664, Mantle Avenue North Richmond, Lots 137 – 138 DP 1199664, Gorge Lane North Richmond and Lots 128 – 129 DP 1199664.

Name	Locality
GORGE LANE	North Richmond
Description	

Gorge Lane is bounded by Plateau Street North Richmond, Lots 115 – 128 DP 1199664, Elevation Street North Richmond and Lots 137, 139 – 153 DP 1199664.

Name	Locality
HIGHLAND ENTRANCE	North Richmond
Description	

Description

Highland Entrance is bounded by Grose Vale Road North Richmond, Range Street (no entry) North Richmond, Lots 98 – 99 DP 1199664, Plateau Street North Richmond, Lot 172 DP 1199658, Collins Street North Richmond and Lot 1 DP 270758.

Name	Locality
MANTLE AVENUE	North Richmond
Description	
3.6 (1.4) 1 1 1 1 1 (122 126 100	170 171 DD 1100 ((4 D)

Mantle Avenue is bounded by Lots 133 – 136, 100, 170 -171 DP 1199664, Pinnacle Rise North Richmond, Lots 165 – 169 DP 1199664, Range Street North Richmond, Lots 155, 161 – 164 DP 1199664, Plateau Street North Richmond and Lots 154, 138 – 152 DP 1199664.

Name	Locality	
PEAK STREET	North Richmond	
Description		
Dools Street is bounded by Late 09	00 DD 1100664 Panga Street North Diahmand and Diatou St	coat Marth

Peak Street is bounded by Lots 98 – 99 DP 1199664, Range Street North Richmond and Plateau Street North Richmond.

Name	Locality
PINNACLE RISE	North Richmond
Description	
Pinnacle Rise is bounded by Mantle Avenue North Richmond, Lots 160, 08, 00 DP 1100664, Summit Ridge	

Pinnacle Rise is bounded by Mantle Avenue North Richmond, Lots 169, 98 -99 DP 1199664, Summit Ridge North Richmond and Lot 170 DP 1199664.

Name	Locality
PLATEAU STREET	North Richmond
Description	
Plateau Street is bounded by Highland Entrance North Richmond, Lot 172 DP 1199658, Lots 2, 77, 55 -56	
DP 270758 Altitude Street North Richmond and Lots 114 - 115 153 - 160 98 - 99 DP 1199664	

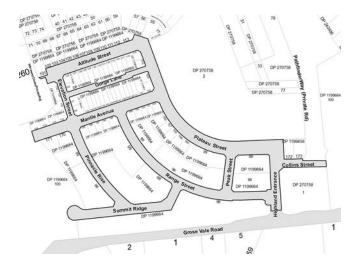
Name	Locality
SUMMIT RIDGE	North Richmond
Description	

Summit Ridge is a cul-de-sac road and is bounded by Lot 98 DP 1199664, Range Street North Richmond, Lot 100 DP 1199664 and Pinnacle Rise North Richmond.

Name	Locality
RANGE STREET	North Richmond
Description	
Range Street is a no through road and commences at Mantle Avenue North Richmond. It is bounded by Lots	

164, 98 – 99 DP 1199664, Peak Street North Richmond, Highland Entrance North Richmond (no entry), Lot 165 DP 1199664 and Mantle Avenue North Richmond.

The attached diagram shows the extent of the road(s):



LAURIE MIFSUD, Acting General Manager, Hawkesbury City Council, PO Box 146, WINDSOR NSW 2756
GNB Ref: 0050 [9064]

LAKE MACQUARIE CITY COUNCIL

ROADS ACT 1993

Section 10

Dedication of Land as Public Road

In accordance with Section 10 of the *Roads Act 1993*, Council dedicates the land held by it and described in the Schedule below as Public Road. BRIAN BELL, General Manager, Lake Macquarie City Council, Administration Building, Main Road, Speers Point 2284.

Schedule

Lot 21 DP 1226000, Lot 1 DP 350939, Lot 281 DP 8939, Lot 101 DP 1215739, Lot 31 DP 1214525, Lot 1001 DP 1217949, Lot 1 DP 1123021.

LIVERPOOL PLAINS SHIRE COUNCIL

ROADS ACT 1993

Notice of Dedication of Land as Public Road at Little Jacks Creek in the Liverpool Plains Shire Council Area

Liverpool Plains Shire Council, by its delegate, dedicates the land described in the schedule below as public road under section 10 of the *Roads Act 1993*.

G TORY, Director Engineering Services, Liverpool Plains Shire Council

Schedule

All those pieces or parcels of land situated in the Liverpool Plains Shire Council area, Parish of Yarramanbah and County of Buckland, shown as Lots 1, 2 and 3 Deposited Plan 1215623.

RICHMOND VALLEY COUNCIL

Roads Act 1993

Dedication of Land as Public Road

NOTICE is hereby given by Richmond Valley Council in pursuance of section 16, Division 2 of Part 2 of the *Roads Act 1993*, that the lands described in Schedule below are hereby dedicated as public road.

Dated at Casino, this 8 March 2017, VAUGHAN MACDONALD, General Manager, Richmond Valley Council, Locked Bag 10, CASINO, N.S.W. 2470

Schedule

The land shown as 'Ivy Street 20.115m wide' and 'Nandabah Street 20.115m wide' being part of the residue land in Deposited Plan 5405 at Rappville in the State of New South Wales.

[9067]

SHOALHAVEN CITY COUNCIL

ROADS ACT 1993

SECTION 10

Dedication of Land as Public Road

NOTICE is hereby given that in accordance with Section 10 of the *Roads Act 1993*, the land described in the Schedule below is dedicated as Public Road. R D PIGG, General Manager, Shoalhaven City Council, Bridge Road, Nowra NSW 2541. File 36109E.

SCHEDULE

Lot 1 in Deposited Plan 1124313. Parish of Nowra, County of St. Vincent, being land off Stringybark Road Nowra Hill. [9068]

WAGGA WAGGA CITY COUNCIL

ROADS ACT 1993

LAND ACQUISITION (JUST TERMS COMPENSATION) ACT 1991 NOTICE OF COMPULSORY ACQUISITION OF LAND

Wagga Wagga City Council declares with the approval of His Excellency the Governor that the lands described in the Schedule below, excluding any mines or deposits of minerals in the lands, are acquired by compulsory process in accordance with the provisions of the *Land Acquisition (Just Terms Compensation) Act 1991* for public road.

Dated at Wagga Wagga this 22 day of March 2017

ROBERT KNIGHT, Acting General Manager, Wagga Wagga City Council, PO Box 20, Wagga Wagga NSW 2650

Schedule

Lot 1 DP1218378

Lot 2 DP1218378

[9069]

PRIVATE NOTICES

CORPORATIONS ACT 2001

Section 509(2)

Subregulation 5.6.12(2)

NOTICE OF MEETING OF CREDITORS AND MEMBERS

TWEED VALLEY WOMEN'S SERVICE INCORPORATED (IN LIQUIDATION)

A.B.N. 45 879 460 962 ("The Association")

NOTICE IS GIVEN that a meeting of the creditors and members of the Association will be held at the offices of BRI Ferrier, Level 30, Australia Square, 264 George Street, Sydney NSW 2000, on Friday, 5 May 2017 at 11:00 am.

The purpose of the meeting is:

- 1. to receive an account showing how the winding up of the Association has been conducted and showing how the property of the Association has been disposed of; and
- 2. to give any necessary explanation of the account(s) received by the meeting.

DATED this 21st day of March 2017

PETER KREJCI Liquidator

BRI FERRIER (NSW) PTY LTD Level 30 Australia Square 264 George Street Sydney NSW 2000

[9070]

By AuthorityGovernment Printer