

Government Gazette

of the State of

New South Wales

Number 24 Friday, 2 March 2018

The New South Wales Government Gazette is the permanent public record of official NSW Government notices. It also contains local council, private and other notices.

From 1 January 2018, each notice in the Government Gazette has a unique identifier that appears in square brackets at the end of the notice and that can be used as a reference for that notice (for example, [n2018-14]).

The Gazette is compiled by the Parliamentary Counsel's Office and published on the NSW legislation website (www.legislation.nsw.gov.au) under the authority of the NSW Government. The website contains a permanent archive of past Gazettes.

To submit a notice for gazettal – see Gazette Information.

By AuthorityGovernment Printer

ISSN 2201-7534

GOVERNMENT NOTICES

Appointments

FISHERIES MANAGEMENT ACT 1994

Appointment of Members to the Fisheries Scientific Committee

I, NIALL BLAIR MLC, Minister for Primary Industries:

- 1. pursuant to section 221ZC of the *Fisheries Management Act 1994*, appoint Associate Professor Mark LINTERMANS as a member of the Fisheries Scientific Committee, for a period commencing on 21 April 2018 and expiring on 6 July 2019;
- 2. pursuant to section 221ZC of the *Fisheries Management Act 1994*, appoint Dr Shane AHYONG as a member of the Fisheries Scientific Committee, for a period commencing on 22 July 2018 and expiring on 6 July 2019;
- 3. pursuant to section 221ZC of the Fisheries Management Act 1994, appoint:
 - Dr Dean GILLIGAN
 - Dr David HARASTI
 - Associate Professor Jane WILLIAMSON and
 - Professor David AYRE

as members of the Fisheries Scientific Committee, for a period of three (3) years commencing on 22 July 2018;

- 4. pursuant to section 221ZE and clause 6 of Schedule 6A of the Fisheries Management Act 1994, appoint:
 - Associate Professor Mark LINTERMANS as Chairperson of the Fisheries Scientific Committee commencing on 21 April 2018; and
 - Associate Professor Jane WILLIAMSON as Deputy Chairperson of the Fisheries Scientific Committee commencing on 22 July 2018.

Dated this 16th February 2018

The Hon. NIALL BLAIR MLC Minister for Primary Industries

[n2018-691]

Roads and Maritime Notices

MARINE SAFETY ACT 1998

MARINE NOTICE

Section 12(2)

REGULATION OF VESSELS – SPECIAL RESTRICTIONS

Location

Swan Hill Bridge, Murray River – 150 metres upstream and downstream of the Swan Hill Bridge, Swan Hill.

Duration

Wednesday 7 March 2018 to Friday 1 June 2018.

Detail

Maintenance works will be conducted on the Swan Hill Bridge between the above times, affecting safe navigation on the Murray River.

Vessel operators are advised divers will be in the water during the works and vessels associated with the diving operations will be displaying an Alpha Flag (a white and blue flag with the blue section featuring a swallow tail).

The above location will be regulated by additional special restrictions, applicable within a marked area (local buoyage and signage).

During daylight hours a closed (blocked) channel will be marked by a series of three shapes in a vertical line comprising ball – triangle – ball, and during the night, or at times of restricted visibility, by a series of three lights in a vertical line comprising red – green – red.

All vessel operators are required to comply with the Special Restrictions outlined below.

All vessel operators and persons using the waters specified above should keep a proper lookout, comply with local buoyage and signage, and exercise extreme caution when navigating near the works.

Special Restrictions

Pursuant to section 12(3) of the *Marine Safety Act 1998*, special restrictions apply to all vessels navigating within the marked area as follows

- A maximum speed of four knots; and
- A 'no wash' zone is imposed.

Penalties may apply (section 12(5) – Marine Safety Act 1998).

For full details visit the Roads and Maritime Services website - www.rms.nsw.gov.au/maritime

Marine Notice: SO1823 Date: 22 February 2018

Deon Vover

Manager Operations South

Delegate

[n2018-692]

MARINE SAFETY ACT 1998

MARINE NOTICE

Section 12(2)

REGULATION OF VESSELS – EXCLUSION ZONE

Location

Lake Illawarra – extending from the shoreline of Burroo Point near the land-based locality of Ski Way Park at Oak Flats.

Duration

7.00am to 3.30pm Saturday 3 March 2018.

Detail

Dragon Boat racing will be held at the location between the above times.

An **EXCLUSION ZONE** is specified during the event and will be created at the location, comprising a square shape approximately 250 metres by 250 metres, including all navigable waters around the public boat ramp and jetties. This will mean that access to and from these facilities will not be available.

Dragon Boats will be competing inside the Zone on a 200 metre long course. Buoys will be in place indicating the start and finish of the course, and the Zone will be monitored by control vessels.

Unauthorised vessels and persons are strictly prohibited from entering the exclusion zone.

All vessel operators and persons using the waters of Lake Illawarra in the vicinity of the event should keep a proper lookout, keep well clear of competing and support vessels, and exercise extreme caution.

Penalties may apply (section 12(5) - Marine Safety Act 1998)

For full details visit the Roads and Maritime Services website – www.rms.nsw.gov.au/maritime

Marine Notice: SO1824 Date: 27 February 2018

Deon Voyer

Operations Manager – South

Delegate

[n2018-693]

MARINE SAFETY REGULATION 2016

APPROVAL OF LIFEJACKET STANDARDS

Clause 121(1)(a) and Schedule 7

I, Angus Mitchell, Executive Director, NSW Maritime Division, a delegate of Roads and Maritime Services (RMS), pursuant to clause 121(1)(a) and Schedule 7 of the *Marine Safety Regulation 2016* (the Regulation), hereby APPROVE the standards specified in SCHEDULE 1 of this Approval as being the standards or specifications required for lifejackets in NSW to lawfully comply with the Regulation.

This Approval does not apply in any particular case where RMS has expressed in writing that it does not apply with respect to a particular style or type of lifejacket.

Object

The Object of this Approval is to communicate the acceptable standards to industry, stakeholders, and to the general community and to promote the safe operation of vessels on NSW waterways.

Publication

This Approval is published in the NSW Government Gazette and may be revoked at any time by Roads and Maritime Services. This Approval takes effect on 20 February 2018 and will continue to have effect until revoked.

Date: 20 February 2018

Angus Mitchell Delegate

SCHEDULE 1

APPROVAL OF LIFEJACKET STANDARDS

1. Item of Equipment: Lifejacket Level 100 or greater

Standards accepted:

- a. ISO 12402-2:2006 Personal flotation devices Part 2: Lifejackets, performance level 275 Safety Requirements
- b. ISO 12402-3:2006 Personal flotation devices Part 3: Lifejackets, performance level 150 Safety Requirements
- c. ISO 12402-4:2006 Personal flotation devices Part 4: Lifejackets, performance level 100 Safety Requirements

2. Item of Equipment: Lifejacket Level 50S or greater

Standard accepted:

a. ISO 12402-5:2006 Personal flotation devices – Part 5: Buoyancy Aids (level 50) – Safety Requirements

[n2018-694]

ROADS ACT 1993

LAND ACQUISITION (JUST TERMS COMPENSATION) ACT 1991

Notice of Compulsory Acquisition and Dedication as Public Road of Land at Mutawintji in the Unincorporated Area

Roads and Maritime Services by its delegate declares, with the approval of His Excellency the Governor, that the land described in the schedule below is acquired by compulsory process under the provisions of the *Land Acquisition (Just Terms Compensation) Act 1991* for the purposes of the *Roads Act 1993* and further dedicates the land as public road under section 10 of the *Roads Act 1993*.

K DURIE

Manager, Compulsory Acquisition & Road Dedication Roads and Maritime Services

Schedule

All that piece or parcel of Crown land situated in the unincorporated area, Parish of Koonburra and County of Mootwingee, shown as Lot 3 Deposited Plan 1183696, being part of the land in Certificate of Title 204/760902.

The land is said to be in the possession of the Crown and Daryl Francis Smith, Margaret Jean Smith, Terry James Smith and Jane Elizabeth Smith (lessees) and Australia and New Zealand Banking Group Limited (mortgagee).

(RMS Papers: SF2017/192401; RO SF2012/015114)

[n2018-695]

ROADS ACT 1993

LAND ACQUISITION (JUST TERMS COMPENSATION) ACT 1991

Notice of Compulsory Acquisition of Land at Beverly Hills in Canterbury Bankstown City Council Area

Roads and Maritime Services by its delegate declares, with the approval of His Excellency the Governor, that the interest in land described in the schedule below is acquired by compulsory process under the provisions of the *Land Acquisition (Just Terms Compensation) Act 1991* for the purposes of the *Roads Act 1993*.

K DURIE

Manager, Compulsory Acquisition & Road Dedication Roads and Maritime Services

Schedule

Interest in Land

A lease for a specified period of four years and eleven months, as described in Memorandum Al8 1 0606 recorded at NSW Land Registry Services, of all that piece or parcel of land situated in Canterbury Bankstown City Council area, Parish of St George and County of Cumberland, shown as Lot B in RMS Sketch SR 4953-CA, being part of the land in Certificate of Title 1463/13705.

(RMS Papers: SF2017/206879; RO SF2015/132293)

[n2018-696]

Mining and Petroleum Notices

Persuant to section 136 of the Mining Act 1992 and section 16 of the Petroleum (Onshore) Act 1991

NOTICE is given that the following applications have been received:

EXPLORATION LICENCE APPLICATIONS

(T18-1028)

No. 5645, HAVERFORD HOLDINGS PTY LTD (ACN 142660553), area of 5 units, for Group 1, dated 21 February, 2018. (Cobar Mining Division).

(T18-1029)

No. 5646, THE AUSTRAL BRICK CO PTY LTD (ACN 000 005 550), area of 28 units, for Group 5, dated 22 February, 2018. (Sydney Mining Division).

NOTICE is given that the following application has been withdrawn:

EXPLORATION LICENCE APPLICATION

(T17-1201)

No. 5595, TRK RESOURCES PTY LTD (ACN 116543081), County of Bland and County of Gipps, Map Sheet (8330). Withdrawal took effect on 21 February, 2018.

NOTICE is given that the following applications for renewal have been received:

(T17-1169)

Exploration Licence No. 6913, MODELING RESOURCES PTY LTD (ACN 169 211 876), area of 84 units. Application for renewal received 4 October, 2017.

(V18-0617)

Authorisation No. 355, BOGGABRI COAL PTY LIMITED (ACN 122 087 398), CHUGOKU ELECTRIC POWER AUSTRALIA RESOURCES PTY. LTD. (ACN 600 294 068) AND NS BOGGABRI PTY LIMITED (ACN 113 447 313), area of 590 hectares. Application for renewal received 7 February, 2018.

(V18-0586)

Exploration Licence No. 2378, CLIMAX AUSTRALIA PTY LIMITED (ACN 002 164 598), area of 38 units. Application for renewal received 20 February, 2018.

(V18-0591)

Exploration Licence No. 6381, IRONBARK ZINC LIMITED (ACN 118 751 027) AND NSW BASE METALS PTY LTD (ACN 126 507 140), area of 45 units. Application for renewal received 20 February, 2018.

(V18-0614)

Exploration Licence No. 8064, RIDGELANDS COAL RESOURCES PTY LIMITED (ACN 141312727), area of 7643 hectares. Application for renewal received 23 February, 2018.

(V18-0611)

Mining Lease No. 1309 (Act 1992), OCEANIC COAL AUSTRALIA PTY LIMITED (ACN 003 856 782), area of 1413.6 hectares. Application for renewal received 23 February, 2018.

TRANSFERS

(V17-1168)

Exploration Licence No. 8484, formerly held by PROTON GEOSCIENCE PTY LTD (ACN 125 500 398) has been transferred to ALTIUS AUSTRALIA PTY LTD (ACN 621 852 944). The transfer was registered on 20 February, 2018.

(V17-1168)

Exploration Licence No. 8485, formerly held by PROTON GEOSCIENCE PTY LTD (ACN 125 500 398) has been transferred to ALTIUS AUSTRALIA PTY LTD (ACN 621 852 944). The transfer was registered on 20 February, 2018.

(V17-1168)

Exploration Licence No. 8569, formerly held by PROTON GEOSCIENCE PTY LTD (ACN 125 500 398) has been transferred to ALTIUS AUSTRALIA PTY LTD (ACN 621 852 944). The transfer was registered on 20 February, 2018.

The Honourable Don Harwin MLC Minister for Resources

[n2018-697]

REQUESTED CANCELLATIONS

Notice is given that the following authorities have been cancelled:

(V18-0379)

Mining Lease No. 155 (Act 1973), TRIAKO RESOURCES PTY LTD (ACN 008 498 119), Parish of Clinton, County of Bathurst; and Parish of Clinton, County of Bathurst, Map Sheet (8731-3-N, 8731-3-N), area of 47.6 hectares. Cancellation took effect on 22 February, 2018.

(V18-0379)

Mining Lease No. 188 (Act 1973), TRIAKO RESOURCES PTY LTD (ACN 008 498 119), Parish of Clinton, County of Bathurst; and Parish of Clinton, County of Bathurst, Map Sheet (8731-3-N, 8731-3-N), area of 16.8 hectares. Cancellation took effect on 22 February, 2018.

The Honourable Don Harwin MLC Minister for Resources

[n2018-698]

PART CANCELLATION

Notice is given that the following authority has been cancelled in part:

(T16-1508)

Exploration Licence No. 4948, SECRETARY OF THE DEPARTMENT OF PLANNING AND ENVIRONMENT.

Description of area cancelled:

An area of 1994 hectares (strata only) has been cancelled. For further information contact Titles Services.

Part cancellation took effect on 31 January, 2018.

The authority now embraces an area of 7898 hectares.

The Honourable Don Harwin MLC Minister for Resources

[n2018-699]

ERRATUM NOTICE

(Z15-2669)

Erratum in Government Gazette No. 23 published 23 February 2018. Application by HV COKING COAL PTY LIMITED to part transfer Coal Lease No. 382 provides the transferee as BLOOMFIELD COLLIERIES PTY LTD (ACN 000 106 972).

(Z16-1016)

Erratum in Government Gazette No. 18 published on 16 February 2018. Transfers registered to MT BOPPY RESOURCES PTY LTD (ACN 611963216) on 22 June 2017 were transferred from POLYMETALS (MT BOPPY) PTY LTD (ACN 129 225 207).

The Honourable Don Harwin MLC Minister for Resources

[n2018-700]

Primary Industries Notices

PREVENTION OF CRUELTY TO ANIMALS INSTRUMENT OF DELEGATION 2018

under the

PREVENTION OF CRUELTY TO ANIMALS ACT 1979

I, SIMON A. Y. SMITH, Secretary of the Department of Industry, in pursuance of section 34C of the *Prevention of Cruelty to Animals Act 1979*, make the following Instrument of Delegation.

Dated this 21st day of February 2018

SIMON A. Y. SMITH,

Secretary

Department of Industry

Explanatory note

This Instrument is made under section 34C of the *Prevention of Cruelty to Animals Act 1979*. The object of this Instrument is to delegate functions conferred or imposed on the Secretary by or under the *Prevention of Cruelty to Animals Act 1979*.

PREVENTION OF CRUELTY TO ANIMALS INSTRUMENT OF DELEGATION 2018

under the

PREVENTION OF CRUELTY TO ANIMALS ACT 1979

1 Name of Instrument

This Instrument is the Prevention of Cruelty to Animals Instrument of Delegation 2018.

2 Commencement

This Instrument commences on the day on which it is signed and will remain in force until it is revoked, whether in whole or in part.

3 Interpretation

(1) In this Instrument:

function includes a power, authority or duty, and exercise a function includes perform a duty.

role includes office.

role title includes title of an office.

the Act means the Prevention of Cruelty to Animals Act 1979.

the Department means the NSW Department of Industry.

the Regulation means the Prevention of Cruelty to Animals Regulation 2012.

- (2) Unless otherwise defined in this Instrument, words and expressions that are defined in the Act have the same meaning in this Instrument.
- (3) Unless otherwise specified, references to a role or role title in this Instrument are references to a role or role title within the Department.
- (4) The summary of a function delegated in Column 2 of Schedules 1 and 2 is only for general explanation and does not limit the delegation of functions under the provisions identified in Column 1 of the Schedules.

4 Delegation of functions

- (1) Pursuant to section 34C of the Act and subject to clause 4(2) below:
 - (a) all of the functions conferred or imposed on the Secretary under the Act (other than the power of delegation) and the Regulation are delegated to the person assigned to the role having the title Director General, NSW Department of Primary Industries;
 - (b) the functions conferred or imposed on the Secretary under the following legislation are delegated to any person assigned to the role having the title specified opposite in Column 3 of Schedules 1 and 2 respectively:
 - (i) the Act as specified in Column 1 of Schedule 1; and

- (ii) the Regulation as specified in Column 1 of Schedule 2.
- (2) The person assigned to the role having the title Director General, NSW Department of Primary Industries or the role having the title specified in Column 3 of Schedule 1 or 2, includes any person who is for the time being acting in that role or performing the duties and responsibilities of that role.

5 Revocation of Prevention of Cruelty to Animals Instrument of Delegation 2016

Pursuant to section 34C of the Act, the *Prevention of Cruelty to Animals Instrument of Delegation 2016* published in NSW Government Gazette No. 29 of 22 April 2016 at pages 932 and 933 is revoked, as is any instrument of delegation revived as a result of this revocation.

Schedule 1 – Delegation of Secretary's functions under the Act

Column 1 Section	Column 2 Summary of functions delegated	Column 3 Role title
Part 2B Power of Secretary to aut	norise seizure and disposal of stock a	animals
24P	Issue an official warning of intention to authorise the seizure and disposal of a stock animal	
24Q	Authorise an inspector to seize and dispose of a stock animal	Deputy Director General, NSW Biosecurity & Food Safety
24R	Authorise a person to act on behalf of the Crown to recover certified disposal costs	Deputy Director General, NSW Biosecurity & Food Safety
24T	Determine the procedure of a Stock Welfare Panel	Deputy Director General, NSW Biosecurity & Food Safety

Schedule 2 – Delegation of Secretary's functions under the Regulation

Column 1 Clause	Column 2 Summary of functions delegated	Column 3 Role title
Part 5 Enforcement		
31A(1) & (3)	Consider the inclusion of a member of the NSW Farmers' Association as a member of a Stock Welfare Panel	

[n2018-701]

Crown Land Notices

1300 886 235 www.crownland.nsw.gov.au

NOTIFICATION OF CLOSING OF A ROAD

In pursuance of the provisions of the *Roads Act 1993*, the road hereunder described is closed and the lands comprised therein cease to be public road and the rights of passage and access that previously existed in relation to the road is extinguished. Upon closing, title to the land, comprising the former public road, vests in the body specified in the Schedule hereunder.

The Hon Paul Toole, MP Minister for Lands and Forestry

DESCRIPTION

Parish – Belar; County – Gowen

Land District – Coonabarabran; LGA – Warrumbungle

Road Closed: Lot 1 DP 1207084

File No: 12/03097:JT

SCHEDULE

On closing, the land within Lot 1 DP 1207084 remains vested in the State of New South Wales as Crown land.

[n2018-702]

NOTIFICATION OF CLOSING OF A ROAD

In pursuance of the provisions of the *Roads Act 1993*, the road hereunder described is closed and the lands comprised therein cease to be public road and the rights of passage and access that previously existed in relation to the road is extinguished. Upon closing, title to the land, comprising the former public road, vests in the body specified in the Schedule hereunder.

The Hon Paul Toole, MP Minister for Lands and Forestry

DESCRIPTION

Parishes – Worinjerong, Walla Walla; County – Leichhardt Land District – Coonamble; LGA – Coonamble

Road Closed: Lots 5-6 DP 1237512

File No: 16/06701

SCHEDULE

On closing, the land within Lot 5 DP1237512 remains vested in the State of New South Wales as Crown land.

On closing, the land within Lot 6 DP1237512 becomes vested in the State of New South Wales as Crown Land.

Council's reference: 564583

[n2018-703]

REVOCATION OF RESERVATION OF CROWN LAND

In pursuance of section 90 of the *Crown Lands Act 1989*, the reservation of Crown land specified in Column 1 of the Schedule hereunder is revoked to the extent specified opposite thereto in Column 2 of the Schedule.

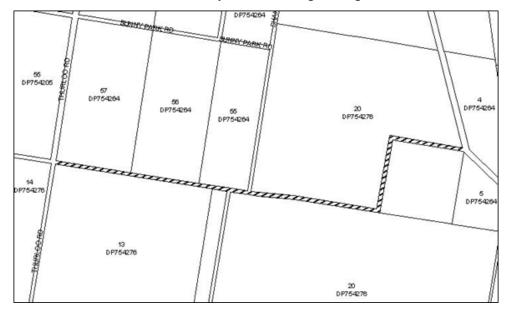
The Hon. PAUL TOOLE, M.P. Minister for Lands and Forestry

SCHEDULE

Column 1	Column 2
Parish: Worinjerong & Walla Walla	The part being:
County: Leichhardt	Road north, east, part within & part south of Lot 20
Land District: Coonamble	DP754276 and north of Lots 12 & 13 DP754276, as per
Local Government Area: Coonamble	hatching on diagram below.
Locality: Gulargambone	
Reserve No.13950	
Public Purpose: Reserve from Lease and License for	
roadway	
Notified: 20 June 1891	
File Reference: 16/06701	

Notes: For the purpose of sale of the unconstructed road within the adjoining landowner's property.

Reservation of Crown land to be revoked shown by black hatching on diagram hereunder



[n2018-704]

ROADS ACT 1993

ORDER

Transfer of Crown Road to a Council

In pursuance of the provisions of Section 151, *Roads Act 1993*, the Crown road specified in Schedule 1 is hereby transferred to the Roads Authority specified in Schedule 2 hereunder and as from the date of publication of this notice and as from that date, the road specified in Schedule 1 ceases to be a Crown Road.

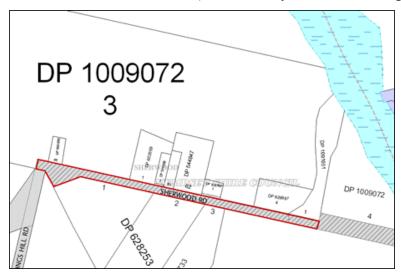
The Hon. Paul Toole, MLC Minister for Lands and Forestry

Schedule 1

Parish – Kullatine County – Dudley Locality – Sherwood

Local Government Area – Kempsey Shire Council

Crown Public Road extending 282 metres, along the southern boundary, from the south west corner of Lot 3 DP 1009072, to the south east corner of Lot 1 DP 1091651 (as indicated by red outline on diagram below).



Schedule 2

Roads Authority: Kempsey Shire Council

Lands File No.TE03H198

[n2018-705]

NOTIFICATION OF CLOSING OF A ROAD

In pursuance of the provisions of the *Roads Act 1993*, the road hereunder described is closed and the lands comprised therein cease to be public road and the rights of passage and access that previously existed in relation to the road is extinguished. Upon closing, title to the land, comprising the former public road, vests in the body specified in the Schedule hereunder.

The Hon Paul Toole, MP Minister for Lands and Forestry

DESCRIPTION

Parish – Bumbaldry; County – Monteagle Land District – Grenfell; LGA – Weddin

Road Closed: Lot 1 DP 1236463

File No: 12/03669

SCHEDULE

On closing, the land within Lot 1 DP 1236463 remains vested in the State of New South Wales as Crown land.

[n2018-706]

NOTIFICATION OF CLOSING OF A ROAD

In pursuance of the provisions of the *Roads Act 1993*, the road hereunder described is closed and the lands comprised therein cease to be public road and the rights of passage and access that previously existed in relation to the road is extinguished. Upon closing, title to the land, comprising the former public road, vests in the body specified in the Schedule hereunder.

The Hon Paul Toole, MP Minister for Lands and Forestry

DESCRIPTION

Parishes – Conimbla, Merriganowry & Broula; County – Forbes

Land District – Cowra; LGA – Cowra

Road Closed: Lots 1-4 DP 1234211

File No: 10/04114

SCHEDULE

On closing, the land within Lots 2-4 DP 1234211 remains vested in the State of New South Wales as Crown land.

On closing, the land within Lot 1 DP1234211 becomes vested in the State of New South Wales as Crown Land.

Council's reference: 339/15

[n2018-707]

ROADS ACT 1993, SECTION 257

ORDER

Correction of Defective Instrument

As per the "Notification of Closing of a Road" 16/07273 which appeared in Government Gazette No 125 dated 17 November 2017, folio 7092, part of the description is hereby amended. Under heading of "description" the words "and Tamworth Regional"; are added after the "LGA" subheading.

[n2018-708]

NOTIFICATION OF CLOSING OF A ROAD

In pursuance of the provisions of the *Roads Act 1993*, the road hereunder described is closed and the lands comprised therein cease to be public road and the rights of passage and access that previously existed in relation to the road is extinguished. Upon closing, title to the land, comprising the former public road, vests in the body specified in the Schedule hereunder.

The Hon Paul Toole, MP Minister for Lands and Forestry

DESCRIPTION

Parish – Yass; County – King Land District – Yass; LGA – Yass Valley

Road Closed: Lot 1 DP 1238318

File No: 10/09804

SCHEDULE

On closing, the land within Lot 1 DP 1238318 remains vested in the State of New South Wales as Crown land.

[n2018-709]

NOTIFICATION OF CLOSING OF A ROAD

In pursuance of the provisions of the *Roads Act 1993*, the road hereunder described is closed and the lands comprised therein cease to be public road and the rights of passage and access that previously existed in relation to the road is extinguished. Upon closing, title to the land, comprising the former public road, vests in the body specified in the Schedule hereunder.

The Hon Paul Toole, MP Minister for Lands and Forestry

DESCRIPTION

Parish – Jocelyn; County – Westmoreland Land District – Bathurst; LGA – Oberon

Road Closed: Lot 1 DP 1239285

File No: 17/11215

SCHEDULE

On closing, the land within Lot 1 DP 1239285 remains vested in the State of New South Wales as Crown land.

[n2018-710]

NOTIFICATION OF CLOSING OF A ROAD

In pursuance of the provisions of the *Roads Act 1993*, the road hereunder described is closed and the lands comprised therein cease to be public road and the rights of passage and access that previously existed in relation to the road is extinguished. Upon closing, title to the land, comprising the former public road, vests in the body specified in the Schedule hereunder.

The Hon Paul Toole, MP Minister for Lands and Forestry

DESCRIPTION

Parish – North Creek; County – Raleigh Land District – Bellingen; LGA – Nambucca

Road Closed: Lot 1 DP 1228632

File No: 09/19110

SCHEDULE

On closing, the land within Lot 1 DP 1228632 remains vested in the State of New South Wales as Crown land.

[n2018-711]

NOTIFICATION OF CLOSING OF A ROAD

In pursuance of the provisions of the *Roads Act 1993*, the road hereunder described is closed and the lands comprised therein cease to be public road and the rights of passage and access that previously existed in relation to the road is extinguished. Upon closing, title to the land, comprising the former public road, vests in the body specified in the Schedule hereunder.

The Hon Paul Toole, MP Minister for Lands and Forestry

DESCRIPTION

Parish – Ruby; County – Buller

Land District – Tenterfield; LGA – Tenterfield

Road Closed: Lot 1 DP 1239308

File No: 17/09892

SCHEDULE

On closing, the land within Lot 1 DP 1239308 remains vested in the State of New South Wales as Crown land.

[n2018-712]

NOTIFICATION OF CLOSING OF A ROAD

In pursuance of the provisions of the *Roads Act 1993*, the road hereunder described is closed and the lands comprised therein cease to be public road and the rights of passage and access that previously existed in relation to the road is extinguished. Upon closing, title to the land, comprising the former public road, vests in the body specified in the Schedule hereunder.

The Hon Paul Toole, MP Minister for Lands and Forestry

DESCRIPTION

Parish - Cooney; County - Harden

Land District - Cootamundra; LGA - Cootamundra-Gundagai Regional

Road Closed: Lots 1-2 DP 1238724

File No: 17/09848

SCHEDULE

On closing, the land within Lot 1 DP 1238724 remains vested in the State of New South Wales as Crown land.

On closing, the land within Lot 2 DP 1238724 becomes vested in the State of New South Wales as Crown Land.

[n2018-713]

NOTIFICATION OF CLOSING OF A ROAD

In pursuance of the provisions of the *Roads Act 1993*, the road hereunder described is closed and the lands comprised therein cease to be public road and the rights of passage and access that previously existed in relation to the road is extinguished. Upon closing, title to the land, comprising the former public road, vests in the body specified in the Schedule hereunder.

The Hon Paul Toole, MP Minister for Lands and Forestry

DESCRIPTION

Parishes - Waterloo, Ditmas; County - Gough

Land District - Glen Innes; LGA - Glen Innes Severn

Road Closed: Lot 1 DP 1208654

File No: 14/09875

SCHEDULE

On closing, the land within Lot 1 DP 1208654 remains vested in the State of New South Wales as Crown land.

[n2018-714]

NOTIFICATION OF CLOSING OF A ROAD

In pursuance of the provisions of the *Roads Act 1993*, the road hereunder described is closed and the lands comprised therein cease to be public road and the rights of passage and access that previously existed in relation to the road is extinguished. Upon closing, title to the land, comprising the former public road, vests in the body specified in the Schedule hereunder.

The Hon Paul Toole, MP Minister for Lands and Forestry

DESCRIPTION

Parish - Waterloo; County - Gough

Land District - Glen Innes; LGA - Glen Innes Severn

Road Closed: Lot 2 DP 1208654

File No: 14/09876

SCHEDULE

On closing, the land within Lot 2 DP 1208654 remains vested in the State of New South Wales as Crown land.

[n2018-715]

ROADS ACT 1993

ORDER

Transfer of a Crown Road to a Council

IN pursuance of the provisions of Section 151, *Roads Act 1993*, the Crown road specified in Column 1 will be transferred to the Roads Authority specified in Column 2, hereunder, as from the date of publication of this notice and as from that date, the roads specified in Column 1 ceases to be a Crown road.

Column 1

Intersection Crown public road and Council public roads comprising Bennetts Road adjoining Lot 177 DP 751385 as shown by red colour Parish Southampton County Clarence at Southampton.



Crown lands ref: 14/06585 Councils ref: 1318053

Column 2

Clarence Valley Council

[n2018-716]

DEDICATION OF CROWN LAND AS PUBLIC ROAD

IT is hereby notified that in pursuance of Section 12 of the *Roads Act 1993*, the crown land particularised below is, from the date of publication of this notice, dedicated as public road. The public road hereby dedicated is declared not to be crown road within the meaning of the *Roads Act 1993*.

The Hon. Paul Toole M.P. Minister for Lands and Forestry

Description

Parishes – Varies Counties – Varies

Land District – Varies

LGA – Wentworth

Lot/DP	Lot/DP	Lot/DP	Lot/DP
1/1197018	9/1197018	18/1197018	28/1197018
2/1197018	10/1197018	19/1197018	29/1197018
3/1197018	12/1197018	20/1197018	30/1197018
4/1197018	13/1197018	21/1197018	31/1197018
5/1197018	14/1197018	22/1197018	32/1197018
6/1197018	15/1197018	24/1197018	33/1197018
7/1197018	16/1197018	25/1197018	34/1197018
8/1197018	17/1197018	26/1197018	35/1197018

Note: Affected parts of Crown Reserves 381, 583, 979, 44614, and 66986 are hereby revoked by this dedication.

File No.: 14/00517

[n2018-717]

NOTIFICATION OF CLOSING OF A ROAD

In pursuance of the provisions of the *Roads Act 1993*, the road hereunder described is closed and the lands comprised therein cease to be public road and the rights of passage and access that previously existed in relation to the road is extinguished. Upon closing, title to the land, comprising the former public road, vests in the body specified in the Schedule hereunder.

DESCRIPTION

Parish – Deringulla; County – Gowen

Land District – Coonabarabran; LGA – Warrumbungle

Road Closed: Lot 2 DP 1239491

File No: 17/08806

SCHEDULE

On closing, the land within Lot 2 DP 1239491 remains vested in the State of New South Wales as Crown land.

[n2018-718]

NOTIFICATION OF CLOSING OF A ROAD

In pursuance of the provisions of the *Roads Act 1993*, the road hereunder described is closed and the lands comprised therein cease to be public road and the rights of passage and access that previously existed in relation to the road is extinguished. Upon closing, title to the land, comprising the former public road, vests in the body specified in the Schedule hereunder.

The Hon Paul Toole, MP Minister for Lands and Forestry

DESCRIPTION

Parish - Riley; County - Richmond

Land District - Lismore; LGA - Richmond Valley

Road Closed: Lot 1 DP 1235753

File No: 17/06146

SCHEDULE

On closing, the land within Lot 1 DP 1235753 becomes vested in the State of New South Wales as Crown land.

[n2018-719]

NOTIFICATION OF CLOSING OF A ROAD

In pursuance of the provisions of the *Roads Act 1993*, the road hereunder described is closed and the lands comprised therein cease to be public road and the rights of passage and access that previously existed in relation to the road is extinguished. Upon closing, title to the land, comprising the former public road, vests in the body specified in the Schedule hereunder.

The Hon Paul Toole, MP Minister for Lands and Forestry

DESCRIPTION

Parishes – Cowcumbala, Cooney; County – Harden

Land District - Cootamundra; LGA - Cootamundra-Gundagai Regional

Road Closed: Lot 1 DP 1234391

File No: 17/04863

SCHEDULE

On closing, the land within Lot 1 DP 1234391 remains vested in the State of New South Wales as Crown land.

[n2018-720]

NOTIFICATION OF CLOSING OF A ROAD

In pursuance of the provisions of the *Roads Act 1993*, the road hereunder described is closed and the lands comprised therein cease to be public road and the rights of passage and access that previously existed in relation to the road is extinguished. Upon closing, title to the land, comprising the former public road, vests in the body specified in the Schedule hereunder.

DESCRIPTION

Parish – Gundemain; County – Jamison Land District – Narrabri; LGA – Narrabri

Road Closed: Lot 1 DP 1238223

File No: 17/09096

SCHEDULE

On closing, the land within Lot 1 DP 1238223 remains vested in the State of New South Wales as Crown land.

[n2018-721]

NOTIFICATION OF CLOSING OF A ROAD

In pursuance of the provisions of the *Roads Act 1993*, the road hereunder described is closed and the lands comprised therein cease to be public road and the rights of passage and access that previously existed in relation to the road is extinguished. Upon closing, title to the land, comprising the former public road, vests in the body specified in the Schedule hereunder.

The Hon Paul Toole, MP Minister for Lands and Forestry

DESCRIPTION

Parish – Stockrington; County – Northumberland Land District – Maitland; LGA – Cessnock

Road Closed: Lot 2 DP 1238483

File No: 17/08349

SCHEDULE

On closing, the land within Lot 2 DP 1238483 remains vested in the State of New South Wales as Crown land.

[n2018-722]

NOTIFICATION OF CLOSING OF A ROAD

In pursuance of the provisions of the *Roads Act 1993*, the road hereunder described is closed and the lands comprised therein cease to be public road and the rights of passage and access that previously existed in relation to the road is extinguished. Upon closing, title to the land, comprising the former public road, vests in the body specified in the Schedule hereunder.

The Hon Paul Toole, MP Minister for Lands and Forestry

DESCRIPTION

Parish – King; County – Selwyn

Land District – Tumbarumba; LGA – Snowy Valleys

Road Closed: Lot 1 DP 1237281

File No: 17/05256

SCHEDULE

On closing, the land within Lot 1 DP 1237281 remains vested in the State of New South Wales as Crown land.

[n2018-723]

NOTIFICATION OF CLOSING OF A ROAD

In pursuance of the provisions of the *Roads Act 1993*, the road hereunder described is closed and the lands comprised therein cease to be public road and the rights of passage and access that previously existed in relation to the road is extinguished. Upon closing, title to the land, comprising the former public road, vests in the body specified in the Schedule hereunder.

DESCRIPTION

Parish - St John; County - Cumberland

Land District – Metropolitan; LGA – Cumberland

Road Closed: Lot 100 DP 1213963

File No: 16/01318

SCHEDULE

On closing, the land within Lot 100 DP 1213963 remains vested in Cumberland Council as operational land for the purposes of the *Local Government Act 1993*.

In accordance with Section 44 of the *Roads Act 1993*, the Crown consents to the land in Lot 100 DP 1213963 being vested in Cumberland Council as operational land, to be given by the Council as compensation for other land acquired by the Council for the purpose of the Roads Act.

Council Reference: GS-530-TP

[n2018-724]

NOTIFICATION OF CLOSING OF A ROAD

In pursuance of the provisions of the *Roads Act 1993*, the road hereunder described is closed and the lands comprised therein cease to be public road and the rights of passage and access that previously existed in relation to the road is extinguished. Upon closing, title to the land, comprising the former public road, vests in the body specified in the Schedule hereunder.

The Hon Paul Toole, MP Minister for Lands and Forestry

DESCRIPTION

Parish – St Luke; County – Cumberland

Land District - Metropolitan; LGA - Liverpool

Road Closed: Lot 21 DP 1239453

File No: 16/08863

SCHEDULE

On closing, the land within Lot 21 DP 1239453 remains vested in Liverpool City Council as operational land for the purposes of the *Local Government Act 1993*.

Council Reference: 2016/0112

[n2018-725]

NOTIFICATION OF CLOSING OF A ROAD

In pursuance of the provisions of the *Roads Act 1993*, the road hereunder described is closed and the lands comprised therein cease to be public road and the rights of passage and access that previously existed in relation to the road is extinguished. Upon closing, title to the land, comprising the former public road, vests in the body specified in the Schedule hereunder.

The Hon Paul Toole, MP Minister for Lands and Forestry

DESCRIPTION

Parish - Clyde; County - Wallace

Land District - Cooma; LGA - Snowy Monaro Regional

Road Closed: Lot 2 DP 1197607

File No: 17/00652

SCHEDULE

On closing, the land within Lot 2 DP 1197607 remains vested in Snowy Monaro Regional Council as operational land for the purposes of the *Local Government Act 1993*.

Council Reference: Thredbo Terrace

[n2018-726]

ROADS ACT 1993 – ORDER

TRANSFER OF A CROWN ROAD TO A COUNCIL

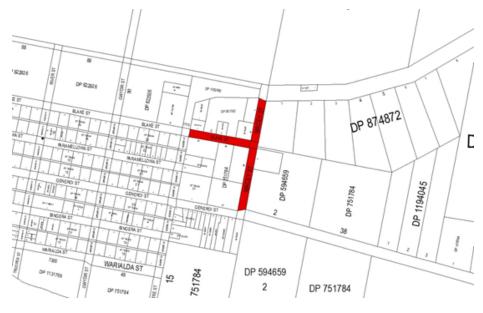
In pursuance of the provisions of section 151, *Roads Act 1993*, the Crown road specified in Schedule 1 is hereby transferred to the Roads Authority specified in Schedule 2 hereunder, and as from the date of publication of this notice, the road specified in schedule 1 ceases to be a Crown road.

The Hon Paul Toole, MP Minister for Lands and Forestry

SCHEDULE 1

Parish – Paramellowa; County – Courallie Land District – Moree; LGA – Moree Shire

Crown road shown coloured in red on diagram hereunder.



SCHEDULE 2

Roads Authority: Moree Plains Shire Council

Lands Reference: 18/00958 Council Reference: FILE15/412

[n2018-727]

NOTIFICATION OF CLOSING OF A ROAD

In pursuance of the provisions of the *Roads Act 1993*, the road hereunder described is closed and the lands comprised therein cease to be public road and the rights of passage and access that previously existed in relation to the road is extinguished. Upon closing, title to the land, comprising the former public road, vests in the body specified in the Schedule hereunder.

The Hon Paul Toole, MP Minister for Lands and Forestry

DESCRIPTION

Parish – Inverary; County – Argyle

Land District – Goulburn; LGA – Goulburn Mulwaree

Road Closed: Lot 2 DP 1237382

File No: 17/08985

SCHEDULE

On closing, the land within Lot 2 DP 1237382 remains vested in the State of New South Wales as Crown land.

[n2018-728]

NOTIFICATION OF CLOSING OF A ROAD

In pursuance of the provisions of the *Roads Act 1993*, the road hereunder described is closed and the lands comprised therein cease to be public road and the rights of passage and access that previously existed in relation to the road is extinguished. Upon closing, title to the land, comprising the former public road, vests in the body specified in the Schedule hereunder.

The Hon Paul Toole, MP Minister for Lands and Forestry

DESCRIPTION

Parish – Valley Valley; County – Raleigh Land District – Bellingen; LGA – Nambucca

Road Closed: Lot 1 DP 1176286

File No: 07/3563

SCHEDULE

On closing, the land within Lot 1 DP 1176286 remains vested in the State of New South Wales as Crown land.

[n2018-729]

APPOINTMENT OF TRUST BOARD MEMBERS

Pursuant to section 93 of the *Crown Lands Act 1989*, the persons whose names are specified in Column 1 of the Schedule hereunder are appointed, for the terms of office specified in that Column, as members of the trust board for the reserve trust specified opposite thereto in Column 2, which has been established and appointed as trustee of the reserve referred to opposite thereto in Column 3 of the Schedule.

The Hon Paul Toole, MP Minister for Lands and Forestry

Schedule

Column 1	Column 2	Column 3
Alan Stanley Kenny (new member) Joseph Francis Holahan (reappointment) Geoffrey Foster Ditton (new member) James Robert Shadlow (reappointment)	Inverell Golf Course Reserve Trust	Reserve No. 96135 Public Purpose: public recreation Notified: 9 July 1982 File Reference: AE82R34
For a term commencing the date of this notice and expiring 01 March 2023.		

[n2018-730]

NOTICE OF PURPOSE OTHER THAN THE DECLARED PURPOSE PURSUANT TO SECTION 34A(2)(b) OF THE CROWN LANDS ACT 1989

Pursuant to section 34A(2)(b) of the *Crown Lands Act 1989*, the Crown reserve(s) specified in Column 2 of the Schedule is to be used or occupied under a relevant interest granted for the purpose(s) specified in Column 1 of the Schedule where such use or occupation is other than the declared purpose of the reserve

Column 1	Column 2
grazing	Reserve No. 770
	Public Purpose: site for future village
	Notified: 25 October 1882
	File Reference: 16/00555

Schedule

Column 1	Column 2
wharf	Reserve No. 72492
	Public Purpose: municipal purposes
	Notified: 31 October 1947
	File Reference: GF05H31

Schedule

Column 1	Column 2
grazing	Reserve No. 95057
dam	Public Purpose: future public requirements
	Notified: 29 May 1981
	File Reference: 17/05862

Schedule

Column 1	Column 2
sporting event	Reserve No. 9519
	Public Purpose: travelling stock
	Notified: 17 August 1889
	File Reference: 18/00045
	Reserve No. 19543
	Public Purpose: trigonometrical purposes
	Notified: 3 February 1894
	File Reference: 18/00045
	Reserve No. 54562
	Public Purpose: rifle range
	Notified: 15 April 1921
	File Reference: 18/00045
	Reserve No. 85070
	Public Purpose: future public requirements
	Notified: 6 November 1964
	File Reference: 18/00045
	Reserve No. 85471
	Public Purpose: future public requirements
	Notified: 1 October 1965
	File Reference: 18/00045
	The Reference. 10/000 13
	Reserve No. 88005
	Public Purpose: trigonometrical purposes
	Notified: 13 November 1970
	File Reference: 18/00045

Column 1	Column 2
	Reserve No. 93655
	Public Purpose: future public requirements
	Notified: 26 September 1980
	File Reference: 18/00045
	Reserve No. 755204
	Public Purpose: future public requirements
	Notified: 29 June 2007
	File Reference: 18/00045
	Reserve No. 755215
	Public Purpose: future public requirements
	Notified: 29 June 2007
	File Reference: 18/00045
	Reserve No. 1016868
	Public Purpose: environmental protection
	Notified: 2 January 2009
	File Reference: 18/00045
	Reserve No. 1016869
	Public Purpose: urban services
	Notified: 2 January 2009
	File Reference: 18/00045
	1115 1151511511501 10/000 10

Column 1	Column 2
seawall	Reserve No. 78605
jetty	Public Purpose: public recreation
site investigation	Notified: 18 May 1956
concrete ramp	File Reference: 18/00681

Schedule

Column 1	Column 2
storage shed	Reserve No. 170024
garden	Public Purpose: access, environmental protection
recreation	Notified: 7 November 1986
	File Reference: 16/09584

Schedule

Column 1	Column 2
waterfront business	Reserve No. 170105 Public Purpose: future public requirements
	Notified: 19 May 1989
	File Reference: 17/10435

Schedule

Column 1	Column 2
entertainment event	Reserve No. 170136
	Public Purpose: future public requirements
	Notified: 27 April 1990
	File Reference: 17/08843

Column 1	Column 2
recreation	Reserve No. 753194 Public Purpose: future public requirements
	Notified: 29 June 2007
	File Reference: 16/09584

Schedule

Column 1	Column 2
amenities building	Reserve No. 10594
concrete ramp	Public Purpose: camping
settling ponds	Notified: 8 February 1890
tank	File Reference: 17/09548
drain water	
landscaping	
parking area	
effluent disposal system	
waste disposal	

Schedule

Column 1	Column 2
dam	Reserve No. 750062
erection of buildings	Public Purpose: future public requirements
residence	Notified: 29 June 2007
sawmill	File Reference: 16/05191
business purposes	

Schedule

Column 1	Column 2
grazing	Reserve No. 94814
shed	Public Purpose: future public requirements
	Notified: 15 May 1981
	File Reference: 17/05666

Schedule

Column 1	Column 2
environmental protection	Reserve No. 71443 Public Purpose: future public requirements Notified: 9 March 1945 File Reference: 18/00414

[n2018-731]

ORDER – AUTHORISATION OF ADDITIONAL PURPOSE UNDER S121A

Pursuant to section 121A of the *Crown Lands Act 1989*, I authorise by this Order, the purpose specified in Column 1 to be an additional purpose to the declared purpose of the reserves specified opposite thereto in Column 2 of the Schedule.

Column 1	Column 2
community purposes	Reserve No. 41681 Public Purpose: public recreation Notified: 15 May 1907 File Reference: 17/11107

[n2018-732]

Water Notices

HUNTER WATER ACT 1991

LAND ACQUISITION (JUST TERMS COMPENSATION) ACT 1991

HUNTER WATER CORPORATION

NOTICE OF COMPULSORY ACQUISITION OF INTEREST IN LAND (EASEMENT) AT MILLFIELD

Hunter Water Corporation declares, with the approval of His Excellency the Governor and the Executive Council that the interest in Land described in the Schedule below is acquired by compulsory process in accordance with the provisions of the Land Acquisition (Just Terms Compensation) Act 1991, for sewerage purposes under the Hunter Water Act 1991.

Dated at Sydney, the 28th day of February 2018.

Jim Bentley Managing Director Hunter Water Corporation

SCHEDULE

Parish – Millfield; County – Northumberland Land District – Millfield; LGA – Cessnock

Interest in Land

Easement rights being Easement for Drainage of Sewage pursuant to Section 88A of the *Conveyancing Act 1919* affecting that part of Lot 100 DP 1096361 identified as 'A' Easement for Waste Water Pumping Station 23 wide in DP1236696.

Hunter Water Reference HW2007-3090

[n2018-733]

HUNTER WATER ACT 1991

LAND ACQUISITION (JUST TERMS COMPENSATION) ACT 1991

HUNTER WATER CORPORATION

NOTICE OF COMPULSORY ACQUISITION OF INTEREST IN LAND (EASEMENTS) AT TERALBA and TORONTO

Hunter Water Corporation declares, with the approval of His Excellency the Governor and the Executive Council that the interest in Land described in the Schedule below is acquired by compulsory process in accordance with the provisions of the *Land Acquisition (Just Terms Compensation) Act 1991*, for water supply purposes under the *Hunter Water Act 1991*.

Dated at Sydney, the 28th day of February 2018.

Jim Bentley Managing Director Hunter Water Corporation

SCHEDULE

Parishes – Awaba and Teralba; County – Northumberland Land Districts – Toronto and Teralba; LGA – Lake Macquarie

Interest in Land

Easement rights being Easement for Water Supply pursuant to Section 88A of the *Conveyancing Act 1919* affecting that part of Lot 6 DP 251755, Lot 8 DP 251755 and Lot 7012 DP 1125788 identified as (A) Easement for Water Supply 6 wide and Lot 7012 DP 1125788 identified as (B) Easement for Water Supply 6 wide & Variable in DP1155576.

Easement rights being Easement for Water Supply pursuant to Section 88A of the *Conveyancing Act 1919* affecting that part of Lot 150 DP 728990, Lot 151 DP 728990 and Lot 9 DP 1089037 identified as (A) Easement for Water Supply 6 wide in DP1155581.

The acquisition of the Easements is a future act to which section 24MD(3) of the *Native Title Act 1993* (Cth) applies. In so far as any Native Title rights and interests may exist over the Crown land affected by the Easement, the "non-extinguishment principle" applies.

Hunter Water Reference HW2008-1282

[n2018-734]

Other Government Notices

ANTI-DISCRIMINATION ACT 1977

EXEMPTION ORDER

Under the provisions of section 126 of the *Anti-Discrimination Act 1977*, an exemption is given from sections 25 and 51 of the *Anti Discrimination Act 1977* to the **INDEPENDENT COMMISSION AGAINST CORRUPTION** to designate and recruit a surveillance operative position for women

This exemption will remain in force for 5 years.

Dated this 26th day of February 2018

Elizabeth Wing Senior Manager, Operations Delegate of the President Anti-Discrimination Board of NSW

[n2018-735]

ANTI-DISCRIMINATION ACT 1977

EXEMPTION ORDER

Under the provisions of section 126 of the *Anti-Discrimination Act 1977*, an exemption is given from sections 8 and 51 of the *Anti-Discrimination Act 1977* to **Goulburn Mulwaree Council** to designate and recruit one traineeship position per year for Aboriginal and Torres Strait Islander persons only.

This exemption will remain in force for 5 years.

Dated this 21st day of February 2018

Elizabeth Wing Senior Manager, Operations Delegate of the President Anti-Discrimination Board of NSW

[n2018-736]

ASSOCIATIONS INCORPORATION ACT 2009

Cancellation of association pursuant to section 76

ERRATUM

THE NOTICE that appeared in the New South Wales Government Gazette No 12 of 2 February 2018, cancelling the FRIENDS OF MALIANA INCORPORATED, INC9895566 was published in error.

The above association remains an Incorporated Association under the Associations Incorporation Act 2009.

This notice corrects this error

DATED this 23th day of February 2018

Christine Gowland Delegate of the Commissioner NSW Fair Trading

[n2018-737]

ASSOCIATIONS INCORPORATION ACT 2009

Cancellation of registration pursuant to section 80

TAKE NOTICE that NATIONAL RURAL HEALTH ALLIANCE INCORPORATED (Y1775306) became registered under the *Corporations Act 2001* as NATIONAL RURAL HEALTH ALLIANCE LTD (620 779 606), a company limited by guarantee on 22 January 2018, and accordingly its registration under the *Associations Incorporation Act 2009* is cancelled as of that date.

Robyne Lunney Delegate of the Commissioner, NSW Fair Trading 28 February 2018

[n2018-738]

ASSOCIATIONS INCORPORATION ACT 2009

Cancellation of incorporation pursuant to section 74

TAKE NOTICE that the incorporation of the following associations is cancelled by this notice pursuant to section 74 of the *Associations Incorporation Act 2009*.

ASSOCIAZIONE FIUMANI SYDNEY INCORPORATED	INC9897051
CANDELO & DISTRICT LANDCARE GROUP INCORPORATED	Y2553520
CENTRAL COAST HISTORICAL MODEL MUSEUM INCORPORATED	INC1601446
CHIPPING NORTON FUND RAISING VOLUNTEERS INCORPORATED	INC9895992
FITZROY FALLS FIRE TRAIL MARATHON INCORPORATED	INC9897193
GLOUCESTER CRAFT & PRODUCE INCORPORATED	INC9888913
ILLAWARRA ECO-TOURISM ASSOCIATION INCORPORATED	INC9896136
INVERELL MEDIEVAL FESTIVAL INCORPORATED	INC1601428
MACEDONIAN COMMUNITY MEMORIAL PAVILLION INCORPORATED	INC9897009

Cancellation is effective as at the date of gazettal.

Dated this 28 February 2018.

Robyne Lunney Delegate of the Commissioner NSW Fair Trading

[n2018-739]

ASSOCIATIONS INCORPORATION ACT 2009

Cancellation of Registration pursuant to Section 76

TAKE NOTICE that the registration of the following associations is cancelled by this notice pursuant to section 76 of the *Associations Incorporation Act 2009*.

INC1501020
INC9888937
INC1700248
INC9889595
INC9880825
Y0830828
INC9888084
INC9874418
INC9891796
INC9891796
Y0639713
INC9883047
INC9885337
INC9885070
INC1401315

SOUTH COAST UNITED FOOTBALL CLUB INCORPORATED	INC9883453
THE PONTIAC CAR CLUB OF AUSTRALIA INCORPORATED	INC9877128
TOUKLEY RUGBY LEAGUE FOOTBALL CLUB INC	Y1469215
TUCABIA PUBLIC SCHOOL P & C ASSOCIATION INCORPORATED	INC9884108
WARNERVALE RUGBY UNION CLUB INCORPORATED	INC9875537

Cancellation is effective as at the date of gazettal.

Dated this 28th day of February 2018.

Christine Gowland Delegate of the Commissioner NSW Fair Trading

[n2018-740]

COMPANION ANIMALS REGULATION 2008

ORDER

Organisations approved by the Chief Executive, Local Government under clause 16(d) of the Companion Animals Regulation 2008

Pursuant to clause 16(d) of the *Companion Animals Regulation 2008*, the organisation listed in Schedule 1 is hereby approved, subject to the conditions contained in Schedule 2.

SCHEDULE 1

Name of organisation	Address of organisation
Sydney's Animal's For Everyone Rehoming Inc	58 Wyong Road, Mosman NSW 2088

SCHEDULE 2

- 1. The exemption under clause 16(d) of the *Companion Animals Regulation 2008* from the requirements of section 9 of the *Companion Animals Act 1998* only applies to an animal in the custody of an organisation listed in Schedule 1:
 - a) if the organisation is holding that animal for the sole purpose of re-housing the animal with a new owner; and
 - b) if the organisation maintains appropriate records that show compliance with the *Companion Animals Act 1998*, *Companion Animals Regulation 2008* and the Guidelines for Approval to be an Organisation Exempt from Companion Animal Registration under clause 16(d) of the *Companion Animals Regulation 2008*; and
 - c) if the organisation maintains a register that is made available to the relevant local council and the Office of Local Government as requested. The Register must list the names of all carers involved in the rehoming of animals and the locations of all animals received under the exemption while in the custody of the organisation.
- 2. The exemption under clause 16(d) of the *Companion Animals Regulation 2008* from the requirements of section 9 of the *Companion Animals Act 1998* expires five years from the date of this order, unless revoked or varied at an earlier time.

Sonja Hammond Manager, Performance Office of Local Government

Date: 22 February 2018

[n2018-741]

CO-OPERATIVES NATIONAL LAW (NSW)

Section 601AA(4) of the Corporations Act 2001 as applied by section 453 of the Co-operatives National Law (NSW)

NOTICE OF PROPOSED DEREGISTRATION – Voluntary

CO-OPERATIVE DETAILS

Circle of Life Organic Co-operative Limited

NSWC32349

NOTICE

The Registrar has received an application to deregister the Co-operative under section 601AA of the *Corporations Act 2001* as applied by section 453 of the *Co-Operatives National Law (NSW)*

The Registrar may deregister the Co-operative when two months have passed since publication of this Notice in the NSW Government Gazette

23 February 2018 at Bathurst.

Christine Gowland
Director, Registry Services
DELEGATE OF THE REGISTRAR OF CO-OPERATIVES

[n2018-742]

PARENTS AND CITIZENS ASSOCIATIONS INCORPORATION ACT 1976

Section 13 (4)

NOTICE OF INCORPORATION OF PARENTS AND CITIZENS ASSOCIATIONS

The following associations are hereby incorporated under the *Parents and Citizens Associations Incorporation Act* 1976.

- 1. Green Valley Public School
- 2. Blacksmiths Public School

Michael Waterhouse General Counsel Department of Education

12 January 2018

[n2018-743]

SURVEYING AND SPATIAL INFORMATION ACT 2002

Registration of Surveyors

PURSUANT to the provisions of the *Surveying and Spatial Information Act 2002*, Section 10(1) (a), the undermentioned persons have been Registered as a Land Surveyor in New South Wales under the *Mutual Recognition Act 1992* from the dates shown.

Name	Address	Effective Date
GERADTS Wayne Stuart	3 Spuce Street Mermaid Waters QLD 4218	23 January 2018

Narelle Underwood President Michael Spiteri Registrar

[n2018-744]

SURVEYING AND SPATIAL INFORMATION ACT 2002

Registration of Surveyors

PURSUANT to the provisions of the *Surveying and Spatial Information Act 2002*, Section 10(1) (a), the undermentioned persons have been Registered as a Mining Surveyor Unrestricted in New South Wales

Name	Address	Effective Date
NEWCOMBE Zachary	PO Box 247 Gunnedah 2380	24 January 2018

Narelle Underwood President Michael Spiteri Registrar

[n2018-745]

COUNCIL NOTICES

ARMIDALE REGIONAL COUNCIL

ERRATUM

In the notice referring to the Naming of Public Roads in the Armidale Dumaresq Local Government Area, Folio 3489, 30 October 2015, the road name Madden Close was incorrectly gazetted. The road name is no longer required, this notice corrects that error.

[n2018-746]

GOULBURN MULWAREE COUNCIL

ROADS ACT 1993

Naming of Roads

Notice is hereby given that Goulburn Mulwaree Council, pursuant to section 162 of the *Roads Act 1993*, has officially named the road(s) as shown hereunder:

Name	Locality
Cameron Road	Middle Arm
Description	
New Road in LOT 3 DP 1166344	

KEN WHEELDON, Manager Land & Property Services, Goulburn Mulwaree Council, 184-194 Bourke Street, GOULBURN NSW 2580

[n2018-747]

GOULBURN MULWAREE COUNCIL

ROADS ACT 1993

Naming of Roads

Notice is hereby given that Goulburn Mulwaree Council, pursuant to section 162 of the *Roads Act 1993*, has officially named the road(s) as shown hereunder:

Name	Locality
Wheeo Road	Goulburn
Description	
Existing Road located in Goulburn Lot 1 DP 853357	

KEN WHEELDON, Manager Land & Property Services, Goulburn Mulwaree Council, 184-194 Bourke Street, GOULBURN NSW 2580

[n2018-748]

INVERELL SHIRE COUNCIL

Local Government Act 1993, Section 713

Sale of Land for Overdue Rates and Charges

NOTICE is hereby given that the Council of the Shire of Inverell has resolved, in pursuance of Section 713 of the *Local Government Act 1993*, to sell the land described hereunder (of which the persons named to be the owners or

in which they appear to have an interest) and on which the amount of rates and charges stated in each case, as at 16 February 2018, is due:

Owners or person having interest in land (a)	Description of land (b)	Amount of rates and charges overdue for more than five (5) years	Amount of all other rates and charges due and in arrears (d)	Total outstanding
		(c)		(e)
R Maison and G A McCann; Mortgage to B and P Podirsky	Lot 14 DP 786586 Rocky Creek Road, ROCKY CREEK 2371	\$1,496.46	\$3,439.12	\$4,935.58
Estate Late S R Austin	Lot 1 & Lot 2 DP 523984 24 Church Street, GILGAI 2360	\$7,738.80	\$12,894.20	\$20,633.00
J A Newton and L P Newton	Lot 12 Sec 5 DP 758036 Frome Street, ASHFORD 2361	\$2,977.04	\$7,795.30	\$10,772.34
G E Hawkins; AF103160 Caveat, M Robinson of PPB	Lot 4 Sec 8 DP 759043 4 Broad Street, WANDERA 2360	\$4,828.55	\$4,464.88	\$9,293.43
E C Body and P C Campbell	Lot 1 DP 723880 Kings Plains Road, INVERELL 2360	\$528.97	\$1,782.55	\$2,311.52
I V Augusta	Lot 1 DP 450011 Long Plain Lane, LONG PLAIN 2360	\$1,899.88	\$2,095.34	\$3,995.22
B E G Admans and J M Admans	Lot 10 DP 113893 Nullamanna Road, PINDAROI 2361	\$1,915.92	\$2,147.10	\$4,063.02
A G B Geddes	Lot 10 Sec 8 DP 758091, Lot 1 Sec 8 DP 758091 Keetah Road, TWIN RIVERS 2410	\$139.59	\$1,728.33	\$1,867.92
A R Schmidt and L C Schmidt	Lot 1 DP 661218 Bedwell Downs Road, YETMAN 2410	\$254.21	\$1,624.02	\$1,878.23

In default of payment to the Council of the amount stated in column (e) above and any other rates (including extra charges) becoming due and payable after publication of this notice, or any arrangements satisfactory to the Council for payment of all such rates and charges being entered into by the rateable person before the time fixed for the sale, the said land will be offered for Auction by Ruralco Property—Davidson and Cameron Real Estate, at the Inverell Shire Council Administration Center, 144 Otho St, Inverell NSW 2360, on Friday 15 June 2018 commencing at 10.00am.

PAUL HENRY, General Manager, Inverell Shire Council, 144 Otho Street, INVERELL NSW 2360

[n2018-749]

LACHLAN SHIRE COUNCIL

ROADS ACT 1993

Naming of Roads

Notice is hereby given that Lachlan Shire Council, pursuant to section 162 of the Roads Act 1993, has officially named the road(s) as shown hereunder:

Name	Locality
POOL LANE	Condobolin
Description	

Commencing at its norther terminus (Bathurst Street, approximately half-way between Whiley Street and Harding Avenue in CONDOBOLIN, NSW), this as yet un-named laneway heads in a south-south-west direction for approximately 150 metres to the local swimming pool car park.

ROBERT HUNT, General Manager, Lachlan Shire Council,

GNB Ref: 0034 [n2018-750]

NEWCASTLE CITY COUNCIL

Roads Act 1993, Section 10

Dedication of Land as Public Road

NOTICE is hereby given that in accordance with the provisions of section 10 of the *Road Act 1993*, the land held by Council, as described in the Schedule below is hereby dedicated as public road.

JEREMY BATH, Chief Executive Officer, The City of Newcastle, PO Box 489, Newcastle, NSW 2300.

SCHEDULE

Lot 21 in Deposited Plan 1096520, Known as 'Settlement Way'.

Lot 2 in Deposited Plan 1111305, Known as 'Workshop Way'.

[n2018-751]

NEWCASTLE CITY COUNCIL

Roads Act 1993, Section 16

Dedication of Land as Public Road

NOTICE is hereby given that in accordance with the provisions of section 16 of the *Road Act 1993*, the land held by Council as described in the Schedule below is hereby dedicated as public road.

JEREMY BATH, Chief Executive Officer, Newcastle City Council, PO Box 489, Newcastle, NSW 2300.

SCHEDULE

The land comprising part of the street known as Fleming Street and adjoining lane, in the Parish of Newcastle, County of Northumberland, shown as road on DP 10717 and DP 9668, shown highlighted on the attached plan.



[n2018-752]

NEWCASTLE CITY COUNCIL

Roads Act 1993, Section 16

Dedication of Land as Public Road

NOTICE is hereby given that in accordance with the provisions of section 16 of the *Road Act 1993*, the land held by Council as described in the Schedule below is hereby dedicated as public road.

JEREMY BATH, Chief Executive Officer, Newcastle City Council, PO Box 489, Newcastle, NSW 2300.

SCHEDULE

The land comprising part of streets in the Parish of Newcastle, County of Northumberland, shown as road on DP 978072, shown highlighted on the attached plan.



[n2018-753]

TAMWORTH REGIONAL COUNCIL

NOTICE is hereby given by Tamworth Regional Council, pursuant to section 50 of the *Local Government Act* 1993, that the land described as Lot 24 DP 38186 is hereby vested in Council as Public Reserve.

P. BENNETT, General Manager, Tamworth Regional Council, PO Box 555, Tamworth NSW 2340.

[n2018-754]

WOLLONGONG CITY COUNCIL

ROADS ACT 1993

Naming of Roads

Notice is hereby given that Wollongong City Council, pursuant to section 162 of the *Roads Act 1993*, has officially named the road(s) as shown hereunder:

Name	Locality
AMY STREET	Thirroul
Description	

Council proposes to rename part of Surfers Parade Thirroul, the south west end as Surfers Parade originally began at the end of McCauley Place and address numbers only extend eastwards. Therefore a logical sequence of address numbers is not available for the south west end of Surfers Parade.

DAVID FARMER, General Manager, Wollongong City Council, 41 Burelli Street, WOLLONGONG NSW 2500

[n2018-755]

WOLLONGONG CITY COUNCIL

ROADS ACT 1993

Naming of Roads

Notice is hereby given that Wollongong City Council, pursuant to section 162 of the *Roads Act 1993*, has officially named the road(s) as shown hereunder:

Name	Locality
CARRICK LANE	Coledale
Description	

Council proposes to name the unnamed lane lane 34 in Coledale "Carrick Lane". The name is after a Mr. Clem Carrick who ran a small sawmill business in Coledale. He cut, collected and treated local wood and sold it locally. He donated wood to the construction of the Emmanuel Church of England in nearby Clifden in 1884 and was known also for assisting local families build their houses.

DAVID FARMER, General Manager, Wollongong City Council, 41 Burelli Street, WOLLONGONG NSW 2500

GNB Ref: 0036

[n2018-756]

WOLLONGONG CITY COUNCIL

ROADS ACT 1993

Naming of Roads

Notice is hereby given that Wollongong City Council, pursuant to section 162 of the *Roads Act 1993*, has officially named the road as shown hereunder:

NAME	LOCALITY
O'Leary Road	Keiraville

Description

The northern section of Robsons Road in Keiraville located between Dallas Street and the Northfields Ave/Robsons Road roundabout.

DAVID FARMER, General Manager, Wollongong City Council, 41 Burelli Street, WOLLONGONG NSW 2500

[n2018-757]

PRIVATE NOTICES

Other Private Notices

ANGLICAN CHURCH OF AUSTRALIA TRUST PROPERTY ACT 1917

Notice under section 14 of the Anglican Church of Australia Trust Property Act 1917 – Anglican Church Diocese of Sydney Christian Education Building Fund

On 12 February 2018, the Standing Committee of the Synod of the Diocese of Sydney, under section 14 of the *Anglican Church of Australia Trust Property Act 1917*,

- (a) declared the existence of a vacancy in the office of trustee of the Anglican Church Diocese of Sydney Christian Education Building Fund, the ACPT having expressed an intention to resign as trustee to facilitate the appointment of NCNC Funds Limited, such vacancy to take effect immediately following the Anglican Church Property Trust Diocese of Sydney resolving to resign as trustee, and
- (b) elected NCNC Funds Limited to be the trustee of the Fund in place of the Anglican Church Property Trust Diocese of Sydney with effect immediately on a vacancy arising.

On 23 February 2018, the ACPT resolved to resign as trustee of the Anglican Church Diocese of Sydney Christian Education Building Fund and the declaration of the vacancy and the appointment of NCNC Funds Limited to the office of trustee of the Anglican Church Diocese of Sydney Christian Education Building Fund took effect.

Dr GN Davies, Archbishop of Sydney, St Andrew's House, Sydney Square, NSW 2000, Tel (02) 9265 1555.

[n2018-758]