

Government Gazette

of the State of

New South Wales

Number 26 Friday, 9 March 2018

The New South Wales Government Gazette is the permanent public record of official NSW Government notices. It also contains local council, private and other notices.

From 1 January 2018, each notice in the Government Gazette has a unique identifier that appears in square brackets at the end of the notice and that can be used as a reference for that notice (for example, [n2018-14]).

The Gazette is compiled by the Parliamentary Counsel's Office and published on the NSW legislation website (www.legislation.nsw.gov.au) under the authority of the NSW Government. The website contains a permanent archive of past Gazettes.

To submit a notice for gazettal – see Gazette Information.

By AuthorityGovernment Printer

ISSN 2201-7534

GOVERNMENT NOTICES

Miscellaneous Instruments

HEALTH INSURANCE LEVIES ACT 1982

NOTICE OF PRESCRIBED RATE

Pursuant to the *Health Insurance Levies Act 1982*, the prescribed rate for the purposes of the Act for the period commencing on 1 April 2018 will be \$1.53.

Stephen R Brady Chief Commissioner of State Revenue

5 March 2018

[n2018-760]

Planning and Environment Notices



Protection of the Environment Operations Act 1997

Order granting exemption under section 284

Background

- a. 7-11 Stores Pty. Ltd. has made application for exemption from provisions of the Protection of the Environment (Clean Air) Regulation 2010 to install prescribed control equipment for petrol dispensers at:
 - Highway Service Centre Lot 12, DP 773041, South Western Freeway (Hume Hwy), Southbound, Pheasants Nest, NSW 2574 (Lot 12 DP773041)
 - Highway Service Centre Lot 1, DP 1147096, South Western Freeway (Hume Hwy), Northbound, Pheasants Nest, NSW 2574 Lot 1 DP1147096)
- Both sites are currently leased from Roads and Maritime Services (RMS) with leases which expire in January 2019.
- c. With limited certainty of tenure, 7-Eleven Stores Pty. Ltd. has been reluctant to proceed with installing vapour recovery stage 2 control equipment (VR2).
- d. 7-11 Stores Pty Ltd has committed to installing VR2 at both sites once occupation rights for both premises has been secured.
- e. 7-Eleven Stores Pty Ltd has a demonstrated commitment to meeting its VR requirements with 180 sites across Sydney, Central Coast, Newcastle and Wollongong Metropolitan areas already VR compliant.

Order

By this Order the Environment Protection Authority ("EPA"), in the circumstances where:

- the EPA is satisfied that it is not practicable to comply with the relevant provision or provisions, by implementing operational changes to plant or practices, and
- the EPA is satisfied that non-compliance with the provision or provisions will not have any significant adverse effect on public health, property or the environment, and
 - a. (iii) the Board of the EPA approves the granting of the exemption."

grants to 7-Eleven Stores Pty. Ltd. [ABN 48 005 299 427] exemption from complying with the following provisions of the Protection of the Environment (Clean Air) Regulation 2010 referred to in Table 1.

Table 1

	Clause	Requirements from which the occupier is exempt					
	60	Equipment and plant to be fitted with control equipment					
		to be use or on the control e	ed or operated, an ose premises unle	y fuel burning ed ess that equipmed ed by this Part	or operate, or cause or allow quipment or industrial plant in ent or plant is fitted with the and that complies with any ng to installation.		
Ph	ione 131 555	Fax +61 2 9995 5999	PO Box A290	59-61 Goulburn St			
P	one +61 2 9995 5555	TTY 133 677	Sydney South	Sydney NSW	info@epa.nsw.gov.au		
fr	om outside NSW)	ABN 43 692 285 758	NSW 1232 Australia	2000 Australia	www.epa.nsw.gov.au		



	(2) The occupier of any premises in or on which is installed any fuel burning equipment or industrial plant fitted with control equipment required by this Part must, if specifications for the commissioning, operation, maintenance or decommissioning of that fuel burning equipment, industrial plant or control equipment are prescribed by this Part, ensure that those specifications are complied with.	
72	Control equipment for petrol dispensers	
	The control equipment required to be fitted to a prescribed petrol dispenser is a vapour recovery system that:	
	 (a) before commissioning, has been certified by the manufacturer or supplier as being of a type that is specified in the standards and guidelines as meeting the hydrocarbon capture efficiency criteria specified in the standards and guidelines for the purposes of this clause, and (b) is installed in accordance with the manufacturer's specifications by a 	
	duly qualified person, and	
	(c) before commissioning, is tested by a duly qualified person in the manner specified in the standards and guidelines for the purposes of this clause.	

This exemption is granted under section 284 of the *Protection of the Environment Operations Act* 1997 (the Act) subject to the following conditions:

- This exemption only applies to 7-Eleven Stores Pty. Ltd. for the sites identified as (i) and (ii) in the background of this Order.
 This exemption ceases at 11.59 pm on 28 February 2019 or 6 months following
- This exemption ceases at 11.59 pm on 28 February 2019 or 6 months following development approval granted from the local planning authority (whichever is sooner).

This order takes effect from the date the order is published in the NSW Government Gazette unless otherwise varied or revoked. The Order may be varied or revoked under section 284 of the Act.

MARK GIFFORD A/Chair and CEO Environment Protection Authority

Date of Determination: 2/3/18



Protection of the Environment Operations Act 1997

Order granting exemption under section 284

Background

- a) Caltex Australia Petroleum Pty Ltd has made application for exemption from provisions of the Protection of the Environment (Clean Air) Regulation 2010 to install prescribed control equipment for petrol dispensers at:
 - Caltex Sylvania Heights, 414-416 Princess Highway, Sylvania Heights, NSW, 2224 (Lot 16 DP700140)
- b) Caltex Australia Petroleum Pty Ltd proposes to install prescribed control equipment for petrol dispensers as part of replacing the entire Underground Petroleum Storage System (UPSS) at the site commencing March 2018.

Order

By this Order the Environment Protection Authority ("EPA"), in the circumstances where:

- the EPA is satisfied that it is not practicable to comply with the relevant provision or provisions, by implementing operational changes to plant or practices, and
- (ii) the EPA is satisfied that non-compliance with the provision or provisions will not have any significant adverse effect on public health, property or the environment, and
- the Board of the EPA approves the granting of the exemption

grants to Caltex Australia Petroleum Pty Ltd [ABN 17 000 032 128] exemption from complying with the following provisions of the Protection of the Environment (Clean Air) Regulation 2010 referred to in Table 1.

Table 1

Clause	Requirements from which the occupier is exempt	
60	Equipment and plant to be fitted with control equipment	
	 (1) The occupier of any premises must not use or operate, or cause or allow to be used or operated, any fuel burning equipment or industrial plant in or on those premises unless that equipment or plant is fitted with the control equipment required by this Part and that complies with any specifications prescribed by this Part relating to installation. (2) The occupier of any premises in or on which is installed any fuel burning equipment or industrial plant fitted with control equipment required by this Part must, if specifications for the commissioning, operation, maintenance or decommissioning of that fuel burning equipment, industrial plant or control equipment are prescribed by this Part, ensure that those specifications are complied with. 	

Phone 131 555 Phone +61 2 9995 5555 TTY 133 677 (from outside NSW)

ABN 43 692 285 758

Fax +61 2 9995 5999 PO Box A290 Sydney South NSW 1232 Australia

59-61 Goulburn St Sydney NSW 2000 Australia

info@epa.nsw.gov.au www.epa.nsw.gov.au



72 Control equipment for petrol dispensers

The control equipment required to be fitted to a prescribed petrol dispenser is a vapour recovery system that:

- (a) before commissioning, has been certified by the manufacturer or supplier as being of a type that is specified in the standards and guidelines as meeting the hydrocarbon capture efficiency criteria specified in the standards and guidelines for the purposes of this clause, and
- (b) is installed in accordance with the manufacturer's specifications by a duly qualified person, and
- (c) before commissioning, is tested by a duly qualified person in the manner specified in the standards and guidelines for the purposes of this clause.

Date of Determination: 2/3/18

This exemption is granted under section 284 of the *Protection of the Environment Operations Act* 1997 (the Act) subject to the following conditions:

- This exemption only applies to Caltex Australia Petroleum Pty Ltd for the site identified as (i)
 in the background of this Order.
- b. This exemption ceases at 11.59 pm on 30 June 2018 or 6 months following development approval granted from the local planning authority (whichever is sooner).

This order takes effect from the date the order is published in the NSW Government Gazette unless otherwise varied or revoked. The Order may be varied or revoked under section 284 of the Act.

MARK GIFFORD A/Chair and CEO Environment Protection Authority

[n2018-762]



Protection of the Environment Operations Act 1997

Order granting exemption under section 284

Background

- a) Kel Campbell Pty Ltd has made application for exemption from provisions of the Protection of the Environment (Clean Air) Regulation 2010 to install prescribed control equipment for storage tanks (VR1) at;
 - 99 Bellevue Road, Figtree NSW 2525 (Lot 1 DP521280)
- b) the service station forecourt and the entire shop and car workshop is constructed on a suspended concrete slab and beams, supported by concrete columns.
- c) When VR1 works commenced on site in 2014, large beams in the base of the concrete slab which support the site were exposed.
- Structural engineering reports undertaken at the site and provided to the EPA confirmed that cutting into the concrete slab above the tanks to install required vapour recovery or spill box equipment will affect the sites' structural integrity.

Order

By this Order the Environment Protection Authority ("EPA"), in the circumstances where:

- 1. the EPA is satisfied that it is not practicable to comply with the relevant provision or provisions, by implementing operational changes to plant or practices, and
- 2. the EPA is satisfied that non-compliance with the provision or provisions will not have any significant adverse effect on public health, property or the environment, and
 - the Board of the EPA approves the granting of the exemption a. (iii)

grants to Kel Campbell Pty Ltd [ABN 11 002 783 342] exemption from complying with the following provisions of the Protection of the Environment (Clean Air) Regulation 2010 referred to in Table 1.

Table 1

(from outside NSW)

ABN 43 692 285 758

	Clause		Requirements from which the occupier is exempt			
	60		Equipment	quipment and plant to be fitted with control equipment		trol equipment
			to be or	e used or opera n those premis rol equipment ifications preso occupier of any ipment or indu Part must, if ntenance or o ustrial plant or o	ted, any fuel burning tes unless that equired by this cribed by this Part premises in or on strial plant fitted with specifications for decommissioning	at use or operate, or cause or allowing equipment or industrial plant in uipment or plant is fitted with the Part and that complies with any relating to installation. Which is installed any fuel burning with control equipment required by the commissioning, operation, of that fuel burning equipment, are prescribed by this Part, ensured with.
Phone	131 555	Fax	+61 2 9995 5999	PO Box A290	59-61 Goulburn St	
Phone	+61 2 9995 5555	TTY	133 677	Sydney South	Sydney NSW	info@epa.nsw.gov.au

2000 Australia

NSW 1232 Australia

www.epa.nsw.gov.au



69 Control equipment for storage tanks on petrol service stations

The following control equipment is required to be fitted to a prescribed storage tank:

- (a) a vapour transfer system by which all vapour displaced by the transfer of petrol into the storage tank is returned to the delivery tank being unloaded by means of a vapour return line,
- (b) a coupling on the vapour return line that makes a vapour-tight connection with the vapour return hose on the delivery tank and that closes automatically when disconnected,
- (c) a submerged fill pipe that terminates below the lowest point of any suction inlet used for the pumping of petrol out of the storage tank,
- (d) for a new petrol service station, an overfill prevention device installed in the tank fill piping or a supply system:
- (i) that slows delivery of petrol into the storage tank to prevent overfilling, and
- (iii) if electrically powered or containing electronic components, that meets the standards specified in the standards and guidelines for the purposes of this sub-clause.
- (e) storage tank overfill protection, comprising a float vent valve positioned:
- above the highest point of any overfill prevention device when in the closed position, and
- (ii) so that the valve shuts off the flow into the storage tank at the level advised by the manufacturer of the storage tank or, if no level is advised, at 95% of the storage tank's capacity,
- (f) spill containment enclosures for all storage tank fill connection points,
- (g) a coupling on the storage tank's fill pipe that makes a liquid-tight connection with the delivery tank's liquid transfer hose,
- (h) secure seals on connection points of tank filling pipes and vapour return pipes that minimise vapour leaks when those pipes are not in active use,
- (i) secure seals for the apertures for the use of a dipstick, if dip hatches are provided on the storage tank,
- (j) fittings on the petrol delivery lines and hoses that are incompatible with the fittings on the vapour return lines and hoses so as to prevent misconnection or the accidental discharge of liquid petrol into the vapour return lines or pipes,
- (k) a storage tank vent pipe that is fitted with:
- (i) a pressure vacuum valve, or other similar device, that:
 - $(\mbox{\sc A})$ meets the pressure vacuum settings criteria specified in the standards and guidelines for the purposes of this sub-clause, and
 - (B) on the advice of a duly qualified person, is of a suitable size and type and possesses suitable safety features, and
 - (C) has been installed as advised by a duly qualified person, and
- (ii) a 10 millimetre orifice that is arranged so that the pressure vacuum valve or other similar device would continue to operate if the orifice were to become blocked.
- (I) in the case of a storage tank fitted with a vapour processing unit, a unit that, before commissioning, has been certified by the manufacturer or supplier as being of a type that is specified in the standards and guidelines as meeting the hydrocarbon capture efficiency criteria specified in the standards and guidelines for the purposes of this sub-clause.



- (2) The occupier of a petrol service station must ensure that a storage tank is tested in the manner specified in the standards and guidelines for the purposes of this sub-clause before any required control equipment is fitted.
- (3) The occupier of a petrol service station must ensure that a storage tank fitted with required control equipment is tested before commissioning in the manner specified in the standards and guidelines for the purposes of this sub-clause.

This exemption is granted under section 284 of the *Protection of the Environment Operations Act* 1997 (the Act) subject to the following conditions:

1. This exemption applies to the occupier of the site as identified as (i) in the background of this Order while operating as an 'existing' service station as defined under the Protection of Environment Operations (Clean Air) Regulation 2010.

This order takes effect from the date the order is published in the NSW Government Gazette unless otherwise varied or revoked. The Order may be varied or revoked under section 284 of the Act.

MARK GIFFORD A/Chair and CEO Environment Protection Authority

Date of Determination: 2/3/18



Protection of the Environment Operations Act 1997

Order granting exemption under section 284

Background

- a) Mr Peter Farah has made application for exemption from provisions of the Protection of the Environment (Clean Air) Regulation 2010 to install prescribed control equipment for storage tanks (VR1) at:
 - Westside Petroleum, 2 Blaxcell Street, Granville NSW 2142 (Lot 1 DP 794229)
- b) The existing service station has been earmarked for demolition and redevelopment into residential and commercial tenancy since February 2014
- c) The proposed development for the site was very complex resulting in a protracted development assessment (DA) process spanning more than 3 years.
- d) Representation has been made on behalf of Mr Farah by Ms Julia Finn Member for Granville.
- e) A new DA has now been lodged with Cumberland Council (DA-529/2017) and determination is expected within 12 months.

Order

By this Order the Environment Protection Authority ("EPA"), in the circumstances where:

- the EPA is satisfied that it is not practicable to comply with the relevant provision or provisions, by implementing operational changes to plant or practices, and
- the EPA is satisfied that non-compliance with the provision or provisions will not have any significant adverse effect on public health, property or the environment, and
- the Board of the EPA approves the granting of the exemption

grants to Mr Peter Farah, exemption from complying with the following provisions of the Protection of the Environment (Clean Air) Regulation 2010 referred to in Table 1.

Table 1

Clause	Requirements from which the occupier is exempt	
60	Equipment and plant to be fitted with control equipment	
	 (1) The occupier of any premises must not use or operate, or cause or allow to be used or operated, any fuel burning equipment or industrial plant in or on those premises unless that equipment or plant is fitted with the control equipment required by this Part and that complies with any specifications prescribed by this Part relating to installation. (2) The occupier of any premises in or on which is installed any fuel burning equipment or industrial plant fitted with control equipment required by this Part must, if specifications for the commissioning, operation, maintenance or decommissioning of that fuel burning equipment, industrial plant or control equipment are prescribed by this Part, ensure that those specifications are complied with. 	
31 555 Fax +	61 2 9995 5999 PO Box A290 59-61 Goulburn St	

Phone 13 **Phone** +61 2 9995 5555 **TTY** 133 677 (from outside NSW)

ABN 43 692 285 758

Sydney South NSW 1232 Australia

Sydney NSW 2000 Australia info@epa.nsw.gov.au www.epa.nsw.gov.au



69 Control equipment for storage tanks on petrol service stations

The following control equipment is required to be fitted to a prescribed storage tank:

- (a) a vapour transfer system by which all vapour displaced by the transfer of petrol into the storage tank is returned to the delivery tank being unloaded by means of a vapour return line,
- (b) a coupling on the vapour return line that makes a vapour-tight connection with the vapour return hose on the delivery tank and that closes automatically when disconnected,
- (c) a submerged fill pipe that terminates below the lowest point of any suction inlet used for the pumping of petrol out of the storage tank,
- (d) for a new petrol service station, an overfill prevention device installed in the tank fill piping or a supply system:
- (i) that slows delivery of petrol into the storage tank to prevent overfilling, and
- (ii) if electrically powered or containing electronic components, that meets the standards specified in the standards and guidelines for the purposes of this sub-clause.
- (e) storage tank overfill protection, comprising a float vent valve positioned:
- (i) above the highest point of any overfill prevention device when in the closed position, and
- (ii) so that the valve shuts off the flow into the storage tank at the level advised by the manufacturer of the storage tank or, if no level is advised, at 95% of the storage tank's capacity,
- (f) spill containment enclosures for all storage tank fill connection points,
- (g) a coupling on the storage tank's fill pipe that makes a liquid-tight connection with the delivery tank's liquid transfer hose,
- (h) secure seals on connection points of tank filling pipes and vapour return pipes that minimise vapour leaks when those pipes are not in active use,
- (i) secure seals for the apertures for the use of a dipstick, if dip hatches are provided on the storage tank,
- (j) fittings on the petrol delivery lines and hoses that are incompatible with the fittings on the vapour return lines and hoses so as to prevent misconnection or the accidental discharge of liquid petrol into the vapour return lines or pipes,
- (k) a storage tank vent pipe that is fitted with:
- (i) a pressure vacuum valve, or other similar device, that:
 - $(\mbox{\sc A})$ meets the pressure vacuum settings criteria specified in the standards and guidelines for the purposes of this sub-clause, and
 - (B) on the advice of a duly qualified person, is of a suitable size and type and possesses suitable safety features, and
 - (C) has been installed as advised by a duly qualified person, and
- (ii) a 10 millimetre orifice that is arranged so that the pressure vacuum valve or other similar device would continue to operate if the orifice were to become blocked,
- (I) in the case of a storage tank fitted with a vapour processing unit, a unit that, before commissioning, has been certified by the manufacturer or supplier as being of a type that is specified in the standards and guidelines as meeting the hydrocarbon capture efficiency criteria specified in the standards and guidelines for the purposes of this sub-clause.



- (2) The occupier of a petrol service station must ensure that a storage tank is tested in the manner specified in the standards and guidelines for the purposes of this sub-clause before any required control equipment is fitted.
- (3) The occupier of a petrol service station must ensure that a storage tank fitted with required control equipment is tested before commissioning in the manner specified in the standards and guidelines for the purposes of this sub-clause.

Date of Determination: 2/3/18

This exemption is granted under section 284 of the *Protection of the Environment Operations Act* 1997 (the Act) subject to the following conditions:

- 1. This exemption applies only to Mr Peter Farah being the current occupier for the site identified as (i) in the background of this Order.
- 2. This exemption ceases at 11.59 pm on 28 February 2019 or 6 months following development approval being granted from the local planning authority (whichever is sooner).

This order takes effect from the date the order is published in the NSW Government Gazette unless otherwise varied or revoked. The Order may be varied or revoked under section 284 of the Act.

MARK GIFFORD A/Chair and CEO Environment Protection Authority

[n2018-764]

Roads and Maritime Notices

MARINE SAFETY ACT 1998

MARINE NOTICE

Section 12(2)

REGULATION OF VESSELS – EXCLUSION ZONE

Location

Lake Wyangan, Griffith

Duration

7.00am to 6.00pm – Saturday 10 March and Sunday 11 March 2018.

Detail

Competitive powerboat races will be conducted on the navigable waters of Lake Wyangan on the above dates. High speed power vessels will be active in the area during the event, presenting a significant potential hazard to other waterway users.

An **EXCLUSION ZONE** is specified during the event and will comprise the entirety of Lake Wyangan. This will (in effect) close the Lake between the above times for this event. The zone will also be patrolled by control vessels.

Unauthorised vessels and persons are strictly prohibited from entering the exclusion zone.

Vessel operators and persons in the vicinity must keep a proper lookout, exercise caution and keep well clear of participating vessels and support vessels.

Penalties may apply (section 12(5) – Marine Safety Act 1998)

For full details visit the Roads and Maritime Services website - www.rms.nsw.gov.au/maritime

Marine Notice: SO1806

Date: 2 March 2018 Deon Voyer

Deon Voyer Delegate

[n2018-765]

MARINE SAFETY ACT 1998

MARINE NOTICE

Section 12(2)

REGULATION OF VESSELS – EXCLUSION ZONE

Location

Manning River, Taree – Adjacent to Queen Elizabeth Park, between Goat Island & Endeavour Place Boat ramp.

Duration

7.00am to 5.30pm - Saturday 10 March 2018

7.00am to 5.30pm - Sunday 11 March 2018

Detail

A rowing regatta will be conducted on the navigable waters of Manning River as specified above.

An **EXCLUSION ZONE** is specified during the event. The exclusion zone will be marked by course buoys and control vessels that will shadow the rowing sculls throughout the event.

Control vessels will, at times during the event, authorise local vessel traffic to transit the exclusion zone during breaks in the event.

All vessel operators and persons in the vicinity of the event should comply with directions issued from control vessels, keep a proper lookout, keep well clear of competing and support vessels and exercise extreme caution at all times when navigating near the exclusion zone.

Unauthorised vessels and persons are strictly prohibited from entering the exclusion zone other than by way of the transit arrangements outlined above.

Penalties may apply (Section 12(5) – Marine Safety Act 1998)

For full details visit the Roads and Maritime Services website - www.rms.nsw.gov.au/maritime

Marine Notice NH1824

Date: 26 February 2018

Marcus Cahill

A/Manager Operations North

Delegate

[n2018-766]

MARINE SAFETY ACT 1998

MARINE NOTICE

Section 12(2)

REGULATION OF VESSELS - EXCLUSION ZONE

Location

Murray River – near the township of Robinvale (Victoria) and between the following locations on the following dates:

- 7.30am to 2.00pm, Saturday 10 March 2018 between the 1122km river marker (1km downstream of the Robinvale-Euston Road Bridge) and the 1164km river marker (junction of the Murray River and Bonvaricall Creek)
- 2.00pm to 7.00pm, Saturday 10 March 2018 between the 1122km river marker (1km downstream of the Robinvale-Euston Road Bridge) and the 1140km river marker (2km upstream of the Bumbang Cutting).
- 7.30am to 7.00pm, Sunday 11 March 2018 between the 1122km river marker (1km downstream of the Robinvale-Euston Road Bridge) and the 1164km river marker (junction of the Murray River and Bonvaricall Creek).

Duration

7.30am to 7.00pm – Saturday 10 March and Sunday 11 March 2018.

Detail

Competitive ski racing will be conducted on the waters of the Murray River as specified above.

The event will involve the use of high speed power vessels, persons being towed at speed using tow-lines, and persons in the water from time to time – presenting a significant potential hazard to other waterway users.

An **EXCLUSION ZONE** is specified during the event between the times specified above and will comprise the entirety of the Murray River between the locations detailed on the respective days above. The zone will be marked by buoys and patrolled by control vessels.

Unauthorised vessels (i.e. vessels that are not already lawfully moored in the exclusion zone) and persons are strictly prohibited from entering the exclusion zone.

In addition, pursuant to section 12(3) of the *Marine Safety Act 1998*, for the duration of the event, **SPECIAL RESTRICTIONS** are imposed on vessels that are lawfully moored within the exclusion zone as follows:

- Vessels lawfully moored within the exclusion zone must remain at their moorings and MUST NOT be operated during the event.
- All vessels lawfully moored or secured to the riverbank within the exclusion zone are required to be placed parallel to the river bank, and in a safe location well away from river bends and corners.

Occupants of moored vessels are strongly urged to vacate their vessels during the event, and if they wish to view the race, to do so from shore.

All vessel operators and persons in the vicinity must keep a proper lookout, exercise caution and keep well clear of participating vessels, support vessels and persons in the water.

Penalties may apply (section 12(5) - Marine Safety Act 1998)

For full details visit the Roads and Maritime Services website - www.rms.nsw.gov.au/maritime

Marine Notice: SO1802

Date: 2 March 2018

Deon Voyer Delegate

[n2018-767]

MARINE SAFETY ACT 1998

MARINE NOTICE

Section 12(2)

REGULATION OF VESSELS - EXCLUSION ZONE

Location

Duranbah Beach, Tweed Heads.

Duration

8.00am to 6.00pm – Saturday 10 March 2018 to Thursday 22 March 2018.

Detail

A surfing event may be conducted at Duranbah Beach in the event that the alternative location of Snapper Rocks is not suitable for use.

An **EXCLUSION ZONE** is specified during the event, which will be marked by course buoys and control vessels. For the avoidance of doubt, the exclusion zone will only be effective when clearly marked by course rounding buoys and the presence of control vessels.

Unauthorised vessels and persons are prohibited from entering the exclusion zone.

All vessel operators and persons in the vicinity of the event should keep a proper lookout, keep well clear of competitors and support vessels, and exercise extreme caution.

Penalties may apply (Section 12(5) – Marine Safety Act 1998)

For full details visit the Roads and Maritime Services website - www.rms.nsw.gov.au/maritime

Marine Notice NH1815

Date: 5 March 2018

Marcus Cahill

A/Manager Operations North

Delegate

[n2018-768]

ROADS ACT 1993

LAND ACQUISITION (JUST TERMS COMPENSATION) ACT 1991

Notice of Compulsory Acquisition of Land at Grafton in the Clarence Valley Council Area

Roads and Maritime Services by its delegate declares, with the approval of His Excellency the Governor, that the land described in the schedule below is acquired by compulsory process under the provisions of the *Land Acquisition (Just Terms Compensation) Act 1991* for the purposes of the *Roads Act 1993*.

K DURIE

Manager, Compulsory Acquisition & Road Dedication Roads and Maritime Services

Schedule

All that piece or parcel of land situated in the Clarence Valley Council area, Parish of Great Marlow and County of Clarence, shown as Lot 4 Deposited Plan 1226815, being land remaining in Deed of Conveyance Book 433 Number 606, excluding any existing easements from the compulsory acquisition of the said Lot 4.

The land is said to be in the possession of the Estate of the Late Edward Chapman Lewington (registered proprietor) and Roads and Maritime Services (occupant).

(RMS Papers: SF2017/208373; RO SF2016/143037)

[n2018-769]

ROADS ACT 1993

LAND ACQUISITION (JUST TERMS COMPENSATION) ACT 1991

Notice of Compulsory Acquisition of Land at Beecroft, Wahroonga, Thornleigh and West Pennant Hills in the Hornsby Shire Council, Ku-ring-gai Council and The Hills Shire Council Areas

Roads and Maritime Services by its delegate declares, with the approval of His Excellency the Governor, that the land described in the schedules below is acquired by compulsory process under the provisions of the *Land Acquisition (Just Terms Compensation) Act 1991* for the purposes of the *Roads Act 1993*.

K DURIE

Manager, Compulsory Acquisition & Road Dedication Roads and Maritime Services

Schedule 1

All those pieces or parcels of public road situated in the Hornsby Shire Council area, Parishes of Field of Mars and South Colah and County of Cumberland, shown as:

Lots 41 and 71 Deposited Plan 1208066;

Lots 65 and 98 Deposited Plan 1208231;

Lots 58 to 63 inclusive and 65 to 70 inclusive Deposited Plan 1208233;

Lots 13 and 16 Deposited Plan 1209759;

Lots 101 and 102 Deposited Plan 1209779;

Lots 27 and 36 Deposited Plan 1209955;

Lots 30, 31, 44 and 45 Deposited Plan 1209974;

Lots 33, 38, 59 and 64 Deposited Plan 1210218;

Lots 42 and 69 Deposited Plan 1210297;

Lots 44 and 64 Deposited Plan 1211458;

Lots 28, 35, 47 and 54 Deposited Plan 1211750;

Lots 36, 47, 57, 60, 71 and 81 Deposited Plan 1211765;

Lots 33 and 52 Deposited Plan 1211835;

Lots 16, 17, 24, 26, 27 and 34 Deposited Plan 1211858;

Lots 37 and 54 Deposited Plan 1211909;

Lots 9 to 16 inclusive and 17 to 24 inclusive Deposited Plan 1212562;

Lots 177 and 178 Deposited Plan 1212765;

Lots 181, 203, 204 and 205 Deposited Plan 1212847;

Lots 48 and 51 Deposited Plan 1212998;

Lots 66 and 87 Deposited Plan 1213607;

Lots 121 and 140 Deposited Plan 1213697;

Lots 33, 35, 42 and 44 Deposited Plan 1213773;

Lots 42, 49, 61 and 68 Deposited Plan 1213819;

Lots 16 and 22 Deposited Plan 1213822;

Lots 75 and 103 Deposited Plan 1213829;

Lots 62, 66, 87 and 91 Deposited Plan 1214069;

Lots 55 to 64 inclusive Deposited Plan 1217420;

Lots 4 and 7 Deposited Plan 1217496;

Lots 43 and 60 Deposited Plan 1217572;

Lots 31 to 37 inclusive and 45 to 51 inclusive Deposited Plan 1218642;

Lots 22 and 24 Deposited Plan 1218643;

Lots 55, 60, 67 and 72 Deposited Plan 1218719;

Lots 20 and 34 Deposited Plan 1218765; and

Lots 38, 41, 46 and 49 Deposited Plan 1222233.

Schedule 2

All those pieces or parcels of public road situated in the Ku-ring-gai Council area, Parishes of Gordon and South Colah and County of Cumberland, shown as:

Lots 34 and 57 Deposited Plan 1208201;

Lots 51, 53 to 58 inclusive, 60, 61, 65, 80, 82 to 87 inclusive, 89, 90 and 94 Deposited Plan 1210393;

Lots 8, 9, 10, 13, 14 and 15 Deposited Plan 1211814;

Lots 2 and 3 Deposited Plan 1212999; and

Lots 27 and 31 Deposited Plan 1213779.

Schedule 3

All those pieces or parcels of public road situated in The Hills Shire Council area, Parish of Field of Mars and County of Cumberland, shown as:

Lots 24 to 30 inclusive, 38 to 44 inclusive, 52 and 53 Deposited Plan 1218642; and

Lots 42, 44, 50 and 52 Deposited Plan 1222233.

Schedule 4

All those pieces or parcels of Crown road situated in Hornsby Shire Council, Ku-ring-gai Council and The Hills Shire Council areas, Parishes of Field of Mars and South Colah and County of Cumberland, shown as:

Lots 57 and 64 Deposited Plan 1208233;

Lots 15 and 20 Deposited Plan 1209764;

Lots 39 and 60 Deposited Plan 1210179;

Lots 49 and 69 Deposited Plan 1211458;

Lots 42 and 61 Deposited Plan 1211835;

Lots 7, 9, 12 and 14 Deposited Plan 1213603;

Lots 59 and 80 Deposited Plan 1213607;

Lots 23 and 25 Deposited Plan 1218643;

Lots 101 and 102 Deposited Plan 1218644; and

Lots 39, 45, 47 and 53 Deposited Plan 1222233.

(RMS papers: SF2017/213016; RO SF2014/076318)

[n2018-770]

ROADS ACT 1993

Order - Sections 46, 49, 54 and 67

Bellingen Shire and Coffs Harbour City Council areas

Declaration as Freeway (including partial Repeal as Controlled Access Road) of part of the Pacific Highway between Raleigh and Boambee

I, the Minister for Roads, Maritime and Freight, by this order:

- 1. repeal the parts of the order published in Government Gazette No 108 of 6 July 2001 on page 5311 which:
 - a. declared the main road described in Schedules 1 and 2 of that declaration to be controlled access road; and

- b. declared the public road described in Schedule 1 of that declaration to be main road; but only in so far as these parts pertain to the land described in Schedule 1 hereunder; and
- 2. repeal the parts of the order published in Government Gazette No 200 of 17 December 2004 on page 9513 which:
 - a. declared the main road described in Schedules 2 and 3 of that declaration to be controlled access road; and
 - b. declared the public road described in Schedules 2 and 3 of that declaration to be main road; but only in so far as these parts pertain to the land described in Schedule 2 hereunder; and
- 3. pursuant to Sections 46, 48, 54 and 67 of the *Roads Act 1993*:
 - a. dedicate as public road the land described in Schedules 3 and 4 under;
 - b. declare to be a main road the said public road described in Schedule 4 and the public road described in Schedule 5 under;
 - c. declare to be a freeway the said main road described in Schedules 4 and 5;
 - d. declare that access to the said freeway is restricted; and
 - e. specify in Schedule 6 under, the points along the freeway at which access may be gained to or from other public roads.

The Hon MELINDA PAVEY MP

Minister for Roads, Maritime and Freight

Schedule 1

All those pieces or parcels of land situated in the Bellingen Shire Council area, Parish of North Bellingen and County of Raleigh, shown as:

Lots 9 and 13 Deposited Plan 852143; and

Lot 105 Deposited Plan 1011324.

[Note: The effect of the repeal in relation to the land in this schedule is that this land remains public road but is no longer Controlled Access Road.]

Schedule 2

All those pieces or parcels of land situated in the Coffs Harbour City Council area, Parish of Bonville and County of Raleigh, shown as:

Lots 8 and 14 Deposited Plan 1049350; and

Lots 24, 25 and 26 Deposited Plan 861056.

[Note: The effect of the repeal in relation to the land in this schedule is that this land remains public road but is no longer Controlled Access Road.]

Schedule 3

All those pieces or parcels of land situated in the Coffs Harbour City Council area, Parish of Bonville and County of Raleigh, shown as:

Lots 4, 5 and 6 Deposited Plan 1192930;

Lot 3 Deposited Plan 1084917;

Lots 214, 217, 223, 224, 226 and 227 Deposited Plan 1014782;

Lot 1 Deposited Plan 252732, exclusive of that part of the said Lot 1 that was dedicated as public road in Notification of Resumption vide Government Gazette No 118 of 17 September 1976 folio 4042, being part of the land in Certificate of Title Folio Identifier 1/1004796;

Lot 14 Deposited Plan 1187228;

Lots 20 to 23 inclusive Deposited Plan 1192543;

Lots 315 to 318 inclusive Deposited Plan 1012444;

Lots 10 and 11 Deposited Plan 1192544;

Lots 107 to 111 inclusive Deposited Plan 1192929;

Lot 62 Deposited Plan 263891;

Lots 14 and 21 Deposited Plan 861056; and

Lot 12 Deposited Plan 1199564.

The above Lots are shown in RMS Plan 0010 110 AC 4014.

Schedule 4

All those pieces or parcels of land situated in the Coffs Harbour City Council area, Parishes of North Bellingen and Bonville and County of Raleigh, shown as:

Lots 108 and 110 Deposited Plan 1011324;

Lot 14 Deposited Plan 1017828;

Lot 1 Deposited Plan 544221;

Lots 1 and 2 Deposited Plan 1192930;

Lots 216 and 218 to 221 inclusive Deposited Plan 1014782;

Lots 17, 18, 20, 22 and 23 Deposited Plan 259802;

Lots 3 and 4 Deposited Plan 1187012;

Lots 12 and 13 Deposited Plan 1187228;

Lots 24, 25, 27 and 28 Deposited Plan 1192543;

Lots 308 and 309 Deposited Plan 1012444;

Lot 13 Deposited Plan 1192544;

Lot 11 Deposited Plan 1207564;

Lots 409, 410, 411, 414 and 417 Deposited Plan 1010978;

Lots 102 to 105 inclusive Deposited Plan 1192929;

Lot 6 Deposited Plan 259539;

Lots 72 and 73 Deposited Plan 1031234;

Lot 82 Deposited Plan 1031233;

Lot 21 Deposited Plan 830812;

Lots 15 and 16 Deposited Plan 861056; and

Lot 2 Deposited Plan 1199564.

The above Lots are shown in RMS Plan 0010 110 AC 4014.

Schedule 5

All those pieces or parcels of public road situated in the Bellingen Shire Council and Coffs Harbour City Council areas, Parishes of North Bellingen and Bonville and County of Raleigh, shown as:

Lot 9 Deposited Plan 852143;

Lots 105, 111 and 112 Deposited Plan 1011324;

Lots 28 to 35 inclusive Deposited Plan 1197746;

Lot 3 Deposited Plan 1192930;

Lot 26 Deposited Plan 1192543;

Lot 12 Deposited Plan 1192544;

Lot 101 Deposited Plan 1192929; and

Lots 3 to 11 inclusive Deposited Plan 1199564.

The above Lots are shown in RMS Plan 0010 110 AC 4014.

Schedule 6

Between the points A and B;

between the points C and D;

between the points E and F;

between the points G and H;

between the points J and K;

between the points L and M;

between the points N and P;

between the points Q and R;

between the points S and T;

between the points U and V; and

between the points W and X;

all shown in RMS Plan 0010 110 AC 4014.

(RMS Papers SF2017/215011)

[n2018-771]

ROADS ACT 1993

Order - Sections 46, 49, 54 and 67

Greater Hume Council Area

Dedication of Land as Public Road and Declaration as a Controlled Access Road of part of the Hume Highway at Little Billabong

I, the Minister for Roads, Maritime and Freight pursuant to Sections 46, 49, 54 and 67 of the *Roads Act 1993*, by this order -

- 1. dedicate as public road the land described in Schedule 1 under;
- 2. declare to be a main road the said public road described in Schedule 1 and the public road described in Schedule 2 under;
- 3. declare to be a controlled access road the said main road described in Schedules 1 and 2;
- 4. declare that access to the said controlled access road is restricted; and
- 5. specify in Schedule 3 under, the points along the controlled access road at which access may be gained to or from other public roads.

The Hon MELINDA PAVEY MP

Minister for Roads, Maritime and Freight

Schedule 1

All those pieces or parcels of land situated in the Greater Hume Shire Council area, Parish of Billabung and County of Goulburn, shown as:

Lot 30 Deposited Plan 835929; and

Part of Lot 33 Deposited Plan 835929, being the whole of Lot 1 Deposited Plan 533055.

All those pieces or parcels of land situated in the Greater Hume Shire Council area, Parish of Forest Creek and County of Goulburn, shown as:

Lots 31 and 32 Deposited Plan 835929;

Part of Lot 34 Deposited Plan 835929, being the whole of Lot 2 Deposited Plan 533055;

Lots 54 to 58 inclusive Deposited Plan 835930;

Lots 113 to 118 inclusive Deposited Plan 1129339;

Lots 3 and 4 Deposited Plan 1186760; and

Lot 212 Deposited Plan 1159132.

And all those pieces or parcels of land situated in the Greater Hume Shire Council area, Parish of Little Billabung and County of Goulburn, shown as:

Lots 119 to 124 inclusive Deposited Plan 1129339;

Lots 204 to 211 inclusive and Lot 217 Deposited Plan 1159132;

Lots 1 and 2 Deposited Plan 236940; and

Lots 11 to 21 inclusive Deposited Plan 1115333.

The above Lots are shown in RMS Plan 0002 186 AC 4019.

Schedule 2

All that piece or parcel of land situated in the Greater Hume Shire Council area, Parish of Billabung and County of Goulburn, shown as:

Lot 33 Deposited Plan 835929 exclusive of Lot 1 Deposited Plan 533055.

All those pieces or parcels of land situated in the Greater Hume Shire Council area, Parish of Forest Creek and County of Goulburn, shown as:

Lot 34 Deposited Plan 835929 exclusive of Lot 2 Deposited Plan 533055; and

Lot 59 Deposited Plan 835930.

And all those pieces or parcels of land situated in the Greater Hume Shire Council area, Parish of Little Billabung and County of Goulburn, shown as:

Lot 203 and Lots 213 to 216 inclusive Deposited Plan 1159132;

Lots 3 to 11 inclusive Deposited Plan 236940; and

Lot 101 RMS Plan 0002 186 AC 4019.

The above Lots are shown in RMS Plan 0002 186 AC 4019.

Schedule 3

Between the points A and B;

Between the points C and D;

Between the points E and F;

Between the points G and H;

Between the points J and K; and

Between the points L and M;

shown in RMS Plan 0002 186 AC 4019.

(RMS Papers: SF2017/269604; RO SF2014/024345)

[n2018-772]

ROAD TRANSPORT ACT 2013

Ministerial (Automated Vehicle Trial – Smart Shuttle Sydney Olympic Park) Order 2018

- I, Melinda Pavey, Minister for Roads, Maritime and Freight:
 - (a) Pursuant to Section 148N(2) of the Road Transport Act 2013, approve the use of the trial vehicle by the approved person in the manner and circumstances specified in this Order; and
 - (b) Pursuant to Section 148N(5) of the *Road Transport Act 2013* set out conditions of the trial approval; and
 - (c) Pursuant to Section 19 of the Road Transport Act 2013, exempt from the road transport legislation the persons specified and in the circumstances specified in this Order.

Melinda Pavey Minister for Roads, Maritime and Freight

Dated this 6th day of March 2018

Part 1 – Administrative

1 Citation

This Order is the Ministerial (Automated Vehicle Trial – Smart Shuttle Sydney Olympic Park) Order 2018

2 Commencement

This Order takes effect from the date of its publication in the NSW Government Gazette.

3 Effect

This Order remains in effect until 1 July 2019 unless revoked earlier.

4 Interpretation

Words and expressions used in this Order have the same meaning as in road transport legislation, unless otherwise stated.

5 Definitions

In this Order:

trial safety and traffic management plan means the documents developed in consultation between the approved person, Transport for NSW and Roads

and Maritime Services, however identified, which describe the safety and traffic management arrangements for the conduct of the trial.

Sydney Olympic Park major event bus service means any bus operating on routes 1A, 1B, 2, 4, 5A, 5B, 6, 7, and 8 to and from Sydney Olympic Park.

Part 2 - Approval details

6 Trial vehicle

The trial vehicle is a Navya Arma Shuttle with Vehicle Identification Number: VG9A3CB3DHB019025.

7 Approved person

The approved person is HMI Technologies Pty Ltd - ACN: 155 249 031.

8 Responsibility for vehicle

- 8.1 A vehicle supervisor must be in the vehicle at all times when the vehicle is in use and must hold as a minimum a current Australian driver licence Class C.
- 8.2 The *driver* of the vehicle is:
 - (a) the vehicle supervisor when the vehicle is not in automated mode; or
 - (b) if the vehicle is in automated mode, the approved person.
- 8.3 The *person in charge* of the vehicle in all modes of operation is both:
 - (a) the vehicle supervisor; and
 - (b) the approved person.

9 Road Transport Legislation exemption

- 9.1 Passengers in the trial vehicle 16 years old or older are not required to comply with rule 265 of the Road Rules 2014 provided each passenger otherwise complies with rule 267(6–1) even though the trial vehicle is not a public bus.
- 9.2 A vehicle supervisor is exempt from rules 264, 265(3), 266 and 299 (1) of the Road Rules 2014.
- 9.3 A vehicle supervisor is not required to comply with rule 100 of the Road Rules 2014 in order to enter the "Holker Busway" at Sydney Olympic Park between Kevin Coombes Avenue and Hill Road when a Sydney Olympic Park major event bus service is not operating.
- 9.4 A vehicle supervisor is not required to comply with rule 154 of the Road Rules 2014 when travelling on Holker Street between Jamieson Street and Hill Road or Kevin Coombes Avenue when a Sydney Olympic Park major event bus service is not operating.

Note: Clause 9 of the Order has effect pursuant to Road Transport Act 2013 section 19 — Power of Minister to exclude vehicles, persons or animals. The clause exempts standing passengers in the trial vehicle from the Road Rules 2014 requirement to wear a seat belt; exempts young passengers from the requirement to use a booster seat; exempts the vehicle supervisor from wearing a seatbelt; exempts the vehicle supervisor by ensuring seatbelt rules are complied with by passengers; exempts the driver from the requirement of driving with a VDU

operating; allows the vehicle to travel in a bus lane; and to enter the Holker Busway by passing a no entry sign.

Part 3 - Operating conditions

Note: The Minister may under Part 5.6 of the *Road Transport Act 2013* impose conditions on a trial approval and the manner and circumstances in which the trial is to be conducted (in addition to the statutory conditions imposed by that Act).

10 Vehicle standards and performance

- 10.1 The vehicle must be suitable for safe use and in a thoroughly serviceable condition.
- 10.2 The trial vehicle is to be registered subject to the following conditions:
 - L03 The trial vehicle may be operated only within the trial area as stated in clause 11 of this Order;
 - (b) SL5 Slow vehicle sign;

and the Authority is directed to register the trial vehicle accordingly.

11 Trial area

- 11.1 The trial vehicle must only be operated or used on road or road related areas marked red, blue and green as shown on the map titled "Sydney Olympic Park Designation of Roads" in Schedule 1 to this Order (the **trial area**).
- 11.2 The trial will be conducted in stages and will progress from one stage to the next only when Transport for NSW is satisfied the trial vehicle has been assessed as capable of operating in accordance with the trial safety and traffic management plan as applicable for each stage of the trial.
- 11.3 The trial vehicle is approved to operate in the following areas:
 - (a) Stage 1 Newington Armory: Sealed road, closed to the public during the operation of the trial vehicle.
 - Stage 2 a loop of approximately one kilometre along Olympic Boulevard, between Kevin Coombs Avenue and Dawn Fraser Avenue.
- 11.4 The trial vehicle may, when at Stage 2, operate on roads within the trial area for the purpose of mapping, testing and verifying of data for the purpose of further trial stage but only in accordance with a Traffic Control Plan approved by Transport for NSW.

12 Passengers

- 12.1 Passengers less than one year of age are not permitted to ride in the trial vehicle.
- 12.2 Passengers one year old or older but less than seven years old may ride in the vehicle only when:
 - (a) the trial vehicle is operated on a closed public road;
 - (b) the maximum speed of the trial vehicle travels no more than 20 km/h;
 - (c) the trial vehicle is limited to accelerating with a force less than 0.52g (Note: whether the direction the force is applied is positive or negative, it must be less than 0.52g);
 - (d) the passenger occupies a rearward facing seating position fitted with a

- seat belt and is wearing the seat belt;
- (e) the vehicle supervisor is in the trial vehicle; and
- (f) the passenger is accompanied by a supervising passenger who is over the age of 16, and is not the vehicle supervisor.
- 12.3 Passengers seven years old or older but less than 16 years old:
 - (a) must occupy a seating position and wear a seatbelt; and
 - (b) are not permitted to ride in the trial vehicle as a standing passenger.
- 12.4 No more than 14 persons, including the vehicle supervisor, are allowed to ride in the trial vehicle.

13 Promotional and display activities

For the purpose of any promotion or display, the trial vehicle may:

- (a) stand on any road or road related area in accordance with any applicable prescribed traffic control devices; and
- (b) be operated outside the trial area to load or unload the trial vehicle from another vehicle.

Note: clause 13 of the Order has effect pursuant to Road Transport Act 2013 section 19 – Power of Minister to exclude vehicles, persons or animals.

14 Trial Safety and traffic management plans

- 14.1 The trial vehicle must be used and operated in accordance with the trial safety and traffic management plan.
- 14.2 The trial safety and traffic management plan must include a general risk analysis (identifying, assessing hazards and controlling risks) including the matters listed in paragraph 5.2 of the *Guidelines for trials of automated vehicles in Australia* published by Austroads and the National Transport Commission in 2017.

15 Operating reports

15.1 **Notification obligations** – the approved person must notify and submit a report to Transport for NSW for each incident of the following types of incidents within the stated time period from the relevant incident:

Incident type	Verbal notification	Written notification
Injury – a fatality or injury to any person including any incident which must be reported to SafeWork New South Wales and NSW Police Force.	10 minutes	6 hours
Collision – any uncontrolled or unplanned contact between the trial vehicle and another road user or object.	10 minutes	6 hours
Any other notifiable incident under the Work Health and Safety Act 2011.	10 minutes	24 hours

Incident type	Verbal notification	Written notification
Vehicle supervisor <i>intervention</i> to exert any control over the trial vehicle when it is operating in automated mode.	24 hours	24 hours
Road Rules contraventions – contraventions of NSW Road Rules 2014 by the vehicle supervisor and/or approved person when operating the trial vehicle, whether or not an offence is committed.	6 hours	24 hours
Near-misses involving the trial vehicle.	6 hours	24 hrs
Security breach – any event involving unplanned or unauthorised access to or control of the trial vehicle by any person other than the vehicle supervisor or approved person.	6 hours	24 hours
Any verbal or written complaints about the performance or operation of the vehicle to the vehicle supervisor or approved person.	24 hours	24 hrs

- 15.2 **Notification details** the approved person must include the following information in each incident notification:
 - (a) time;
 - (b) date;
 - (c) location;
 - (d) automation status (for example, automated system, vehicle supervisor, transitioning, etc);
 - (e) driver and person in charge of the vehicle at the time of the incident;
 - (f) number of passengers, seating position and use of restraints by each passenger and age of each passenger;
 - (g) traffic conditions (for example, empty road, in heavy traffic, etc);
 - (h) road and weather conditions;
 - vehicle information (for example vehicle speed, brake/throttle applications, vehicle fault condition description, etc);
 - sensor information in relation to other road users and the surrounding road environment;
 - (k) description of reported incident and
 - (I) classification of the incident type as determined in consultation with TfNSW.

16 Security breach reporting to NSW Police Force

16.1 Any event involving unplanned or unauthorised access to or control of the trial vehicle by any person other than the vehicle supervisor or approved person must be reported to NSW Police Force upon detection of the breach.

17 Research and assurance reporting

The approved person must provide reports as agreed with TfNSW and RMS.

Explanatory Note

This Order authorises the approved person to conduct a trial of the specified automated vehicle. This Order approves HMI Technologies Pty Ltd to conduct a trial of a Navya Arma highly automated shuttle in the precincts of Sydney Olympic Park at Homebush in the State of NSW

The road transport legislation and all other laws apply during the course of the trial except as provided in this Order.

Mining and Petroleum Notices

Persuant to section 136 of the Mining Act 1992 and section 16 of the Petroleum (Onshore) Act 1991

NOTICE is given that the following applications have been received:

EXPLORATION LICENCE APPLICATIONS

(T18-1030)

No. 5647, LACHLAN RESOURCES PTY LTD (ACN 610 889 882), area of 68 units, for Group 1, dated 28 February, 2018. (Orange Mining Division).

(T18-1031)

No. 5648, ALKANE RESOURCES LTD (ACN 000 689 216), area of 19 units, for Group 1, dated 3 March, 2018. (Orange Mining Division).

(T18-1032)

No. 5649, KARARI RESOURCES PTY. LTD (ACN 623 803 378), area of 14 units, for Group 2 and Group 5, dated 6 March, 2018. (Armidale Mining Division).

(T18-1033)

No. 5650, EVOLUTION MINING (COWAL) PTY LIMITED (ACN 007 857 598), area of 79 units, for Group 1, dated 6 March, 2018. (Orange Mining Division).

(T18-1034)

No. 5651, EVOLUTION MINING (COWAL) PTY LIMITED (ACN 007 857 598), area of 82 units, for Group 1, dated 6 March, 2018. (Orange Mining Division).

NOTICE is given that the following application has been granted:

EXPLORATION LICENCE APPLICATION

(T17-1128)

No. 5532, now Exploration Licence No. 8695, AUSTRALIAN CONSOLIDATED GOLD HOLDINGS PTY LTD (ACN 619 975 405), County of Gregory, Map Sheet (8335, 8435), area of 50 units, for Group 1 and Group 2, dated 26 February, 2018, for a term until 26 February, 2024.

The Honourable Don Harwin MLC Minister for Resources

[n2018-774]

NOTICE is given that the following applications have been refused:

EXPLORATION LICENCE APPLICATIONS

(V16-7520)

No. 5397, NARRABRI COAL PTY LTD (ACN 107 813 963), EDF TRADING AUSTRALIA PTY LIMITED (ACN 110 262 925), J-POWER AUSTRALIA PTY LTD (ACN 002 307 682), KORES NARRABRI PTY LIMITED (ACN 138 993 263), POSCO DAEWOO NARRABRI INVESTMENT PTY LTD (ACN 139088967) AND UPPER HORN INVESTMENTS (AUSTRALIA) PTY LTD (ACN 129190281), County of White, Map Sheet (8837). Refusal took effect on 18 February, 2018.

(V16-7525)

No. 5398, NARRABRI COAL PTY LTD (ACN 107 813 963), EDF TRADING AUSTRALIA PTY LIMITED (ACN 110 262 925), J-POWER AUSTRALIA PTY LTD (ACN 002 307 682), KORES NARRABRI PTY LIMITED (ACN 138 993 263), POSCO DAEWOO NARRABRI INVESTMENT PTY LTD (ACN 139088967) AND UPPER HORN INVESTMENTS (AUSTRALIA) PTY LTD (ACN 129190281), County of White, Map Sheet (8836, 8837). Refusal took effect on 18 February, 2018.

The Honourable Don Harwin MLC Minister for Resources

[n2018-775]

NOTICE is given that the following applications for renewal have been received:

(V18-0662)

Exploration Licence No. 7728, PETER WARREN ENGLISH, area of 1 units. Application for renewal received 1 March, 2018.

(V18-0684)

Exploration Licence No. 8243, BIG ISLAND MINING PTY LTD (ACN 112 787 470), area of 8 units. Application for renewal received 3 March, 2018.

(V18-0686)

Exploration Licence No. 8244, BIG ISLAND MINING PTY LTD (ACN 112 787 470), area of 6 units. Application for renewal received 3 March, 2018.

(V18-0708)

Exploration Licence No. 8355, TORRINGTON MINERALS PTY LTD (ACN 604 431 370), area of 13 units. Application for renewal received 6 March, 2018.

RENEWAL OF CERTAIN AUTHORITIES

Notice is given that the following authorities have been renewed:

(V17-1258)

Exploration Licence No. 6996, HILL END GOLD LIMITED (ACN 072 692 365), County of Wellington, Map Sheet (8732), area of 12 units, for a further term until 21 December, 2019. Renewal effective on and from 26 February, 2018.

(V17-1238)

Exploration Licence No. 8214, ST BARBARA LIMITED (ACN 009 165 066), County of Bland, Map Sheet (8329, 8330, 8429, 8430), area of 83 units, for a further term until 12 December, 2022. Renewal effective on and from 26 February, 2018.

(T17-1212)

Exploration Licence No. 8417, AUS GOLD MINING GROUP PTY LIMITED (ACN 603 575 917), County of Menindee, Map Sheet (7132, 7133, 7233), area of 101 units, for a further term until 9 December, 2018. Renewal effective on and from 26 February, 2018.

The Honourable Don Harwin MLC Minister for Resources

[n2018-776]

TRANSFERS

(V17-1252)

Exploration Licence No. 5460, formerly held by ANGLO COAL (DRAYTON SOUTH) PTY LTD (ACN 081 072 755), ANGLO COAL (DRAYTON) NO. 2 PTY LIMITED (ACN 004 917 177), DAESUNG AUSTRALIA PTY LIMITED (ACN 002 011 967), HYUNDAI AUSTRALIA PTY LTD (ACN 002 008 657), MITSUI DRAYTON INVESTMENT PTY LTD (ACN 082 138 529) AND NCE AUSTRALIA PTY LTD (ACN 001 799 444) has been transferred to ANGLO COAL (DRAYTON SOUTH) PTY LTD (ACN 081 072 755), ANGLO COAL (DRAYTON) NO. 2 PTY LIMITED (ACN 004 917 177), FARAMAX NO 2 PTY LTD (ACN 620 885 127) AND MITSUI DRAYTON INVESTMENT PTY LTD (ACN 082 138 529). The transfer was registered on 27 February, 2018.

(V17-1037)

Exploration Licence No. 8311, formerly held by BROKEN HILL MINERALS PTY LTD (ACN 600 094 415) has been transferred to RELENTLESS RESOURCES LIMITED (ACN 160 863 892). The transfer was registered on 1 March, 2018.

(V17-1037)

Exploration Licence No. 8312, formerly held by BROKEN HILL MINERALS PTY LTD (ACN 600 094 415) has been transferred to RELENTLESS RESOURCES LIMITED (ACN 160 863 892). The transfer was registered on 1 March, 2018.

(V17-1037)

Exploration Licence No. 8385, formerly held by BROKEN HILL MINERALS PTY LTD (ACN 600 094 415) has been transferred to RELENTLESS RESOURCES LIMITED (ACN 160 863 892). The transfer was registered on 1 March, 2018.

The Honourable Don Harwin MLC Minister for Resources

[n2018-777]

REQUESTED CANCELLATIONS

Notice is given that the following authority has been cancelled:

(T16-1098)

Exploration Licence No. 8507, PTR RESOURCES PTY LTD (ACN 153 851 702), County of Buller and County of Drake, Map Sheet (9340), area of 58 units. Cancellation took effect on 2 March, 2018.

The Honourable Don Harwin MLC Minister for Resources

[n2018-778]

PART CANCELLATION REQUESTS RECEIVED

Notice is given that the following applications for part cancellation have been received:

(V18-0606)

CSR BUILDING PRODUCTS LIMITED, (ACN 008 631 356) has applied for approval to part cancel Mining Lease No. 1636. Application received 21 February, 2018.

[n2018-779]

Primary Industries Notices

BIOSECURITY ACT 2015

Instrument of Appointment of Authorised Officers and Approval of Functions

– Department of Primary Industries and Local Land Services officers

- I, Peter Day, Director Biosecurity & Food Safety Compliance, in exercise of delegated authority of the Secretary and of the Secretary as Accreditation Authority under the *Biosecurity Act 2015* (the Act) make the following appointments and approvals:
 - 1) Pursuant to section 361 of the Act, I appoint the persons listed in Column 1 of the table set out in Schedule 1 as authorised officers for the purposes of the Act.
 - 2) Pursuant to section 195 of the Act, I approve those authorised officers listed in Column 1 of the table set out in Schedule 1 to exercise the functions of a biosecurity certifier as specified in Column 2 of the table.

Duration of appointment and approval:

The appointment and approval of each person listed in Schedule 1 will end on the earliest of the following dates:

- A. the date that is five years from the date of this instrument; or
- B. the date of revocation of this instrument, or an instrument of revocation of appointment of a person listed in Schedule 1 as an authorised officer; or
- C. the date that the person ceases to be employed by either the Department of Industry or the Local Land Services.

Dated this 8th day of March 2018

PETER DAY

Peter Day DIRECTOR

BIOSECURITY & FOOD SAFETY COMPLIANCE

(as delegate on behalf of the Secretary of the Department of Industry)

SCHEDULE 1

Column 1	Column 2
Name of person appointed as authorised officer	Approved functions of biosecurity certifier
Debra Anne Doolan	NIL Conditions
Elli Marshall Sinclair	NIL Conditions

[n2018-780]

Exhibited Animals Protection Instrument of Delegation 2018

under the

Exhibited Animals Protection Act 1986

I, SIMON A. Y. SMITH, Secretary of the Department of Industry, in pursuance of section 49A of the *Exhibited Animals Protection Act 1986*, make the following Instrument of Delegation.

Dated this 28th day of Feb 2018

SIMON A. Y. SMITH, Secretary Department of Industry

Explanatory note

This Instrument is made under section 49A of the *Exhibited Animals Protection Act 1986*. The object of this Instrument is to delegate functions conferred or imposed on the Secretary by or under the *Exhibited Animals Protection Act 1986*.

Page 1

Exhibited Animals Protection Instrument of Delegation 2018

under the

Exhibited Animals Protection Act 1986

1 Name

This Instrument is the Exhibited Animals Protection Instrument of Delegation 2018.

2 Commencement

This Instrument commences on the day on which it is signed.

3 Interpretation

(1) In this Instrument:

function includes a power, authority or duty, and *exercise* a function includes perform a duty.

role includes office.

role title includes title of an office.

the Act means the Exhibited Animals Protection Act 1986.

the Animal Welfare Unit means the Animal Welfare unit of the Animal Biosecurity and Welfare branch of the Biosecurity and Food Safety division of the NSW Department of Primary Industries, being an office of the Department.

the Department means the Department of Industry.

the Regulation means the Exhibited Animals Protection Regulation 2010.

the Standards means any Standard prescribed in clause 8 of the Regulation.

- (2) Unless otherwise defined in this Instrument, words and expressions that are defined in the Act have the same meaning in this Instrument.
- (3) Unless otherwise specified, references to a role or role title in this Instrument are references to a role or role title within the Department.

Page 2

(4) The summary of a function delegated in Column 2 of Schedules 1 and 2 is only for general explanation and does not limit the delegation of functions under the sections identified in Column 1 of those Schedules.

4 Delegation of functions

- (1) Pursuant to section 49A of the Act and subject to clauses 4(2) and 4(3) below:
 - (a) all of the functions conferred or imposed on the Secretary under the Act (other than the power of delegation) and the Regulation are delegated to the person assigned to the role having the title Director General, NSW Department of Primary Industries;
 - (b) the functions conferred or imposed on the Secretary under the Act in Column 1 of Schedule 1 and under the Regulation in Column 1 of Schedule 2 are delegated to any person assigned to the role having the title specified in Column 3 of Schedules 1 and 2 respectively;
 - (c) all of the functions of the Secretary specified in the Standards are delegated to any person assigned to the role having the title specified in Column 2 of Schedule 3.
- (2) Any limitation on a delegation (if any) is specified in Column 3 of Schedule 1 or 2 or Column 2 of Schedule 3.
- (3) The person assigned to the role having the title Director General, NSW Department of Primary Industries or the role having the title specified in Column 3 of Schedules 1 or 2 or Column 2 of Schedule 3, includes any person who is for the time being acting in that role or performing the duties and responsibilities of that role.

5 Revocation of Exhibited Animals Protection Instrument of Delegation 2016

Pursuant to section 49A of the Act, the Exhibited Animals Protection Instrument of Delegation 2016 published in NSW Government Gazette No. 29 of 22 April 2016 at pages 912 to 917 is revoked, as is any instrument of delegation revived as a result of this revocation.

Schedule 1 - Act

Column 1 Section	Column 2 Summary of functions delegated	Column 3 Role title		
Part 2 The exhibited animals advisory committee				
7	Enter into agreements to engage consultants to the advisory committee	Deputy Director General, NSW Biosecurity & Food Safety		
8(c)	Delegate functions to the advisory committee	Deputy Director General, NSW Biosecurity & Food Safety		
Part 3 Licen	ces, approvals and permits			
15	Issue licence for an animal display establishment	Deputy Director General, NSW Biosecurity & Food Safety Group Director, Animal Biosecurity & Welfare & Chief Veterinary Officer Director, Animal Welfare Manager, Animal Welfare Leader, Exhibited Animals *Research Scientist Limitation: *This delegation may only be exercised by a Research Scientist role within the Animal Welfare Unit.		
18	Approve erection of an animal display establishment	Deputy Director General, NSW Biosecurity & Food Safety Group Director, Animal Biosecurity & Welfare & Chief Veterinary Officer Director, Animal Welfare Manager, Animal Welfare Leader, Exhibited Animals *Research Scientist Limitation: *This delegation may only be exercised by a Research Scientist role within the Animal Welfare Unit.		
19	Approve alteration or extension of a licensed animal display establishment	Deputy Director General, NSW Biosecurity & Food Safety Group Director, Animal Biosecurity &		

Page 4

Column 1 Section	Column 2 Summary of functions delegated	Column 3 Role title
		Welfare & Chief Veterinary Officer Director, Animal Welfare Manager, Animal Welfare Leader, Exhibited Animals *Research Scientist
		Limitation: *This delegation may only be exercised by a Research Scientist role within the Animal Welfare Unit.
20	Keep and maintain a register of animal display establishments	Deputy Director General, NSW Biosecurity & Food Safety Group Director, Animal Biosecurity & Welfare & Chief Veterinary Officer Director, Animal Welfare Manager, Animal Welfare Leader, Exhibited Animals *Research Scientist Licensing Clerk, Animal Welfare Limitation: *This delegation may only be exercised by a Research Scientist role within the Animal Welfare Unit.
21	Provide certificate in the approved form of registered particulars of a licensed animal display establishment	Deputy Director General, NSW Biosecurity & Food Safety Group Director, Animal Biosecurity & Welfare & Chief Veterinary Officer Director, Animal Welfare Manager, Animal Welfare Leader, Exhibited Animals *Research Scientist Licensing Clerk, Animal Welfare Limitation: *This delegation may only be exercised by a Research Scientist role within the Animal Welfare Unit.
23	Approve the exhibition of animals	Deputy Director General, NSW Biosecurity & Food Safety

Page 5

Column 1 Section	Column 2 Summary of functions delegated	Column 3 Role title
		Group Director, Animal Biosecurity & Welfare & Chief Veterinary Officer Director, Animal Welfare Manager, Animal Welfare Leader, Exhibited Animals *Research Scientist
		Limitation: *This delegation may only be exercised by a Research Scientist role within the Animal Welfare Unit.
25	Issue permit authorising the exhibition of animals	Deputy Director General, NSW Biosecurity & Food Safety Group Director, Animal Biosecurity & Welfare & Chief Veterinary Officer Director, Animal Welfare Manager, Animal Welfare Leader, Exhibited Animals *Research Scientist
		Limitation: *This delegation may only be exercised by a Research Scientist role within the Animal Welfare Unit.
27 (Note: This includes any decision of the Secretary pursuant to clause 10(4) of the Regulation.)	Deal with applications for the issue, renewal or variation of an authority and applications for transfer of a licence.	Deputy Director General, NSW Biosecurity & Food Safety Group Director, Animal Biosecurity & Welfare & Chief Veterinary Officer Director, Animal Welfare Manager, Animal Welfare Leader, Exhibited Animals *Research Scientist
		Limitation: *This delegation may only be exercised by a Research Scientist role within the Animal Welfare Unit.

Column 1 Section	Column 2 Summary of functions delegated	Column 3 Role title
28	Impose terms or conditions in an authority including any approval required under a term or condition specified in an authority	Deputy Director General, NSW Biosecurity & Food Safety Group Director, Animal Biosecurity & Welfare & Chief Veterinary Officer Director, Biosecurity & Food Safety Compliance Director, Animal Welfare Manager, Animal Welfare Leader, Exhibited Animals *Research Scientist Limitation: *This delegation may only be exercised by a Research Scientist role within the Animal Welfare Unit.
30	Suspend or cancel an authority	Deputy Director General, NSW Biosecurity & Food Safety Group Director, Animal Biosecurity & Welfare & Chief Veterinary Officer Director, Biosecurity & Food Safety Compliance Director, Animal Welfare
31	Request surrender of an authority that has been suspended or cancelled	Deputy Director General, NSW Biosecurity & Food Safety Group Director, Animal Biosecurity & Welfare & Chief Veterinary Officer Director, Biosecurity & Food Safety Compliance Director, Animal Welfare Manager, Animal Welfare Leader, Exhibited Animals *Research Scientist Limitation: *This delegation may only be exercised by a Research Scientist role within the Animal Welfare Unit.
Part 5 Inspec	etors	
38	Appoint a public service employee to	Deputy Director General, NSW

Page 7

Column 1 Section	Column 2 Summary of functions delegated	Column 3 Role title
	be an inspector	Biosecurity & Food Safety Group Director, Animal Biosecurity & Welfare & Chief Veterinary Officer Director, Biosecurity & Food Safety Compliance Director, Animal Welfare
39	Issue inspectors with a certificate of identification in the approved form	Deputy Director General, NSW Biosecurity & Food Safety Group Director, Animal Biosecurity & Welfare & Chief Veterinary Officer Director, Biosecurity & Food Safety Compliance Director, Animal Welfare
40	Approve a place for seized animals to be transported to for veterinary treatment	Deputy Director General, NSW Biosecurity & Food Safety Group Director, Animal Biosecurity & Welfare & Chief Veterinary Officer Director, Biosecurity & Food Safety Compliance Director, Animal Welfare Manager, Animal Welfare Leader, Exhibited Animals
Part 6 Suppl	ementary	
49	Authorise a person to issue evidentiary certificates	Deputy Director General, NSW Biosecurity & Food Safety Group Director, Animal Biosecurity & Welfare & Chief Veterinary Officer Director, Biosecurity & Food Safety Compliance Director, Animal Welfare Manager, Animal Welfare Leader, Exhibited Animals

Schedule 2 - Regulation

Column 1 Clause	Column 2 Summary of functions delegated	Column 3 Role title
Part 2 Animal display establishments		

Column 1 Clause	Column 2 Summary of functions delegated	Column 3 Role title
4	Exemption from licensing requirements for animal display establishment that is a wildlife sanctuary	Deputy Director General, NSW Biosecurity & Food Safety Group Director, Animal Biosecurity & Welfare & Chief Veterinary Officer Director, Animal Welfare Manager, Animal Welfare Leader, Exhibited Animals *Research Scientist Limitation: *This delegation may only be
		exercised by a Research Scientist role within the Animal Welfare Unit.
8	Vary standards otherwise applicable in relation to the holder of an authority	Deputy Director General, NSW Biosecurity & Food Safety Group Director, Animal Biosecurity & Welfare & Chief Veterinary Officer Director, Biosecurity & Food Safety Compliance Director, Animal Welfare Manager, Animal Welfare Leader, Exhibited Animals *Research Scientist Limitation: *This delegation may only be exercised by a Research Scientist role within the Animal Welfare Unit.
Part 3 Auth	norities	
10(1)	Approval of form for the purposes of application for issue, renewal or variation of authority	Deputy Director General, NSW Biosecurity & Food Safety Group Director, Animal Biosecurity & Welfare & Chief Veterinary Officer Director, Biosecurity & Food Safety Compliance Director, Animal Welfare
10(2)	Notify a holder of an authority that renewal has been refused	Deputy Director General, NSW Biosecurity & Food Safety Group Director, Animal Biosecurity & Welfare & Chief Veterinary Officer

Column 1 Clause	Column 2 Summary of functions delegated	Column 3 Role title
		Director, Biosecurity & Food Safety Compliance Director, Animal Welfare Manager, Animal Welfare Leader, Exhibited Animals *Research Scientist Limitation: *This delegation may only be exercised by a Research Scientist role within the Animal Welfare Unit.
10(4)	Approve a course of study	Deputy Director General, NSW Biosecurity & Food Safety Group Director, Animal Biosecurity & Welfare & Chief Veterinary Officer Director, Animal Welfare Manager, Animal Welfare Leader, Exhibited Animals *Research Scientist Limitation: *This delegation may only be
		exercised by a Research Scientist role within the Animal Welfare Unit.
13	Approve the standard to which an authority holder is to educate the public on conservation of animals	Deputy Director General, NSW Biosecurity & Food Safety Group Director, Animal Biosecurity & Welfare & Chief Veterinary Officer Director, Animal Welfare Manager, Animal Welfare Leader, Exhibited Animals *Research Scientist
		*This delegation may only be exercised by a Research Scientist role within the Animal Welfare Unit.
15	Conditions on an authority relating to the breeding of animals to which the	Deputy Director General, NSW Biosecurity & Food Safety

Column 1 Clause	Column 2 Summary of functions delegated	Column 3 Role title
	authority relates.	Group Director, Animal Biosecurity & Welfare & Chief Veterinary Officer Director, Animal Welfare Manager, Animal Welfare Leader, Exhibited Animals *Research Scientist
		*This delegation may only be exercised by a Research Scientist role within the Animal Welfare Unit.
16	Approve amount of insurance cover the holder of an authority is to maintain	Deputy Director General, NSW Biosecurity & Food Safety Group Director, Animal Biosecurity & Welfare & Chief Veterinary Officer Director, Animal Welfare
18	Give notice of consideration of imposing terms and conditions on an authority, and revoke a term or condition of an authority	Deputy Director General, NSW Biosecurity & Food Safety Group Director, Animal Biosecurity & Welfare & Chief Veterinary Officer Director, Biosecurity & Food Safety Compliance Director, Animal Welfare Manager, Animal Welfare Leader, Exhibited Animals *Research Scientist
		Limitation: *This delegation may only be exercised by a Research Scientist role within the Animal Welfare Unit.
Part 4 Offe	nces	
24	Dealing with exhibited animals that are housed in dangerous or unsuitable housing	Deputy Director General, NSW Biosecurity & Food Safety Group Director, Animal Biosecurity & Welfare & Chief Veterinary Officer Director, Biosecurity & Food Safety Compliance Director, Animal Welfare

Column 1 Clause	Column 2 Summary of functions delegated	Column 3 Role title
31	Consent to acquisition or sale of an animal of a species listed in Schedule 2	Deputy Director General, NSW Biosecurity & Food Safety Group Director, Animal Biosecurity & Welfare & Chief Veterinary Officer Director, Animal Welfare Manager, Animal Welfare Leader, Exhibited Animals *Research Scientist
		Limitation: *This delegation may only be exercised by a Research Scientist role within the Animal Welfare Unit.
32	Consent to removal of an exhibited animal and related permissions and approval of form for such applications	Deputy Director General, NSW Biosecurity & Food Safety Group Director, Animal Biosecurity & Welfare & Chief Veterinary Officer Director, Animal Welfare Manager, Animal Welfare Leader, Exhibited Animals *Research Scientist Limitation: *This delegation may only be exercised by a Research Scientist role within the Animal Welfare Unit.
33	Exempt the holder of an authority from requirements concerning acquisition, disposal and removal of animals	Deputy Director General, NSW Biosecurity & Food Safety Group Director, Animal Biosecurity & Welfare & Chief Veterinary Officer Director, Animal Welfare
35(2)	Approve the form and location in which the holder of an authority must keep animal records	Deputy Director General, NSW Biosecurity & Food Safety Group Director, Animal Biosecurity & Welfare & Chief Veterinary Officer Director, Animal Welfare
35(5)	Approve the manner for making entries and deleting erroneous entries in electronic animal records	Deputy Director General, NSW Biosecurity & Food Safety Group Director, Animal Biosecurity &

Column 1 Clause	Column 2 Summary of functions delegated	Column 3 Role title
		Welfare & Chief Veterinary Officer Director, Animal Welfare Manager, Animal Welfare Leader, Exhibited Animals *Research Scientist
		Limitation: *This delegation may only be exercised by a Research Scientist role within the Animal Welfare Unit.
36	Approve the manner in which an exhibitor of animals is to keep specified records	Deputy Director General, NSW Biosecurity & Food Safety Group Director, Animal Biosecurity & Welfare & Chief Veterinary Officer Director, Animal Welfare Manager, Animal Welfare Leader, Exhibited Animals *Research Scientist Limitation: *This delegation may only be exercised by a Research Scientist role within the Animal Welfare Unit.
37	Direct an exhibitor of animals to have species of animals identified and nominate a person to do this	Deputy Director General, NSW Biosecurity & Food Safety Group Director, Animal Biosecurity & Welfare & Chief Veterinary Officer Director, Animal Welfare Manager, Animal Welfare Leader, Exhibited Animals *Research Scientist Limitation: *This delegation may only be exercised by a Research Scientist role within the Animal Welfare Unit
38	Exempt the holder of an authority or an exhibitor from any obligation to keep records	Deputy Director General, NSW Biosecurity & Food Safety Group Director, Animal Biosecurity & Welfare & Chief Veterinary Officer

Column 1 Clause	Column 2 Summary of functions delegated	Column 3 Role title
		Director, Animal Welfare Manager, Animal Welfare Leader, Exhibited Animals *Research Scientist Limitation: *This delegation may only be exercised by a Research Scientist role within the Animal Welfare Unit.
Part 5 Misc	ellaneous	
41	Dealing with bonds paid as a condition of cetacean display licence	Deputy Director General, NSW Biosecurity & Food Safety

Schedule 3 - Standards

Column 2 Role title
Director General, Department of Primary Industries Deputy Director General, NSW Biosecurity & Food Safety Group Director, Animal Biosecurity & Welfare & Chief Veterinary Officer Director, Animal Welfare Manager, Animal Welfare Leader, Exhibited Animals *Research Scientist Limitation: *This delegation may only be exercised by a Research Scientist role within the Animal Welfare Unit.

Crown Land Notices

1300 886 235 www.crownland.nsw.gov.au

NOTIFICATION OF CLOSING OF A ROAD

In pursuance of the provisions of the *Roads Act 1993*, the road hereunder described is closed and the lands comprised therein cease to be public road and the rights of passage and access that previously existed in relation to the road is extinguished. Upon closing, title to the land, comprising the former public road, vests in the body specified in the Schedule hereunder.

The Hon Paul Toole, MP Minister for Lands and Forestry

DESCRIPTION

Parishes – Deringulla, Tannabar; County – Gowen Land District – Coonabarabran; LGA – Warrumbungle

Road Closed: Lot 1 DP 1238319

File No: 10/00398

SCHEDULE

On closing, the land within Lot 1 DP 1238319 remains vested in the State of New South Wales as Crown land.

[n2018-782]

NOTIFICATION OF CLOSING OF A ROAD

In pursuance of the provisions of the *Roads Act 1993*, the road hereunder described is closed and the lands comprised therein cease to be public road and the rights of passage and access that previously existed in relation to the road is extinguished. Upon closing, title to the land, comprising the former public road, vests in the body specified in the Schedule hereunder.

The Hon Paul Toole, MP Minister for Lands and Forestry

DESCRIPTION

Parishes – Cudjello, Mejum, Wammera; County – Cooper Land District – Narrandera; LGA – Narrandera

Road Closed: Lots 1-2 DP 1239451

File No: 10/05610

SCHEDULE

On closing, the land within Lots 1-2 DP 1239451 remains vested in the State of New South Wales as Crown land.

n2018-783]

NOTIFICATION OF CLOSING OF A ROAD

In pursuance of the provisions of the *Roads Act 1993*, the road hereunder described is closed and the lands comprised therein cease to be public road and the rights of passage and access that previously existed in relation to the road is extinguished. Upon closing, title to the land, comprising the former public road, vests in the body specified in the Schedule hereunder.

The Hon Paul Toole, MP Minister for Lands and Forestry

DESCRIPTION

Parishes – Piedmont, Cobbadah; County – Murchison

Land District – Bingara; LGA – Gwydir

Road Closed: Lot 1 DP 1235759, Lot 2 DP 1235759

File No: 15/09525

SCHEDULE

On closing, the land within Lot 1 DP 1235759, Lot 2 DP 1235759 remains vested in the State of New South Wales as Crown land.

[n2018-784]

NOTIFICATION OF CLOSING OF A ROAD

In pursuance of the provisions of the *Roads Act 1993*, the road hereunder described is closed and the lands comprised therein cease to be public road and the rights of passage and access that previously existed in relation to the road is extinguished. Upon closing, title to the land, comprising the former public road, vests in the body specified in the Schedule hereunder.

The Hon Paul Toole, MP Minister for Lands and Forestry

DESCRIPTION

Parish – Carwell; County – Leichhardt

Land District - Coonamble; LGA - Coonamble

Road Closed: Lots 1-2 DP 1234192

File No: 17/04432

SCHEDULE

On closing, the land within Lots 1-2 DP 1234192 remains vested in the State of New South Wales as Crown land.

[n2018-785]

NOTIFICATION OF CLOSING OF A ROAD

In pursuance of the provisions of the *Roads Act 1993*, the road hereunder described is closed and the lands comprised therein cease to be public road and the rights of passage and access that previously existed in relation to the road is extinguished. Upon closing, title to the land, comprising the former public road, vests in the body specified in the Schedule hereunder.

The Hon Paul Toole, MP Minister for Lands and Forestry

DESCRIPTION

Parish – Manildra; County – Ashburnham Land District – Molong; LGA – Cabonne

Road Closed: Lot 2 DP 1239448

File No: 17/06221

SCHEDULE

On closing, the land within Lot 2 DP 1239448 remains vested in the State of New South Wales as Crown land.

[n2018-786]

NOTIFICATION OF CLOSING OF A ROAD

In pursuance of the provisions of the *Roads Act 1993*, the road hereunder described is closed and the lands comprised therein cease to be public road and the rights of passage and access that previously existed in relation to the road is extinguished. Upon closing, title to the land, comprising the former public road, vests in the body specified in the Schedule hereunder.

The Hon Paul Toole, MP Minister for Lands and Forestry

DESCRIPTION

Parish – Citgathen; County – Townsend Land District – Deniliquin; LGA – Murray River Road Closed: Lots 1-10 DP 1236000

File No: 08/0551

SCHEDULE

On closing, the land within Lots 5-10 DP 1236000 remains vested in the State of New South Wales as Crown land.

On closing, the land within Lots 1-4 DP1236000 becomes vested in the State of New South Wales as Crown Land.

Council's reference: 08/0551

[n2018-787]

NOTIFICATION OF CLOSING OF A ROAD

In pursuance of the provisions of the *Roads Act 1993*, the road hereunder described is closed and the lands comprised therein cease to be public road and the rights of passage and access that previously existed in relation to the road is extinguished. Upon closing, title to the land, comprising the former public road, vests in the body specified in the Schedule hereunder.

The Hon Paul Toole, MP Minister for Lands and Forestry

DESCRIPTION

Parish – West Goodradigbee; County – Buccleuch Land District – Yass; LGA – Yass Valley

Road Closed: Lot 2 DP 1235803

File No: 17/05079

SCHEDULE

On closing, the land within Lot 2 DP 1235803 remains vested in the State of New South Wales as Crown land.

[n2018-788]

NOTIFICATION OF CLOSING OF A ROAD

In pursuance of the provisions of the *Roads Act 1993*, the road hereunder described is closed and the lands comprised therein cease to be public road and the rights of passage and access that previously existed in relation to the road is extinguished. Upon closing, title to the land, comprising the former public road, vests in the body specified in the Schedule hereunder.

The Hon Paul Toole, MP Minister for Lands and Forestry

DESCRIPTION

Parish - Narrow Plains; County - Denison Land District - Corowa; LGA - Federation

Road Closed: Lot 5 DP 1238287

File No: 17/02565

SCHEDULE

On closing, the land within Lot 5 DP 1238287 remains vested in the State of New South Wales as Crown land.

[n2018-789]

NOTIFICATION OF CLOSING OF A ROAD

In pursuance of the provisions of the *Roads Act 1993*, the road hereunder described is closed and the lands comprised therein cease to be public road and the rights of passage and access that previously existed in relation to the road is extinguished. Upon closing, title to the land, comprising the former public road, vests in the body specified in the Schedule hereunder.

DESCRIPTION

Parish - Narrow Plains; County - Denison Land District - Corowa; LGA - Federation

Road Closed: Lots 7-10 DP 1238289

File No: 17/02561

SCHEDULE

On closing, that part of Lots 9-10 DP 1238289 which was formerly Crown road remains vested in the State of New South Wales as Crown land.

On closing, that part of Lots 7-8 DP 1238289 which was formerly Council road becomes vested in the State of New South Wales as Crown Land.

[n2018-790]

NOTIFICATION OF CLOSING OF A ROAD

In pursuance of the provisions of the *Roads Act 1993*, the road hereunder described is closed and the lands comprised therein cease to be public road and the rights of passage and access that previously existed in relation to the road is extinguished. Upon closing, title to the land, comprising the former public road, vests in the body specified in the Schedule hereunder.

The Hon Paul Toole, MP Minister for Lands and Forestry

DESCRIPTION

Parish - Byron; County - Rous Land District - Lismore; LGA - Byron

Road Closed: Lots 2-3 DP 1237039

File No: 16/04052

SCHEDULE

On closing, the land within Lots 2-3 DP 1237039 remains vested in the State of New South Wales as Crown land.

[n2018-791]

NOTIFICATION OF CLOSING OF A ROAD

In pursuance of the provisions of the *Roads Act 1993*, the road hereunder described is closed and the lands comprised therein cease to be public road and the rights of passage and access that previously existed in relation to the road is extinguished. Upon closing, title to the land, comprising the former public road, vests in the body specified in the Schedule hereunder.

The Hon Paul Toole, MP Minister for Lands and Forestry

DESCRIPTION

Parish - Willawong; County - Monteagle Land District - Young; LGA - Hilltops

Road Closed: Lot 1 DP 1239079

File No: 17/09864

SCHEDULE

On closing, the land within Lot 1 DP 1239079 remains vested in the State of New South Wales as Crown land.

[n2018-792]

NOTIFICATION OF CLOSING OF A ROAD

In pursuance of the provisions of the *Roads Act 1993*, the road hereunder described is closed and the lands comprised therein cease to be public road and the rights of passage and access that previously existed in relation to the road is extinguished. Upon closing, title to the land, comprising the former public road, vests in the body specified in the Schedule hereunder.

The Hon Paul Toole, MP Minister for Lands and Forestry

DESCRIPTION

Parish - Willawong; County - Monteagle Land District - Young; LGA - Hilltops

Road Closed: Lot 5 DP 1239078

File No: 17/09865

SCHEDULE

On closing, the land within Lot 5 DP 1239078 remains vested in the State of New South Wales as Crown land.

[n2018-793]

NOTIFICATION OF CLOSING OF A ROAD

In pursuance of the provisions of the *Roads Act 1993*, the road hereunder described is closed and the lands comprised therein cease to be public road and the rights of passage and access that previously existed in relation to the road is extinguished. Upon closing, title to the land, comprising the former public road, vests in the body specified in the Schedule hereunder.

The Hon Paul Toole, MP Minister for Lands and Forestry

DESCRIPTION

Parish - Grabine; County - Georgiana

Land District - Crookwell; LGA - Upper Lachlan

Road Closed: Lot 1 DP 1239076

File No: 17/10531

SCHEDULE

On closing, the land within Lot 1 DP 1239076 remains vested in the State of New South Wales as Crown land.

[n2018-794]

NOTICE OF PURPOSE OTHER THAN THE DECLARED PURPOSE PURSUANT TO SECTION 34A(2)(b) OF THE CROWN LANDS ACT 1989

Pursuant to section 34A(2)(b) of the *Crown Lands Act 1989*, the Crown reserve(s) specified in Column 2 of the Schedule is to be used or occupied under a relevant interest granted for the purpose(s) specified in Column 1 of the Schedule where such use or occupation is other than the declared purpose of the reserve

The Hon Paul Toole, MP Minister for Lands and Forestry

Schedule

Column 1	Column 2
communication facilities	Reserve No. 69040
	Public Purpose: future public requirements
	Notified: 23 February 1940
	File Reference: 08/6163

[n2018-795]

NOTIFICATION OF CLOSING OF A ROAD

In pursuance of the provisions of the *Roads Act 1993*, the road hereunder described is closed and the lands comprised therein cease to be public road and the rights of passage and access that previously existed in relation to the road is extinguished. Upon closing, title to the land, comprising the former public road, vests in the body specified in the Schedule hereunder.

The Hon Paul Toole, MP Minister for Lands and Forestry

DESCRIPTION

Parish - Narrow Plains; County - Denison Land District - Corowa; LGA - Federation

Road Closed: Lot 6 DP 1238285

File No: 17/02564

SCHEDULE

On closing, the land within Lot 6 DP 1238285 remains vested in the State of New South Wales as Crown land.

[n2018-796]

NOTIFICATION OF CLOSING OF A ROAD

In pursuance of the provisions of the *Roads Act 1993*, the road hereunder described is closed and the lands comprised therein cease to be public road and the rights of passage and access that previously existed in relation to the road is extinguished. Upon closing, title to the land, comprising the former public road, vests in the body specified in the Schedule hereunder.

The Hon Paul Toole, MP Minister for Lands and Forestry

DESCRIPTION

Parish - Junee; County - Clarendon Land District - Wagga Wagga; LGA - Junee

Road Closed: Lot 1 DP 1239493

File No: 17/10775

SCHEDULE

On closing, the land within Lot 1 DP 1239493 remains vested in the State of New South Wales as Crown land.

[n2018-797]

ROADS ACT 1993

ORDER

Transfer of a Crown Road to a Council

In pursuance of the provisions of Section 151, *Roads Act 1993*, the Crown road specified in Schedule 1 is transferred to the Roads Authority specified in Schedule 2, hereunder, as from the date of publication of this notice and as from that date, the road specified in Schedule 1 ceases to be a Crown road.

The Hon. Paul Toole, MP Minister for Lands and Forestry

SCHEDULE 1

Parish – Belford County – Northumberland Land District – Belford Local Government Area – Singleton Crown public road at Belford, being Kelman Street West, as highlighted in the diagram below.

SCHEDULE 2



Roads Authority: Singleton Council

Councils Reference: 18/00167 Lands File Reference: 18/01053

[n2018-798]

NOTIFICATION OF CLOSING OF A ROAD

In pursuance of the provisions of the *Roads Act 1993*, the road hereunder described is closed and the lands comprised therein cease to be public road and the rights of passage and access that previously existed in relation to the road is extinguished. Upon closing, title to the land, comprising the former public road, vests in the body specified in the Schedule hereunder.

The Hon Paul Toole, MP Minister for Lands and Forestry

DESCRIPTION

Parish - Denny; County - Sturt

Land District – Hillston; LGA – Carrathool

Road Closed: Lot 1 DP 1236929

File No: 17/05464

SCHEDULE

On closing, the land within Lot 1 DP 1236929 remains vested in the State of New South Wales as Crown land.

[n2018-799]

NOTIFICATION OF CLOSING OF A ROAD

In pursuance of the provisions of the *Roads Act 1993*, the road hereunder described is closed and the lands comprised therein cease to be public road and the rights of passage and access that previously existed in relation to the road is extinguished. Upon closing, title to the land, comprising the former public road, vests in the body specified in the Schedule hereunder.

The Hon Paul Toole, MP Minister for Lands and Forestry

DESCRIPTION

Parish – North Colah; County – Cumberland Land District – Metropolitan; LGA – Hornsby Road Closed: Lot 1 DP 1233187

File No: 17/05127

SCHEDULE

On closing, the land within Lot 1 DP 1233187 remains vested in the State of New South Wales as Crown land.

[n2018-800]

NOTIFICATION OF CLOSING OF A ROAD

In pursuance of the provisions of the *Roads Act 1993*, the road hereunder described is closed and the lands comprised therein cease to be public road and the rights of passage and access that previously existed in relation to the road is extinguished. Upon closing, title to the land, comprising the former public road, vests in the body specified in the Schedule hereunder.

The Hon Paul Toole, MP Minister for Lands and Forestry

DESCRIPTION

Parish – Boomey; County – Wellington Land District – Wellington; LGA – Cabonne

Road Closed: Lot 1 DP 1239394

File No: 16/08953

SCHEDULE

On closing, the land within Lot 1 DP 1239394 remains vested in the State of New South Wales as Crown land.

[n2018-801]

NOTIFICATION OF CLOSING OF A ROAD

In pursuance of the provisions of the *Roads Act 1993*, the road hereunder described is closed and the lands comprised therein cease to be public road and the rights of passage and access that previously existed in relation to the road is extinguished. Upon closing, title to the land, comprising the former public road, vests in the body specified in the Schedule hereunder.

The Hon Paul Toole, MP Minister for Lands and Forestry

DESCRIPTION

Parish – Berowra; County – Cumberland Land District – Metropolitan; LGA – Hornsby

Road Closed: Lot 6 DP 1234804

File No: 17/04554:JT

SCHEDULE

On closing, the land within Lot 6 DP 1234804 remains vested in the State of New South Wales as Crown land.

[n2018-802]

NOTIFICATION OF CLOSING OF A ROAD

In pursuance of the provisions of the *Roads Act 1993*, the road hereunder described is closed and the lands comprised therein cease to be public road and the rights of passage and access that previously existed in relation to the road is extinguished. Upon closing, title to the land, comprising the former public road, vests in the body specified in the Schedule hereunder.

The Hon Paul Toole, MP Minister for Lands and Forestry

DESCRIPTION

Parish – Redbank; County – Gordon

Land District - Dubbo; LGA - Dubbo Regional

Road Closed: Lot 1 DP 1239607

File No: 17/05848

SCHEDULE

On closing, the land within Lot 1 DP 1239607 remains vested in the State of New South Wales as Crown land.

[n2018-803]

NOTIFICATION OF CLOSING OF A ROAD

In pursuance of the provisions of the *Roads Act 1993*, the road hereunder described is closed and the lands comprised therein cease to be public road and the rights of passage and access that previously existed in relation to the road is extinguished. Upon closing, title to the land, comprising the former public road, vests in the body specified in the Schedule hereunder.

The Hon Paul Toole, MP Minister for Lands and Forestry

DESCRIPTION

Parish – Bimmil; County – Auckland Land District – Bega; LGA – Bega Valley

Road Closed: Lot 1 DP 1239506

File No: 16/09087

SCHEDULE

On closing, the land within Lot 1 DP 1239506 remains vested in Bega Valley Shire Council as operational land for the purposes of the *Local Government Act 1993*.

Council Reference: Clunie

[n2018-804]

NOTIFICATION OF CLOSING OF A ROAD

In pursuance of the provisions of the *Roads Act 1993*, the road hereunder described is closed and the lands comprised therein cease to be public road and the rights of passage and access that previously existed in relation to the road is extinguished. Upon closing, title to the land, comprising the former public road, vests in the body specified in the Schedule hereunder.

The Hon Paul Toole, MP Minister for Lands and Forestry

DESCRIPTION

Parish – Woperana; County – Denison Land District – Deniliquin; LGA – Berrigan

Road Closed: Lots 1-3 DP 1239034

File No: 17/03052

SCHEDULE

On closing, the land within Lots 2-3 DP 1239034 remains vested in the State of New South Wales as Crown land.

On closing, the land within Lot 1 DP 1239034 becomes vested in the State of New South Wales as Crown Land.

Council's reference: DOC17/028591

[n2018-805]

REVOCATION OF RESERVATION OF CROWN LAND

Pursuant to section 90 of the *Crown Lands Act 1989*, the reservation of Crown land specified in Column 1 of the Schedule hereunder is revoked to the extent specified opposite thereto in Column 2 of the Schedule.

The Hon Paul Toole, MP Minister for Lands and Forestry

SCHEDULE

COLUMN 1	COLUMN 2
Parish: Moruya	The part being
County: Dampier	Whole Lots: Lots 2 & 3 DP 239807
Land District: Moruya	Area: 809.4m ²
Local Government Area: Eurobodalla	
Locality: Moruya	
Reserve No. 752151	
Public Purpose: Future Public Requirements	
Notified: 29 June 2007	
File Reference: 10/14190	

Notes: For the purpose of sale of Lots 2 & 3 DP 239807 – closed Crown road (notified in Government Gazette No. 153 dated 27 November 1970 – folios 4806 & 4807) to the adjoining landowner.

[n2018-806]

NOTIFICATION OF CLOSING OF A ROAD

In pursuance of the provisions of the *Roads Act 1993*, the road hereunder described is closed and the lands comprised therein cease to be public road and the rights of passage and access that previously existed in relation to the road is extinguished. Upon closing, title to the land, comprising the former public road, vests in the body specified in the Schedule hereunder.

The Hon Paul Toole, MP Minister for Lands and Forestry

DESCRIPTION

Parishes – Moruya, Bergalia; County – Dampier Land District – Moruya; LGA – Eurobodalla

Road Closed: Lots 1-4 DP 1236849 and Lots 5-6 DP 1236850

File No: 10/14190

SCHEDULE

On closing, the land within Lots 1-4 DP 1236849 and Lot 5 DP 1236850 remains vested in the State of New South Wales as Crown land.

On closing, the land within Lot 6 DP 1236850 becomes vested in the State of New South Wales as Crown Land.

Council's reference: 05.9446-55068

[n2018-807]

ALTERATION OF PURPOSE/CONDITIONS OF A WESTERN LANDS LEASE

It is hereby notified that in pursuance of the provisions of Section 18J Western Lands Act 1901, the purpose and conditions of the undermentioned Western Lands Lease have been altered as shown.

The Hon PAUL TOOLE, MP Minister for Lands and Forestry

Administrative District – Bourke

Shire – Bourke, County – Cowper

The purpose of Western Lands Lease 10610, being the land contained within Folio Identifier 130/751867 has been altered from "Garden & Orchard" to "Residence." effective from 6 March 2018.

As a consequence of the alteration of purpose/conditions rent will be assessed annually in line with the *Western Lands Act 1901* and Regulations.

The conditions have been altered by the inclusion of the special conditions following.

SPECIAL CONDITIONS ATTACHED TO WESTERN LANDS LEASE 10610

- 1) In the conditions annexed to the lease, the expression "the Minister" means the Minister administering the *Western Lands Act 1901*, and any power, authority, duty or function conferred or imposed upon the Minister by or under those conditions may be exercised or performed either by the Minister or by such officers of the Department of Trade and Industry as the Minister may from time to time approve.
- 2) In these conditions and reservations the expression "the Commissioner" means the Commissioner charged with the administration of the *Western Lands Act 1901* ("the Act") in accordance with section 4(2) of the Act.

3)

- a. For the purposes of this clause the term Lessor shall include Her Majesty the Queen Her Heirs and Successors the Minister and the agents servants employees and contractors of the Lessor Her Majesty Her Majesty's Heirs and Successors and the Minister.
- b. The lessee covenants with the Lessor to indemnify and keep indemnified the Lessor from and against all claims for injury loss or damage suffered by any person or body using or being in or upon the Premises or any adjoining land or premises of the Lessor arising out of the Holder's use of the Premises and against all liabilities for costs charges and expenses incurred by the Lessor in respect of the claim of any such person or body except to the extent that any such claims and demands arise wholly from any negligence or wilful act or omission on the part of the Lessor.
- c. The indemnity contained in this clause applies notwithstanding that this Lease authorised or required the lessee to undertake or perform the activity giving rise to any claim for injury loss or damage.
- d. The lessee expressly agrees that the obligations of the Holder under this clause shall continue after the expiration or sooner determination of this Lease in respect of any act deed matter or thing occurring before such expiration or determination.
- 4) The rent of the lease shall be assessed in accordance with Part 6 of the Western Lands Act 1901.
- 5) The rent shall be due and payable annually in advance on 1 July in each year.

6)

- a. "GST" means any tax on goods and/or services, including any value-added tax, broad-based consumption tax or other similar tax introduced in Australia.
 - "GST law" includes any Act, order, ruling or regulation, which imposes or otherwise deals with the administration or imposition of a GST in Australia.
- b. Notwithstanding any other provision of this Agreement:
 - i. If a GST applies to any supply made by either party under or in connection with this Agreement, the consideration provided or to be provided for that supply will be increased by an amount equal to the GST liability properly incurred by the party making the supply.
 - ii. If the imposition of a GST or any subsequent change in the GST law is accompanied by or undertaken in connection with the abolition of or reduction in any existing taxes, duties or statutory charges (in this clause "taxes"), the consideration payable by the recipient of the supply made under this Agreement will be reduced by the actual costs of the party making the supply that are reduced directly or indirectly as a consequence of the abolition of or reduction in taxes.
- 7) The lessee must pay all rates and taxes assessed on or in respect of the land leased during the currency of the lease.
- 8) The lessee must hold and use the land leased bona fide for the lessee's own exclusive benefit and shall not transfer, convey or assign the land or any portion thereof without having first obtained the written consent of the Minister.
- 9) The lessee must not enter into a sublease of the land leased unless the sublease specifies the purpose for which the land may be used under the sublease, and it is a purpose which is consistent with the purpose for which the land may be used under this lease.
- 10) If the lessee enters into a sublease of the land leased, the lessee must notify the Commissioner of the granting of the sublease within 28 days after it is granted.

- 11) The land leased must be used only for the purpose of "Residence"
- 12) The lessee must maintain and keep in reasonable repair all improvements on the land leased during the currency of the lease and must permit the Minister or the Commissioner or any person authorised by the Minister or the Commissioner at all times to enter upon and examine the whole or any part of the land leased and the buildings or other improvements thereon.
- 13) The lessee must, within 12 months from the date of commencement of the lease or such further period as the Minister may allow, erect a building on the land in accordance with plans and specifications approved by the Council of the local government area.
- 14) The lessee must not erect or permit any person to erect any buildings or extend any existing buildings on the land leased except in accordance with plans and specifications approved by the Council of the local government area.
- 15) The lessee must ensure that the land leased is kept in a neat and tidy condition to the satisfaction of the Commissioner and not permit refuse to accumulate on the land.
- 16) Upon termination or forfeiture of the lease the Commissioner may direct that the former lessee remove any structure or material from the land at his own cost and without compensation. Where such a direction has been given the former lessee must leave the land in a clean and tidy condition free from rubbish and debris.
- 17) Where the Crown has paid a contribution under section 217-219 of the *Roads Act 1993* in respect of the land leased, the lessee must pay to the Crown the amount of that contribution within 3 months of being called upon to do so.

[n2018-808]

NOTIFICATION OF CLOSING OF A ROAD

IN pursuance of the provisions of the *Roads Act 1993*, the roads described in Column 1 of the Schedule hereunder are closed and the lands comprised therein cease to be public road and the rights of passage and access that previously existed in relation to the roads are extinguished. Upon closing the roads described in Column 1 the lands defined in Column 5 of the Schedule being the re-defined roads will be dedicated as public road.

The Hon. Paul Toole M.P. Minister for Lands and Forestry

Description

Parishes & Counties – Varies Land District – Varies

LGA – Wentworth

Column 1 Western Division Road (WDR) No. & Deposited Plan (DP)	Column 2 Gazetted Public Road	Column 3 Road Name	Column 4 Within Lot/DP	Column 5 Legal Roads Network Deposited Plan (DP) No.
140 (DP97140)	24 June 1983	Polia Road	450/761362	1154951
140 (DP97140)	24 June 1983	Polia Road	451/761279	1154951
140 (DP97140)	24 June 1983	Polia Road	452/761280	1154951
140 (DP97140)	24 June 1983	Polia Road	4276/766964	1154951
161 (DP97161)	11 May 1984	Nob Road	1927/763905	1202301
161 (DP97161)	11 May 1984	Nob Road	1928/763906	1202301
161 (DP97161)	11 May 1984	Nob Road	1926/763904	1202301

File No.: 14/02043

[n2018-809]

ADDITION OF LANDS TO A WESTERN LANDS LEASE

IT is hereby notified that in pursuance of Section 35C of the *Western Lands Act 1901*, the land particularised in Column 3, being the road closed in Column 4, has been added to the Western Lands Leases identified in Column 1.

The Hon. Paul Toole M.P. Minister for Lands and Forestry

Description

Parishes – Varies Counties – Varies

Land District – Varies

LGA – Wentworth

Column 1 Western Lands Lease No.	Column 2 Folio ID	Column 3 Area Addition (ha)	Column 4 Former WDR No	Column 5 Total Area following Addition (ha)
2427	452/761280	16	140	5920
4731	4276/766964	11	140	21574
4086	1927/763905	18	161	2378

File No.: 14/02043

[n2018-810]

WITHDRAWAL OF LANDS FROM WESTERN LANDS LEASES

IT is hereby notified that in pursuance of Section 35Q of the *Western Lands Act 1901*, the land particularised in Column 1 has been withdrawn from the Western Lands Leases identified in Column 2 for the purpose of being dedicated as public road.

The Hon. Paul Toole M.P. Minister for Lands and Forestry

Description

Parishes – Varies Counties – Varies

Land District – Varies

LGA – Wentworth

Column 1 Land Withdrawn from Western Lands Lease (Lot/DP)	Column 2 Western Lands Lease affected by Withdrawal	Column 3 Folio ID affected by Withdrawal	Column 4 Area Withdrawn from Lease (ha)	Column 5 Area of Lease following Withdrawal (ha)
2/1202301	1927	5300/768215; 5299/768214	12.24	2241
3/1202301	530	5303/768218	25.00	4119
4/1202301	627	4288/767036; 5306/768221	5.955	5202
5/1202301	627	4288/767036; 5306/768221	31.67	5170
6/1202301	674	5282/768197	15.67	4076
8/1202301	674	5282/768197	13.86	4062
9/1202301	659	5302/768217	17.03	3788
10/1202301	671	5304/768219	34.94	4149
11/1202301	407	5283/768198	23.11	4054
14/1202301	5547	2234/764156	77.83	13051

Column 1 Land Withdrawn from Western Lands Lease (Lot/DP)	Column 2 Western Lands Lease affected by Withdrawal	Column 3 Folio ID affected by Withdrawal	Column 4 Area Withdrawn from Lease (ha)	Column 5 Area of Lease following Withdrawal (ha)
15/1202301	5548	3248/765453	25.86	13047
16/1202301	1927	5300/768215; 5299/768214	2.319	2238
17/1202301	1805	4736/760432	7.27	45998
20/1202301	1805	4736/760432	15.11	45983
21/1202301	1122	5281/768196; 6803/823904; 6802/823904	60.07	13874
30/1202301	5547	2234/764156	10.42	13041
31/1202301	11471	4513/767589	16.95	850.3
33/1202301	4084	1933/763911	60.52	11553
34/1202301	6140	1931/763909; 1932/763910	29.53	7329
35/1202301	4092	1930/763908	31.26	4936
36/1202301	4090	1926/763904	37.06	7086
37/1202301	5548	3248/765453	46.39	13001
38/1202301	11466	4508/767584	42.96	3342
39/1202301	12827	4421/767316	108.2	30062
40/1202301	15114	2/1166449	29.42	1927
41/1202301	11476	1/1166449	33.06	2643
42/1202301	12827	4421/767316	111.0	29951
44/1202301	4088	1928/763906	34.02	3253
45/1202301	4086	1927/763905	17.45	2361
46/1202301	4090	1926/763904	28.05	7058
47/1202301	4083	1924/763902	31.97	4015
48/1202301	4078	1923/763901	25.25	2858
49/1202301	2427	452/761280	112.4	5808

File No.: 14/02043

[n2018-811]

DEDICATION OF CROWN LAND AS PUBLIC ROAD

IT is hereby notified that in pursuance of Section 12 of the *Roads Act 1993*, the crown land particularised below is, from the date of publication of this notice, dedicated as public road. The public road hereby dedicated is declared not to be crown road within the meaning of the *Roads Act 1993*.

The Hon. Paul Toole M.P. Minister for Lands and Forestry

Description

Parishes – Varies Counties – Varies

Land District – Varies

LGA – Wentworth

Lot/DP	Lot/DP	Lot/DP	Lot/DP
2/1202301	15/1202301	33/1202301	43/1202301
3/1202301	16/1202301	34/1202301	44/1202301
4/1202301	17/1202301	35/1202301	45/1202301
5/1202301	18/1202301	36/1202301	46/1202301
6/1202301	19/1202301	37/1202301	47/1202301
8/1202301	20/1202301	38/1202301	48/1202301
9/1202301	21/1202301	39/1202301	49/1202301
10/1202301	30/1202301	40/1202301	
11/1202301	31/1202301	41/1202301	
14/1202301	32/1202301	42/1202301	

Note: Affected parts of Crown Reserves 20, 355, 406, 28851, 87376, and 1013828 are hereby revoked by this dedication.

File No.: 14/02043

[n2018-812]

NOTIFICATION OF CLOSING OF A ROAD

In pursuance of the provisions of the *Roads Act 1993*, the road hereunder described is closed and the lands comprised therein cease to be public road and the rights of passage and access that previously existed in relation to the road is extinguished. Upon closing, title to the land, comprising the former public road, vests in the body specified in the Schedule hereunder.

The Hon Paul Toole, MP Minister for Lands and Forestry

DESCRIPTION

Parish - Tamworth; County - Inglis

Land District -Tamworth; LGA - Tamworth Regional

Road Closed: Lot 59 DP 1234464

File No: 15/08030

SCHEDULE

On closing, the land within Lot 59 DP 1234464 remains vested in Tamworth Regional Council as operational land for the purposes of the *Local Government Act 1993*.

Council Reference: RF111

[n2018-813]

NOTIFICATION OF CLOSING OF A ROAD

In pursuance of the provisions of the *Roads Act 1993*, the road hereunder described is closed and the lands comprised therein cease to be public road and the rights of passage and access that previously existed in relation to the road is extinguished. Upon closing, title to the land, comprising the former public road, vests in the body specified in the Schedule hereunder.

The Hon Paul Toole, MP Minister for Lands and Forestry

DESCRIPTION

Parish – Bigga; County – Georgiana

Land District – Crookwell; LGA – Upper Lachlan

Road Closed: Lot 1-8 DP 1186912

File No: 17/08236

SCHEDULE

On closing, the land within Lot 1-8 DP 1186912 remains vested in Upper Lachlan Shire Council as operational land for the purposes of the *Local Government Act 1993*.

In accordance with Section 44 of the *Roads Act 1993*, the Crown consents to the land in Lot 1-8 DP 1186912 being vested in Upper Lachlan Shire Council as operational land, to be given by the Council as compensation for other land acquired by the Council for the purpose of the Roads Act.

Council Reference: TM:EH:2562

[n2018-814]

NOTIFICATION OF CLOSING OF A ROAD

In pursuance of the provisions of the *Roads Act 1993*, the road hereunder described is closed and the lands comprised therein cease to be public road and the rights of passage and access that previously existed in relation to the road is extinguished. Upon closing, title to the land, comprising the former public road, vests in the body specified in the Schedule hereunder.

The Hon Paul Toole, MP Minister for Lands and Forestry

DESCRIPTION

Parish - Cudgen; County - Rous

Land District – Murwillumbah; LGA – Tweed

Road Closed: Lot 1 DP 1239474

File No: 17/05386

SCHEDULE

On closing, the land within Lot 1 DP 1239474 remains vested in Tweed Shire Council as operational land for the purposes of the *Local Government Act 1993*.

Council Reference: PN94640 Bells Blvd

[n2018-815]

NOTIFICATION OF CLOSING OF A ROAD

In pursuance of the provisions of the *Roads Act 1993*, the road hereunder described is closed and the lands comprised therein cease to be public road and the rights of passage and access that previously existed in relation to the road is extinguished. Upon closing, title to the land, comprising the former public road, vests in the body specified in the Schedule hereunder.

The Hon Paul Toole, MP Minister for Lands and Forestry

DESCRIPTION

Parish – Wallaya; County – Camden Land District – Nowra; LGA – Shoalhaven

Road Closed: Lot 101 DP 1240634

File No: 17/08129

SCHEDULE

On closing, the land within Lot 101 DP 1240634 remains vested in Shoalhaven City Council as operational land for the purposes of the *Local Government Act 1993*.

Council Reference: 45232W (D18/29399)

[n2018-816]

NOTIFICATION OF CLOSING OF A ROAD

In pursuance of the provisions of the *Roads Act 1993*, the road hereunder described is closed and the lands comprised therein cease to be public road and the rights of passage and access that previously existed in relation to the road is extinguished. Upon closing, title to the land, comprising the former public road, vests in the body specified in the Schedule hereunder.

The Hon Paul Toole, MP Minister for Lands and Forestry

DESCRIPTION

Parish - Tamworth; County - Inglis

Land District -Tamworth; LGA - Tamworth Regional

Road Closed: Lot 59 DP 1234464

File No: 15/08030

SCHEDULE

On closing, the land within Lot 59 DP 1234464 remains vested in Tamworth Regional Council as operational land for the purposes of the *Local Government Act 1993*.

Council Reference: RF111

[n2018-817]

NOTIFICATION OF CLOSING OF A ROAD

In pursuance of the provisions of the *Roads Act 1993*, the road hereunder described is closed and the lands comprised therein cease to be public road and the rights of passage and access that previously existed in relation to the road is extinguished. Upon closing, title to the land, comprising the former public road, vests in the body specified in the Schedule hereunder.

The Hon Paul Toole, MP Minister for Lands and Forestry

DESCRIPTION

Parish – Redbank; County – Gordon

Land District - Dubbo; LGA - Dubbo Regional

Road Closed: Lot 1 DP 1236733

File No: 17/06265 RS

SCHEDULE

On closing, the land within Lot 1 DP 1236733 remains vested in the State of New South Wales as Crown land.

[n2018-818]

APPOINTMENT OF TRUST BOARD MEMBERS

Pursuant to section 93 of the *Crown Lands Act 1989*, the persons whose names are specified in Column 1 of the Schedule hereunder are appointed, for the terms of office specified in that Column, as members of the trust board for the reserve trust specified opposite thereto in Column 2, which has been established and appointed as trustee of the reserve referred to opposite thereto in Column 3 of the Schedule.

Column 1	Column 2	Column 3
Brett Anthony Collins (reappointment)	Goulburn Rifle Range Reserve Trust	Reserve No. 42683
Gordon Todd (re-appointment)		Public Purpose: rifle range
Ron Gimbert (re-appointment)		Notified: 29 April 1908
Joye McCullen (re-appointment)		_
William Irvine (re-appointment)		
		File Reference: GB86R11-02
For a term commencing 22 March 2018 and expiring 21 March 2023.		

[n2018-819]

APPOINTMENT OF TRUST BOARD MEMBERS

Pursuant to section 93 of the *Crown Lands Act 1989*, the persons whose names are specified in Column 1 of the Schedule hereunder are appointed, for the terms of office specified in that Column, as members of the trust board for the reserve trust specified opposite thereto in Column 2, which has been established and appointed as trustee of the reserve referred to opposite thereto in Column 3 of the Schedule.

The Hon Paul Toole, MP Minister for Lands and Forestry

Schedule

Column 1	Column 2	Column 3
Antony Mark Williams (new member)	Beechwood Recreation Reserve Trust	Reserve No. 43440 Public Purpose: public recreation Notified: 28 January 1909
For a term commencing the date of this notice and expiring 19 June 2019.		File Reference: TE80R151

Schedule

Column 1	Column 2	Column 3
Leanne Elizabeth Fulton (new member)	Mount George School Of Arts Reserve Trust	Reserve No. 1035888 Public Purpose: community
For a term commencing the date of this notice and expiring 30 November 2019.		purposes Notified: 13 July 2012 File Reference: TE88R35

[n2018-820]

APPOINTMENT OF TRUST BOARD MEMBERS

Pursuant to section 93 of the *Crown Lands Act 1989*, the persons whose names are specified in Column 1 of the Schedule hereunder are appointed, for the terms of office specified in that Column, as members of the trust board for the reserve trust specified opposite thereto in Column 2, which has been established and appointed as trustee of the reserve referred to opposite thereto in Column 3 of the Schedule.

Column 1	Column 2	Column 3
The person for the time being holding the office of Councillor, Gwydir Shire Council (ex-officio member) Timothy Robert Nicolle (new member)	Warialda Rail Public Recreation Reserve Trust	Reserve No. 55457 Public Purpose: public recreation Notified: 26 May 1922
For a term commencing the date of this notice and expiring 26 February 2020.		File Reference: ME81R88

[n2018-821]

REMOVAL FROM OFFICE OF CORPORATION MANAGER OF RESERVE TRUST

Pursuant to section 96(2) of the *Crown Lands Act 1989*, the corporation specified in Column 1 hereunder is removed from the office of manager of the reserve trust specified in Column 2, which is trustee of the reserve referred to in Column 3.

The Hon Paul Toole, MP Minister for Lands and Forestry

Schedule

Column 1	Column 2	Column 3
Lands Administration Ministerial Corporation	Lightning Ridge & Surrounding Opal Fields Management Reserve Trust	Reserve No. 1024168 Public Purpose: opal mining and exploration and public access Notified: 4 December 2009 Reserve No. 95758 Public Purpose: village purposes Notified: 24 December 1981 File Reference: 09/18582-02
		File Reference: 09/18582-02

[n2018-822]

APPOINTMENT OF TRUST BOARD MEMBERS

Pursuant to section 93 of the *Crown Lands Act 1989*, the persons whose names are specified in Column 1 of the Schedule hereunder are appointed, for the terms of office specified in that Column, as members of the trust board for the reserve trust specified opposite thereto in Column 2, which has been established and appointed as trustee of the reserve referred to opposite thereto in Column 3 of the Schedule.

Column 1	Column 2	Column 3
Ian John Woodcock (new member) Jeremy Roderic Lomax (new member) Gary Douglas Evans (new member)	Lightning Ridge & Surrounding Opal Fields Management Reserve Trust	Reserve No. 1024168 Public Purpose: opal mining and exploration and public access Notified: 4 December 2009
The person for the time being holding the office of Project Manager, Dharriwaa Elders Group (ex-officio member) The person for the time being holding the office of Secretary/ Manager, Lightning Ridge Miners' Association Ltd. (ex-officio member) The person for the time being holding the office of Chairperson, Lightning Ridge Tourism Association (ex-officio member) The person for the time being holding the office of Manager, Division Of Resources And Geoscience (ex-officio member) The person for the time being holding the office of Public Officer, Australian Opal Centre (ex-officio member) The person for the time being holding the office of Secretary, Lightning Ridge Historical Society (ex-officio member) The person for the time being holding the office of General Manager, Walgett Shire Council (ex-officio member) The person for the time being holding the office of Secretary, Glengarry, Grawin, Sheepyard Miners Association Inc (ex-officio member)		Reserve No. 95758 Public Purpose: village purposes Notified: 24 December 1981 File Reference: 09/18582-02
For a term commencing the date of this notice and expiring 08 March 2023.		

Note: David Lane appointed as Independent Chair (non-board member)

[n2018-823]

NOTICE OF PURPOSE OTHER THAN THE DECLARED PURPOSE PURSUANT TO SECTION 34A(2)(b) OF THE CROWN LANDS ACT 1989

Pursuant to section 34A(2)(b) of the *Crown Lands Act 1989*, the Crown reserve(s) specified in Column 2 of the Schedule is to be used or occupied under a relevant interest granted for the purpose(s) specified in Column 1 of the Schedule where such use or occupation is other than the declared purpose of the reserve

The Hon Paul Toole, MP Minister for Lands and Forestry

Schedule

Column 1	Column 2
grazing	Reserve No. 24274
access	Public Purpose: access to water
	Notified: 22 August 1896
	File Reference: 17/09528

Schedule

Column 1	Column 2
cultivation	Reserve No. 93576 Public Purpose: future public requirements Notified: 12 September 1980 File Reference: 17/05687

Schedule

Column 1	Column 2
reclamation	Reserve No. 1012192
ramp	Public Purpose: access and public requirements,
pontoon	tourism purposes and environmental and heritage
	conservation
	Notified: 25 August 2006
	File Reference: 14/10240

Schedule

Column 1	Column 2
pipeline	Reserve No. 752038
	Public Purpose: future public requirements
	Notified: 29 June 2007
	File Reference: 17/05792

Schedule

Column 1	Column 2
boatshed	Reserve No. 87860
	Public Purpose: public recreation
	Notified: 17 July 1970
	File Reference: 15/05483

Column 1	Column 2
access	Reserve No. 77312 Public Purpose: camping, public recreation
	Notified: 31 December 1954
	File Reference: 18/00357
	Reserve No. 86852
	Public Purpose: public recreation
	Notified: 6 September 1968
	File Reference: 18/00357
	Reserve No. 755245
	Public Purpose: future public requirements
	Notified: 29 June 2007
	File Reference: 17/05338#12
	Reserve No. 77316
	Public Purpose: future public requirements
	Notified: 31 December 1954
	File Reference: 18/00357

Schedule

Column 1	Column 2
access	Reserve No. 83292
stockpile	Public Purpose: preservation of native flora, public recreation
	Notified: 28 July 1961
	File Reference: 18/00357
	Reserve No. 1012109
	Public Purpose: access and public requirements,
	tourism purposes and environmental and heritage
	conservation
	Notified: 11 August 2006
	File Reference: 18/00357

Notes: Existing reservations under the Crown Lands Act are not revoked.

[n2018-824]

ROADS ACT 1993

ORDER

Transfer of Crown Roads to Council

IN pursuance of the provisions of Section 151, *Roads Act 1993*, the Crown public road specified in Schedule 1 is transferred to the Roads Authority specified in Schedule 2 hereunder, and as from the date of publication of this notice, the road specified in Schedule 1 ceases to be a Crown public roads.

The Hon Paul Toole, MP, Minister for Lands and Forestry

SCHEDULE 1

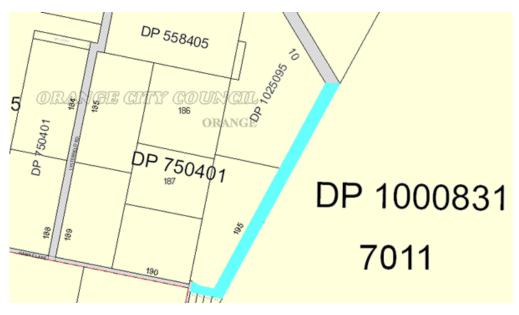
Parish – Orange; County – Bathurst

Land District – Orange

Local Government Area – Orange City Council

The Crown Public road shown shaded blue on the diagram below.

Width to be transferred: Whole width



SCHEDULE 2

Roads Authority: Orange City Council File Ref: OE03R9; W594249

[n2018-825]

Other Government Notices

APPRENTICESHIP AND TRAINEESHIP ACT 2001

Notice is given that the Commissioner for Vocational Training has **established** a Vocational Training Order for the recognised **traineeship** Vocation of:

• Animal Care and Management – Horse Breeding

under section 6 of the Apprenticeship and Traineeship Act 2001.

The Order specifies a number of matters relating to the required training for the Vocation including the terms of the traineeship probationary periods and qualifications to be undertaken.

The Order will take effect from the date of publication in the NSW Government Gazette.

Copies of the Order may be inspected at any Training Services NSW regional "[link to [https://www.training.nsw.gov.au/about_us/sts_contacts.html] here]" office of the NSW Department of Industry or on the internet at:

https://www.training.nsw.gov/cib_vto/cibs/cib_671.html

[n2018-826]

ASSOCIATIONS INCORPORATION ACT 2009

Cancellation of registration pursuant to section 80

TAKE NOTICE that COMMUNITY OPTIONS AUSTRALIA INC (Y2429323) became registered under the *Corporations Act 2001* as COMMUNITY OPTIONS AUSTRALIA LIMITED (ACN 168 547 028), a company limited by guarantee, on 19 FEBRUARY 2018, and accordingly its registration under the *Associations Incorporation Act 2009* is cancelled as of that date.

Robyne Lunney Delegate of the Commissioner, NSW Fair Trading 7 March 2018

[n2018-827]

ASSOCIATIONS INCORPORATION ACT 2009

Cancellation of registration pursuant to section 80

TAKE NOTICE that SHARE CARE INC (Y0098428) became registered under the *Corporations Act 2001* as SHARE CARE DISABILITY SERVICES LIMITED (ACN 624 505 782), a company limited by guarantee, on 19 FEBRUARY 2018, and accordingly its registration under the *Associations Incorporation Act 2009* is cancelled as of that date.

Robyne Lunney Delegate of the Commissioner, NSW Fair Trading 7 March 2018

[n2018-828]

ASSOCIATIONS INCORPORATION ACT 2009

Cancellation of incorporation pursuant to section 74

TAKE NOTICE that the incorporation of the following associations is cancelled by this notice pursuant to section 74 of the *Associations Incorporation Act 2009*.

AUSTRALIAN EQUIPMENT LESSORS ASSOCIATION INC	Y0171648
AUSTRALIAN GOODWILL BICYCLES ABROAD INCORPORATED	INC9886950
BANKSTOWN FAMILY HISTORY GROUP INCORPORATED	INC1400268
BELLINGER ESTUARINE PROTECTION ASSOCIATION INCORPORATED	INC9896007
THE BLUE UMBRELLA ORGANIZATION INCORPORATED	INC1301534

BRAIN INJURY ASSOCIATION OF NSW INC	Y0588407
C M G AUSTRALIA INCORPORATED	INC9889193
CONSUMER ACTIVITY NETWORK (MENTAL HEALTH) INCORPORATED	INC9884618
DISABILITY ADVOCACY NETWORK INC	Y1454430
DORRIGO GARDEN CLUB INCORPORATED	INC9876943
EUMUNGERIE PROGRESS ASSOCIATION INCORPORATED	INC9880395
FOWL PLAY WARRINGAH INCORPORATED	INC1301584
HALLIDAYS POINT LANDCARE GROUP INC	INC9896838
TUMUT SENIOR CITIZENS CLUB INCORPORATED	Y2982344
ZIPPER & STENT GROUP INCORPORATED	INC9882561

Cancellation is effective as at the date of gazettal.

Dated this 7 March 2018.

Robyne Lunney Delegate of the Commissioner NSW Fair Trading

[n2018-829]

ASSOCIATIONS INCORPORATION ACT 2009

Cancellation of Registration pursuant to Section 76

TAKE NOTICE that the registration of the following associations is cancelled by this notice pursuant to section 76 of the *Associations Incorporation Act 2009*.

ARMIDALE YOUTH ASSIST INCORPORATED	INC9878383
ART RESISTANCE COMMUNITY TV INCORPORATED	INC9882871
ARTS FREEDOM AUSTRALIA INCORPORATED	INC9881971
ASSOCIAZIONE TRENTINI DI SYDNEY INCORPORATED	Y2374617
AUBURN-LIDCOMBE RSL YOUTH CLUB CENTRE INCORPORATED	Y2705720
AUSTRALIA CHINA CULTURAL FOUNDATION INCORPORATED	INC9892641
AUSTRALIAN AND NEW ZEALAND MICROCIRCULATION SOCIETY INCORPORATED	Y2451629
AUSTRALIAN INDIAN CULTURAL COUNCIL INCORPORATED	INC1400846
AUSTRALIAN OLD COLLEGIANS CRICKET ASSOCIATION INCORPORATED	Y2750911
BACK YAMMA LANDCARE GROUP INCORPORATED	Y2597933
BANTAL PULAAR COMMUNITY GROUP AUSTRALIA INCORPORATED	INC9879705
BREWARRINA AND DISTRICT GOLF CLUB INC	Y0304216
CAMPBELLTOWN CITY CRICKET CLUB INCORPORATED	INC9880950
CENTRAL COAST RADIO YACHT CLUB INCORPORATED	INC9877876
CHUNGJIKI KOREAN PRESBYTERIAN CHURCH INCORPORATED	INC9892265
COWRA AND DISTRICT KENNEL CLUB INC	Y0927904
DUBBO RATE PAYERS & RESIDENTS ASSOCIATION INCORPORATED	INC9889509
ETTRICK HALL COMMITTEE INC	Y1558217

EVANCTIEAD & DICTRICT DATERANTED & DECIDENTS	INIC0000702
EVANS HEAD & DISTRICT RATEPAYERS & RESIDENTS ASSOCIATION INCORPORATED	INC9888703
FRIENDS OF MULLUMBIMBY HGH SCHOOL SUPPORT UNIT ASSOCIATION INCORPORATED	INC9895967
GAMBIAN ASSOCIATION OF NSW INCORPORATED	INC9892613
HERMIDALE PASTORAL AGRICULTURAL HORTICULTURAL SOCIETY INCORPORATED	INC9874742
HOMEBIRTH ACCESS SYDNEY INC	Y0850330
JORDANIAN AUSTRALIAN FRIENDSHIP ASSOCIATION INCORPORATED	INC9894000
K.U.D VARDAR BANKSTOWN INCORPORATED	INC9887072
LENNOX HEAD TOW-IN SURFING ASSOCIATION INCORPORATED	INC9885643
LIMANYA INCORPORATED	INC9888332
LITTLE PLAIN SPORTS GROUND COMMITTEE INCORPORATED	Y2342243
LIVESTOCK CONTRACTORS ASSOCIATION INC	Y1136300
MAURITANIANS ASSOCIATION IN AUSTRALIA INCORPORATED	INC9896960
MUNGERY AMATEUR PICNIC RACE CLUB INCORPORATED	Y1896731
MUSKETEERS RIFLE CLUB INCORPORATED	INC9893774
NEWCASTLE SUPER SEDAN CLUB INCORPORATED	Y2370335
NORTHERN RIVERS HEMP INCORPORATED	INC9890041
PADDLE STEAMER RUBY WENTWORTH INCORPORATED	INC9883250
PENRITH SPORTS NETBALL CLUB INCORPORATED	Y2444526
PHYSIE AND DANCE THE TAMWORTH CLUB INCORPORATED	INC9897578
POWERSTATION YOUTH CHURCH INCORPORATED	INC9893932
SHOALHAVEN MARINE RESCUE ASSOCIATION INC	Y0467717
SINGLETON DISTRICT MOTOR CYCLE CLUB INC	Y1595308
SNAGS MASTERS BASEBALL INCORPORATED	INC9884698
SOUTHERN RAILWAY SOCIAL AND SPORTING ASSOCIATION INCORPORATED	INC9894623
SYDNEY JEWISH LIBRARY ASSOCIATION INCORPORATED	INC9892582
SYDNEY NOVELL USERS GROUP INCORPORATED	Y1451047
SYDNEY TORANA CLUB INCORPORATED	INC9885979
THE CARING HEART INTERNATIONAL INC	INC9892023
TOORMINA CHRISTIAN FELLOWSHIP INC	Y0290344
URALLA SWIMMING CLUB INCORPORATED	INC9892293
WAHROONGA CHAMBER OF COMMERCE INC	Y1352000
WHITE CLIFFS OPAL FIELDS TOURIST ASSOCIATION INCORPORATED	Y1039247

Cancellation is effective as at the date of gazettal.

Dated this 7th day of March 2018.

Christine Gowland Delegate of the Commissioner NSW Fair Trading

[n2018-830]

CHARITABLE TRUSTS ACT 1993

NOTICE UNDER SECTION 15

CY PRÈS SCHEME RELATING TO THE ESTATE OF THE LATE DR WILLIAM LEONARD MAYO

Section 9(1) of the *Charitable Trusts Act 1993* permits the application of property cy-près where the spirit of the original trust can no longer be implemented.

Dr Mayo was the founder and president of the American Society for Environment Education ('ASEE') and the Australian Society for Environmental Education ('the Australian Society'). The Executor of Dr Mayo's estate commenced proceedings in the Supreme Court for judicial advice in relation to matters concerning Dr Mayo's estate and Dr Mayo's will.

In accordance with the decision of the Supreme Court in *In Application by Latham as Executor of the estate of the late William Leonard Mayo* [2016] NSWSC 1811, Dr Mayo held the sum of \$25,000 as trustee for ASEE, to be utilised for relocating ASEE to San Francisco upon Dr Mayo's death or resignation as president of the ASEE. In that decision, Steven J found that that as the ASEE no longer exists, there can be no question of relocation. Steven J further held that that trust was a charitable trust, with the objects of the ASEE being the promotion of environmental education in the nation's schools and colleges and amongst the corporate community and general public.

By order dated 13 December 2016, Steven J directed that the sum of \$25,000 should be set aside from the assets to be applied by way of a cy près scheme for the purposes of the ASEE.

The Outreach Program of the Environmental Defenders Office Ltd (ABN 72002880864) ('EDO NSW') has been identified as having a similar purpose to the ASEE. The objects of the EDO NSW include promoting community educational programs in matters relating to environmental law. The scope of the Outreach Program extends to a wide range of groups including schools, universities, community groups, environmental professionals, and people who make decisions impacting on the environment, including local and state government employees. This aligns with the original purpose of the ASEE, being to foster and promote environmental education in schools, colleges, the corporate community, and the general public.

The executor of the estate has no objection to a cy près scheme applying the funds to EDO NSW for its Outreach Program.

In circumstances where the trust property cannot be applied to the original purpose of the ASEE, since the ASEE has ceased to exist, the Solicitor General, as the Attorney General's delegate has agreed with a recommendation that the trust should be applied cy près for the EDO NSW Outreach Program, that being as close as possible to the original purposes of the trust.

Take note that within one month after the publication of this notice any person may make representations or suggestions to the Attorney General in respect of the proposed scheme.

Signed Andrew Cappie Wood Secretary, Department of Justice

DATE:

[n2018-831]

GEOGRAPHICAL NAMES ACT 1966

PURSUANT to the provisions of Section 10 of the *Geographical Names Act 1966*, the Geographical Names Board has this day assigned the name listed hereunder as a geographical name.

Kyla Park for a reserve located on Hector McWilliam Drive, Tuross Head in the Eurobodalla LGA.

The position and extent for this feature is recorded and shown within the Geographical Names Register of New South Wales. This information can be accessed through the Board's website at www.gnb.nsw.gov.au

NARELLE UNDERWOOD Chair Geographical Names Board PO Box 143 BATHURST NSW 2795

[n2018-832]

LOCAL COURT RULES 2009

APPOINTMENT

In pursuance of Part 8 Rule 8.2A of the *Local Court Rules 2009* I appoint the following vacation period: Fixed vacation for 2018/2019 shall commence on 22 December 2018 and conclude on 6 January 2019.

Judge Henson Chief Magistrate AM

[n2018-833]

POISONS AND THERAPEUTIC GOODS REGULATION 2008

ORDER

Withdrawal of Drug Authority

In accordance with the provisions of clause 175(1) of the *Poisons and Therapeutic Goods Regulation 2008* an Order has been made on Mr William Joseph Alexander Campbell (PHA0001528620) of Tamworth NSW 2340 prohibiting him, until further notice, as a pharmacist, from supplying or having possession of, or manufacturing any preparation, admixture or extract of a drug of addiction as authorised by Clauses 101(1) and 102 of the Regulation.

This Order is to take effect on and from 2 March 2018.

Dated at Sydney, 28 February 2018

SUSAN PEARCE Acting Secretary NSW Health

[n2018-834]

POISONS AND THERAPEUTIC GOODS REGULATION 2008

ORDER

Withdrawal of Drug Authority

In accordance with the provisions of clause 175(1) of the *Poisons and Therapeutic Goods Regulation 2008* an Order has been made on **Dr Kian Wuii PANG (MED0001869419)**, of North Sydney NSW 2060, prohibiting him until further notice, as a medical practitioner, from supplying or having possession of drugs of addiction as authorised by clause 101 of the Regulation and issuing a prescription for a drug of addiction as authorised by clause 77 of the Regulation.

This Order is to take effect on and from 9 March 2018.

Dated at Sydney, 6 March 2018.

ELIZABETH KOFF Secretary NSW Health

[n2018-835]

RESTRICTED PREMISES ACT 1943

Declaration by Supreme Court in relation to premises

On 26 February 2018, the Supreme Court of New South Wales declared that the premises identified by NSW Land Registry Services as Lot 16 in Deposited Plan 879207 and known as 177 Bridge Street, Muswellbrook in the State of New South Wales are premises to which Part 2 of the *Restricted Premises Act 1943 (NSW)* applies, for the predominant (but not sole) reason that reputed criminals have attended or are likely to attend the premises, and a reputed criminal has, or takes part or assists in, the control or management of the premises

[n2018-836]

STATE RECORDS ACT 1998

Pursuant to the provisions of section 13 of the *State Records Act 1998*, the State Archives and Records Authority of New South Wales ('NSW State Archives and Records') hereby notifies that it proposes to approve the following Australian Standard as a code of best practice for records management:

AS ISO 15489.1: 2017 Information and documentation – Records Management – Part 1: Concepts and Principles

Copies of the Australian Standard may be consulted at the Reading Room of the Western Sydney Records Centre (161 O'Connell Street, Kingswood) and at our Queens Square Office (1 Prince Albert Road, Queens Square, Sydney), during business hours. For copyright reasons the Australian Standard cannot be made available on the NSW State Archives and Records website but can be purchased from Standards Australia at www.saiglobal.com

More information may be obtained by contacting Catherine Robinson on (02) 8257 2991.

Any person may make a written submission which should be forwarded to:

Senior Project Officer, Government Recordkeeping NSW State Archives and Records PO Box 516 Kingswood NSW 2747

Or via email to catherine.robinson@records.nsw.gov.au

Submissions must be received by 3 April 2018.

ADAM LINDSAY Acting Executive Director State Archives and Records Authority of New South Wales

[n2018-837]

SUSPECTED MURDER

SEVEN HUNDRED AND FIFITY THOUSAND DOLLARS (\$750,000) REWARD

On the 2nd June 2009, Andrew RUSSELL, aged 23 years, was last seen leaving a friends residence in Bathurst, New South Wales. Andrew has not been seen since and it is believed that he was murdered. His body has never been located.

Notice is hereby given that a reward of up to seven hundred and fifty thousand dollars (\$750,000) will be paid by the Government of New South Wales for information leading to the location and recovery of the remains of Andrew RUSSELL.

The allocation of this reward will be at the sole discretion of the Commissioner of Police.

The urgent assistance and co-operation of the public is especially sought in the matter. Any information, which will be treated as confidential, may be given at any time of the day or night at any Police Station or by telephone -

Police Headquarters telephone (02) 9281 0000 or Crime Stoppers on 1800 333 000

THE HON. TROY GRANT, MP Minister for Police

[n2018-838]

VEXATIOUS PROCEEDINGS ACT 2008

Notification of Orders Concerning Vexatious Litigant

Maria Fokas

On 28 February 2018, Justice Fagan made the following Order(s) under s 8(7) of the *Vexatious Proceedings Act* 2008 (NSW):

• Pursuant to s 8(7) of the *Vexatious Proceedings Act 2008* (NSW) Maria Fokas is prohibited from instituting proceedings in New South Wales.

[n2018-839]

COUNCIL NOTICES

BELLINGEN SHIRE COUNCIL

ROADS ACT 1993

Naming of Roads

Notice is hereby given that Bellingen Shire Council, pursuant to section 162 of the *Roads Act 1993*, has officially named the road(s) as shown hereunder:

Name	Locality
MACKAYS CREEK ROAD	Megan
Description	
Old Coramba Road North, Megan is located approximately 7.5 km North-Fast of Dorrigo and intersects with	

Old Coramba Road North, Megan is located approximately 7.5 km North-East of Dorrigo and intersects with Coramba Road. The proposal is to rename the section of Old Coramba Road North from Coramba Road to the South West corner of Lot 9 DP 864148 adjacent to Rocky Creek a distance of approximately 4 km.

LIZ JEREMY, General Manager, Bellingen Shire Council, PO Box 117, BELLINGEN NSW 2454

GNB Ref: 0044 [n2018-840]

BLACKTOWN CITY COUNCIL

LOCAL GOVERNMENT ACT 1993 LAND ACQUISITION (JUST TERMS COMPENSATION) ACT 1991

NOTICE OF COMPULSORY ACQUISITION OF LAND

Blacktown City Council declares with the approval of His Excellency the Governor that the land described in the schedule below, excluding only those mines or deposits of minerals in the land expressly reserved to the Crown, is acquired by compulsory process in accordance with the *Land Acquisition (Just Terms Compensation) Act 1991* for drainage and public recreation.

Dated at Blacktown this 5th day of March 2018

Kerry Robinson General Manager

Schedule

Lot 33, DP30186 being part of the land comprised in Certificate of Title 33/30186

[n2018-841]

BLACKTOWN CITY COUNCIL

LOCAL GOVERNMENT ACT 1993 LAND ACQUISITION (JUST TERMS COMPENSATION) ACT 1991

NOTICE OF COMPULSORY ACQUISITION OF LAND

Blacktown City Council declares with the approval of His Excellency the Governor that the land described in schedule 1 below, excluding only those mines or deposits of minerals in the land expressly reserved to the Crown and excluding the interest described in schedule 2 below, is acquired by compulsory process in accordance with the provisions of the *Land Acquisition (Just Terms Compensation) Act 1991* for infrastructure drainage and public recreation.

Dated at Blacktown this 23rd day of February 2018

Kerry Robinson General Manager

Schedule 1

Lot 1820 DP 1224530

Schedule 2

(A) Proposed easement for access 5.0 wide

[n2018-842]

KU-RING-GAI COUNCIL

ROADS ACT 1993

Section 10

Dedication of Land as Public Road

Pursuant to section 10 of the *Roads Act 1993*, Ku-ring-gai Council hereby gives notice of the dedication of land in the Schedule below as public road.

JOHN MICHAEL McKEE, General Manager, Ku-ring-gai Council, 818 Pacific Highway, Gordon NSW 2072.

Schedule

Lot 1 DP 183217, Bobbin Head Road, Turramurra NSW 2070

[n2018-843]

LACHLAN SHIRE COUNCIL

ROADS ACT 1993

Naming of Roads

Notice is hereby given that Lachlan Shire Council, pursuant to section 162 of the *Roads Act 1993*, has officially named the road(s) as shown hereunder:

Name	Locality
WEST STREET	Lake Cargelligo
Description	
West Street appears to have been sealed in the last couple of years. It extends for a tad under 250 metres between	

City Street and Narrandera Street on the west side of the railway line and the Wyalong Road.

ROBERT HUNT, General Manager, Lachlan Shire Council

[n2018-844]

LACHLAN SHIRE COUNCIL

ROADS ACT 1993

Naming of Roads

Notice is hereby given that Lachlan Shire Council, pursuant to section 162 of the *Roads Act 1993*, has officially named the road(s) as shown hereunder:

Name	Locality
Mooneys Lane	Condobolin
Description	

Heading west on Kiacatoo Road and just over one kilometre past the railway level crossing, Mooneys Lane commences in a generally east north east direction for approximately 1970 metres after which it turns ninety degrees and to the right to head north north-east for roughly 4670 metres to its northern terminus at Palesthan Road.

ROBERT HUNT, General Manager, Lachlan Shire Council

[n2018-845]

LACHLAN SHIRE COUNCIL

ROADS ACT 1993

Naming of Roads

Notice is hereby given that Lachlan Shire Council, pursuant to section 162 of the *Roads Act 1993*, has officially named the road(s) as shown hereunder:

Name	Locality
BOREAMBLE ROAD	Tullibigeal

Name	Locality
Description	

At a point on Wyalong Road in Tullibigeal locality roughly 38 kilometres south east of Lake Cargelligo township, SR 1033 Kikoira Road heads south-south-west for approximately 13.5 kilometres before veering south-east for roughly four kilometres from the intersection of Four Corners Road until the Bland Shire boundary. It is proposed to rename this stretch of road from Wyalong Road to the Bland Shire as Boreamble Road.

ROBERT HUNT, General Manager, Lachlan Shire Council,

GNB Ref: 0040 [n2018-846]

LACHLAN SHIRE COUNCIL

ROADS ACT 1993

Naming of Roads

Notice is hereby given that Lachlan Shire Council, pursuant to section 162 of the *Roads Act 1993*, has officially named the road(s) as shown hereunder:

Name	Locality
WEJA ROAD	Ungarie
Description	

It is proposed to rename the entire section of road known as Thulloo Road that runs for over 8 kilometres from the Bland Shire boundary to Weja (near Wyalong Road).

Name	Locality
WEIR ROAD	Lake Cargelligo

Description

It is proposed to adopt one name of Weir Road for the roads currently known as Sheet of Water Road (SR 189) and Trigalong River Road (SR 192), north of Lake Cargelligo township. The route runs from the Lachlan Valley Way (MR 423) at a point roughly 2.5km north of the Lake Cargelligo town centre. It heads roughly east-north-east for roughly 1.4 km before veering north-north-east for over 4 km. It then heads east-south-east for approximately 1700 metres. It then heads almost due north for another 700 metres and then goes in a generally north-east direction for over 7 kilometres, before heading east-south-east again for about 750 metres and intersecting with Curlew Road (SR 231).

Name	Locality
ST KILDA LANE	Tottenham
D ' 4'	

Description

SR 4 Currawong Road in TOTTENHAM locality currently exists as two separate sections of road. The northern section needs renaming, and an extent change or two. The southern section will remain as SR 4 Currawong Road. Currently SR 252 Lone Wilga Road commences at The Bogan Way 15 kilometres north-west of Tottenham village, heading in a south-west direction. After approximately 2.4 kilometres it changes to SR 4 Currawong Road (without any change in direction). A little more than 2 kilometres later SR 4 Currawong Road turns north-west, and SR 252 Lone Wilga Road recommences again continuing to head south-west (there will be a separate application to rename this roughly 2 kilometre section of SR 4 Currawong as SR 252 Lone Wilga Road to connect the two currently separate sections of SR 252). Back to SR 4 Currawong Road, after heading north-west it continues for roughly 3.6 kilometres (an additional approximately 3 kilometre section until the Bogan Shire boundary is due to be closed and so no

Name	Locality
QUIRK DRIVE	Condobolin

Description

Currently Leifermann Street in CONDOBOLIN is split in two (separated by a parcel of CROWN LAND). As per GNB requirements, on of the segments needs to be renamed. As the southern section is shorter and would affect fewer properties, the proposal is to rename it Quirk Drive. This begins at its intersection with Madline Drive in CONDOBOLIN and extends roughly 160 metres in a north-north-east direction before coming to a cul-de-sac type dead end.

Name	Locality
PIDGEONS ROAD	Lake Cargelligo

Description

Extending from a point on Wyalong Road in Lake Cargelligo locality roughly 14.5 km from Lake Cargelligo township, Wargambegal Road (also sometimes spelt as Wargambeagle) extends in a generally southerly direction (with a dog-leg section about three quarters of the distance from Wyalong Road) for almost 12 kilometres until its southern terminus at SR 182 Recreation Road, LAKE CARGELLIGO. It is proposed to rename this as Pidgeons Road.

Name	Locality
PHILLIPS ROAD	Euabalong
Description	

Description

Where Lachlan Valley Way enters Lachlan Shire at Euabalong, less than a kilometre from this point (on the right if heading east), Phillips Road heads in a generally southerly direction for approximately 3 kilometres before heading east for another roughly 1.5 kilometres and intersecting with Curlew Road.

Name	Locality
PARKINSON LANE	Lake Cargelligo
D	

Description

The proposed name of Parkinson Lane pertains to an as yet un-named Crown lane, extending from a point along McInnes Street in Lake Cargelligo approximately 400 metres east of the intersection of McInnes Street and Brooks Lane. From this point, the un-named road extends in a south-south-east direction for roughly 250 metres. At this point it turns almost exactly at a right angle heading east-north-east (along the Lake Cargelligo foreshore) for approximately 270 metres. This latter section is located on Crown land (and is roughly parallel to McInnes Street which is the nominal access road to adjacent properties) but would be a far better access road to these properties being a lot closer to the actual dwellings than McInnes Street. Thus consideration should be given to naming this latter section Parkinson Lane as well.

Name	Locality
LUNDS ROAD	Tottenham
D ' /'	

Description

It is proposed to rename the northern segment of the split SR 271 Curran Park Road as Lunds Road. This renamed section extents for approximately 3100 metres heading north-north-west from its intersection with SR 5 Lansdale Road (intersection point being roughly 13 kilometres west of Tottenham township).

Name	Locality
LONE WILGA ROAD	Tottenham
D	

Description

Lone Wilga Road runs from Lansdale Road to The Bogan Way in Tottenham. Currently it is composed of two sections that are separated by a section of road that is named as Currawong Road (heading towards The Bogan Way this name change kicks in at the intersection of Currawong Road and extends for approximately 2200m at which point the road is again known as Lone Wilga Road. It is proposed to rename this 2200m stretch from Currawong Road to Lone Wilga Road.

Name	Locality
ILGINDRIE ROAD	Condobolin
Description	

From a point along The Gipps Way, roughly 23 kilometres south of Condobolin extending east-south-east for a distance of 14 kilometres from this point in the locality of Condobolin, NSW. Formerly/currently road is known as Cookaburragong Road.

Name	Locality
GLENOWRA ROAD	Fifield
5	

Description

Midlands Road is an approximately three kilometre road linking Mathews Road (at its northern terminus) and Condobolin Road (at its southern terminus). It is proposed that Midlands Road be renamed as Glenowra Road.

Name	Locality
GLENMORE LANE	Lake Cargelligo
Description	

Description

From a point on McInnes Street LAKE CARGELLIGO, approximately 480 metres north-north-east of its intersection with Townsend Street, this as yet un-named CROWN ROAD extends for approximately 170 metres in an east-south-east direction.

Name	Locality
FLETCHER LANE	Condobolin

Description

From the intersection of Silos Road and Melrose Street in CONDOBOLIN, the as yet un-named roadway heads for approximately 240 metres in a north-easterly direction before stopping just before the railway line

Name	Locality
EMU VALLEY LANE	Albert, Tullamore
D	

Description

The road known currently as Yethera Road (SR 26) is proposed to be renamed as Emu Valley Lane. The road itself commences at The Bogan Way approximately 14.7 kilometres north from where this road enters the Lachlan Shire at its southern end (or 35 kilometres south of Tottenham). From this point the Yethera Road heads west-north-west for roughly 8350 metres, then swings south-south-west for approximately 1400 metres. It then swings almost due west for a further 500 metres. Finally it turns toward the south-west and runs approximately 2750 metres until it reaches Kerriwah Road. We wish to rename the full length of Yethera Road to Emu Valley Lane (and keep the route number).

Name	Locality
DEACONS LANE	Tullibigeal, Ungarie
Description	

It is proposed to rename the road currently known as Wilga Plains Road in Tullibigeal and Ungarie to Deacons Lane. This renaming would commence at the northern end of the present Deacons Lane in Ungarie (at the intersection with Merribogie Road) and continue in a generally north-north-east direction for about 9 kilometres until the intersection with West Milby Road.

Name	Locality
CONTARLO ROAD	Lake Cargelligo, Naradhan

Description

SR 205 Naradhan Road runs from the intersection of Kynwoor and Bootoowa Roads in Lake Cargelligo in a south-east direction for almost six kilometres until its intersection with SR 200 Morris Lane. NB depending on exactly which side of the road the Naradhan-Lake Cargelligo locality boundary is on, the latter part of Naradhan Road may lie partly in Naradhan, or it may be fully within Lake Cargelligo locality. The proposal is to rename Naradhan Road to Contarlo Road.

Name	Locality
CARTREV LANE	Fifield
- · · ·	

Description

Extending from SR 67 Wilga Ridge Road (at a point almost 2 kilometres west of the Parkes Shire boundary in Fifield) is an as yet un-named road. It heads south-south-west for roughly 750 metres before terminating. It is proposed to call it Cartrev Lane.

Name	Locality
CARLISLE-TRUNDLE ROAD	Fifield

Description

SR 67 currently known as Wilga Ridge Road extends from Fifield Road (at a point approximately ten kilometres south of Fifield village. It generally heads east-south-east for roughly 10.5 kilometres until the Parkes Shire boundary (with the exception of a ninety degree dog-leg for roughly 750 metres, about a third of the way between Fifield Road and the Parkes Shire boundary). As there is already another road known as Wilga Ridge to the west of the previously mentioned SR 67 Wilga Ridge Road/Fifield Road intersection it is proposed that SR 67 Wilga Ridge Road be renamed as Carlisle-Trundle Road. This name would also result in consistency with what this road is called when it crosses into Parkes Shire.

Name	Locality
BURDOCK LANE	Ungarie

Description

The road currently known as SR 156 Banool Road UNGARIE is split into two distinct unconnected sections. It is proposed that the northern part remains as is, and that the southern approximately 750 metre stretch be renamed as Burdock Lane. The latter extends from SR 155 Monument Flats Road for about 750 metres in a north-north-easterly direction.

Name	Locality
BURCHER ROAD	Burcher
Description	

Description

It is proposed to renamed Lake Cowal Road in Burcher to Burcher Road. This involves an approximately 11.5 km stretch from Wamboyne Road to the Forbes Shire boundary.

Name	Locality
BROOKS LANE	Lake Cargelligo
D	

Description

There is currently a connecting route between Sheet of Water Road (to be renamed Weir Road) and McInnes Street in Lake Cargelligo. The majority of this road (at the latter end) is currently referred to as McInnes Road. Only the last 250 metres or so at the Sheet of Water Road end is referred to as Brooks Lane. It is intended to rename the rest of this road to Brooks Lane also (ie the section currently named McInnes Road).

Name	Locality
BEN NEVIS ROAD	Ootha
Description	

It is proposed to rename the easternmost 8 kilometres of Berrys Road in Ootha (between Ootha Road and the Parkes Shire boundary) to Ben Nevis Road as this name is already in use in Parkes Shire for this stretch of road.

Name	Locality
AVALON LANE	Lake Cargelligo
Description	

Running for approximately 1300 metres in a roughly westerly direction from a point along Curlew Road in Lake Cargelligo, which is approximately 3.1 kilometres north of its intersection with Lake Cargelligo Road. This is road is currently known as McInnes Road and the proposal is to change it to Avalon Lane.

ROBERT HUNT, General Manager, Lachlan Shire Council,

GNB Ref: 0042 [n2018-847]

LISMORE CITY COUNCIL

ROADS ACT 1993

Naming of Roads

Notice is hereby given that Lismore City Council, pursuant to section 162 of the *Roads Act 1993*, has officially named the road(s) as shown hereunder:

Name	Locality
SCHURR DRIVE	Goonellabah
Description	
This new road will be created within the subdivision of Lot 94 DP 1223856 also known as 33 Acacia Avenue,	
Goonellahah	

Name	Locality
KEOGHAN DRIVE	Goonellabah
Description	
This new road will be created within the subdivision of Lot 94 DP 1223856 also known as 33 Acacia Avenue	

Goonellabah

GARY MURPHY, General Manager, Lismore City Council, PO Box 23A, LISMORE NSW 2480

GNB Ref: 0045 [n2018-848]

MIDCOAST COUNCIL

ROADS ACT 1993

Naming of Roads

Notice is hereby given that MidCoast Council, pursuant to section 162 of the *Roads Act 1993*, has officially named the road(s) as shown hereunder:

Name	Locality
PLATINUM STREET	Diamond Beach
Description	
4,561,146, 453980 – 4,561,546, 454,072 Length 102m	

Name	Locality
LACE COURT	Diamond Beach
Description	
4,560,846, 454,079 – 4,560,336, 454,101 Length 57m	

Name	Locality
JADE CRESCENT	Diamond Beach
Description	
4,561,936, 454,052 – 4,563,686, 454,022 Length 188m	

Name	Locality
IVORY STREET	Diamond Beach
Description	
4,561,146, 453,980 -4,562,946, 453,951 Length 334m	

Name	Locality
GOLDEN DRIVE	Diamond Beach
Description	
4,559,606, 454,046-4,564,576, 454,069 Length 585m	

STEVE EMBRY, Acting General Manager, MidCoast Council, PO Box 482, TAREE NSW 2430

GNB Ref: 0048 [n2018-849]

NEWCASTLE CITY COUNCIL

Roads Act 1993, Section 16

Dedication of Land as Public Road

NOTICE is hereby given that in accordance with the provisions of section 16 of the *Road Act 1993*, the land held by Council as described in the Schedule below is hereby dedicated as public road.

JEREMY BATH, Chief Executive Officer, Newcastle City Council, PO Box 489, Newcastle, NSW 2300.

SCHEDULE

The land comprising part of streets in the Parish of Newcastle, County of Northumberland, shown as road on DP 5062, shown highlighted on the attached plan.



[n2018-850]

NEWCASTLE CITY COUNCIL

ROADS ACT 1993

Naming of Roads

Notice is hereby given that Newcastle City Council, pursuant to section 162 of the Roads Act 1993, has officially named the road(s) as shown hereunder:

Name	Locality
RICHMOND TERRACE	Elermore Vale
Description	
Private road which extends North from private road Eltham Circuit, Elermore Vale	

Name	Locality
ELTHAM CIRCUIT	Elermore Vale
Description	

Private Road which extends West/ Southwest from Jubilee Road, Elermore Vale, also connecting private road Richmond Terrace

KEN LIDDELL, Director Infrastructure, Newcastle City Council, 282 King Street, NEWCASTLE NSW 2300 GNB Ref: 0046 [n2018-851]

NEWCASTLE CITY COUNCIL

Roads Act 1993, Section 16

Dedication of Land as Public Road

NOTICE is hereby given that in accordance with the provisions of section 16 of the Road Act 1993, the land held by Council as described in the Schedule below is hereby dedicated as public road.

JEREMY BATH, Chief Executive Officer, Newcastle City Council, PO Box 489, Newcastle, NSW 2300.

SCHEDULE

The land comprising part of streets in the Parish of Newcastle, County of Northumberland, shown as road on DP 454 and shown highlighted on the attached plan.



[n2018-852]

NEWCASTLE CITY COUNCIL

Roads Act 1993, Section 16

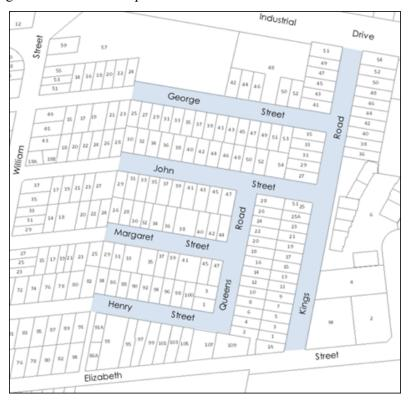
Dedication of Land as Public Road

NOTICE is hereby given that in accordance with the provisions of section 16 of the *Road Act 1993*, the land held by Council as described in the Schedule below is hereby dedicated as public road.

JEREMY BATH, Chief Executive Officer, Newcastle City Council, PO Box 489, Newcastle, NSW 2300.

SCHEDULE

The land comprising part of streets in the Parish of Newcastle, County of Northumberland, shown as road on DP 7964 and shown highlighted on the attached plan.



[n2018-853]

NEWCASTLE CITY COUNCIL

Roads Act 1993, Section 16

Dedication of Land as Public Road

NOTICE is hereby given that in accordance with the provisions of section 16 of the *Road Act 1993*, the land held by Council as described in the Schedule below is hereby dedicated as public road.

JEREMY BATH, Chief Executive Officer, Newcastle City Council, PO Box 489, Newcastle, NSW 2300.

SCHEDULE

The land comprising part of streets in the Parish of Newcastle, County of Northumberland, known as Park Road, Atkinson Street and the adjoining lane, shown highlighted on the attached plan.

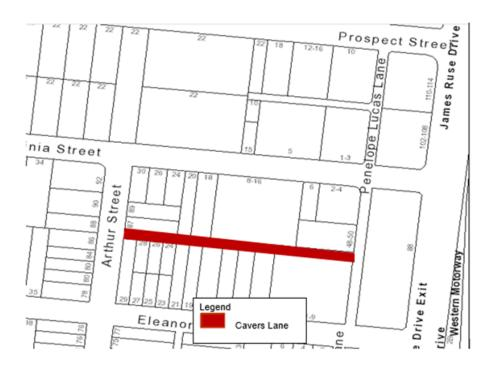


[n2018-854]

CITY OF PARRAMATTA COUNCIL NOTICE

Notice is hereby given that the Council of the City of Parramatta, in pursuance of the *Roads Act 1993*, Section 162 and the *Roads Regulation 2008*, has approved naming the following public road following notification and advertising:

Location	New Road Name
New Road between Arthur Street and Penelope Lucas Lane, PARRAMATTA, shown on the plan below	Cavers Lane



[n2018-855]

PORT STEPHENS COUNCIL

ROADS ACT 1993

Naming of Roads

Notice is hereby given that Port Stephens Council, pursuant to section 162 of the *Roads Act 1993*, has officially named the road(s) as shown hereunder:

Name	Locality
DEER LANE	Raymond Terrace
Description	
New PRIVATE ROAD within development of Lots 1 & 2 DP 1189015 generally North West off Rees James Road, Raymond Terrace	

WAYNE WALLIS, General Manager, Port Stephens Council, 116 Adelaide Street, RAYMOND TERRACE NSW 2324. Council reference PSC2017-03242

GNB Ref: 0041 [n2018-856]

PORT STEPHENS COUNCIL ROADS ACT 1993

Naming of Roads

Notice is hereby given that Port Stephens Council, pursuant to section 162 of the *Roads Act 1993*, has officially named the roads as shown hereunder:

Name	Locality
MIAMI CLOSE	Medowie
Description	
Generally North from the existing Boundary Road and within the next stage of a large subdivision of Lots 93, 94, 95 & 96 DP753194	

Name	Locality
TOPAZ DRIVE	Medowie

Description

Generally North from the existing Boundary Road and within the next stage of a large subdivision of Lots 93, 94, 95 & 96 DP753194

Name	Locality
WISTERIA WAY	Medowie
Description	

Generally North from the existing Boundary Road and within the next stage of a large subdivision of Lots 93, 94, 95 & 96 DP753194

Name	Locality
IRIS ROAD	Medowie
Description	

Generally North from the existing Boundary Road and within the next stage of a large subdivision of Lots 93, 94, 95 & 96 DP753194

Name	Locality
NEPTUNE AVENUE	Medowie
Description	

Generally North from the existing Boundary Road and within the next stage of a large subdivision of Lots 93, 94, 95 & 96 DP753194

Name	Locality
INDIGO STREET	Medowie
Description	
Generally North from the existing Boundary Road and within the next stage of a large subdivision of Lots 93, 94, 95 & 96 DP753194	

WAYNE WALLIS, General Manager, Port Stephens Council, 116 Adelaide Street, RAYMOND TERRACE NSW 2324. Council File Ref PSC2015-00294

GNB Ref: 0043 [n2018-857]

THE HILLS SHIRE COUNCIL

ROADS ACT 1993

Naming of Roads

Notice is hereby given that The Hills Shire Council, pursuant to section 162 of the *Roads Act 1993*, has officially named the road(s) as shown hereunder:

Name	Locality
GERBERA PLACE	Kellyville
Description	
Heading north from Balmoral Road ending in a cul-de-sac	

MICHAEL EDGAR, General Manager, The Hills Shire Council, 3 Columbia Court, BAULKHAM HILLS NSW 2153

GNB Ref: 0047 [n2018-858]

WOOLLAHRA MUNICIPAL COUNCIL

NOTICE

Roads Act 1993, Section 10

NOTICE is hereby given that Woollahra Municipal Council dedicates the land described in the schedule below as public road pursuant to the provisions of Section 10 of the *Roads Act 1993*.

Gary James General Manager Woollahra Municipal Council

SCHEDULE

Lot A in Deposited Plan 189194 and Lot B in Deposited Plan 189194 at Paddington in the Local Government Area of Woollahra, Parish of Alexandria and County of Cumberland and being the land comprised in Certificate of Title Folio Identifier Auto Consol 5074-226.

[n2018-859]

PRIVATE NOTICES

Other Private Notices

ANGLICAN DIOCESE OF NEWCASTLE

NOTICE

In pursuance of the provisions of the Anglican Church of Australia Trust Property Act 1917, it is hereby notified that **Mr Alan George Green** and **Mrs Katherine Anne Lindsay** have ceased to be members of the Trustees of Church Property for the Diocese of Newcastle.

It is hereby notified that Mr Wayne Russell, Mr Mark Hedges, Ms Michelle Louise Jarvie, Mr Peter Joseph Francis and Mr Garry Whitaker were, on 5 October 2017, appointed members of the Trustees of Church Property for the Diocese of Newcastle.

The Right Reverend Dr PETER DERRICK JAMES STUART was installed as the Bishop of Newcastle on 2 February 2018.

By Mr Stephen Phillips, Diocesan Chief Executive and Secretary to the Trustees of Church Property for the Diocese of Newcastle, Anglican Diocese of Newcastle, Diocesan Office, 134 King Street, Newcastle NSW 2300.

[n2018-860]