

Government Gazette

of the State of

New South Wales

Number 179 Friday, 20 December 2019

The New South Wales Government Gazette is the permanent public record of official NSW Government notices. It also contains local council, private and other notices.

From 1 January 2019, each notice in the Government Gazette has a unique identifier that appears in round brackets at the end of the notice and that can be used as a reference for that notice (for example, (n2019-14)).

The Gazette is compiled by the Parliamentary Counsel's Office and published on the NSW legislation website (www.legislation.nsw.gov.au) under the authority of the NSW Government. The website contains a permanent archive of past Gazettes.

To submit a notice for gazettal – see Gazette Information.

By AuthorityGovernment Printer

ISSN 2201-7534

GOVERNMENT NOTICES

Planning and Environment Notices

ENVIRONMENTAL PLANNING AND ASSESSMENT ACT 1979

Environmental Planning and Assessment (Local Infrastructure Contributions) Amendment Direction 2019 under the

Environmental Planning and Assessment Act 1979

I, the Minister for Planning and Public Spaces, in pursuance of section 7.17 of the *Environmental Planning and Assessment Act 1979*, give the following Direction.

Minister for Planning and Public Spaces

Dated: 11 December 2019

1 Name of Direction

This Direction is the Environmental Planning and Assessment (Local Infrastructure Contributions) Amendment Direction 2019.

2 When Direction takes effect

This Direction takes effect on the date of its publication in the Gazette.

3 Consent authorities to which Direction is given

- (1) This Direction is given to:
 - (a) local councils, and
 - (b) Sydney district planning panels and regional planning panels.
- (2) To avoid doubt, this Direction also applies to:
 - (a) any local planning panel when exercising, on behalf of a council, the functions of the council as a consent authority, and
 - (b) any other officer or employee of such a council to whom the council delegates its functions as a consent authority.

4 Amendment of Environmental Planning and Assessment (Local Infrastructure Contributions) Direction 2012

The Environmental Planning and Assessment (Local Infrastructure Contributions) Direction 2012 is amended as set out in Schedule 1.

Schedule 1 Amendments

[1] Clause 5 (1)

Insert after clause 5 (1) (d) (and re-number clause 5 (1) (e) as clause 5 (1) (f)):

(e) *residential accommodation* has the same meaning as in the standard local environmental planning instrument prescribed by the *Standard Instrument (Local Environmental Plans) Order 2006*, and

[2] Clause 5 (4), (5), (6) and (7)

Omit clause 5 (4). Insert instead:

- (4) For the purposes of this Direction, a contributions plan does not cease to be an IPART reviewed contributions plan even though it is amended, if the amendment:
 - (a) does not expand the types of residential accommodation for which a contribution may be required, or the circumstances in which a contribution may be required for residential accommodation, and
 - (b) does not expand the circumstances in which a contribution may be required for subdivision of land into residential lots, and
 - (c) does not result in an increase in the amount of the contribution that may be required to be made for development for residential accommodation or subdivision into residential lots, and
 - (d) does not expand the area to which the contributions plan applies, and
 - (e) does not alter the public amenities and public services for which contributions may be required to be made.

- (5) To avoid doubt, a contributions plan does not cease to be an IPART reviewed contributions plan only because that plan is amended by another contributions plan to specify that a complying development certificate for development of a kind to which the plan otherwise applies must be issued subject to a condition requiring the payment of a contribution.
- (6) A reference in subclause (4) and (5) to an amendment to a contributions plan includes a reference to a contributions plan that is amended by repealing the plan and re-making it with amendment.
- (7) Notes in this Direction do not form part of this Direction.

[3] Clause 9 (1)

Insert at the end of clause 9 (1) (e):

(f) Environmental Planning and Assessment (Local Infrastructure Contributions) Amendment Direction 2019.

[4] Clause 9 (2)

Omit "council". Insert instead "consent authority".

[5] Schedule 2

After item 12, insert the following (and renumber the other items appropriately):

- (13) Land within Shellharbour local government area identified in Shellharbour City Council Section 94 Contributions Plan 2016 8th Review Amendment 1 (as in force at 1 August 2019) as:
 - (a) Benefit Area 9 Tullimbar Infrastructure, or
 - (b) Precinct 9 Calderwood.

(n2019-3920)

NATIONAL PARKS AND WILDLIFE ACT 1974

NOTICE OF RESERVATION OF A REGIONAL PARK

I, the Honourable Margaret Beazley AO QC, Governor of the State of New South Wales, with the advice of the Executive Council, reserve the land described in the Schedule below as part of **Wianamatta Regional Park**, under the provisions of Section 30A(1)(d) of the *National Parks and Wildlife Act 1974*.

SIGNED and SEALED at Sydney this 18th day of December 2019.

MARGARET BEAZLEY

Governor,

By Her Excellency's Command,

MATTHEW KEAN

Minister for Energy and Environment.

GOD SAVE THE QUEEN

Schedule

Land District - Penrith LGA - Penrith

County of Cumberland, Parish of Londonderry, 433.4 hectares, being Lots 1 and 2 DP1216994.

Papers NPWS/EF16/13169

(n2019-3921)

NATIONAL PARKS AND WILDLIFE ACT 1974

NOTICE OF RESERVATION OF A NATIONAL PARK

I, the Honourable Margaret Beazley AO QC, Governor of the State of New South Wales, with the advice of the Executive Council, reserve the land described in the Schedule below as part of **Lane Cove National Park**, under the provisions of Section 30A(1)(a) of the *National Parks and Wildlife Act 1974*.

SIGNED and SEALED at Sydney this 18th day of December 2019.

MARGARET BEAZLEY

Governor,

By Her Excellency's Command,

MATTHEW KEAN

Minister for Energy and Environment.

GOD SAVE THE QUEEN

Schedule

Land District - Metropolitan LGA - Ryde

County of Cumberland, Parish of Hunters Hill, 0.6 hectares, being Lot 22 DP1003588.

Papers NPWS/EF14/7261

(n2019-3922)

ROADS ACT 1993

PROCLAMATION

I, the Honourable Margaret Beazley AO QC, Governor of the State of New South Wales, with the advice of the Executive Council, and pursuant to the powers vested in me under section 13(1) of the *Roads Act 1993*, do, on the recommendation of the Minister administering the *National Parks and Wildlife Act 1974*, by this proclamation dedicate the land described in the schedule below as a Public Road

SIGNED and SEALED at Sydney this 18th day of December 2019.

MARGARET BEAZLEY

Governor,

By Her Excellency's Command,

MATTHEW KEAN

Minister for Energy and Environment.

Land District – Wellington

LGA – Mid Western Regional

Schedule

County Bligh, Parish Yarrobil, 3320.9m² being Lots 1 & 2 in plan MISC R 00109, held by the Department of Planning, Industry and Environment, as excluded from Yarrobil Community Conservation Area Zone 1 National Park by notice in the New South Wales Government Gazette on 18 November 2011 Folios 6635, 6637 and 6656.

Papers NPWS EF17/4715

(n2019-3923)

WATER MANAGEMENT ACT 2000

Controlled Allocation Amendment Order (Various Groundwater Sources) 2019

under the

Water Management Act 2000

I, Graham Attenborough, Executive Director Programs & Services, by delegation from the Minister administering the Water Management Act 2000, in pursuance of section 65 of the *Water Management Act 2000*, make the following Order.

Dated 18/12/2019

Graham Attenborough Executive Director Programs & Services Department of Planning, Industry and Environment (by delegation)

Explanatory note

This Order is made under section 65 of the *Water Management Act 2000*. The object of this Order is to amend the *Controlled Allocation Order (Various Groundwater Sources) 2017* (as amended by the *Controlled Allocation Amendment Order (Various Groundwater Sources) 2018*), and in particular, Schedule 2 of the Order ('Terms and Conditions for the Controlled Allocation of Access Licence Process').

This Order changes the notification period (the period between the day on which a participant receives notice that their registration of interest application was successful, and the day by which that person needs to complete payment, defer payment or withdraw from the controlled allocation process) in the third registration of interest

period from 28 days to 56 days. This Order also updates references to the Department administering the order and the Minister's delegate.

1 Name of Order

This Order is the Controlled Allocation Amendment Order (Various Groundwater Sources) 2019.

2 Commencement

This Order commences on the day on which it is published in the NSW Government Gazette.

3 Amendment of Controlled Allocation Order (Various Groundwater Sources) 2017

The Controlled Allocation Order (Various Groundwater Sources) 2017 is amended as specified in Schedule 1.

SCHEDULE 1

- 1. Omit '28 days' in clauses 1.6, 4.3, 4.9 and 5.2(a) of Schedule 2 and replace with '56 days'.
- 2. Omit '28 day' in the Note to clause 2.5 of Schedule 2 and replace with '56 day'.
- 3. Omit all references to 'Department of Industry' in Schedule 2, and replace with 'Department of Planning, Industry and Environment'.
- 4. Omit all references to 'DoI Water customer' in the footnotes in Schedule 2 and replace with 'Department customer'.
- 5. Omit all references to 'DoI Water' in Schedule 2, including references in footnotes, and replace with 'the Department'.
- 6. Omit all references to 'Executive Director Water' in Schedule 2, including references in footnotes, and replace with 'Executive Director Programs & Services'.

(n2019-3924)

WORK HEALTH AND SAFETY REGULATION 2017

WORK HEALTH AND SAFETY (MINES AND PETROLEUM SITES) EXEMPTION (NOTIFICATION OF DETECTION OF ATMOSPHERIC CONCENTRATION OF CRYSTALLINE SILICA) 2019

under the Work Health and Safety Regulation 2017

I, Tony Linnane, Director Regulatory Programs, having delegated authority from the Secretary of the Department of Planning, Industry and Environment as the regulator under the *Work Health and Safety Act 2011* in relation to a mine or petroleum site, pursuant to clause 684 of the *Work Health and Safety Regulation 2017*, grant the following class exemption.

Dated this 15th day of December 2019.

Tony Linnane

Director Regulatory Programs

Resources Regulator

Department of Planning, Industry and Environment

1 Name

This Exemption is the Work Health and Safety (Mines and Petroleum Sites) Exemption (Notification of detection of atmospheric concentration of crystalline silica) 2019.

2 Commencement

This Exemption commences on 16 December 2019 and has effect until revoked.

3 Interpretation

In this Exemption:

the Regulation means the Work Health and Safety (Mines and Petroleum Sites) Regulation 2014.

Terms used in this Exemption have the same meaning as in the Work Health and Safety Act 2011, Work Health and Safety Regulation 2017, Work Health and Safety (Mines and Petroleum Sites) Act 2013 and the Regulation.

4 Exemption

This Exemption is a class exemption made by the regulator on its own initiative.

This Exemption applies to the operator of a mine or petroleum site and is subject to the conditions specified in clause 5 of this Exemption.

The operator of a mine or petroleum site is exempted from the following requirements in the Regulation:

The requirement under clause 128(1)(b) of the Regulation to take all reasonable steps to ensure that the regulator is notified in accordance with this clause after becoming aware of a high potential incident referred to in clause 128(5)(r), being the detection of an atmospheric concentration of crystalline silica that exceeds the exposure standard specified in the *Workplace Exposure Standards for Airborne Contaminants*.

5 Conditions

This Exemption is subject to the following condition:

The operator of a mine or petroleum site is required to comply with the requirements of clause 128(1)(b) as if a high potential incident was to also mean the detection of an atmospheric concentration of crystalline silica that exceeds a time weighted average (as defined in the *Workplace Exposure Standards for Airborne Contaminants*) of 0.1mg/m³.

6 Exemption does not affect other requirements

Nothing in this exemption affects any other applicable requirement imposed by law in relation to the matters this Exemption applies to.

(n2019-3925)



Resource Recovery Order under Part 9, Clause 93 of the Protection of the Environment Operations (Waste) Regulation 2014

The steel furnace slag order 2019

Introduction

This order, issued by the Environment Protection Authority (EPA) under clause 93 of the Protection of the Environment Operations (Waste) Regulation 2014 (Waste Regulation), imposes the requirements that must be met by suppliers of steel furnace slag or blended steel furnace slag to which *The steel furnace slag exemption 2019* applies. The requirements in this order apply in relation to the supply of steel furnace slag and blended steel furnace slag for application to land in line with the uses described in *The steel furnace slag exemption 2019*.

1. Waste to which this order applies

1.1. This order applies to steel furnace slag and steel furnace slag blended with other materials (blended steel furnace slag). In this order, steel furnace slag means waste formed from the reaction of molten iron, scrap steel and fluxes in a Basic Oxygen Steel (BOS) furnace during the manufacture of steel. Steel furnace slag does not include any bag house dust or air pollution control residues.

2. Persons to whom this order applies

- 2.1. The requirements in this order apply as relevant, to any person who supplies steel furnace slag or blended steel furnace slag that has been generated, processed or recovered by the person.
- 2.2. This order does not apply to the supply of steel furnace slag or blended steel furnace slag to a consumer for land application at a premises for which the consumer holds a licence under the POEO Act that authorises the carrying out of the scheduled activities on the premises under clause 39 'waste disposal (application to land)' or clause 40 'waste disposal (thermal treatment)' of Schedule 1 of the POEO Act.

3. Duration

3.1. This order commences on 16 December 2019 and is valid until revoked by the EPA by notice published in the Government Gazette.

4. Revocation

4.1. The steel furnace slag order 2017 which commenced on 21 July 2017 is revoked from 16 December 2019.

5. Generator requirements

The EPA imposes the following requirements on any generator who supplies steel furnace slag.

Sampling requirements

- 5.1. On or before supplying steel furnace slag, the generator must:
 - 5.1.1. Prepare a written sampling plan which includes a description of sample preparation and storage procedures for the steel furnace slag.
 - 5.1.2. Undertake sampling and testing of the steel furnace slag as required under clauses 5.2 and 5.3 below. The sampling must be carried out in accordance with the written sampling plan and Australian Standard 1141.3.1-2012 Methods for sampling and testing aggregates Sampling Aggregates (or equivalent).
- 5.2. Where the steel furnace slag is generated as part of a continuous process, the generator must undertake the following sampling:
 - 5.2.1. Characterisation of the steel furnace slag by collecting 20 composite samples of the waste and testing each sample for the chemicals and other attributes listed in Column 1 of Table 1. Each composite sample must be taken from a batch, truckload or stockpile that has not been previously sampled for the purposes of characterisation. Characterisation must be conducted for steel furnace slag generated processed during 2-year period and each following commencement of the continuous process; and
 - 5.2.2. Routine sampling of the steel furnace slag by collecting either 5 composite samples from every 10,000 tonnes (or part thereof) processed or 5 composite samples every 6 months (whichever is the lesser); and testing each sample for the chemicals and other attributes listed in Column 1 of Table 1 other than those listed as 'not required' in Column 3. Each composite sample must be taken from a batch, truckload or stockpile that has not been previously sampled for the purposes of routine sampling. However, if characterisation sampling occurs at the same frequency as routine sampling, any sample collected and tested for the purposes of characterisation under clause 5.2.1 may be treated as a sample collected and tested for the purposes of routine sampling under clause 5.2.2.
- 5.3. Where the steel furnace slag is not generated as part of a continuous process, the generator must undertake one-off sampling of a batch, truckload or stockpile of the steel furnace slag, by collecting 10 composite samples from every 4,000 tonnes (or part thereof) generated and testing each sample for the chemicals and other attributes listed in Column 1 of Table 1.

Chemical and other material requirements

- 5.4. The generator must not supply steel furnace slag to any person if, in relation to any of the chemical and other attributes of the steel furnace slag:
 - 5.4.1. The concentration or other value of that attribute of any sample collected and tested as part of the characterisation or the routine or one-off sampling of the steel furnace slag exceeds the absolute maximum concentration or other value listed in Column 4 of Table 1, or
 - 5.4.2. The average concentration or other value of that attribute from the characterisation or one-off sampling of the steel furnace slag (based on the arithmetic mean) exceeds the maximum average concentration or other value listed in Column 2 of Table 1, or

2 <u>www.epa.nsw.gov.au</u>

- 5.4.3. The average concentration or other value of that attribute from the routine sampling of the steel furnace slag (based on the arithmetic mean) exceeds the maximum average concentration or other value listed in Column 3 of Table 1.
- 5.5. The absolute maximum concentration or other value of that attribute in steel furnace slag supplied under this order must not exceed the absolute maximum concentration or other value listed in Column 4 of Table 1.

Table 1

Column 1	Column 2	Column 3	Column 4
Chemicals and other attributes	Maximum average concentration for characterisation (mg/kg 'dry weight' unless otherwise specified)	Maximum average concentration for routine testing (mg/kg 'dry weight' unless otherwise specified)	Absolute maximum concentration (mg/kg 'dry weight' unless otherwise specified)
1. Mercury	0.5	Not Required	1
2. Cadmium	0.5	0.5	1
3. Lead	10	10	20
4. Arsenic	10	Not Required	20
5. Beryllium	10	Not Required	20
6. Chromium (total)	3000	Not Required	5000
7. Copper	100	Not Required	200
8. Molybdenum	35	35	70
9. Nickel	50	50	100
10. Selenium	2	Not Required	5
11. Zinc	500	500	1500
12. Leachable concentration (TCLP) of Zinc	0.5 mg/L	0.5 mg/L	1.5 mg/L
13. Leachable concentration (TCLP) of Chromium	0.1 mg/L	0.1 mg/L	0.2 mg/L
14. Leachable concentration (TCLP) of Molybdenum	0.05 mg/L	0.05 mg/L	0.1 mg/L
15. pH ¹	7.5 to 12.5	Not Required	7.0 to 13.0

¹The ranges given for pH are for the minimum and maximum acceptable pH values in the steel furnace slag.

Test methods

- 5.6. The generator must ensure that any testing of samples required by this order is undertaken by analytical laboratories accredited by the National Association of Testing Authorities (NATA), or equivalent.
- 5.7. The generator must ensure that the chemicals and other attributes (listed in Column 1 of Table 1) in the steel furnace slag supplied are tested in accordance with the test methods specified below or other equivalent analytical methods. Where an equivalent analytical method is used, the detection limit must be equal to or less than that nominated for the given

method below.

- 5.7.1. Test method for measuring the mercury concentration:
 - 5.7.1.1. Analysis using USEPA SW-846 Method 7471B Mercury in solid or semisolid waste (manual cold vapour technique), or an equivalent analytical method with a detection limit < 20% of the stated maximum average concentration in Table 1, Column 2 (i.e. < 0.1 mg/kg dry weight).
 - 5.7.1.2. Report as mg/kg dry weight.
- 5.7.2. Test methods for measuring chemicals 2 11:
 - 5.7.2.1. Sample preparation by digesting using USEPA SW-846 Method 3051A Microwave assisted acid digestion of sediments, sludges, soils, and oils.
 - 5.7.2.2. Analysis using USEPA SW-846 Method 6010C Inductively coupled plasma atomic emission spectrometry, or an equivalent analytical method with a detection limit < 10% of stated maximum average concentration in Table 1, Column 2 (i.e. 1 mg/kg dry weight for lead).
 - 5.7.2.3. Report as mg/kg dry weight.
- 5.7.3. Test method for measuring attributes 12 13:
 - 5.7.3.1. USEPA SW-846 Method 1311 Toxicity characteristic leaching procedure (or an equivalent analytical method).
 - 5.7.3.2. Report as mg/L.
- 5.7.4. Test methods for measuring pH:
 - 5.7.4.1. Sample preparation by mixing 1 part steel furnace slag with 5 parts distilled water.
 - 5.7.4.2. Analysis using Method 103 (pH) in Schedule B (3): Guideline on Laboratory Analysis of Potentially Contaminated Soils, National Environment Protection (Assessment of Site Contamination) Measure 1999 (or an equivalent analytical method).
 - 5.7.4.3. Report as pH.

Notification

- 5.8. On or before each transaction, the generator must provide the following to each person to whom the generator supplies the steel furnace slag:
 - a written statement of compliance certifying that all the requirements set out in this order have been met;
 - a copy of the steel furnace slag exemption, or a link to the EPA website where the steel furnace slag exemption can be found; and
 - a copy of the steel furnace slag order, or a link to the EPA website where the steel furnace slag order can be found.

Record keeping and reporting

- 5.9. The generator must keep a written record of the following for a period of six vears:
 - the sampling plan required to be prepared under clause 5.1.1;
 - all characterisation, routine and/or one-off sampling results in relation to the steel furnace slag supplied;

4 <u>www.epa.nsw.gov.au</u>

- the quantity of any steel furnace slag supplied; and
- the name and address of each person to whom the generator supplied the steel furnace slag.
- 5.10. The generator must provide, on request, the most recent characterisation and sampling (whether routine or one-off or both) results for steel furnace slag supplied to any processor or consumer of the steel furnace slag.
- 5.11. The generator must notify the EPA within seven days of becoming aware that it has not complied with any requirement in clause 5.1 to 5.7.

6. Processor requirements

The EPA imposes the following requirements on any processor who supplies blended steel furnace slag.

- 6.1. The processor may only blend steel furnace slag with materials that are the subject of Resource Recovery Exemptions and Resource Recovery Orders if that material complies with all of the chemical and other material requirements under its Resource Recovery Order, and is able to be applied to land under its Resource Recovery Exemption for the same purpose(s) described in clause 6.1.1 and 6.1.2:
 - 6.1.1. in cementitious mixes, such as concrete, and
 - 6.1.2. in non-cementitious mixes, such as an engineered fill in earthworks, or for roadmaking activities as follows:
 - (a) sealing aggregate,
 - (b) asphalt aggregate,
 - (c) road pavement, base and sub-base structures,
 - (d) engineered fill,
 - (e) subsoil drains, and
 - (f) filter aggregate.

Notification

- 6.2. On or before each transaction, a processor must provide the following to each person to whom the processor supplies the blended steel furnace slag:
 - a written statement of compliance certifying that all the requirements set out in this order have been met;
 - a copy of the steel furnace slag exemption, or a link to the EPA website where the steel furnace slag exemption can be found; and
 - a copy of the steel furnace slag order, or a link to the EPA website where the steel furnace slag order can be found.

Record keeping and reporting

- 6.3. The processor must keep a written record of the following for a period of six vears:
 - the quantity of any steel furnace slag received from the generator and the generator's name and address. This doesn't have to be met by nonprocessing suppliers;
 - the quantity of any blended steel furnace slag supplied; and
 - the name and address of each person to whom the processor supplied the blended steel furnace slag.
- 6.4. The processor must provide, on request, the most recent characterisation

5

5730

and sampling (whether routine or one-off or both) results for steel furnace slag supplied to any consumer of the blended steel furnace slag.

7. Definitions

In this order:

application or apply to land means applying to land by:

- spraying, spreading or depositing on the land;
- ploughing, injecting or mixing into the land; or
- filling, raising, reclaiming or contouring the land.

cementitious mixes mean either steel furnace slag or blended steel furnace slag which has been mixed with general purpose cement, lime and other activators for use in bound applications, where the materials must be chemically bound together.

composite sample means a sample that combines five discrete sub-samples of equal size into a single sample for the purpose of analysis.

consumer means a person who applies, or intends to apply, steel furnace slag or blended steel furnace slag to land.

continuous process means a process that produces steel furnace slag on an ongoing basis.

generator means a person who generates steel furnace slag for supply to a processor or consumer.

non-cementitious mixes mean either steel furnace slag or blended steel furnace slag that is not mixed with general purpose cement, lime and other activators or used in bound applications.

non-processing supplier means a person who supplies, causes, or permits the supply of cementitious mixes to a consumer and who does not undertake any processing of steel furnace slag.

processor means a person who processes, mixes, blends, or otherwise incorporates steel furnace slag into blended steel surface slag for supply to a consumer.

transaction means:

- in the case of a one-off supply, the supply of a batch, truckload or stockpile of steel furnace slag or blended steel furnace slag that is not repeated, or
- in the case where the supplier has an arrangement with the recipient for more than one supply of steel furnace slag or blended steel furnace slag, the first supply of steel furnace slag or blended steel furnace slag as required under the arrangement.

Director Resource Recovery Policy Environment Protection Authority (by delegation)

5731

Notes

The EPA may amend or revoke this order at any time. It is the responsibility of each generator and processor to ensure it complies with all relevant requirements of the most current order. The current version of this order will be available on www.epa.nsw.gov.au

In gazetting or otherwise issuing this order, the EPA is not in any way endorsing the supply or use of this substance or guaranteeing that the substance will confer benefit.

The conditions set out in this order are designed to minimise the risk of potential harm to the environment, human health or agriculture, although neither this order nor the accompanying exemption guarantee that the environment, human health or agriculture will not be harmed.

Any person or entity which supplies steel furnace slag or blended steel furnace slag should assess whether the material is fit for the purpose the material is proposed to be used for, and whether this use may cause harm. The supplier may need to seek expert engineering or technical advice.

Regardless of any exemption or order provided by the EPA, the person who causes or permits the application of the substance to land must ensure that the action is lawful and consistent with any other legislative requirements including, if applicable, any development consent(s) for managing operations on the site(s).

The supply of steel furnace slag or blended steel furnace slag remains subject to other relevant environmental regulations in the POEO Act and Waste Regulation. For example, a person who pollutes land (s. 142A) or water (s. 120), or causes air pollution through the emission of odours (s. 126), or does not meet the special requirements for asbestos waste (Part 7 of the Waste Regulation), regardless of this order, is guilty of an offence and subject to prosecution.

This order does not alter the requirements of any other relevant legislation that must be met in supplying this material, including for example, the need to prepare a Safety Data Sheet. Failure to comply with the conditions of this order constitutes an offence under clause 93 of the Waste Regulation.

(n2019-3926)

NSW Government Gazette No 179 of 20 December 2019



Resource Recovery Exemption under Part 9, Clauses 91 and 92 of the Protection of the Environment Operations (Waste) Regulation 2014

The steel furnace slag exemption 2019

Introduction

This exemption:

- is issued by the Environment Protection Authority (EPA) under clauses 91 and 92 of the Protection of the Environment Operations (Waste) Regulation 2014 (Waste Regulation); and
- exempts a consumer of steel furnace slag or blended steel furnace slag from certain requirements under the *Protection of the Environment Operations Act 1997* (POEO Act) and Waste Regulation in relation to the application of that waste to land, provided the consumer complies with the conditions of this exemption.

This exemption should be read in conjunction with The steel furnace slag order 2019.

Waste to which this exemption applies

- 1.1. This exemption applies to steel furnace slag and steel furnace slag blended with other materials (blended steel furnace slag) that is, or is intended to be, applied to land:
 - 1.1.1. in cementitious mixes, such as concrete, and
 - 1.1.2. in a non-cementitious mix, such as engineered fill in earthworks, or for roadmaking activities as follows:
 - (a) sealing aggregate,
 - (b) asphalt aggregate,
 - (c) road pavement, base and sub-base structures,
 - (d) engineered fill,
 - (e) subsoil drains, and
 - (f) filter aggregate.
- 1.2. Steel furnace slag means waste formed from the reaction of molten iron, scrap steel and fluxes in a Basic Oxygen Steel (BOS) furnace during the manufacture of steel. Steel furnace slag does not include any bag house dust or air pollution control residues.

2. Persons to whom this exemption applies

2.1. This exemption applies to any person who applies, or intends to apply, steel furnace slag or blended steel furnace slag to land as set out in 1.1.

3. Duration

3.1. This exemption commences on 16 December 2019 and is valid until revoked by the EPA by notice published in the Government Gazette.

4. Premises to which this exemption applies

4.1 This exemption applies to the premises at which the consumer's actual or intended application of steel furnace slag or blended steel furnace slag is carried out.

5. Revocation

5.1. The steel furnace slag exemption 2017 which commenced on 21 July 2017 is revoked from 16 December 2019.

6. Exemption

- 6.1. Subject to the conditions of this exemption, the EPA exempts each consumer from the following provisions of the POEO Act and the Waste Regulation in relation to the consumer's actual or intended application of steel furnace slag or blended steel furnace slag to land as an engineering material at the premises:
 - section 48 of the POEO Act in respect of the scheduled activities described in clauses 39 and 42 of Schedule 1 of the POEO Act:
 - Part 4 of the Waste Regulation;
 - section 88 of the POEO Act; and
 - clause 109 and 110 of the Waste Regulation.
- 6.2. The exemption does not apply in circumstances where steel furnace slag or blended steel furnace slag is received for land application at a premises for which the consumer holds a licence under the POEO Act that authorises the carrying out of the scheduled activities on the premises under clause 39 'waste disposal (application to land)' or clause 40 'waste disposal (thermal treatment)' of Schedule 1 of the POEO Act.

7. Conditions of exemption

The exemption is subject to the following conditions:

- 7.1. At the time the steel furnace slag or blended steel furnace slag is received at the premises, the material must meet all chemical and other material requirements for steel furnace slag or blended steel furnace slag which are required on or before the supply of steel furnace slag or blended steel furnace under *The steel furnace slag order 2019*.
- 7.2. The steel furnace slag or blended steel furnace slag can only be applied to land:
 - 7.2.1. in cementitious mixes, such as concrete, and
 - 7.2.2. in a non-cementitious mix, such as engineered fill in earthworks, or for roadmaking activities as follows:
 - (a) sealing aggregate,
 - (b) asphalt aggregate,
 - (c) road pavement, base and sub-base structures,
 - (d) engineered fill,
 - (e) subsoil drains, and
 - (f) filter aggregate.

- 7.3. In cementitious mixes, the consumer can only apply blended steel furnace slag to land where it complies with a relevant specification or Australian Standard, or supply agreement.
- 7.4. In non-cementitious mixes, the consumer can only apply steel furnace slag to land where such application:
 - 7.4.1. complies with the relevant specification or Australian Standard, or
 - 7.4.2. complies with a supply agreement, or
 - 7.4.3. complies with a development consent that specifically considers the use of steel furnace slag or blended steel furnace slag, and
 - 7.4.4. is not applied in or beneath water, including groundwater.
- 7.5. The consumer must keep a written record of the following for a period of six years:
 - the quantity of any steel furnace slag and blended steel furnace slag received; and
 - the name and address of the supplier of any steel furnace slag and blended steel furnace slag received.
- 7.6. The consumer must make any records required to be kept under this exemption available to authorised officers of the EPA on request.
- 7.7. The consumer must apply steel furnace slag or blended steel furnace slag to land within a reasonable period of time after receipt.

8. Definitions

In this exemption:

application to land means applying to land by:

- · spraying, spreading or depositing on the land;
- ploughing, injecting or mixing into the land; or
- filling, raising, reclaiming or contouring the land.

cementitious mixes mean either steel furnace slag or blended steel furnace slag which has been mixed with general purpose cement, lime and other activators for use in bound applications, where the materials must be chemically bound together.

consumer means a person who applies, or intends to apply, steel furnace slag or blended steel furnace slag to land.

non-cementitious mixes mean either steel furnace slag or blended steel furnace slag that is not mixed with general purpose cement, lime and other activators or used in bound applications.

Director Resource Recovery Policy Environment Protection Authority (by delegation)

www.epa.nsw.gov.au

3

Notes

The EPA may amend or revoke this exemption at any time. It is the responsibility of the consumer to ensure they comply with all relevant requirements of the most current exemption. The current version of this exemption will be available on www.epa.nsw.gov.au

In gazetting this exemption, the EPA is not in any way endorsing the use of this substance or guaranteeing that the substance will confer benefit.

The conditions set out in this exemption are designed to minimise the risk of potential harm to the environment, human health or agriculture, although neither this exemption nor the accompanying order guarantee that the environment, human health or agriculture will not be harmed.

The consumer should assess whether or not the steel furnace slag or blended steel furnace slag is fit for the purpose the material is proposed to be used for, and whether this use will cause harm. The consumer may need to seek expert engineering or technical advice.

Regardless of any exemption provided by the EPA, the person who causes or permits the application of the substance to land must ensure that the action is lawful and consistent with any other legislative requirements including, if applicable, any development consent(s) for managing operations on the site.

The receipt of steel furnace slag or blended steel furnace slag remains subject to other relevant environmental regulations in the POEO Act and Waste Regulation. For example, a person who pollutes land (s. 142A) or water (s. 120), or causes air pollution through the emission of odours (s. 126), or does not meet the special requirements for asbestos waste (Part 7 of the Waste Regulation), regardless of having an exemption, is guilty of an offence and subject to prosecution.

This exemption does not alter the requirements of any other relevant legislation that must be met in utilising this material, including for example, the need to prepare a Safety Data Sheet (SDS).

Failure to comply with the conditions of this exemption constitutes an offence under clause 91 of the Waste Regulation.

(n2019-3927)

Roads and Maritime Notices

MARINE SAFETY ACT 1998

MARINE NOTICE

Section 12(2)

REGULATION OF VESSELS – EXCLUSION ZONE

Location

Manning River, Harrington

Duration

8:30pm to 9:30pm – Wednesday, 1 January 2020

Detail

A fireworks display will be conducted over navigable waters of the Manning River. Fireworks will be launched from the Harrington Training Wall. The area directly around this firing position may be dangerous and hazardous during the display.

An **EXCLUSION ZONE** is specified during the event at the location specified above, which will be indicated by the presence of a control vessel stationed on the boundary.

Unauthorised vessels and persons are strictly prohibited from entering the exclusion zone.

Penalties may apply (section 12(5) – Marine Safety Act 1998

For full details visit the Roads and Maritime Services website – www.rms.nsw.gov.au/maritime

Marine Notice: NH20005 Date: 11 December 2019

Rod McDonagh

Manager Operations North

Delegate

(n2019-3928)

MARINE SAFETY ACT 1998

MARINE NOTICE

Section 12(2)

REGULATION OF VESSELS – EXCLUSION ZONE

Location

Brighton Le Sands Beach, Botany Bay – an area forming a square extending from the shore between Bruce Street and Kings Lane out for approximately 500 metres into the bay.

Duration

12:00pm (midday) to 10:00pm – Tuesday, 31 December 2019.

Detail

A fireworks display will be conducted over the navigable waters of Botany Bay at the location specified above. Fireworks will be launched from firing barge located approx. 300 metres offshore from the Novotel Hotel located on Brighton Le Sands Beach. The area directly around the firing position may be dangerous and hazardous during the display.

An **EXCLUSION ZONE** is specified during the event at the location specified above, and will be marked by the presence of lit markers and patrolled by patrol and NSW Police vessels.

Unauthorised vessels and persons are strictly prohibited from entering the exclusion zone.

Penalties may apply (section 12(5) – Marine Safety Act 1998)

For full details visit the Maritime website – www.rms.nsw.gov.au/maritime

Marine Notice: SY1988 Date: 12 December 2019 Andy Robertson Manager Operations Botany Bay/Port Hacking

(n2019-3929)

MARINE SAFETY ACT 1998

MARINE NOTICE

Section 12(2)

REGULATION OF VESSELS – EXCLUSION ZONE AND SPECIAL RESTRICTIONS

Location

Kiama Harbour, Tasman Sea – adjacent to the Kiama Breakwall on the northern side of the Kiama Boat Harbour.

Duration

8:30pm to 10:30pm – Tuesday, 31 December 2019.

Detail

A fireworks display will be conducted over navigable waters of Kiama Harbour and the adjacent waters of the Tasman Sea. The display will be staged from land at the above location. The area directly around this location may be dangerous and hazardous while the fireworks display is occurring.

An **EXCLUSION ZONE** is specified during the event extending for a radius of 200 metres around the display. The zone will be indicated by the presence of control vessels stationed on the perimeter.

Unauthorised vessels and persons are strictly prohibited from entering the exclusion zone.

Special Restrictions

Pursuant to section 12(3) of the *Marine Safety Act 1998*, for the duration of the event, special restrictions are imposed on all lawfully moored vessels within the exclusion zone whilst it is in force. Vessels moored within the area must remain at their position and MUST NOT be operated during the event.

Penalties may apply (section 12(5) - Marine Safety Act 1998)

For full details visit the Roads and Maritime Services website – www.rms.nsw.gov.au/maritime

Marine Notice: SO1957 Date: 12 December 2019

Deon Voyer Manager Operations South

Delegate Delegate

(n2019-3930)

MARINE SAFETY ACT 1998

MARINE NOTICE

Section 12(2)

REGULATION OF VESSELS – EXCLUSION ZONE

Location

Hunter River, Stockton – adjacent to Griffith Park.

Duration

8:30pm to 9:30pm – Tuesday, 31 December 2019

Detail

A fireworks display will be conducted over the navigable waters of the Hunter River at the location specified above. Fireworks will be launched from a firing site at the above location. The area directly around this firing position may be dangerous and hazardous while fireworks are being launched.

An **EXCLUSION ZONE** is specified during the event, which will be indicated by the presence of control vessels stationed on the boundary.

Unauthorised vessels and persons are strictly prohibited from entering the exclusion zone.

Penalties may apply (Section 12(5) – Marine Safety Act 1998)

For full details visit the Maritime website – www.rms.nsw.gov.au/maritime

Marine Notice NH19142

Date: 12 December 2019

Lynda Hourigan

A/Manager Operations Hunter

Delegate

(n2019-3931)

MARINE SAFETY ACT 1998

MARINE NOTICE

Section 12(2)

REGULATION OF VESSELS - EXCLUSION ZONE

Location

Toronto, Lake Macquarie – adjacent to the Royal Motor Yacht Club.

Duration

8.30pm to 9.30pm – Tuesday, 31 December 2019

Detail

A fireworks display will be conducted over the navigable waters of Lake Macquarie at the location specified above. Fireworks will be launched from a moored firing barge at the above location. The area directly around this firing position may be dangerous and hazardous to other waterway users while fireworks are being launched.

An **EXCLUSION ZONE** is specified during the event, extending 150 metres around the moored barge. This zone will be indicated by the presence of control vessels which will be stationed on the boundary.

Unauthorised vessels and persons are strictly prohibited from entering the exclusion zone.

Penalties may apply (Section 12(5) – Marine Safety Act 1998)

For full details visit the Roads and Maritime Services website - www.rms.nsw.gov.au/maritime

Marine Notice NH19143

Date: 12 December 2019

Lynda Hourigan A/Manager Operations Hunter Delegate

(n2019-3932)

MARINE SAFETY ACT 1998

MARINE NOTICE

Section 12(2)

REGULATION OF VESSELS - EXCLUSION ZONE

Location

Nelson Bay, Port Stephens - between Fly Point and Nelson Bay Harbour Breakwall

Duration

7:00pm to 10:00pm - Tuesday, 31 December 2019

Detail

A fireworks display will be conducted over the navigable waters of Nelson Bay at the location specified above. Fireworks will be launched from a moored firing barge at the above location. The area directly around this firing position may be dangerous and hazardous to other waterway users while fireworks are being launched.

An **EXCLUSION ZONE** is specified during the event, extending 250 metres around the moored barge. This zone will be indicated by the presence of control vessels which will be stationed on the boundary.

Unauthorised vessels and persons are strictly prohibited from entering the exclusion zone.

Penalties may apply (Section 12(5) – Marine Safety Act 1998)

For full details visit the Maritime website – www.rms.nsw.gov.au/maritime

Marine Notice NH19141 Date: 12 December 2019

Lynda Hourigan

A/Manager Operations Hunter

Delegate

(n2019-3933)

MARINE SAFETY ACT 1998

MARINE NOTICE

Section 12(2)

REGULATION OF VESSELS – EXCLUSION ZONE

Location

Manning River, Taree – positioned East of Martin Bridge adjacent to Queen Elizabeth Park.

Duration

6.00pm to 10.00pm – Tuesday, 31 December 2019.

Detail

A fireworks display will be conducted over navigable waters of the Manning River as specified above. Fireworks will be launched from a moored barge at the above location. The area directly around the firing position may be dangerous and hazardous during the display.

An **EXCLUSION ZONE** is specified during the event at the location specified above, which will be indicated by the presence of a control vessels stationed on the boundary.

Unauthorised vessels and persons are strictly prohibited from entering the exclusion zone which will be patrolled by the control vessel.

Penalties may apply (section 12(5) – Marine Safety Act 1998)

For full details visit the Roads and Maritime Services website - www.rms.nsw.gov.au/maritime

Marine Notice: NH19105 Date: 5 December 2019

Mike Baldwin

Manager Operations Hunter

Delegate

(n2019-3934)

MARINE SAFETY ACT 1998

MARINE NOTICE

Section 12(2)

REGULATION OF VESSELS - EXCLUSION ZONE

Location

Clarence River, Yamba - adjacent to Whiting and Main Beach

Duration

• 10:00am to 1:00pm - Sunday, 5 January 2020

Detail

A swim event will be conducted on the navigable waters of the Clarence River at the location specified above.

An **EXCLUSION ZONE** is specified during the event, which will be marked by buoys and patrolled by control vessels.

Unauthorised vessels and persons are prohibited from entering the exclusion zone.

Penalties may apply (section 12(5) - Marine Safety Act 1998)

For full details visit the Roads and Maritime Services website - www.rms.nsw.gov.au/maritime

Marine Notice: NH20004 Date: 9 December 2019

Rod McDonagh

Manager Operations North

Delegate

(n2019-3935)

MARINE SAFETY ACT 1998

MARINE NOTICE

Section 12(2)

REGULATION OF VESSELS - EXCLUSION ZONE

Location

Hawkesbury River, Wisemans Ferry – area opposite Carinya Ski Park

Duration

8:30 pm - 9:40 pm

then

11:30 pm - 00:30 am

Tuesday 31 December 2019 - Wednesday 1 January 2020

Detail

Fireworks displays will be conducted over the navigable waters of the Hawkesbury River at the location specified above. Fireworks will be launched from an anchored barge at the above location. The area directly around this firing position may be dangerous and hazardous while fireworks are being launched.

An EXCLUSION ZONE is specified during the event, which will extend for 125 metres around the firing barge. The zone will be marked by buoys and monitored by control vessels.

Unauthorised vessels and persons are strictly prohibited from entering the exclusion zone.

Penalties may apply (section 12(5) – Marine Safety Act 1998)

For full details visit the Roads and Maritime Services website - www.rms.nsw.gov.au/maritime

Marine Notice: SY2003 Date: 16 December 2019

Nick Dinham **Manager Operations**

Delegate

(n2019-3936)

MARINE SAFETY ACT 1998

MARINE NOTICE

Section 12(2)

REGULATION OF VESSELS -EXCLUSION ZONE AND RESTRICTIONS

Location

Sydney Harbour – from Cockatoo Island to Steele Point, Vaucluse, comprising all navigable waters bounded by imaginary lines drawn between:

- Greenwich Point to Clarkes Point (the entrance to Lane Cove River); and
- Clarkes Point, through Cockatoo Island to White Horse Point; and
- Bradleys Head Light to Steele Point.

Duration

From 8:00am 31 December 2019 to 2:00am 1 January 2020

Detail and Special Restrictions

The annual New Years' Eve Fireworks and Harbour of Light Parade – a Special Event on the waters of Sydney Harbour conducted by the City of Sydney – will be taking place between the above times. Due to the potential to affect the safety of navigation, **Transport for NSW** will establish a **Regulated Area** with declared special restrictions (including 'No Anchoring' and Exclusion Zones) at the location described above.

Pursuant to section 12(3) of the Marine Safety Act 1998, those special restrictions are as follows:

- (a) From **8:00am** (31 Dec 2019) to **2:00am** (1 Jan 2020), anchoring of vessels in the areas which will become the Exclusion Zone later in the evening (see below) is prohibited, and vessel operators who fail to leave the "No Anchoring Zone" when directed may be guilty of an offence;
- (b) From **8:00am** (31 Dec 2019) to **1:00am** (1 Jan 2020) Beulah Street and Jeffrey Street Wharves, Kirribilli will be closed to all vessels;
- (c) From 10:00am (31 Dec 2019) to 1:00am (1 Jan 2020) McMahons Point ferry wharf will be closed to all vessels:
- (d) From **3:00pm** (31 Dec 2019) to **2:00am** (1 Jan 2020), a maximum speed limit of **6 knots** is declared in the Area (unless otherwise authorised by **Transport for NSW** or Police);
- (e) From **8:00pm** (31 Dec 2019) to **2:00am** (1 Jan 2020), additional "No Anchoring Zones" are declared in the channels, between:
 - Clarkes Point and Cockatoo Island
 - Balmain East and Goat Island
 - Balls Head and the Snails Bay dolphins
 - Garden Island and Fort Denison; and
 - off Bradleys Head.

The 'No Anchoring Zones' near Balls Head, Garden Island, and Bradleys Head will be marked by yellow 'no anchoring' buoys with quick flashing yellow lights.

Exclusion Zone

To safeguard the display and fireworks vessels, a strict **Exclusion Zone** will be established inside the Regulated Area between **8:00pm** (31 Dec 2019) and **12:45am** (1 Jan 2020) which will be marked by a perimeter of yellow lit buoys.

NO UNAUTHORISED VESSELS OR PERSONS are to enter the Exclusion Zone under any circumstances, which will be patrolled by Police, **Maritime** and other official control vessels. The times stipulated above may be extended without notice by **Transport for NSW** in the interests of public safety.

Offence provision

Any vessel operator

- contravening the Special Restrictions detailed above; or
- entering the Exclusion Zone; or
- contravening the "No Anchoring Zone" rules detailed above

is liable to sanction for an offence (Marine Safety Act 1998, s.12(5) – Maximum Penalty \$1,100.00)

Maps and Charts Affected

RMS Boating Map – 9D and 9G

RAN Hydrographic Chart AUS 200, AUS 201 AUS 202

For full details visit the Roads and Maritime Services website – www.rms.nsw.gov.au/maritime

Marine Notice SE1807

Date: 16 December 2019

Drew Jones Senior Special Aquatics Events Officer Delegate

(n2019-3937)

MARINE SAFETY ACT 1998

MARINE NOTICE

Section 12(2)

REGULATION OF VESSELS – EXCLUSION ZONE AND SPECIAL RESTRICTIONS

Location

Sydney Harbour – Garden Island to Sydney Heads as follows:

All navigable waters bounded by imaginary lines drawn between:

- Garden Island Port Hand Beacon and Bradley's Head Light
- the most northerly point of Middle Head, and Cannae Point Flagstaff,
- North Head starboard hand beacon and Macquarie Light

Duration

Thursday 26 December 2019, from 11:30am to 2:20pm

Detail and Special Restrictions

A special event will take place on Sydney Harbour at the above location, being the Rolex Sydney to Hobart Yacht Race 2019. Due to the potential to affect the safety of navigation, a Regulated Area with declared special restrictions will be established at the location specified above.

Pursuant to section 12(3) of the Marine Safety Act 1998, those restrictions are as follows:

- No sail vessel other than official competing yachts may have sails hoisted between 12:00pm and 2:00pm;
- The Regulated Area is declared a strict 6 knot speed limit zone and a "no wash" zone for the duration;
- Vessels intending to accompany or follow the racing fleet outside the heads are required to follow strict navigation channels leaving the Harbour in the vicinity of South Head and re-entering via North Head, then using the Western Channel while keeping to the starboard side of the channel.
- Vessels intending to observe the event without leaving the Harbour are required to position their
 vessels on, and remain on, the western side of the Harbour or south of Vaucluse Point on the eastern
 side of the Regulated Area.

Exclusion Zone

In addition, an Exclusion Zone will be established within the Regulated Area between 12:00pm and 2:20pm, which will be marked by a perimeter of yellow buoys.

NO UNAUTHORISED VESSELS are to enter the Exclusion Zone, which will be patrolled by Transport for NSW (Maritime) patrol vessels, Water Police, and other official control vessels.

No Anchoring or Passive Craft Zone

Pursuant to section 12(3) of the *Marine Safety Act 1998*, a "No Anchoring or Passive Craft Zone" will also be established within the Regulated Area approximately 100m around the Exclusion Zone generally, extending to 200m from the Exclusion Zone in the Watsons Bay/Vaucluse Bay area, and extending to the whole of the area between the Exclusion Zone and North Head.

(See map on pages 14 and 15 of Sydney's Summer Aquatic Events Guide at http://www.rms.nsw.gov.au/about/news-events/sydneys-summer-aquatic-events/index.html)

NO VESSELS are permitted to anchor in this area under any circumstances and, due to the safety risk posed by the event and by spectator vessel traffic, NO NON-POWERED PASSIVE CRAFT (e.g. canoes, kayaks, surf boats, surf skis, rowing craft) are permitted in this area at any time. Penalties apply (see below).

Offence provision

Any vessel operator

- contravening the Special Restrictions detailed above; or
- entering the Exclusion Zone; or
- contravening the "No Anchoring or Passive Craft Zone" rules detailed above

is liable to sanction for an offence (Marine Safety Act 1998, s.12(5) – Maximum Penalty \$1,100.00)

Penalties may apply.

Maps and Charts Affected

RMS Boating Map – 9D

RAN Hydrographic Chart AUS 200

For full details visit the Roads and Maritime Services website - www.rms.nsw.gov.au/maritime

Marine Notice SE1908

Date: 16 December 2019

Drew Jones

Senior Special Aquatic Events Officer

Delegate

(n2019-3938)

MARINE SAFETY ACT 1998

MARINE NOTICE

Section 12(2)

REGULATION OF VESSELS - EXCLUSION ZONE

Location

Wallis Lake, Charlotte Bay

Duration

8:30pm to 9:30pm – Tuesday, 31 December 2019

Detail

A fireworks display will be conducted over the navigable waters of Wallis Lake at the location specified above. Fireworks will be launched from a pontoon anchored offshore from the Pacific Palms Recreational Club. The area directly around this firing position may be dangerous and hazardous while fireworks are being launched.

An **EXCLUSION ZONE** is specified during the event, which will extend for 150 metres around the firing barge. The zone will be marked by navigation markers. There will also be support vessels present to manage the event.

Unauthorised vessels and persons are strictly prohibited from entering the exclusion zone.

Penalties may apply (section 12 (5) – Marine Safety Act 1998)

For full details visit the Roads and Maritime Services website - www.rms.nsw.gov.au/maritime

Marine Notice: NH19146 Date: 16 December 2019

Lynda Hourigan

A/Manager Operations North

Delegate

(n2019-3939)

MARINE SAFETY ACT 1998

Section 12(2)

MARINE NOTICE

REGULATION OF VESSELS - EXCLUSION ZONE

Location

Manning River, Taree – between Goat Island & Martin Bridge

Duration

7.30am to 6.00pm on the following days:

- Friday, 10 January 2020
- Saturday, 11 January 2020
- Sunday, 12 January 2020

Detail

Rowing Regattas will be conducted on the navigable waters of the Manning River at the location specified above, presenting a significant potential hazard to other waterway users.

An **EXCLUSION ZONE** is specified at the above location while the events are in progress. The zone will consist of a 2 kilometre course and will be marked by buoys and monitored by control vessels.

Unauthorised vessels and persons are strictly prohibited from entering the exclusion zone.

Penalties may apply (Section 12(5) – Marine Safety Act 1998)

Transit lane

Provision may be made (where necessary) for a control vessel to authorise local vessel traffic to pass safely through the course during breaks in the racing via a 'transit lane'.

For full details visit the Transport for NSW – www.rms.nsw.gov.au/maritime

Marine Notice: NH20006

Date: 17 December 2019

Mike Baldwin

Manager Operations Hunter

Delegate

(n2019-3940)

MARINE SAFETY ACT 1998

MARINE NOTICE

Section 12(2)

REGULATION OF VESSELS – EXCLUSION ZONE

Location

South West Rocks Creek (Back Creek) South West Rocks – entire width of the creek adjacent to Ingenia Holiday Park

Duration

8:30pm to 9:30pm – Tuesday, 31 December 2019

Detail

A fireworks display will be conducted over the navigable waters of Back Creek, at the location specified above. Fireworks will be launched from a firing barge at the above location. The area directly around this location may be dangerous and hazardous during the fireworks display.

An **EXCLUSION ZONE** is specified during the event, extending 100 metres around the firing barge. This zone will be indicated by the presence of control vessels which will be stationed on the boundary.

Unauthorised vessels and persons are strictly prohibited from entering the exclusion zone.

Penalties may apply (section 12 (5) – Marine Safety Act 1998)

For full details visit the Roads and Maritime Services website – www.rms.nsw.gov.au/maritime

Marine Notice NH19144

Date: 17 December 2019

Rod McDonagh

Manager Operations North

Delegate

(n2019-3941)

MARINE SAFETY ACT 1998

MARINE NOTICE

Section 12(2)

REGULATION OF VESSELS - EXCLUSION ZONE

Location

Macleay River, Kempsey – the entire width of the river adjacent to Kempsey Macleay RSL

Duration

9:00pm to 10:00pm - Tuesday, 31 December 2019

Detail

A fireworks display will be conducted over the navigable waters of the Macleay River, at the location specified above. Fireworks will be launched from a firing barge at the above location. The area directly around this location may be dangerous and hazardous during the fireworks display.

An **EXCLUSION ZONE** is specified during the event, extending 100 metres around the firing barge. This zone will be indicated by the presence of control vessels which will be stationed on the boundary.

Unauthorised vessels and persons are strictly prohibited from entering the exclusion zone.

Penalties may apply (section 12 (5) – Marine Safety Act 1998)

For full details visit the Roads and Maritime Services website - www.rms.nsw.gov.au/maritime

Marine Notice NH19145

Date: 17 December 2019

Rod McDonagh

Manager Operations North

Delegate

(n2019-3942)

MARINE SAFETY ACT 1998

MARINE NOTICE

Section 12(2)

REGULATION OF VESSELS - EXCLUSION ZONE

Location

Patonga Beach, Brisk Bay

Duration

8:30pm – 9:30pm – Tuesday, 31 December 2019.

Detail

A fireworks display will be conducted over the navigable waters of Brisk Bay at the location specified above. Fireworks will be launched from a firing barge located off Patonga Beach on the western side of the public jetty. The area directly around this location may be dangerous and hazardous during the fireworks display.

An **EXCLUSION ZONE** is specified during the event, which will extend for 150 metres around the firing barge. The zone will be indicated by the presence of patrol vessels which will be stationed on the boundary. There will also be support vessels present to manage the event.

Unauthorised vessels and persons are strictly prohibited from entering the exclusion zone.

Penalties may apply (section 12(5) – Marine Safety Act 1998).

For full details visit the Roads and Maritime Services website - www.rms.nsw.gov.au/maritime

Marine Notice: SY1991 Date: 17 December 2019

Nick Dinham Manager Operations

Delegate

(n2019-3943)

MARINE SAFETY ACT 1998

MARINE NOTICE

Section 12(2)

REGULATION OF VESSELS - EXCLUSION ZONE

Location

Ulladulla Harbour and Tasman Sea – waters within a 125 metre radius from the southern end of Ulladulla Harbour Northern Breakwall

Duration

8:30pm to 9:30pm – Tuesday, 31 December 2019.

Detail

A fireworks display will be conducted over navigable waters of the Tasman Sea at the location specified above. The display will be staged from land at the above location. The area directly around this location may be dangerous and hazardous during the fireworks display.

An **EXCLUSION ZONE** is specified during the event extending for a radius of 125 metres around the firing barge. The zone will be indicated by the presence of control vessels stationed on the perimeter.

Unauthorised vessels and persons are strictly prohibited from entering the exclusion zone.

Penalties may apply (section 12(5) – Marine Safety Act 1998)

For full details visit the Roads and Maritime Services website - www.rms.nsw.gov.au/maritime

Marine Notice: SO1961 Date: 16 December 2019

Deon Voyer

Manager Operations South

Delegate

(n2019-3944)

MARINE SAFETY ACT 1998

MARINE NOTICE

Section 12(2)

REGULATION OF VESSELS - EXCLUSION ZONE

Location

Wollongong Harbour, Wollongong – all navigable waters bounded by imaginary lines drawn between:

- 1. the shoreline of Wollongong Harbour adjacent to the intersection of Harbour Street and Cliff Road, to
- 2. the entrance into Wollongong Harbour from the Tasman Sea, to
- 3. the eastern side of the remnants of the stone structure adjacent to the former Wollongong Slipway, to
- 4. the western most point of the public wharf adjacent to Harbour Front restaurant.

Duration

2:00pm to 4:00pm and 9:00pm to 9:20pm – Tuesday, 31 December 2019.

Detail

A personal watercraft show and firework display will be conducted on the waters of Wollongong Harbour as specified above. The event will involve the use of powered vessels operating at speed and the ignition of fireworks presenting a potential hazard to other water ways users.

An **EXCLUSION ZONE** is specified during the event, which will be monitored by control vessels stationed on the perimeter.

Unauthorised vessels and persons are strictly prohibited from entering the exclusion zone which will be patrolled by Transport for NSW and NSW Police vessels.

Penalties may apply (section 12(5) – Marine Safety Act 1998).

For full details visit the Roads and Maritime Services website - www.rms.nsw.gov.au/maritime

Marine Notice: SO1963 Date: 17 December 2019

Deon Voyer

Manager Operations South

Delegate

(n2019-3945)

MARINE SAFETY ACT 1998

MARINE NOTICE

Section 12(2)

REGULATION OF VESSELS - EXCLUSION ZONE

Location

Clarence River near Hickey Island, Yamba

Duration

8:00am to 6:00pm on the following days:

- 21 to 31 December 2019
- 1 to 27 January 2020
- 1,2,8,9,15,16,22,23 and 29 February 2020
- 1, 7, 8, 14, 15, 21, 22, 28, 29 March 2020
- 4,5,11 26 April 2020

Detail

A floating water activity park will be operating on the waters of the Clarence River as specified above. The park will consist of one 11 meter barge "the Jungle Float" consisting of 2 trampolines, a diving board, waterslide, rope swing and high jump contained within the marked buoy area.

An EXCLUSION ZONE is specified during the event, which will be marked by the presence of buoys.

Unauthorised vessels and persons are strictly prohibited from entering the exclusion zone.

Penalties may apply (section 12(5) - Marine Safety Act 1998)

For full details visit the Transport for NSW website – www.rms.nsw.gov.au/maritime

Marine Notice: NH19147 Date: 18 December 2019

Lynda Hourigan

A/Manager Operations Hunter

Delegate

(n2019-3946)

MARINE SAFETY ACT 1998

MARINE NOTICE

Section 12(2)

REGULATION OF VESSELS - EXCLUSION ZONE

Location

Lake Macquarie, Bluff Point – adjacent to Trinity Point Marina, Morisset Park.

Duration

8:30pm to 9:30pm - Tuesday, 31 December 2019

Detail

A fireworks display will be conducted over the navigable waters of Lake Macquarie at the location specified above. Fireworks will be launched from a firing site at the above location. The area directly around this firing position may be dangerous and hazardous while fireworks are being launched.

An **EXCLUSION ZONE** is specified during the event, which will be indicated by the presence of control vessels stationed on the boundary.

Unauthorised vessels and persons are strictly prohibited from entering the exclusion zone.

Penalties may apply (Section 12(5) – Marine Safety Act 1998)

For full details visit the Maritime website – www.rms.nsw.gov.au/maritime

Marine Notice NH19148

Date: 18 December 2019

Mike Baldwin

Manager Operations Hunter

Delegate

(n2019-3947)

ROADS ACT 1993

Ministerial (Toll Operator Declaration) Order 2019

I, Andrew Constance, Minister for Transport and Roads, pursuant to the *Roads Act 1993*, make the following Order.

Dated this 11th day of December 2019

HON ANDREW CONSTANCE MP

Minister for Transport and Roads

Explanatory Note

The object of this Order is to declare persons as a 'toll operator' in respect of a tollway for the purposes of the definition of 'toll operator' in the Dictionary to the *Roads Act 1993*.

This Order is made under the Roads Act 1993.

1 Name of Order

This Order is the Ministerial (Toll Operator Declaration) Order 2019.

2 Commencement

This Order has effect on and from the date of publication in the NSW Government Gazette.

3 Repeal

This Order revokes and replaces the *Ministerial (Toll Operator Declaration) Order 2017*, published in Government Gazette No. 67 on 23 June 2017 at page 2956 and 2957.

4 Effect

This Order remains in force until it revoked or repealed by Order published in the Gazette.

5 Order

For the purposes of the definition of 'toll operator' in the Dictionary to the *Roads Act 1993* each of the following persons is declared to be the toll operator in respect of the corresponding tollway:

Toll Operator	Tollway
The Hills Motorway Limited ACN 062 329 828	The tollway declared in NSW Government Gazette No. 72 at page 3337 on 30 June 1993 also known as the Hills M2 Motorway
Interlink Roads Pty Ltd ACN 003 845 430	The tollway declared in NSW Government Gazette No. 37 at page 1831 on 1 March 1991 also known as the M5 South-West Motorway
Airport Motorway Limited ACN 057 283 093	The tollway declared in NSW Government Gazette No. 73 at page 5356 on 4 July 1997 also known as the Eastern Distributor
Transurban CCT Pty Ltd ACN 166 658 448	The tollway declared in NSW Government Gazette No. 259 at page 10715 on 16 December 2002 also known as the Cross City Tunnel
LCT-MRE Pty Limited ACN 143 401 870	The tollway declared in NSW Government Gazette No. 185 at page 10738 on 21 November 2003 also known as the Lane Cove Tunnel
LCT-MRE Pty Limited ACN 143 401 870	The tollway declared in NSW Government Gazette No. 70 at page 2007 on 8 April 2004 also known as the Military Rd E-Ramp
WSO Co Pty Limited ACN 102 757 924	The tollway declared in NSW Government Gazette No. 88 at page 376 on 17 January 2003 also known as the Westlink M7 Motorway
WCX M4 PT Pty Ltd ACN 614 741 436 in its personal capacity and in its capacity as trustee of the WCX M4 Project Trust (ABN 31 878 147 068)	The tollway declared in NSW Government Gazette No. 88 at page 2923 on 4 November 2016 also known as the WestConnex – M4 East
WCX M4 PT Pty Ltd ACN 614 741 436 in its personal capacity and in its capacity as trustee of the WCX M4 Project Trust (ABN 31 878 147 068)	The tollway declared in NSW Government Gazette No. 88 at page 2923 on 4 November 2016 also known as the WestConnex – M4 Widening
WCX M5 PT Pty Ltd ACN 608 798 465 in its personal capacity and in its capacity as trustee of the WCX M5 Project Trust (ABN 73 899 615 977)	The tollway declared in NSW Government Gazette No. 99 at page 3739 on 18 November 2015 also known as the WestConnex Stage 2
WCX M4-M5 Link PT Pty Ltd ACN 624 153 788 in its personal capacity and in its capacity as trustee of the WCX M4-M5 Link Project Trust (ABN 67 667 191 375)	The tollway declared in NSW Government Gazette No. 78 at page 5239 and 5240 on 17 August 2018 also known as the WestConnex Stage 3A

Toll Operator	Tollway
ABN 83 602 719 513	The tollway declared in NSW Government Gazette No. 38 at page 1085 on 1 May 2015 also known as NorthConnex

(n2019-3948)

ROAD TRANSPORT ACT 2013 ORDER

The Honorable Margaret Beazley AO QC, Governor.

I, the Honorable Margaret Beazley AO QC, Governor of the State of New South Wales, with the advice of the Executive Council, and pursuant to the *Road Transport Act 2013* (the Act), do, by this Order, approve the type of traffic enforcement device named in Schedule 1 as being designed for the following use:

1. **average speed imaging**, designed to photograph a vehicle at a point during its journey between different points on a road for use in calculating the vehicle's average speed between those points, in accordance with the terms of section 134(1)(c) of the Act;

Schedule 1 – Type of device:

The device, SenSPEED P2P 3.0 ANPR

Signed and sealed at Sydney, this 11th day of December, 2019.

By Her Excellency's Command,

The Hon. Andrew Constance, MP, Minister for Transport and Roads

(n2019-3949)

ROAD TRANSPORT ACT 2013 ORDER

The Honorable Margaret Beazley AO QC, Governor.

I, the Honorable Margaret Beazley AO QC, Governor of the State of New South Wales, with the advice of the Executive Council, and pursuant to the *Road Transport Act 2013* (the Act), do, by this Order, approve the type of traffic enforcement device named in Schedule 1 as being designed for the following uses:

- 1. **excess speed imaging**, designed to photograph a vehicle that is driven in excess of a speed limit applicable to a length of road in accordance with the terms of section 134(1)(b) of the Act;
- 2. **average speed imaging**, designed to photograph a vehicle at a point during its journey between different points on a road for use in calculating the vehicle's average speed between those points, in accordance with the terms of section 134(1)(c) of the Act;

Schedule 1 – Type of device:

The multiple use device, CEOS HARECam Camera System (5MPX).

Signed and sealed at Sydney, this 11th day of December, 2019.

By Her Excellency's Command, The Hon. Andrew Constance, MP, Minister for Transport and Roads

(n2019-3950)

Mining and Petroleum Notices

Pursuant to section 136 of the Mining Act 1992 and section 16 of the Petroleum (Onshore) Act 1991

NOTICE is given that the following applications have been received:

EXPLORATION LICENCE APPLICATIONS

(TMS)

No. 5897, THE AUSTRAL BRICK CO PTY LTD (ACN 000 005 550), area of 3 units, for Group 5, dated 11 December 2019. (Sydney Mining Division).

(T19-1166)

No. 5898, NIMROD RESOURCES LIMITED (ACN 130 842 063), area of 139 units, for Group 1, dated 10 December 2019. (Cobar Mining Division).

(n2019-3951)

NOTICE is given that the following applications have been granted:

EXPLORATION LICENCE APPLICATIONS

(T18-1143)

No. 5745, now Exploration Licence No. 8918, LASSETER GOLD PTY LTD (ACN 139 612 427), County of Yungnulgra, Map Sheet (7436), area of 55 units, for Group 1, dated 5 December 2019, for a term until 5 December 2023.

(T18-1144)

No. 5746, now Exploration Licence No. 8919, LASSETER GOLD PTY LTD (ACN 139 612 427), County of Yungnulgra, Map Sheet (7436), area of 95 units, for Group 1, dated 5 December 2019, for a term until 5 December 2023.

(T19-1030)

No. 5787, now Exploration Licence No. 8920, AURUM METALS PTY LTD (ACN 145 468 408), Counties of King and Murray, Map Sheet (8728), area of 65 units, for Group 1, dated 5 December 2019, for a term until 5 December 2025.

(n2019-3952)

NOTICE is given that the following applications for renewal have been received:

EXPLORATION LICENCE

(TMS-REN37)

Exploration Licence No. 5665, PEREGRINE MINERAL SANDS PTY LTD (ACN 009 307 591), area of 40 units. Application for renewal received 16 December 2019.

(TMS)

Exploration Licence No. 6996, PURE ALUMINA LIMITED (ACN 072 692 365), area of 6 units. Application for renewal received 17 December 2019.

(TMS - REN34)

Exploration Licence No. 8487, NEWTECH EXPLORATION PTY LTD (ACN 613705221), area of 66 units. Application for renewal received 10 December 2019.

(TMS-REN35)

Exploration Licence No. 8488, GOLD AND COPPER RESOURCES PTY LIMITED (ACN 124 534 863), area of 57 units. Application for renewal received 13 December 2019.

MINING LEASE

(TMS)

Mineral Lease No. 5437 (Act 1906), FREDERICK LAWRENCE SHERRATT AND ESTATE OF WILLIAM JOHN SHERRATT, area of 2.01 hectares. Application for renewal received 16 December 2019.

(n2019-3953)

RENEWAL OF CERTAIN AUTHORITIES

Notice is given that the following authorities have been renewed:

(EF19/16441)

Exploration Licence No. 7334, IDYLWAY VENTURE PTY LTD (ACN 141 397 006), Counties of Buccleuch, Harden and Wynyard, Map Sheet (8527), area of 29 units, for a further term until 24 April 2022. Renewal effective on and from 10 December 2019.

(EF19/21423)

Exploration Licence No. 7800, TARONGA MINES PTY LTD (ACN 126 854 288), Counties of Clive and Gough, Map Sheet (9239), area of 36 units, for a further term until 4 July 2022. Renewal effective on and from 5 December 2019.

(n2019-3954)

APPLICATIONS TO TRANSFER RECEIVED

Notice is given that the following applications to transfer have been received:

(TMS)

SILVER MINES LIMITED (ACN 107 452 942) has applied for approval to transfer Exploration Licence No. 5674 to WEBBS RESOURCES PTY LTD (ACN 614 125 665). Application received 10 December 2019.

(TMS)

ARDEA EXPLORATION PTY LTD (ACN 137 889 279) has applied for approval to transfer Exploration Licence No. 8061 to GODOLPHIN TENEMENTS PTY LTD (ACN 634 219 999). Application received 12 December 2019.

(TMS)

ARDEA EXPLORATION PTY LTD (ACN 137 889 279) has applied for approval to transfer Exploration Licence No. 8323 to GODOLPHIN TENEMENTS PTY LTD (ACN 634 219 999). Application received 12 December 2019.

(TMS)

ARDEA EXPLORATION PTY LTD (ACN 137 889 279) has applied for approval to transfer Exploration Licence No. 8532 to GODOLPHIN TENEMENTS PTY LTD (ACN 634 219 999). Application received 12 December 2019.

(TMS)

ARDEA EXPLORATION PTY LTD (ACN 137 889 279) has applied for approval to transfer Exploration Licence No. 8538 to GODOLPHIN TENEMENTS PTY LTD (ACN 634 219 999). Application received 12 December 2019.

(TMS)

ARDEA EXPLORATION PTY LTD (ACN 137 889 279) has applied for approval to transfer Exploration Licence No. 8554 to GODOLPHIN TENEMENTS PTY LTD (ACN 634 219 999). Application received 12 December 2019.

(TMS)

ARDEA EXPLORATION PTY LTD (ACN 137 889 279) has applied for approval to transfer Exploration Licence No. 8555 to GODOLPHIN TENEMENTS PTY LTD (ACN 634 219 999). Application received 12 December 2019.

(TMS)

ARDEA EXPLORATION PTY LTD (ACN 137 889 279) has applied for approval to transfer Exploration Licence No. 8556 to GODOLPHIN TENEMENTS PTY LTD (ACN 634 219 999). Application received 12 December 2019.

(TMS)

ARDEA EXPLORATION PTY LTD (ACN 137 889 279) has applied for approval to transfer Exploration Licence No. 8580 to GODOLPHIN TENEMENTS PTY LTD (ACN 634 219 999). Application received 12 December 2019.

(TMS)

ARDEA EXPLORATION PTY LTD (ACN 137 889 279) has applied for approval to transfer Exploration Licence No. 8586 to GODOLPHIN TENEMENTS PTY LTD (ACN 634 219 999). Application received 12 December 2019.

(TMS)

ARDEA EXPLORATION PTY LTD (ACN 137 889 279) has applied for approval to transfer Exploration Licence No. 8889 to GODOLPHIN TENEMENTS PTY LTD (ACN 634 219 999). Application received 12 December 2019.

(TMS)

ARDEA EXPLORATION PTY LTD (ACN 137 889 279) has applied for approval to transfer Exploration Licence No. 8890 to GODOLPHIN TENEMENTS PTY LTD (ACN 634 219 999). Application received 12 December 2019.

(TMS)

ARDEA EXPLORATION PTY LTD (ACN 137 889 279) has applied for approval to transfer Exploration Licence No. 8901 to GODOLPHIN TENEMENTS PTY LTD (ACN 634 219 999). Application received 12 December 2019.

(n2019-3955)

TRANSFER

(EF18/49075)

Exploration Licence No. 6064, formerly held by KBL MINING LIMITED (ACN 129 954 365) has been transferred to BALMAIN MINERALS PTY LIMITED (ACN 603 135 548). The transfer was registered on 10 December 2019.

(n2019-3956)

REQUESTED CANCELLATION

(TMS)

Exploration Licence No. 6358 (Act 1992), BBI GROUP PTY LTD (ACN 139 886 187), County of Argyle and County of Murray, Map Sheet (8827), area of 4 units. Request for cancellation was received on 9 December 2019.

(EF19/31072)

Exploration Licence No. 8485 (Act 1992), BMEX LIMITED (ACN 615 217 680), County of Yancowinna, Map Sheet (7134), area of 80 units. Request for cancellation was received on 5 December 2019.

(n2019-3957)

ORDER

Mining Act 1992

Order under section 368(1)

I, The Honourable Margaret Beazley, AO QC, Governor of New South Wales, with the advice of the Executive Council, under section 368 of the *Mining Act 1992*, make the following Order.

Dated this 18th day of December, 2019.

By Her Excellency's Command

The Hon. John Barilaro, MP

Deputy Premier, Minister for Regional New South Wales, Industry and Trade

Mineral Allocation Area Order for Group 1 Minerals 2019

Under the Mining Act 1992

1 Name of Order

This Order is the Mineral Allocation Area Order for Group 1 Minerals 2019.

2 Commencement

This Order commences on the day on which it is published in the NSW Government Gazette.

3 Mineral Allocation Areas

The land identified on the map at Schedule 1 to this Order as the Group 1 Mineral Allocation Area is constituted as a Mineral Allocation Area for Group 1 (Metallic minerals).

Schedule 1

Location of proposed Mineral Allocation Area for Group 1 (Metallic Minerals) shown as Proposed MAA Area on map called Location of Proposed MAA dated 4 December 2019.

(n2019-3958)

Energy Notices

PIPELINES ACT 1967

INSTRUMENT OF GRANT OF PIPELINE LICENCE VARIATION

PIPELINES ACT 1967

LICENCE NO. 26 – VARIATION NO. 9

Jemena Eastern Gas Pipeline (1) Pty Ltd (ABN 15 068 570 847) and Jemena Eastern Gas Pipeline (2) Pty Ltd (ABN 77 006 919 115) (Jemena), having been granted a licence under section 14 of the *Pipelines Act 1967* (the Act) on 12 November 1997, has applied in accordance with the provisions of section 18 of the Act for a variation to the Licence Area by excluding lands as described in Schedule 1 herein.

This application complies with the provisions of the Act and the *Pipelines Regulation 2013* and therefore I, Matt Kean, Minister for Energy and Environment, pursuant to section 19 of the Act, do grant Variation No. 9 to Licence No. 26 to Jemena, effective from my signing of this Instrument.

Signed on this 16 TH day of December 2019.

The Hon Matt Kean MP Minister for Energy and Environment

SCHEDULE 1

LANDS TO BE EXCLUDED FROM THE LICENCE AREA FOR PIPELINE LICENCE No. 26

All those pieces or parcels of land described in Registered Memorandum AJ274090M, as lodged and registered with NSW Land Registry Services, with the exception of pieces or parcels of land described in Deposited Plan 1216255, as lodged and registered with NSW Land Registry Services.

(n2019-3959)

PIPELINES ACT 1967

NOTIFICATION OF VESTING OF EASEMENTS OVER LANDS

PIPELINES ACT 1967

PIPELINE LICENCE NO. 26 VARIATION NO. 9

I, Matt Kean, Minister for Energy and Environment, pursuant to sections 21 and 61 of the *Pipelines Act 1967*, hereby declare that the easements over lands described in Schedule 1 herein are vested in the joint venture partnership: Jemena Eastern Gas Pipeline (1) Pty Ltd (ABN 15 068 570 847) and Jemena Eastern Gas Pipeline (2) Pty Ltd (ABN 77 006 919 115) for the purposes of, and incidental to, the construction and operation of Pipeline Licence No. 26, subject to the restrictions as to user set out in Schedule 2 herein.

Signed this 16th day of December, 2019

The Hon Matt Kean, MP Minister for Energy and Environment

SCHEDULE 1

EASEMENTS TO BE VESTED IN THE LICENSEE

Easements over those pieces or parcels of land described in Registered Memorandum AJ274090M, as lodged and registered with NSW Land Registry Services.

SCHEDULE 2

RESTRICTIONS AS TO USER

Without affecting the generality of any requirement imposed by the *Pipelines Act 1967* or regulations thereunder, the owner or occupier of land over which there is an easement for pipeline must not within the easement, except with the prior consent in writing of the person in whom the easement is vested:

- (a) Excavate (including blasting), drill or dig.
- (b) Erect, place or permit to be erected or placed any building, structure (including fence posts), plant, apparatus or equipment, earthworks, utility services or other improvements whether permanent or temporary on, over or under the land.

- (c) Alter or disturb existing levels, contours or gradients.
- (d) Plant or cultivate any tree within 3 metres of the pipeline or any apparatus or works.
- (e) Place on or use any part of the servient tenement for the transport, carriage or support of any heavy object, vehicle or implement, which could in any way cause or be likely to cause damage to the pipeline.
- (f) Undertake any other activity that represents a danger to the pipeline or is a danger to the operation of the pipeline or its apparatus or works including signs, vent pipes and cathodic protection systems including anode beds and electrolysis test points.

(n2019-3960)

PIPELINES ACT 1967

NOTIFICATION OF EXTINGUISHMENT OF EASEMENTS OVER LANDS

PIPELINES ACT 1967

PIPELINE LICENCE NO. 26 VARIATION NO. 9

I, Matt Kean, Minister for Energy and Environment, pursuant to section 21A of the *Pipelines Act 1967*, hereby declare that easements over lands and parcels described in Schedule 1 herein, granted to Jemena Eastern Gas Pipeline (1) Pty Ltd (ABN 15 068 570 847) and Jemena Eastern Gas Pipeline (2) Pty Ltd (ABN 77 006 919 115) for the purposes of, and incidental to, the construction and operation of Pipeline Licence No. 26, are extinguished, and any restrictions as to user in relation to lands the subject of those easements, cease to have effect, effective from my signing of this Instrument.

Signed this 16th day of December, 2019

The Hon Matt Kean, MP Minister for Energy and Environment

SCHEDULE 1

EASEMENTS TO BE EXTINGUISHED

All easements over pieces or parcels of land described in Registered Memorandum AJ274090M, as lodged and registered with NSW Land Registry Services, with the exception of easements over pieces or parcels of land described in Deposited Plan 1216255, as lodged and registered with NSW Land Registry Services.

(n2019-3961)

Primary Industries Notices

FISHERIES MANAGEMENT ACT 1994

Fisheries Management Fishing Closure (Prawn Counts) Notification 2019

under the

Fisheries Management Act 1994

I, Sarah Fairfull, Acting Deputy Director General DPI Fisheries, with the delegated authority of the Minister for Agriculture and Western New South Wales and the Secretary of the Department of Planning, Industry and Environment pursuant to sections 227 and 228 of the *Fisheries Management Act 1994* ("the Act") and pursuant to section 8 of the Act, make the following Notification.

Dated this 18th day of December 2019

Sarah Fairfull
Acting Deputy Director General DPI Fisheries
Department of Primary Industries
(within the Department of Planning, Industry and Environment)

Fisheries Management Fishing Closure (Prawn Counts) Notification 2019

1 Name of Notification

This Notification is the Fisheries Management Fishing Closure (Prawn Counts) Notification 2019.

2 Commencement and Duration

This notification commences on the date it is published on the NSW Department of Primary Industries website and will remain in force until 12 December 2024.

Note: This notification is further published in the Government Gazette under section 9(1) of the Act.

3 Definitions

In this Notification:

Clarence River means all waters from the confluence of the Clarence River and the South Pacific Ocean (that is, the eastern most extremity of the breakwalls), upstream to the vehicular ferry at Ulmarra, and including the waters of Lake Wooloweyah.

dip or scoop net (prawns) means a dip or scoop net that complies with the requirements of clause 31D of the Fisheries Management (Estuary General Share Management Plan) Regulation 2006.

hand-hauled prawn net means a hand-hauled net that satisfies the requirements of clause 31B of the Fisheries Management (Estuary General Share Management Plan) Regulation 2006.

Hawkesbury River means all waters from the confluence of the Hawkesbury River and the South Pacific Ocean (that is, a line drawn from the southern extremity of Box Head to the Northern Extremity of Barrenjoey Headland), upstream to the vehicular ferry at Lower Portland.

Hunter River means all waters from a line drawn south-westerly from the boat ramp adjacent to Punt Road, Stockton, to the eastern extremity of the State Dockyard (Dyke Point), upstream to its junction with the Williams River.

otter trawl net (prawns) means an otter trawl net that satisfies the requirements of clause 17A of the Fisheries Management (Estuary Prawn Trawl Share Management Plan) Regulation 2006.

prawn net (hauling) means a hauling net that satisfies the requirements of clause 21 of the Fisheries Management (Estuary General Share Management Plan) Regulation 2006.

prawning endorsement means:

- a) a prawning endorsement held under the Fisheries Management (Estuary General Share Management Plan) Regulation 2006,
- b) an endorsement held under the Fisheries Management (Estuary Prawn Trawl Share Management Plan) Regulation 2006, and

an inshore prawn endorsement, an offshore prawn endorsement, or a deepwater prawn endorsement held under the *Fisheries Management (Ocean Trawl Share Management Plan) Regulation 2006*.

push or scissor net (prawns) means a push or scissors net that satisfies the requirements of clause 31C of the Fisheries Management (Estuary General Share Management Plan) Regulation 2006.

4 Fishing closure

Pursuant to section 8 of the Act, the holder of a prawning endorsement is prohibited, in the waters described in Column 1 of the Schedule to this notification, from taking more than the number of prawns per the weight of prawns taken as specified in Column 3 of the Schedule, using the methods of fishing described in Column 2 of the Schedule.

Schedule

Column 1 Waters	Column 2 Method	Column 3 Prawn Counts
All waters other than the Hawkesbury River, Hunter River and Clarence River	All methods	125 prawns per ½ kilogram in the case of catch consisting of more than 10% <i>Melicertus plebejus</i> (eastern king prawns), and
		180 prawns per ½ kilogram in any other case.
Hawkesbury River and Clarence River	All methods	180 prawns (any species) per ½ kilogram
Hunter River	(a) prawn net (hauling),(b) hand-hauled prawn net,(c) push or scissor net (prawns),(d) dip or scoop net (prawns).	180 prawns (any species) per ½ kilogram
Hunter River	Otter trawl net (prawns)	150 prawns (any species) per ½ kilogram

(n2019-3962)

FISHERIES MANAGEMENT (FISHING DETERMINATION – RED SEA URCHIN) INSTRUMENT 2019

under the

Fisheries Management Act 1994

I, ADAM MARSHALL, Minister for Agriculture and Western New South Wales, in pursuance of section 40H of the *Fisheries Management Act 1994*, give notice of the following fishing determination.

Dated this 18th day of December 2019

The Hon Adam Marshall MP

Minister for Agriculture and Western New South Wales

Explanatory note

This Instrument is made under section 40H of the *Fisheries Management Act 1994*. The object of this Instrument is to notify the making of fishing determinations by the TAF Committee under section 40D of that Act.

Fisheries Management (Fishing Determination – Red Sea Urchin) Instrument 2019

under the

Fisheries Management Act 1994

1. Name of Instrument

This Instrument is the Fisheries Management (Fishing Determination – Red Sea Urchin) Instrument 2019.

2. Interpretation

(1) In this Instrument:

TAC determination has the same meaning as in section 40A of the Act.

the Act means the Fisheries Management Act 1994.

(2) Unless otherwise defined in this Instrument, words and expressions that are defined in the Act have the same meaning in this Instrument.

3. Notice of TAC determination in the Sea Urchin and Turban Shell Restricted Fishery

Pursuant to section 40H of the Act, the TAC determination for red sea urchin, as determined by the Total Allowable Fishing Committee pursuant to section 40D of the Act and clause 134 of the *Fisheries Management (General) Regulation 2019*, for the fishing period 1 January 2020 to 31 December 2020 (both dates inclusive), is 60 tonnes.

(n2019-3963)

Biosecurity (African Big-Headed Ant – Lord Howe Island) Control Order 2019

under the

Biosecurity Act 2015

I, SATENDRA KUMAR, Director Plant Biosecurity and Product Integrity, in exercise of the authority given to me under section 78 of the *Biosecurity Act 2015* and in pursuance of section 62 of the *Biosecurity Act 2015*, reasonably believing it is necessary to prevent, eliminate, minimise or manage the biosecurity risk associated with the spread of African big-headed ant to Lord Howe Island, make the following Control Order.

Dated this 6th day of December 2019

Satendra Kumar
Director Plant Biosecurity and Product Integrity
Department of Primary Industries
(within the Department of Planning, Industry and Environment)

Explanatory note

This Control Order is made under section 62 of the *Biosecurity Act 2015*. The object of this Control Order is to prevent, eliminate, minimise and manage the biosecurity risk posed or likely to be posed by the spread of African big-headed ant to Lord Howe Island.

Biosecurity (African Big-Headed Ant – Lord Howe Island) Control Order 2019

under the

Biosecurity Act 2015

1. Name of Order

This Control Order is the *Biosecurity (African Big-Headed Ant – Lord Howe Island)* Control Order 2019.

2. Commencement

This Control Order commences on 13 December 2019.

3. Definitions

(1) In this Control Order:

African big-headed ant means the species Pheidole megacephala.

African big-headed ant carrier means any of the following:

- a) organic mulch (which includes manure, bark, wood chips, hay, straw and sugar cane bagasse);
- b) plants in containers;
- c) agriculture or earth moving machinery;
- d) soil; and
- e) turf.

Area Freedom Certificate means a biosecurity certificate or interstate biosecurity certificate issued by a government department that certifies that a State or Territory or part of a State or Territory is known to be free of African big-headed ant.

Plant Health Certificate means a biosecurity certificate or interstate biosecurity certificate issued by an authorised officer under the Act or a corresponding law in a State or Territory that relates to plant biosecurity.

potted plant means a plant in a container that was grown in potting media, and includes that container, that plant and that potting media.

the Act means the Biosecurity Act 2015.

Note: biosecurity certificate, biosecurity matter, biosecurity risk, carrier, control order, control measures, control zone, Department, interstate biosecurity certificate and plant all have the same meaning as in the Act.

If biosecurity matter referred to in this Control Order is referred to by a common name and a scientific name, the common name is for information purposes only and does not limit the description of the biosecurity matter.

4. Biosecurity Matter and Biosecurity Risk

- (1) The biosecurity matter to which this Control Order relates is the invertebrate pest the African big-headed ant (*Pheidole megacephala*).
- (2) The biosecurity risk to which this Control Order relates is the biosecurity risk posed or likely to be posed by the spread of African big-headed ant to Lord Howe Island.

5. Control Zone

- (1) Pursuant to sections 62(1)(a) and 67 of the Act, the control zone to which control measures are required to be implemented under this Control Order is Lord Howe Island.
- (2) The Control Zone is called the *African Big-Headed Ant Control Zone*.

6. Control measures

A person must not import, or cause to be imported, African big-headed ant carriers into the Control Zone unless in accordance with the control measures set out below at clauses 7 and 8.

7. Control measures to import African big-headed ant carriers from an area with an African big-headed ant Area Freedom Certificate

- (1) A person may import, or cause to be imported, African big-headed ant carriers into the Control Zone if these control measures are satisfied:
 - a) the African big-headed ant carrier was sourced from a State or Territory, or part of a State or Territory that is free from African-big headed ant as evidenced by an Area Freedom Certificate currently in force, and
 - b) the consignment of which the African big-headed ant carrier is part of has a complying label and complying identifier that states the name and postcode of the city or town nearest to the place where it was sourced from, and
 - c) in the event that the consignment of which the African big-headed ant carrier is part of is unloaded in a location that is not free from African big-headed ant (as evidenced by an Area Freedom Certificate currently in force) then the African big-headed ant carrier must be handled and stored in a manner that prevents infestation by African big-headed ant and remain in conditions that prevent infestation by African big-headed ant until it arrives on Lord Howe Island.

8. Control measures to import African big-headed ant carriers from all other areas

A. Organic mulch (but not hay or straw bales) or soil

- (1) A person may import into the Control Zone organic mulch (but not hay or straw bales) or soil if paragraphs (a) to (c) are satisfied and the organic mulch or soil is accompanied by a Plant Health Certificate that certifies the conditions in (a) and (b) have been met:
 - a) the organic mulch or soil has been treated so that all parts of the mass have been brought to a minimum temperature of 65.5° Celsius, and
 - b) immediately following treatment the organic mulch or soil has been handled and stored in a manner that prevents infestation by African big-headed ant, and
 - c) the organic mulch or soil remains in conditions that prevent infestation by African big-headed ant until it arrives on Lord Howe Island.

B. Hay or straw bales

- (1) A person may import into the Control Zone hay or straw bales if paragraphs (a) to (d) are satisfied and the hay or straw bales are accompanied by a Plant Health Certificate that certifies conditions (a), (b) and (c) have been met:
 - a) the hay or straw bales have been inspected and found to be dry and free of all soil, and
 - b) the hay or straw bales have been treated with an APVMA approved chemical for the control of African big-headed ant in accordance with all label directions and permit conditions, and
 - c) immediately following treatment, the hay or straw bales have been handled and stored in a manner that prevents infestation by African big-headed ant, and
 - d) the hay or straw bales remain in conditions that prevent infestation by African big-headed ant until they arrive on Lord Howe Island.

C. Potted plants

- (1) A person may import into the Control Zone a 'potted plant' if paragraphs (a) to (d) are satisfied and the 'potted plant' is accompanied by a Plant Health Certificate that certifies conditions (a) to (c) have been met:
 - a) in the period starting 28 days before dispatch, the 'potted plant' was treated with an APVMA approved chemical for the control of African big-headed ant in accordance with all label directions and permit conditions,
 - b) within 48 hours before dispatch, the 'potted plant' was inspected and found to be free of African big-headed ant, and
 - immediately following treatment and inspection, the 'potted plant' was stored and handled in a manner that prevents infestation by African bigheaded ant, and

d) the 'potted plant' remains in conditions that prevent infestation by African big-headed ant until it arrives on Lord Howe Island.

D. Re-potted plants

- (1) A person may import into the Control Zone a re-potted plant if paragraphs (a) to (b) are satisfied and the re-potted plant is accompanied by a Plant Health Certificate that certifies these conditions have been met:
 - a) the plant is sourced from a property where an Area Freedom Certificate is currently in force, and
 - b) in the period starting 48 hours before importation, the plant is re-potted in potting media that has been treated with an APVMA approved chemical for the control of African big-headed ant in accordance with all label directions and permit conditions.
- (2) In this clause, 're-potted plant' means a 'potted plant' that is re-potted in potting media, and includes that container, that plant and that potting media.

E. Turf

- (1) A person may import into the Control Zone turf if paragraphs (a) to (e) are satisfied and the turf is accompanied by a Plant Health Certificate certifying that conditions (a)-(d) have been met:
 - a) the turf was treated with an APVMA approved chemical for the control of African big-headed ant in accordance with all label directions and permit conditions, and
 - b) the turf was harvested between 2 and 28 days of treatment described in paragraph (a); and
 - c) immediately after harvesting, the turf was handled and stored in a manner that prevents infestation by African big-headed ant, and
 - d) within 48 hours before dispatch, the turf was inspected and found to be free of African big-headed ant, and
 - e) the turf remains in conditions that prevent infestation by African big-headed ant until it arrives on Lord Howe Island.

F. Agricultural and earth moving equipment

(1) A person may import into the Control Zone agricultural or earth moving equipment if paragraphs (a) and (b) are satisfied and the equipment is accompanied by a Plant Health Certificate that certifies these conditions have been met:

- a) it is free from soil and other African big-headed ant carriers, and
- b) 48 hours prior to dispatch, it was inspected and found to be free of African big-headed ant.

9. The persons or class of persons to whom the control measures apply

Pursuant to section 63(d) of the Act, the class of persons to whom the control measures apply are all persons importing or causing to import African big-headed ant carriers into the Control Zone.

10. Duration of control order

This Control Order has effect for a period of 5 years from the date of commencement.

(n2019-3964)

Crown Land Notices

1300 886 235 www.crownland.nsw.gov.au

NOTIFICATION OF DISPOSAL OF A CROWN ROAD

Section 152B Roads Act 1993

The road hereunder described has been disposed of under section 152B of the *Roads Act 1993*. In accordance with section 152H of that Act, the road comprised therein has ceased to be a Crown road and the rights of passage and access that previously existed in relation to the road are extinguished. Upon disposal, title to the land, comprising the former Crown road, is transferred to freehold.

The Hon Melinda Pavey, MP Minister for Water, Property & Housing

DESCRIPTION

Parish - The Gap; County - Gordon Land District - Molong; LGA - Cabonne

Road Disposed: Lot 1 DP 1257885

File No: 19/04982

(n2019-3965)

NOTIFICATION OF DISPOSAL OF A CROWN ROAD

Section 152B Roads Act 1993

The road hereunder described has been disposed of under section 152B of the *Roads Act 1993*. In accordance with section 152H of that Act, the road comprised therein has ceased to be a Crown road and the rights of passage and access that previously existed in relation to the road are extinguished. Upon disposal, title to the land, comprising the former Crown road, is transferred to freehold.

The Hon Melinda Pavey, MP Minister for Water, Property & Housing

DESCRIPTION

Parish - Willeroon; County - Canbelego Land District - Nyngan; LGA - Bogan

Road Disposed: Lot 1 DP 1241770

File No: 10/06553

(n2019-3966)

NOTIFICATION OF DISPOSAL OF A CROWN ROAD

Section 152B Roads Act 1993

The road hereunder described has been disposed of under section 152B of the *Roads Act 1993*. In accordance with section 152H of that Act, the road comprised therein has ceased to be a Crown road and the rights of passage and access that previously existed in relation to the road are extinguished. Upon disposal, title to the land, comprising the former Crown road, is transferred to freehold.

The Hon Melinda Pavey, MP Minister for Water, Property & Housing

DESCRIPTION

Parish - Welsh; County - Darling

Land District - Tamworth; LGA - Tamworth Regional

Road Disposed: Lot 1 DP 1256878

File No: 19/05142

(n2019-3967)

Section 152B Roads Act 1993

The road hereunder described has been disposed of under section 152B of the *Roads Act 1993*. In accordance with section 152H of that Act, the road comprised therein has ceased to be a Crown road and the rights of passage and access that previously existed in relation to the road are extinguished. Upon disposal, title to the land, comprising the former Crown road, is transferred to freehold.

The Hon Melinda Pavey, MP Minister for Water, Property & Housing

DESCRIPTION

Parish - Eden; County - Auckland Land District - Bega; LGA - Bega Valley

Road Disposed: Lot 1 DP 1257352

File No: 12/05009:JT

(n2019-3968)

ROADS ACT 1993

ORDER

Transfer of a Crown Road to a Council

In pursuance of the provisions of Section 152I, *Roads Act 1993*, the Crown road specified in Schedule 1 is transferred to the Roads Authority specified in Schedule 2, hereunder, as from the date of publication of this notice and as from that date, the road specified in Schedule 1 ceases to be a Crown road.

The Hon. Melinda Pavey, MP Minister for Water, Property and Housing

SCHEDULE 1

Parish - Tarean County - Gloucester Land District - Gloucester

Local Government Area - Port Stephens

Crown public road at Karuah being part Riverside Drive, as highlighted in the diagram below.



Roads Authority: Port Stephens Council

Councils Reference: Not provided Lands File Reference: 19/05773

(n2019-3969)

ROADS ACT 1993

ORDER

Transfer of a Crown Road to a Council

In pursuance of the provisions of Section 152I, *Roads Act 1993*, the Crown roads specified in Schedule 1 are transferred to the Roads Authority specified in Schedule 2, hereunder, as from the date of publication of this notice and as from that date, the roads specified in Schedule 1 cease to be Crown roads.

The Hon. Melinda Pavey, MP Minister for Water, Property and Housing

SCHEDULE 1

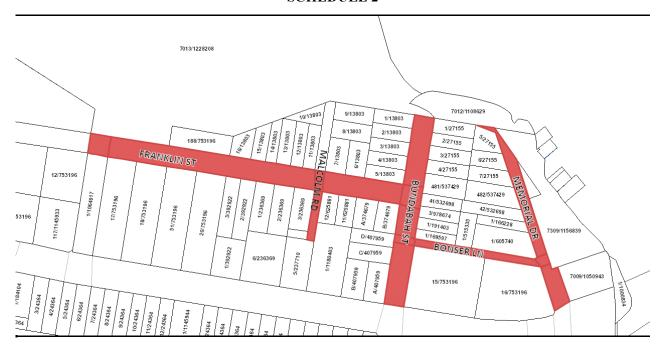
Parish - Tarean

County - Gloucester

Land District - Gloucester

Local Government Area - Port Stephens

Crown public roads at Karuah being Memorial Drive, Bonser Lane, part Malcolm Road, part Franklin Street and part Bundabah Street, as highlighted in the diagram below.



Roads Authority: Port Stephens Council

Councils Reference: Not provided Lands File Reference: 19/05773

(n2019-3970)

ROADS ACT 1993

ORDER

Transfer of a Crown Road to a Council

In pursuance of the provisions of Section 152I, *Roads Act 1993*, the Crown roads specified in Schedule 1 are transferred to the Roads Authority specified in Schedule 2, hereunder, as from the date of publication of this notice and as from that date, the roads specified in Schedule 1 cease to be Crown roads.

The Hon. Melinda Pavey, MP Minister for Water, Property and Housing

SCHEDULE 1

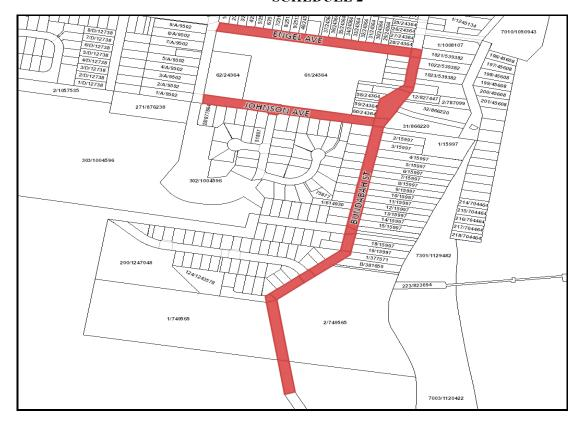
Parish - Tarean

County - Gloucester

Land District - Gloucester

Local Government Area - Port Stephens

Crown public roads at Karuah being Engel and Johnson Avenue and part Bundabah Street, as highlighted in the diagram below.



Roads Authority: Port Stephens Council

Councils Reference: Not provided Lands File Reference: 19/05773

(n2019-3971)

NOTIFICATION OF DISPOSAL OF A CROWN ROAD

Section 152B Roads Act 1993

The road hereunder described has been disposed of under section 152B of the *Roads Act 1993*. In accordance with section 152H of that Act, the road comprised therein has ceased to be a Crown road and the rights of passage and access that previously existed in relation to the road are extinguished. Upon disposal, title to the land, comprising the former Crown road, is transferred to freehold.

The Hon Melinda Pavey, MP Minister for Water, Property & Housing

DESCRIPTION

Parish - Bumballa; County - Camden

Land District - Moss Vale; LGA - Goulburn Mulwaree

Road Disposed: Lot 1 DP 1257162

File No: 11/00168

(n2019-3972)

NOTIFICATION OF DISPOSAL OF A CROWN ROAD

Section 152B Roads Act 1993

The road hereunder described has been disposed of under section 152B of the *Roads Act 1993*. In accordance with section 152H of that Act, the road comprised therein has ceased to be a Crown road and the rights of passage and access that previously existed in relation to the road are extinguished. Upon disposal, title to the land, comprising the former Crown road, is transferred to freehold.

The Hon Melinda Pavey, MP Minister for Water, Property & Housing

DESCRIPTION

Parish - Wallaya; County - Camden

Land District - Nowra; LGA - Shoalhaven

Road Disposed: Lot 190 DP 751292, Lot 1 DP 1248741

File No: 18/06840

DESCRIPTION

Parish - Arding; County - Sandon Land District - Armidale; LGA - Uralla

Road Disposed: Lot 3 DP 1257250

File No: 19/07114

DESCRIPTION

Parish - Waihou; County - Fitzroy

Land District - Grafton; LGA - Clarence Valley

Road Disposed: Lot 2 DP 1245318

File No: 18/02884

DESCRIPTION

Parish - Bardsley; County - Fitzroy

Land District - Grafton; LGA - Clarence Valley

Road Disposed: Lot 43 DP 752810, Lot 1 DP 1257251

File No: 16/05850

(n2019-3973)

NOTIFICATION OF DISPOSAL OF A CROWN ROAD

Section 152B Roads Act 1993

The road hereunder described has been disposed of under section 152B of the *Roads Act 1993*. In accordance with section 152H of that Act, the road comprised therein has ceased to be a Crown road and the rights of passage and access that previously existed in relation to the road are extinguished. Upon disposal, title to the land, comprising the former Crown road, is transferred to freehold.

The Hon Melinda Pavey, MP Minister for Water, Property & Housing

DESCRIPTION

Parish - Morven; County - Hume

Land District - Albury; LGA - Greater Hume Shire

Road Disposed: Lot 1 DP 1251601

File No: 18/00317

(n2019-3974)

NOTIFICATION OF DISPOSAL OF A CROWN ROAD

Section 152B Roads Act 1993

The road hereunder described has been disposed of under section 152B of the *Roads Act 1993*. In accordance with section 152H of that Act, the road comprised therein has ceased to be a Crown road and the rights of passage and access that previously existed in relation to the road are extinguished. Upon disposal, title to the land, comprising the former Crown road, is transferred to freehold.

The Hon Melinda Pavey, MP Minister for Water, Property & Housing

DESCRIPTION

Parish - North Casino; County - Rous

Land District - Casino; LGA - Richmond Valley

Road Disposed: Lot 1 DP 1242567

File No: 17/05692

(n2019-3975)

NOTIFICATION OF DISPOSAL OF A CROWN ROAD

Section 152B Roads Act 1993

The road hereunder described has been disposed of under section 152B of the *Roads Act 1993*. In accordance with section 152H of that Act, the road comprised therein has ceased to be a Crown road and the rights of passage and access that previously existed in relation to the road are extinguished. Upon disposal, title to the land, comprising the former Crown road, is transferred to freehold.

The Hon Melinda Pavey, MP Minister for Water, Property & Housing

DESCRIPTION

Parish - Yerong; County - Mitchell

Land District - Wagga Wagga; LGA - Wagga Wagga

Road Disposed: Lot 2 DP 1256949

File No: 14/11083

(n2019-3976)

NOTIFICATION OF DISPOSAL OF A CROWN ROAD

Section 152B Roads Act 1993

The road hereunder described has been disposed of under section 152B of the *Roads Act 1993*. In accordance with section 152H of that Act, the road comprised therein has ceased to be a Crown road and the rights of passage and access that previously existed in relation to the road are extinguished. Upon disposal, title to the land, comprising the former Crown road, is transferred to freehold.

The Hon Melinda Pavey, MP Minister for Water, Property & Housing

DESCRIPTION

Parish – Munna; County – Wellington

Land District - Mudgee; LGA - Mid-Western Regional

Road Disposed: Lots 1-2 DP 1255953

File No: 17/09454

(n2019-3977)

NOTIFICATION OF DISPOSAL OF A CROWN ROAD

Section 152B Roads Act 1993

The road hereunder described has been disposed of under section 152B of the *Roads Act 1993*. In accordance with section 152H of that Act, the road comprised therein has ceased to be a Crown road and the rights of passage and access that previously existed in relation to the road are extinguished. Upon disposal, title to the land, comprising the former Crown road, is transferred to freehold.

Parish – Nurenmerenmong; County – Selwyn

Land District – Tumbarumba; LGA – Snowy Valleys

Road Disposed: Lot 2 DP 1247556

File No: 18/05955

(n2019-3978)

ERRATUM

IN the Government Gazette No 105 of 13 September 2019, folio 3789 under the heading "Addition of lands to a Western Lands Lease", the area in Column 5 for Western Lands Lease 3854 with folio ID 1564/764502 should have read 2589.

File Reference: 13/13852

(n2019-3979)

NOTIFICATION OF DISPOSAL OF A CROWN ROAD

Section 152B Roads Act 1993

The road hereunder described has been disposed of under section 152B of the *Roads Act 1993*. In accordance with section 152H of that Act, the road comprised therein has ceased to be a Crown road and the rights of passage and access that previously existed in relation to the road are extinguished. Upon disposal, title to the land, comprising the former Crown road, is transferred to freehold.

The Hon Melinda Pavey, MP Minister for Water, Property & Housing

DESCRIPTION

Parishes – Pringle, Currangandi; County – Murchison Land District – Bingara; LGA – Gwydir

Road Disposed: Lot 1 DP 1246114

File No: 17/08839

(n2019-3980)

NOTIFICATION OF DISPOSAL OF A CROWN ROAD

Section 152B Roads Act 1993

The road hereunder described has been disposed of under section 152B of the *Roads Act 1993*. In accordance with section 152H of that Act, the road comprised therein has ceased to be a Crown road and the rights of passage and access that previously existed in relation to the road are extinguished. Upon disposal, title to the land, comprising the former Crown road, is transferred to freehold.

The Hon Melinda Pavey, MP Minister for Water, Property & Housing

DESCRIPTION

Parish – Gill; County – Inglis

Land District – Tamworth; LGA – Tamworth Regional

Road Disposed: Lot 1 DP 1257255

File No: 12/06139

(n2019-3981)

Section 152B Roads Act 1993

The road hereunder described has been disposed of under section 152B of the *Roads Act 1993*. In accordance with section 152H of that Act, the road comprised therein has ceased to be a Crown road and the rights of passage and access that previously existed in relation to the road are extinguished. Upon disposal, title to the land, comprising the former Crown road, is transferred to freehold.

The Hon Melinda Pavey, MP Minister for Water, Property & Housing

DESCRIPTION

Parish – Gulligal; County – Darling

Land District – Tamworth; LGA – Tamworth Regional

Road Disposed: Lot 1 DP 1257254

File No: 16/05025

(n2019-3982)

NOTIFICATION OF DISPOSAL OF A CROWN ROAD

Section 152B Roads Act 1993

The road hereunder described has been disposed of under section 152B of the *Roads Act 1993*. In accordance with section 152H of that Act, the road comprised therein has ceased to be a Crown road and the rights of passage and access that previously existed in relation to the road are extinguished. Upon disposal, title to the land, comprising the former Crown road, is transferred to freehold.

The Hon Melinda Pavey, MP Minister for Water, Property & Housing

DESCRIPTION

Parishes – Three Brothers, Bringellet; County – Bathurst

Land District – Bathurst; LGA – Bathurst Regional, Blayney

Road Disposed: Lot 1 DP 1255807 (subject to easement/right of carriageway created by Deposited Plan 1255807)

File No: 18/08247

(n2019-3983)

NOTIFICATION OF DISPOSAL OF A CROWN ROAD

Section 152B Roads Act 1993

The road hereunder described has been disposed of under section 152B of the *Roads Act 1993*. In accordance with section 152H of that Act, the road comprised therein has ceased to be a Crown road and the rights of passage and access that previously existed in relation to the road are extinguished. Upon disposal, title to the land, comprising the former Crown road, is transferred to freehold.

The Hon Melinda Pavey, MP Minister for Water, Property & Housing

DESCRIPTION

Parish – Kangaloon; County – Camden

Land District – Moss Vale; LGA – Wingecarribee

Road Disposed: Lot 1 DP 1252854

File No: 08/8404

(n2019-3984)

Section 152B Roads Act 1993

The road hereunder described has been disposed of under section 152B of the *Roads Act 1993*. In accordance with section 152H of that Act, the road comprised therein has ceased to be a Crown road and the rights of passage and access that previously existed in relation to the road are extinguished. Upon disposal, title to the land, comprising the former Crown road, is transferred to freehold.

The Hon Melinda Pavey, MP Minister for Water, Property & Housing

DESCRIPTION

Parish – Kangaloon; County – Camden Land District – Moss Vale; LGA – Wingecarribee

Road Disposed: Lot 3 DP 1252553

File No: 19/00396

(n2019-3985)

NOTIFICATION OF DISPOSAL OF A CROWN ROAD

Section 152B Roads Act 1993

The road hereunder described has been disposed of under section 152B of the *Roads Act 1993*. In accordance with section 152H of that Act, the road comprised therein has ceased to be a Crown road and the rights of passage and access that previously existed in relation to the road are extinguished. Upon disposal, title to the land, comprising the former Crown road, is transferred to freehold.

The Hon Melinda Pavey, MP Minister for Water, Property & Housing

DESCRIPTION

Parish – Gineroi; County – Burnett Land District – Warialda; LGA – Gwydir

Road Disposed: Lot 1 DP 1254667

File No: 17/10330

(n2019-3986)

NOTIFICATION OF DISPOSAL OF A CROWN ROAD

Section 152B Roads Act 1993

The road hereunder described has been disposed of under section 152B of the *Roads Act 1993*. In accordance with section 152H of that Act, the road comprised therein has ceased to be a Crown road and the rights of passage and access that previously existed in relation to the road are extinguished. Upon disposal, title to the land, comprising the former Crown road, is transferred to freehold.

The Hon Melinda Pavey, MP Minister for Water, Property & Housing

DESCRIPTION

Parish – Daley; County – Lincoln

Land District – Dubbo; LGA – Dubbo Regional

Road Disposed: Lot 1 DP 1251553

File No: 09/11941

(n2019-3987)

Section 152B Roads Act 1993

The road hereunder described has been disposed of under section 152B of the *Roads Act 1993*. In accordance with section 152H of that Act, the road comprised therein has ceased to be a Crown road and the rights of passage and access that previously existed in relation to the road are extinguished. Upon disposal, title to the land, comprising the former Crown road, is transferred to freehold.

The Hon Melinda Pavey, MP Minister for Water, Property & Housing

DESCRIPTION

Parish – West Nelligen; County – St Vincent Land District – Moruya; LGA – Eurobodalla

Road Disposed: Lot 1 DP 1246769

File No: 11/03293

(n2019-3988)

NOTIFICATION OF DISPOSAL OF A CROWN ROAD

Section 152B Roads Act 1993

The road hereunder described has been disposed of under section 152B of the *Roads Act 1993*. In accordance with section 152H of that Act, the road comprised therein has ceased to be a Crown road and the rights of passage and access that previously existed in relation to the road are extinguished. Upon disposal, title to the land, comprising the former Crown road, is transferred to freehold.

The Hon Melinda Pavey, MP Minister for Water, Property & Housing

DESCRIPTION

Parish – Acacia; County – Buller

Land District – Tenterfield; LGA – Tenterfield

Road Disposed: Lot 1 DP 1252754

File No: 16/07137

(n2019-3989)

NOTIFICATION OF DISPOSAL OF A CROWN ROAD

Section 152B Roads Act 1993

The road hereunder described has been disposed of under section 152B of the *Roads Act 1993*. In accordance with section 152H of that Act, the road comprised therein has ceased to be a Crown road and the rights of passage and access that previously existed in relation to the road are extinguished. Upon disposal, title to the land, comprising the former Crown road, is transferred to freehold.

The Hon Melinda Pavey, MP Minister for Water, Property & Housing

DESCRIPTION

Parish - Mooball; County - Rous

Land District – Murwillumbah; LGA – Tweed

Road Disposed: Lot 1 DP 1253846

File No: 18/09792

(n2019-3990)

Section 152B Roads Act 1993

The road hereunder described has been disposed of under section 152B of the *Roads Act 1993*. In accordance with section 152H of that Act, the road comprised therein has ceased to be a Crown road and the rights of passage and access that previously existed in relation to the road are extinguished. Upon disposal, title to the land, comprising the former Crown road, is transferred to freehold.

The Hon Melinda Pavey, MP Minister for Water, Property & Housing

DESCRIPTION

Parish – Acacia; County – Buller

Land District – Tenterfield; LGA – Tenterfield

Road Disposed: Lot 2 DP 1252754

File No: 16/07138

(n2019-3991)

NOTIFICATION OF DISPOSAL OF A CROWN ROAD

Section 152B Roads Act 1993

The road hereunder described has been disposed of under section 152B of the *Roads Act 1993*. In accordance with section 152H of that Act, the road comprised therein has ceased to be a Crown road and the rights of passage and access that previously existed in relation to the road are extinguished. Upon disposal, title to the land, comprising the former Crown road, is transferred to freehold.

The Hon Melinda Pavey, MP Minister for Water, Property & Housing

DESCRIPTION

Parish – Kangaloon; County – Camden

Land District – Moss Vale; LGA – Wingecarribee

Road Disposed: Lot 2 DP 1252856

File No: 19/00382

(n2019-3992)

ROADS ACT 1993

ORDER

Transfer of Crown Road to a Council

In pursuance of the provisions of Section 152I of the *Roads Act 1993*, the Crown road specified in Schedule 1 is transferred to the roads authority specified in Schedule 2 hereunder as from the date of publication of this notice and as from that date the road specified in Schedule 1 ceases to be a Crown road.

The Hon Melinda Pavey, MP Minister for Water, Property and Housing

SCHEDULE 1

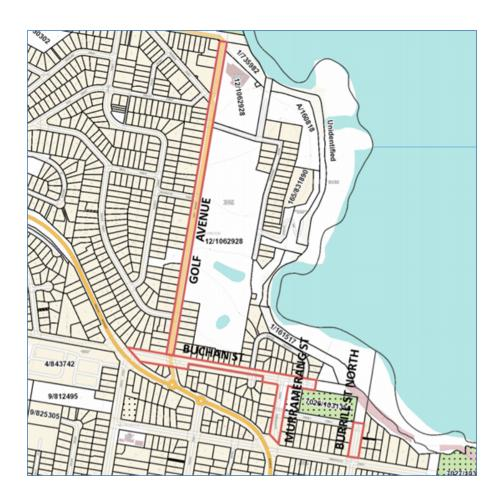
Parish: Ulladulla
Town: Ulladulla (pt)
County: St Vincent
Land District: Nowra

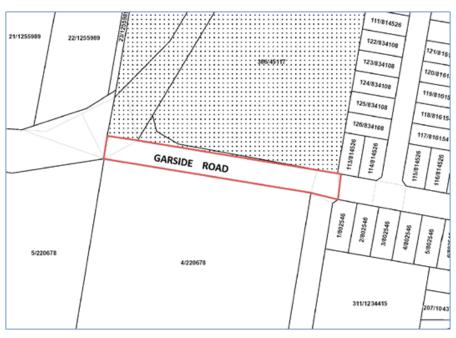
LGA: Shoalhaven City Council

DESCRIPTION: Crown roads known as Golf Avenue, Buchan Street (pt), Burril St North (pt),

Murramerang Street and Garside Road in the localities of Mollymook, Ulladulla and

Mollymook Beach and as shown by red edge on the 2 diagrams below.





Roads Authority: Shoalhaven City Council Council's Ref: 2921E (D18/40008)

DoI-Lands & Water Ref: 19/10557

(n2019-3993)

Section 152B Roads Act 1993

The road hereunder described has been disposed of under section 152B of the *Roads Act 1993*. In accordance with section 152H of that Act, the road comprised therein has ceased to be a Crown road and the rights of passage and access that previously existed in relation to the road are extinguished. Upon disposal, title to the land, comprising the former Crown road, is transferred to freehold.

The Hon Melinda Pavey, MP Minister for Water, Property & Housing

DESCRIPTION

Parish – Towarri; County – Buckland Land District – Quirindi; LGA – Liverpool Plains

Road Disposed: Lot 1 DP 1255240

File No: 12/04949

(n2019-3994)

NOTIFICATION OF DISPOSAL OF A CROWN ROAD

Section 152B Roads Act 1993

The road hereunder described has been disposed of under section 152B of the *Roads Act 1993*. In accordance with section 152H of that Act, the road comprised therein has ceased to be a Crown road and the rights of passage and access that previously existed in relation to the road are extinguished. Upon disposal, title to the land, comprising the former Crown road, is transferred to freehold.

The Hon Melinda Pavey, MP Minister for Water, Property & Housing

DESCRIPTION

Parish – Cambewarra; County – Camden Land District – Nowra; LGA – Shoalhaven

Road Disposed: Lot 2 DP 1256061

File No: 19/04357

(n2019-3995)

NOTIFICATION OF DISPOSAL OF A CROWN ROAD

Section 152B Roads Act 1993

The road hereunder described has been disposed of under section 152B of the *Roads Act 1993*. In accordance with section 152H of that Act, the road comprised therein has ceased to be a Crown road and the rights of passage and access that previously existed in relation to the road are extinguished. Upon disposal, title to the land, comprising the former Crown road, is transferred to freehold.

The Hon Melinda Pavey, MP Minister for Water, Property & Housing

DESCRIPTION

Parish – Bolivia; County – Clive

Land District - Tenterfield; LGA - Tenterfield

Road Disposed: Lot 2 DP 1255693

File No: 18/02512

(n2019-3996)

ROADS ACT 1993

ORDER

Transfer of Crown Road to a Council

In pursuance of the provisions of Section 152I of the *Roads Act 1993*, the Crown road specified in Schedule 1 is transferred to the roads authority specified in Schedule 2 hereunder as from the date of publication of this notice and as from that date the road specified in Schedule 1 ceases to be a Crown road.

The Hon. Melinda Pavey, MP Minister for Water, Property and Housing

SCHEDULE 1

Parish: Coff

County: Fitzroy

Land District: Bellingen

LGA: Coffs Harbour

DESCRIPTION: Crown public road at Coffs Harbour, known as Riding Lane shown by red on diagram

below and adjoining Lot 1 DP 1220675, Lot 8 Sec 6 DP 758258, and Lot 1 and Lot 2 DP

566885 at Coffs Harbour.

SCHEDULE 2

Roads Authority: Coffs Harbour City Council
Council's Ref: Civic and Cultural Space Project

DPIE – Lands & Water Ref: W6153931, 19/10829



(n2019-3997)

NOTIFICATION OF DISPOSAL OF A CROWN ROAD

Section 152B Roads Act 1993

The road hereunder described has been disposed of under section 152B of the *Roads Act 1993*. In accordance with section 152H of that Act, the road comprised therein has ceased to be a Crown road and the rights of passage and access that previously existed in relation to the road are extinguished. Upon disposal, title to the land, comprising the former Crown road, is transferred to freehold.

Parish – Bramah; County – King Land District – Boorowa; LGA – Hilltops

Road Disposed: Lot 2 DP 1245400

File No: 17/11692

(n2019-3998)

NOTIFICATION OF DISPOSAL OF A CROWN ROAD

Section 152B Roads Act 1993

The road hereunder described has been disposed of under section 152B of the *Roads Act 1993*. In accordance with section 152H of that Act, the road comprised therein has ceased to be a Crown road and the rights of passage and access that previously existed in relation to the road are extinguished. Upon disposal, title to the land, comprising the former Crown road, is transferred to freehold.

The Hon Melinda Pavey, MP Minister for Water, Property & Housing

DESCRIPTION

Parish – Yarrcalkiarra; County – Drake Land District – Grafton; LGA – Clarence Valley

Road Disposed: Lot 1 DP 1242619

File No: 17/06053

(n2019-3999)

NOTIFICATION OF DISPOSAL OF A CROWN ROAD

Section 152B Roads Act 1993

The road hereunder described has been disposed of under section 152B of the *Roads Act 1993*. In accordance with section 152H of that Act, the road comprised therein has ceased to be a Crown road and the rights of passage and access that previously existed in relation to the road are extinguished. Upon disposal, title to the land, comprising the former Crown road, is transferred to freehold.

The Hon Melinda Pavey, MP Minister for Water, Property & Housing

DESCRIPTION

Parishes – Yarrcalkiarra, Pucka, Hassan; County – Drake Land District – Grafton; LGA – Clarence Valley

Road Disposed: Lot 2 DP 1242619

File No: 17/06051

(n2019-4000)

NOTIFICATION OF DISPOSAL OF A CROWN ROAD

Section 152B Roads Act 1993

The road hereunder described has been disposed of under section 152B of the *Roads Act 1993*. In accordance with section 152H of that Act, the road comprised therein has ceased to be a Crown road and the rights of passage and access that previously existed in relation to the road are extinguished. Upon disposal, title to the land, comprising the former Crown road, is transferred to freehold.

Parish – Cudgel; County – Cooper Land District – Yanco; LGA – Leeton

Road Disposed: Lot 1 DP 1255658

File No: 13/13993

(n2019-4001)

NOTIFICATION OF DISPOSAL OF A CROWN ROAD

Section 152B Roads Act 1993

The road hereunder described has been disposed of under section 152B of the *Roads Act 1993*. In accordance with section 152H of that Act, the road comprised therein has ceased to be a Crown road and the rights of passage and access that previously existed in relation to the road are extinguished. Upon disposal, title to the land, comprising the former Crown road, is transferred to freehold.

The Hon Melinda Pavey, MP Minister for Water, Property & Housing

DESCRIPTION

Parishes – Pucka, Hassan; County – Drake Land District – Grafton; LGA – Clarence Valley

Road Disposed: Lots 3-5 DP 1242619

File No: 17/06049

(n2019-4002)

NOTIFICATION OF DISPOSAL OF A CROWN ROAD

Section 152B Roads Act 1993

The road hereunder described has been disposed of under section 152B of the *Roads Act 1993*. In accordance with section 152H of that Act, the road comprised therein has ceased to be a Crown road and the rights of passage and access that previously existed in relation to the road are extinguished. Upon disposal, title to the land, comprising the former Crown road, is transferred to freehold.

The Hon Melinda Pavey, MP Minister for Water, Property & Housing

DESCRIPTION

Parish – Pucka; County – Drake

Land District - Grafton; LGA - Clarence Valley

Road Disposed: Lot 6 DP 1242619, Lots 8-9 DP 1243202

File No: 17/11178

(n2019-4003)

NOTIFICATION OF DISPOSAL OF A CROWN ROAD

Section 152B Roads Act 1993

The road hereunder described has been disposed of under section 152B of the *Roads Act 1993*. In accordance with section 152H of that Act, the road comprised therein has ceased to be a Crown road and the rights of passage and access that previously existed in relation to the road are extinguished. Upon disposal, title to the land, comprising the former Crown road, is transferred to freehold.

Parish – Nirranda; County – Canbelego Land District – Nyngan; LGA – Bogan

Road Disposed: Lot 1 DP 1241664

File No: 17/10422

(n2019-4004)

NOTIFICATION OF DISPOSAL OF A CROWN ROAD

Section 152B Roads Act 1993

The road hereunder described has been disposed of under section 152B of the *Roads Act 1993*. In accordance with section 152H of that Act, the road comprised therein has ceased to be a Crown road and the rights of passage and access that previously existed in relation to the road are extinguished. Upon disposal, title to the land, comprising the former Crown road, is transferred to freehold.

The Hon Melinda Pavey, MP Minister for Water, Property & Housing

DESCRIPTION

Parish – Loadstone; County – Rous Land District – Casino; LGA – Kyogle

Road Disposed: Lot 1 DP 1208371

File No: 10/06786

(n2019-4005)

NOTIFICATION OF DISPOSAL OF A CROWN ROAD

Section 152B Roads Act 1993

The road hereunder described has been disposed of under section 152B of the *Roads Act 1993*. In accordance with section 152H of that Act, the road comprised therein has ceased to be a Crown road and the rights of passage and access that previously existed in relation to the road are extinguished. Upon disposal, title to the land, comprising the former Crown road, is transferred to freehold.

The Hon Melinda Pavey, MP Minister for Water, Property & Housing

DESCRIPTION

Parishes – Newton Boyd, Henry; County – Gresham Land District – Glen Innes; LGA – Clarence Valley

Road Disposed: Lot 2 DP 1237513

File No: 17/02475

(n2019-4006)

NOTIFICATION OF DISPOSAL OF A CROWN ROAD

Section 152B Roads Act 1993

The road hereunder described has been disposed of under section 152B of the *Roads Act 1993*. In accordance with section 152H of that Act, the road comprised therein has ceased to be a Crown road and the rights of passage and access that previously existed in relation to the road are extinguished. Upon disposal, title to the land, comprising the former Crown road, is transferred to freehold.

Parish - Turee; County - Bligh

Land District – Dunedoo; LGA – Warrumbungle

Road Disposed: Lot 1 DP 1255952

File No: 14/03774

(n2019-4007)

NOTIFICATION OF DISPOSAL OF A CROWN ROAD

Section 152B Roads Act 1993

The road hereunder described has been disposed of under section 152B of the *Roads Act 1993*. In accordance with section 152H of that Act, the road comprised therein has ceased to be a Crown road and the rights of passage and access that previously existed in relation to the road are extinguished. Upon disposal, title to the land, comprising the former Crown road, is transferred to freehold.

The Hon Melinda Pavey, MP Minister for Water, Property & Housing

DESCRIPTION

Parish - Collier; County - Bligh

Land District - Dunedoo; LGA - Warrumbungle

Road Disposed: Lot 4 DP 1256557 subject to easement created by Deposited Plan 1256557

File No: 18/05437

(n2019-4008)

NOTIFICATION OF DISPOSAL OF A CROWN ROAD

Section 152B Roads Act 1993

The road hereunder described has been disposed of under section 152B of the *Roads Act 1993*. In accordance with section 152H of that Act, the road comprised therein has ceased to be a Crown road and the rights of passage and access that previously existed in relation to the road are extinguished. Upon disposal, title to the land, comprising the former Crown road, is transferred to freehold.

The Hon Melinda Pavey, MP Minister for Water, Property & Housing

DESCRIPTION

Parish - Erudgere; County - Wellington

Land District - Dubbo; LGA - Mid-Western Regional

Road Disposed: Lot 1 DP 1257724 subject to easement created by Deposited Plan 1257724

File No: 17/09497

(n2019-4009)

NOTIFICATION OF DISPOSAL OF A CROWN ROAD

Section 152B Roads Act 1993

The road hereunder described has been disposed of under section 152B of the *Roads Act 1993*. In accordance with section 152H of that Act, the road comprised therein has ceased to be a Crown road and the rights of passage and access that previously existed in relation to the road are extinguished. Upon disposal, title to the land, comprising the former Crown road, is transferred to freehold.

Parish – Barnett; County – King Land District – Boorowa; LGA – Hilltops

Road Disposed: Lot 1 DP 1252927

File No: 17/07979

(n2019-4010)

REVOCATION OF RESERVATION OF CROWN LAND

Pursuant to section 2.11 of the Crown Land Management Act 2016, the reservation of Crown land specified in Column 1 of the following Schedule is revoked to the extent specified opposite in Column 2 of the Schedule.

The Hon Melinda Pavey, MP

Minister for Water, Property & Housing

Schedule

Column 1 Column 2

Land District: Inverell The part being

Local Government Area: Inverell Shire Council Whole Lot: Lot 603 DP 753287 Locality: Inverell Area: about 2468 square metres

Parish Inverell County Gough

Reserve No. 96477

Public Purpose: future public requirements

Notified: 26 November 1982 File Reference: 07/2814

(n2019-4011)

CROWN LAND MANAGEMENT ACT 2016

APPOINTMENT OF STATUTORY LAND MANAGER BOARD MEMBERS

Pursuant to clause 4(1) of Schedule 5 to the Crown Land Management Act 2016, the persons specified in Column 1 of the Schedule hereunder are appointed, for the terms of office specified in that Column, as board members for the statutory land manager specified opposite in Column 2, which has been appointed as Crown land manager of the land referred to in Column 3 of the Schedule.

It is a condition of the appointment that the board member must comply with the Department of Industry Crown reserve code of conduct: For non-council Crown land managers and commons trusts (as may be amended or replaced from time to time).

The Hon Melinda Pavey, MP Minister for Water, Property & Housing

Schedule

Column 1 Column 2 Column 3

Anthony John Lynn (re-appointment) Glen Innes Showground Dedication No. 510036 Land Manager Public Purpose: showground Michael John Norton (re-appointment)

Notified: 22 May 1877 Pauline Josephine Smith (re-appointment)

File Reference: AE81R11 Philip Andrew Lynn (new member)

Patric Michael Christopher Millar (re-appointment)

Josephine Cameron (re-appointment)

Barbara Kae Klingner (re-appointment)

For a term commencing 16th January 2020 and expiring 15th January 2025.

(n2019-4012)

DISSOLUTION OF STATUTORY LAND MANAGER

Pursuant to clause 34(1) of Schedule 5 of the *Crown Land Management Act 2016*, the statutory land manager specified in Column 1 of the Schedule hereunder, which was established in respect of the reserve specified opposite thereto in Column 2 of the Schedule, is dissolved.

The Hon Melinda Pavey, MP Minister for Water, Property and Housing

Schedule

Column 1	Column 2
Tarana Public Recreation Reserve Land Manager	Reserve No. 60138
	Public Purpose: public recreation
	Notified: 25 Nov 1927
Note: All assets, rights and liabilities of this statutory land manager are transferred to Tarana Valley Community Group Incorporated.	File Reference: OE80R171-003

(n2019-4013)

APPOINTMENT OF CROWN LAND MANAGER

Pursuant to clause 3.3 of Part 3 to the *Crown Land Management Act 2016*, the persons specified in Column 1 of the Schedule hereunder are appointed, for the terms of office specified in that Column, as Crown land manager of the land referred to in Column 2 of the Schedule.

It is a condition of the appointment that the employees, contractors, volunteers and board members of the appointed organisation specified in Column 1 must comply with the Department of Industry *Crown reserve code of conduct:* for non-council Crown land managers and commons trusts (as may be amended or replaced from time to time) when performing duties as Crown land manager.

The Hon Melinda Pavey, MP Minister for Water, Property and Housing

Schedule

Column 1	Column 2
Tarana Valley Community Group Incorporated	Reserve No. 60138
ABN: 94 604 543 434	Public Purpose: public recreation Notified: 25 Nov 1927
For a term commencing the date of this notice	File Reference: OE80R171-003

(n2019-4014)

CROWN LAND MANAGEMENT ACT 2016

APPOINTMENT OF STATUTORY LAND MANAGER BOARD MEMBERS

Pursuant to clause 4(1) of Schedule 5 to the *Crown Land Management Act 2016*, the persons specified in Column 1 of the Schedule hereunder are appointed, for the terms of office specified in that Column, as board members for the statutory land manager specified opposite in Column 2, which has been appointed as Crown land manager of the land referred to in Column 3 of the Schedule.

It is a condition of the appointment that the board member must comply with the Department of Industry *Crown reserve code of conduct: For non-council Crown land managers and commons trusts* (as may be amended or replaced from time to time).

Schedule

Column 1

Katherine Maree Harley (re-appointment)

Sandra Gai Noonan (re-appointment)

Mollie Rose Harley (new member)

Richard John Harley (re-appointment)

Column 2

Bobadah Public Hall Land Manager

Column 3

Reserve No. 67600 Public Purpose: public hall Notified: 13 May 1938

File Reference: DB81R13

For a term commencing 5th March 2020 and expiring 4th March 2025.

Schedule

Column 1

Hudson Allan Sim (new member)

Guy Rodney Sim (new member)

Column 2

Running Stream Recreation Reserve Land Manager

Column 3

Reserve No. 37372 Public Purpose: public recreation

Notified: 12 March 1904

File Reference: OE80R121-004

For a term commencing the date of this notice and expiring 31st December 2022.

(n2019-4015)

ERRATUM

In the Government Gazette notice of the 13 December 2019, Folio 5662 under the heading of 'APPOINTMENT OF STATUTORY LAND MANAGER BOARD MEMBERS' under Column 2 the word 'Reseve' should read 'Reserve'.

The Hon Melinda Pavey MP Minister for Water, Property and Housing

(n2019-4016)

ERRATUM

In the Government Gazette notice of the 13 December 2019, Folio 5663, Tarcutta Memorial Hall Land Manager, under the heading of 'APPOINTMENT OF STATUTORY LAND MANAGER BOARD MEMBERS' under Column 3 the word 'Reserve' should read 'Dedication'.

The Hon Melinda Pavey MP Minister for Water, Property and Housing

(n2019-4017)

CROWN LAND MANAGEMENT ACT 2016

APPOINTMENT OF STATUTORY LAND MANAGER BOARD MEMBERS

Pursuant to clause 4(1) of Schedule 5 to the Crown Land Management Act 2016, the persons specified in Column 1 of the Schedule hereunder are appointed, for the terms of office specified in that Column, as board members for the statutory land manager specified opposite in Column 2, which has been appointed as Crown land manager of the land referred to in Column 3 of the Schedule.

It is a condition of the appointment that the board member must comply with the Department of Industry Crown reserve code of conduct: For non-council Crown land managers and commons trusts (as may be amended or replaced from time to time).

Schedule

Column 1

Column 2

Column 3

Anne-Maree Kropp (re-appointment)

Tabulam Public Hall Reserve Land Manager Reserve No. 54399 Public Purpose: public hall Notified: 28 January 1921

For a term commencing the date of this notice and expiring 21st November 2024.

File Reference: 09/08518

(n2019-4018)

CROWN LAND MANAGEMENT ACT 2016

APPOINTMENT OF STATUTORY LAND MANAGER BOARD MEMBERS

Pursuant to clause 4(1) of Schedule 5 to the *Crown Land Management Act 2016*, the persons specified in Column 1 of the Schedule hereunder are appointed, for the terms of office specified in that Column, as board members for the statutory land manager specified opposite in Column 2, which has been appointed as Crown land manager of the land referred to in Column 3 of the Schedule.

It is a condition of the appointment that the board member must comply with the Department of Industry Crown reserve code of conduct: For non-council Crown land managers and commons trusts (as may be amended or replaced from time to time).

The Hon Melinda Pavey, MP Minister for Water, Property & Housing

Schedule

Column 1

Daniel Watson Parker (re-appointment)

Kevin James Donaghy (re-appointment)

Matthew Peter Painter (re-appointment)

Christopher John Simpson (re-appointment)

Paul Ashton Anderson (re-appointment)

Robert Ian James (new member)

Vickie Gordon (re-appointment)

Column 2

Kyogle Showground And Public Recreation Land Manager Column 3

Dedication No. 540086 Public Purpose: public recreation,

showground

Notified: 24 November 1972

File Reference: 09/15552

For a term commencing the date of this notice and expiring 19th December 2024.

(n2019-4019)

CROWN LAND MANAGEMENT ACT 2016

APPOINTMENT OF STATUTORY LAND MANAGER BOARD MEMBERS

Pursuant to clause 4(1) of Schedule 5 to the *Crown Land Management Act 2016*, the persons specified in Column 1 of the Schedule hereunder are appointed, for the terms of office specified in that Column, as board members for the statutory land manager specified opposite in Column 2, which has been appointed as Crown land manager of the land referred to in Column 3 of the Schedule.

It is a condition of the appointment that the board member must comply with the Department of Industry Crown reserve code of conduct: For non-council Crown land managers and commons trusts (as may be amended or replaced from time to time).

Schedule

Column 1

Graham Cecil Mansfield (re-appointment) Christine May Dufty (re-appointment) Peter Falla (re-appointment)

Column 2

Mount George School Of Arts Reserve No. 1035888 Reserve Land Manager

Column 3

Public Purpose: community

purposes

Notified: 13 July 2012

File Reference: TE88R35

For a term commencing the date of this notice and expiring 19th December 2024.

(n2019-4020)

CROWN LAND MANAGEMENT ACT 2016

APPOINTMENT OF STATUTORY LAND MANAGER BOARD MEMBERS

Pursuant to clause 4(1) of Schedule 5 to the Crown Land Management Act 2016, the persons specified in Column 1 of the Schedule hereunder are appointed, for the terms of office specified in that Column, as board members for the statutory land manager specified opposite in Column 2, which has been appointed as Crown land manager of the land referred to in Column 3 of the Schedule.

It is a condition of the appointment that the board member must comply with the Department of Industry Crown reserve code of conduct: For non-council Crown land managers and commons trusts (as may be amended or replaced from time to time).

The Hon Melinda Pavey, MP Minister for Water, Property & Housing

Schedule

Column 1
Martin James Brennan (re-appointment)
Stephen Bradshaw (re-appointment)
Anthony Michael Nobilo (re-appointment)
Lloyd Ashley Finlay (re-appointment)
Brian Dampney (re-appointment)

For a term commencing 12th February 2020 and expiring 11th February 2025. Maules Creek Public Recreation Reserve Land

Column 2

Manager

Column 3

Public Purpose: public recreation

Notified: 8 March 1911

Reserve No. 67034

Reserve No. 46384

Public Purpose: public recreation

Notified: 8 October 1937

File Reference: 13/12174

(n2019-4021)

CROWN LAND MANAGEMENT ACT 2016

Notice of Approved Native Title Manager Training

I, Melinda Pavey, Minister for Water, Property and Housing, pursuant to section 8.2 of the Crown Land Management Act 2016, hereby approve the training listed in Schedule 1 as training a person must have to act as a native title manager for the purposes of Part 8 of the Crown Land Management Act 2016.

The Hon Melinda Pavey Minister for Water, Property and Housing

Schedule 1

Completion of introductory native title manager training delivered by the NSW Department of Planning, Industry and Environment.

(n2019-4022)

CROWN LAND MANAGEMENT ACT 2016

APPOINTMENT OF STATUTORY LAND MANAGER BOARD MEMBERS

Pursuant to clause 4(1) of Schedule 5 to the *Crown Land Management Act 2016*, the persons specified in Column 1 of the Schedule hereunder are appointed, for the terms of office specified in that Column, as board members for the statutory land manager specified opposite in Column 2, which has been appointed as Crown land manager of the land referred to in Column 3 of the Schedule.

It is a condition of the appointment that the board member must comply with the Department of Industry *Crown reserve code of conduct: For non-council Crown land managers and commons trusts* (as may be amended or replaced from time to time).

The Hon Melinda Pavey, MP Minister for Water, Property & Housing

Schedule

Column 2 Column 1 Column 3 Hugh Bradley Gould (new member) Hartley Vale Mount Reserve No. 1001391 Public Purpose: heritage purposes, Blaxland Reserve Land David Henry Hirsch (new member) Manager public recreation Margaret Dorothy Combs Oam (re-appointment) Notified: 4 September 1998 Geoffrey William Dreves (new member) Reserve No. 190007 Frances Therese Leighton (new member) Public Purpose: preservation of graves Winston Glyn Jones (new member) Notified: 29 August 1986 Krystina Dorothy Campbell (re-appointment) File Reference: OE91R17-002 For a term commencing the date of this notice

(n2019-4023)

CROWN LAND MANAGEMENT ACT 2016

APPOINTMENT OF STATUTORY LAND MANAGER BOARD MEMBERS

Pursuant to clause 4(1) of Schedule 5 to the *Crown Land Management Act 2016*, the persons specified in Column 1 of the Schedule hereunder are appointed, for the terms of office specified in that Column, as board members for the statutory land manager specified opposite in Column 2, which has been appointed as Crown land manager of the land referred to in Column 3 of the Schedule.

It is a condition of the appointment that the board member must comply with the Department of Industry *Crown reserve code of conduct: For non-council Crown land managers and commons trusts* (as may be amended or replaced from time to time).

The Hon Melinda Pavey, MP Minister for Water, Property & Housing

and expiring 19th December 2024.

Schedule

Column 2

Column 2

Column 3

Donna Maree Thomson (re-appointment)
Daniel Lee McDonnell (re-appointment)
Bradley Robert Thomson (re-appointment)

For a term commencing 16th January 2020 and expiring 15th January 2025.

Column 2

Adelong Crossing Park Land
Manager

Public Purpose: public recreation
Notified: 26 March 1886

File Reference: WA82R85-02

Schedule

Column 1

Daniel Lee McDonnell (new member)

Maxine Lee Hayes (new member)

Elizabeth Kate Lenehan (re-appointment)

Shane Ian Piper (new member)

Darrell Charles Edwards (re-appointment)

James Guy Saunderson (new member)

For a term commencing the date of this notice and expiring 19th December 2024.

Column 2

Gundagai Racecourse And Showground Land Manager Column 3

Dedication No. 620068 Public Purpose: racecourse,

showground

Notified: 11 September 1901

File Reference: WA80R117-05

Schedule

Column 1

Kim Maree Kendell (re-appointment)

For a term commencing the date of this notice and expiring 30th November 2024.

Column 2

Tarcutta Memorial Hall Land

Manager

Column 3

Dedication No. 620070 Public Purpose: public hall site Notified: 10 June 1927

File Reference: WA82R96-02

Schedule

Column 1

Trevor Howard (re-appointment)
Peter Campbell Lawson (re-appointment)

Column 2

Book Book Recreation Reserve Land Manager

Column 3

Reserve No. 55051 Public Purpose: public recreation Notified: 23 December 1921

File Reference: WA79R8-02

For a term commencing the date of this notice and expiring 19th December 2024.

(n2019-4024)

CROWN LAND MANAGEMENT ACT 2016

APPOINTMENT OF STATUTORY LAND MANAGER BOARD MEMBERS

Pursuant to clause 4(1) of Schedule 5 to the *Crown Land Management Act 2016*, the persons specified in Column 1 of the Schedule hereunder are appointed, for the terms of office specified in that Column, as board members for the statutory land manager specified opposite in Column 2, which has been appointed as Crown land manager of the land referred to in Column 3 of the Schedule.

It is a condition of the appointment that the board member must comply with the Department of Industry Crown reserve code of conduct: For non-council Crown land managers and commons trusts (as may be amended or replaced from time to time).

The Hon Melinda Pavey, MP Minister for Water, Property & Housing

Schedule

Column 1

John William McLean (re-appointment) Darryl John Martin (re-appointment) Gregory Edward Smith (re-appointment) Craig Stanley Allen (re-appointment)

For a term commencing the date of this notice and expiring 19th December 2024.

Column 2

Tullamore Racecourse Land Reserve No. 62325 Manager

Public Purpose: racecourse

Notified: 7 November 1930

Column 3

File Reference: OE81R45-002

Schedule

Column 1

Trevor John Taylor (re-appointment) Christopher Colin Causer (re-appointment) Cherie Michelle Edgerton (re-appointment)

Veselinka Dmitrovic-Gregory (re-appointment)

For a term commencing 22nd January 2020 and expiring 21st January 2025.

Column 2

Quandialla Showground Reserve No. 60583 Land Manager

Public Purpose: public recreation,

Column 3

showground

Notified: 13 July 1928

File Reference: OE80R233-005

(n2019-4025)

NOTIFICATION OF DISPOSAL OF A CROWN ROAD

Section 152B Roads Act 1993

The road hereunder described has been disposed of under section 152B of the Roads Act 1993. In accordance with section 152H of that Act, the road comprised therein has ceased to be a Crown road and the rights of passage and access that previously existed in relation to the road are extinguished. Upon disposal, title to the land, comprising the former Crown road, is transferred to freehold.

The Hon Melinda Pavey, MP Minister for Water, Property & Housing

DESCRIPTION

Parish - Bolaro; County - Lincoln Land District – Dubbo; LGA – Warrumbungle

Road Disposed: Lot 1 DP 854579, Lot 1 DP 1258524

File No: 12/07280

(n2019-4026)

ALTERATION OF PURPOSE/CONDITIONS OF A WESTERN LANDS LEASE

It is hereby notified that in pursuance of the provisions of Schedule 3, Clause 17 (6) of the Crown Land Management Act 2016, the purpose and conditions of the undermentioned Western Lands Lease have been altered as shown.

The Hon. Melinda Pavey, M.P. Minister for Water, Property and Housing

Administrative District - Balranald

Shire - Balranald, County - Taila

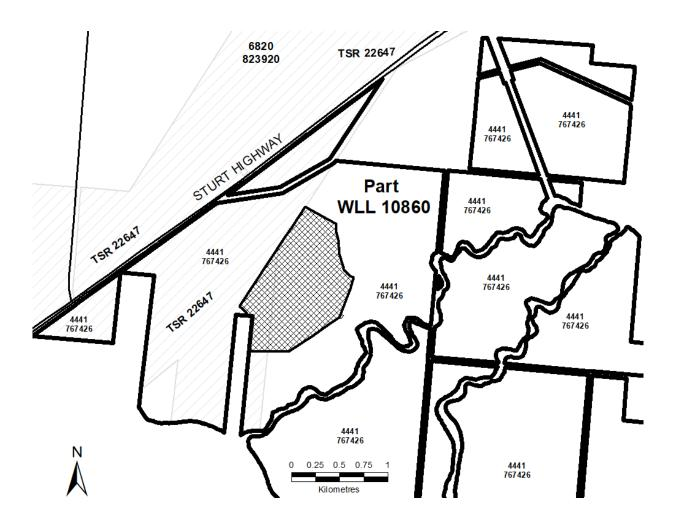
The purpose of Western Lands Lease 10860, being the land contained within Folio Identifier 4441/767426 has been altered from "Grazing" to "Grazing & Cultivation" effective from 19 December 2019.

As a consequence of the alteration of purpose/conditions rent will be assessed annually in line with the Western Lands Act 1901 and Regulations.

The conditions have been altered by the inclusion of the special conditions following.

SPECIAL CONDITIONS ATTACHED TO WESTERN LANDS LEASE 10860.

- 1. The lease shall only be used for the purpose of Grazing & Cultivation (Irrigated).
- 2. The lessee must ensure that every contractor and/or other persons involved in the cultivation authorised by this Change of Lease Purpose (COLP) are aware of the approved grazing and cultivation boundaries as shown on the diagram below.
- 3. A registered Aboriginal Heritage Site has been identified within the lease area. Damage or destruction of the site is an offence under the *National Parks & Wildlife Act 1974*. The lessee is to contact Office of Environment and Heritage, Heritage Databases, Operations Division to discuss what action (if any) needs to be taken to protect the site.
- 3. Sandhill's and other soils with a surface texture of loamy sand or coarser shall be left uncultivated unless specifically approved by the Department.
- 3. Texture contrast (or duplex) soils are soil types which have a sandy to loamy topsoil abruptly overlying a clay subsoil and are prone to scalding (producing claypans and hummocks). Land within 60 metres of any texture contrast or duplex soil area shall not be cultivated except in accordance with a plan approved by the Department.
- 4. Areas with a slope greater than 2% shall not be cultivated until any soil conservation measures documented in a plan approved by the Department have been implemented at the lessee's expense.
- 5. Incised drainage lines, other than man-made structures, which carry water after storms shall be left uncultivated in the channels and for a distance of at least 20 metres on either side of the banks of the channels except when the Department specifies otherwise.
- 6. The lessee shall ensure a monitoring regime of piezometers is established, in consultation with a suitably qualified engineer, to detect water logging of soils, rising salt levels in soils and/or rising groundwater levels.
- 7. The lessee shall undertake any appropriate measures at his/her own expense, ordered by the Department to provide rehabilitate and degraded cultivated areas.
- 8. The lessee shall establish windbreaks at his/her own expense as may be ordered by the Department to provide adequate protection of the soil.
- 9. The lessee shall ensure cultivation and cropping do not alter the natural flood regime. Crops are not to be protected by levees.
- 10. The lessee shall ensure no tail water or drainage water run-off will escape onto adjoining lands.
- 11. The lessee is authorised to cultivate (Irrigate) an area of 93 hectares as shown cross-hatched on the diagram below.



File No: WLL10860-3

(n2019-4027)

CROWN LAND MANAGEMENT ACT 2016 NOTICE - CROWN LAND TO BE USED OR OCCUPIED FOR OTHER PURPOSE UNDER S 2.18(2)(b)

Pursuant to section 2.18(2)(b) of the Crown Land Management Act 2016, the Crown land specified in Column 2 of the following Schedule is proposed to be used or occupied under a relevant interest granted for the purpose(s) specified in Column 1 of the following Schedule.

The Hon. Robert Stokes, MP Minister for Planning and Public Spaces

Schedule

Column 2

Reserve No. 56146 Public Purpose: generally Notified: 11 May 1923 File Reference: 17/02842

Column 1

storage area (relevant interest - Metro Licence 613833) drainage (relevant interest - Metro Licence 613833)

Column 1

storage area (relevant interest - Metro Licence 613833) drainage (relevant interest - Metro Licence 613833)

Schedule

Column 2 Reserve No. 1011268

Public Purpose: future public requirements

Notified: 3 February 2006 File Reference: 17/11497

(n2019-4028)

CROWN LAND MANAGEMENT ACT 2016 NOTICE - CROWN LAND TO BE USED OR OCCUPIED FOR OTHER PURPOSE UNDER S 2.18(2)(b)

Pursuant to section 2.18(2)(b) of the Crown Land Management Act 2016, the Crown land specified in Column 2 of the following Schedule is proposed to be used or occupied under a relevant interest granted for the purpose(s) specified in Column 1 of the following Schedule.

The Hon Melinda Pavey, MP

Minister for Water, Property & Housing

Column 1

communication facilities (relevant interest - Licence 615435)

(relevant interest - Licence 615435)

Column 1

pump station

(relevant interest - Licence 611588)

sewerage pipeline

(relevant interest - Licence 611588)

Column 1

walkway

(relevant interest - Licence 610987)

Column 1

channel

(relevant interest - Licence 603076)

pump station

(relevant interest - Licence 603076)

(relevant interest - Licence 603076)

Column 1

residence

(relevant interest - Licence 597248)

recreation

(relevant interest - Licence 597248)

Column 1

(relevant interest - Licence 603737)

road construction

(relevant interest - Licence 603737)

Column 1

landing/platform

(relevant interest - Licence 602715)

pipeline

(relevant interest - Licence 602715)

pontoon

(relevant interest - Licence 602715)

Schedule

Column 2

Reserve No. 246

Public Purpose: recreation, trigonometrical purposes

Notified: 25 November 1885

File Reference: 08/6163

Schedule

Column 2

Reserve No. 755928

Public Purpose: future public requirements

Notified: 29 June 2007 File Reference: 19/07720

Schedule

Column 2

Reserve No. 755967

Public Purpose: future public requirements

Notified: 29 June 2007 File Reference: 19/07261

Schedule

Column 2

Reserve No. 97408 Public Purpose: access Notified: 31 August 1984

File Reference: 19/00967

Schedule

Column 2

Reserve No. 750152

Public Purpose: future public requirements

Notified: 29 June 2007 File Reference: 18/04545

Schedule

Column 2

Reserve No. 56671

Public Purpose: travelling stock Notified: 21 December 1923

File Reference: 19/01392

Schedule

Column 2

Reserve No. 751141

Public Purpose: future public requirements

Notified: 29 June 2007 File Reference: 19/00352 walkway

(relevant interest - Licence 602715)

Column 1

access

(relevant interest - Licence 603737)

road construction

(relevant interest - Licence 603737)

Column 1

access

(relevant interest - Licence 602525)

Column 1

grazing

(relevant interest - Licence 583643)

Column 1

walkway

(relevant interest - Licence 602252)

Column 1

irrigation channel

(relevant interest - Licence 603508)

Column 1

irrigation channel

(relevant interest - Licence 603502)

Column 1

pipeline

(relevant interest - Licence 603508)

irrigation channel

(relevant interest - Licence 603508)

Column 1

irrigation channel

(relevant interest - Licence 603509)

Schedule

Column 2

Reserve No. 1331

Public Purpose: travelling stock Notified: 15 January 1878 File Reference: 19/01392

Schedule

Column 2

Reserve No. 750015

Public Purpose: future public requirements

Notified: 29 June 2007 File Reference: 19/00285

Schedule

Column 2

Reserve No. 27144

Public Purpose: refuge in time of flood

Notified: 22 January 1898 File Reference: 17/05132

Schedule

Column 2

Reserve No. 88421

Public Purpose: soil conservation Notified: 10 December 1971 File Reference: 12/06401

Schedule

Column 2

Reserve No. 27150

Public Purpose: travelling stock Notified: 15 January 1898 File Reference: 19/01183

Schedule

Column 2

Reserve No. 27150

Public Purpose: travelling stock Notified: 15 January 1898 File Reference: 19/01176

Schedule

Column 2

Reserve No. 64264

Public Purpose: travelling stock Notified: 17 November 1933 File Reference: 19/01183

Schedule

Column 2

Reserve No. 27150

Public Purpose: travelling stock Notified: 15 January 1898 File Reference: 19/01184

Column 1

pipeline

(relevant interest - Licence 603509)

irrigation channel

(relevant interest - Licence 603509)

Column 1

irrigation channel

(relevant interest - Licence 603502)

pipeline

(relevant interest - Licence 603502)

Column 1

irrigation channel

(relevant interest - Licence 603508)

Column 1

storage area

(relevant interest - Licence 613753)

pump station

(relevant interest - Licence 613753)

access

(relevant interest - Licence 613753)

car park

(relevant interest - Licence 613753)

Column 1

pump station

(relevant interest - Licence 613753)

access

(relevant interest - Licence 613753)

car park

(relevant interest - Licence 613753)

storage area

(relevant interest - Licence 613753)

Column 1

grazing

(relevant interest - Licence 614005)

Column 1

walkway

(relevant interest - Licence 587926)

steps

(relevant interest - Licence 587926)

slipway

(relevant interest - Licence 587926)

ramp

(relevant interest - Licence 587926)

Schedule

Column 2

Reserve No. 64264

Public Purpose: travelling stock Notified: 17 November 1933 File Reference: 19/01184

Schedule

Column 2

Reserve No. 64264

Public Purpose: travelling stock Notified: 17 November 1933 File Reference: 19/01176

Schedule

Column 2

Reserve No. 68619

Public Purpose: travelling stock Notified: 1 September 1939 File Reference: 19/01183

Schedule

Column 2

Reserve No. 752033

Public Purpose: future public requirements

Notified: 29 June 2007 File Reference: 19/09596

Schedule

Column 2

Reserve No. 91278

Public Purpose: public pound purposes

Notified: 17 November 1978 File Reference: 19/09596

Schedule

Column 2

Reserve No. 97261 Public Purpose: access Notified: 18 May 1984

File Reference: 19/09950

Schedule

Column 2

Reserve No. 56146 Public Purpose: generally Notified: 11 May 1923 File Reference: 17/08176 pontoon (relevant interest - Licence 587926) deck (relevant interest - Licence 587926) boatshed (relevant interest - Licence 587926) wharf (relevant interest - Licence 579909) steps (relevant interest - Licence 579909) seawall (relevant interest - Licence 579909) reclamation (relevant interest - Licence 579909) landing/platform (relevant interest - Licence 579909) seawall (relevant interest - Licence 592571) reclamation (relevant interest - Licence 592571) ramp (relevant interest - Licence 592571) (relevant interest - Licence 603502) weir (relevant interest - Licence 603508) weir (relevant interest - Licence 603509) walkway (relevant interest - Licence 602715) pontoon (relevant interest - Licence 602715) pipeline (relevant interest - Licence 602715) landing/platform (relevant interest - Licence 602715)

Column 1

walkway

(relevant interest - Licence 587926)

steps

(relevant interest - Licence 587926)

slipway

(relevant interest - Licence 587926)

ramp

(relevant interest - Licence 587926) pontoon

(relevant interest - Licence 587926)

deck

(relevant interest - Licence 587926)

boatshed

(relevant interest - Licence 587926)

wharf

(relevant interest - Licence 579909) steps

(relevant interest - Licence 579909) seawall

(relevant interest - Licence 579909)

reclamation

(relevant interest - Licence 579909)

landing/platform

(relevant interest - Licence 579909)

seawall

(relevant interest - Licence 592571)

Schedule

Column 2

Reserve No. 1011268

Public Purpose: future public requirements

Notified: 3 February 2006 File Reference: 17/11676

reclamation (relevant interest - Licence 592571) ramp (relevant interest - Licence 592571) deck (relevant interest - Licence 592571) jetty (relevant interest - Licence 592571) (relevant interest - Licence 592571) (relevant interest - Licence 602252) weir (relevant interest - Licence 603502) weir (relevant interest - Licence 603508) weir (relevant interest - Licence 603509) walkway (relevant interest - Licence 602715) pontoon (relevant interest - Licence 602715) pipeline (relevant interest - Licence 602715) landing/platform (relevant interest - Licence 602715)

(n2019-4029)

Other Government Notices

ASSOCIATIONS INCORPORATION ACT 2009

Cancellation of registration pursuant to section 80

TAKE NOTICE that AL FITRA CENTRE INCORPORATED INC9896869 became registered under the Corporations Act 2001 as UMA HEALTH SERVICES LIMITED ACN 632 274 974, a company limited by guarantee, on 24 September 2019, and accordingly its registration under the Associations Incorporation Act 2009 is cancelled as of that date.

Diane Duggan
Delegate of the Commissioner,
NSW Fair Trading
17 December 2019

(n2019-4030)

ASSOCIATIONS INCORPORATION ACT 2009

Cancellation of incorporation pursuant to section 74

TAKE NOTICE that the incorporation of the following associations is cancelled by this notice pursuant to section 74 of the *Associations Incorporation Act 2009*.

ADOHTA – NSW INCORPORATED	Y2154341
BUDDHIST ARTS AND WELFARE ASSOCIATION INCORPORATED	INC9892419
COLOURED PENCIL COMMUNITY OF AUSTRALASIA INCORPORATED	INC1800204
LINCS VOLUNTEER SCHEME INCORPORATED	Y2830718
WILLIAMTOWN & SURROUNDS RESIDENTS ACTION GROUP INCORPORATED	INC1500443
WYNEDEN HALL COMMITTEE INC	Y1043800

Cancellation is effective as at the date of gazettal.

Dated this 18th day of December 2019.

Diane Duggan Delegate of the Commissioner NSW Fair Trading

(n2019-4031)

ASSOCIATIONS INCORPORATION ACT 2009

Cancellation of Registration pursuant to Section 76

TAKE NOTICE that the registration of the following associations is cancelled by this notice pursuant to section 76 of the *Associations Incorporation Act 2009*.

AUSTRALIAN CROATIAN FOLKLORE GROUP LINDO NSW INCORPORATED	INC9892803
BANYAMULENGE INTERNATIONAL ORGANISATION INCORPORATED	INC9891817
HARAKAT AL ISTIKLAL INCORPORATED	INC1200303

Cancellation is effective as at the date of gazettal.

Dated this 18th day of December 2019.

Diane Duggan Delegate of the Commissioner NSW Fair Trading

(n2019-4032)

CONSTITUTION ACT 1902

Ministerial arrangements for the Minister for Sport, Multiculturalism, Seniors and Veterans

Pursuant to section 36(3) of the *Constitution Act 1902*, Her Excellency the Governor, with the advice of the Executive Council, has revoked, on and from 31 December 2019, the authority given on 18 September 2019 for the Honourable Dr Geoffrey Lee MP to act for and on behalf of the Minister for Sport, Multiculturalism, Seniors and Veterans.

Dated: 18 December 2019

GLADYS BEREJIKLIAN, MP

Premier

(n2019-4033)

CONSTITUTION ACT 1902

Ministerial arrangements for the Minister for Sport, Multiculturalism, Seniors and Veterans

Pursuant to section 36 of the *Constitution Act 1902*, Her Excellency the Governor, with the advice of the Executive Council, has authorised the Honourable Damien Tudehope MLC to act for and on behalf of the Minister for Sport, Multiculturalism, Seniors and Veterans on and from 31 December 2019 to 12 January 2020, inclusive.

Dated: 18 December 2019

GLADYS BEREJIKLIAN, MP

Premier

(n2019-4034)

CONSTITUTION ACT 1902

Ministerial arrangements for the Minister for Sport, Multiculturalism, Seniors and Veterans

Pursuant to section 36 of the *Constitution Act 1902*, Her Excellency the Governor, with the advice of the Executive Council, has authorised the Honourable Dr Geoffrey Lee MP to act for and on behalf of the Minister for Sport, Multiculturalism, Seniors and Veterans, on and from 13 January 2020 until such time as the authorisation is revoked by the Governor pursuant to section 36(3) of the *Constitution Act 1902*.

Dated: 18 December 2019

GLADYS BEREJIKLIAN, MP

Premier

(n2019-4035)

CONSTITUTION ACT 1902

Ministerial arrangements for the Minister for Skills and Tertiary Education

Pursuant to section 36 of the *Constitution Act 1902*, Her Excellency the Governor, with the advice of the Executive Council, has authorised the Honourable Kevin Anderson MP to act for and on behalf of the Minister for Skills and Tertiary Education on and from 31 December 2019 to 12 January 2020, inclusive.

Dated: 18 December 2019

GLADYS BEREJIKLIAN, MP

Premier

(n2019-4036)

GEOGRAPHICAL NAMES ACT 1966

PURSUANT to the provisions of Section 8 of the *Geographical Names Act 1966*, the Geographical Names Board hereby notifies that it proposes to assign the names:

Bridge Park for a reserve bound by Ambrose Street and Wedd Street in the suburb of Oran Park.

Champions Park for a reserve located adjacent to The Northern Road from Holden Drive extending south to Dan Cleary Drive in the suburb of Oran Park.

Family Hill Park for a reserve bound by Evans Street and Carden Street in the suburb of Oran Park.

Grand Prix Park for a reserve bound by Peter Brock Drive and Leffler Street in the suburb of Oran Park.

Grandstand Park for a reserve bound by Grandstand Loop in the suburb of Oran Park.

Greenhills Reserve for a reserve located at the junction of Queen Street and Hillview Street in the suburb of Narellan.

Morton Reserve for a reserve located between Morton Terrace and Meehan Terrace in the suburb of Harrington Park.

Nugget Beames Reserve for a reserve located on Waterworth Drive in the suburb of Narellan Vale.

Roden Cutler Reserve for a reserve located at the intersection of Camden Bypass and Belgenny Avenue in the suburb of Camden.

Ron Dine Reserve for a reserve located adjacent to Matahill Creek and accessed via McCrae Drive and south of Burragorang Road in the suburb of Camden South.

Thomas Meehan Reserve for a reserve between Meehan Terrace and Halcyon Court in the suburb of Harrington Park.

Angus Park for a reserve proposed to be bounded by Charbray Loops, Dexter Street and Brahman Street in the suburb of Oran Park.

Hollywood Park bounded by Lillywhite Circuit, Richmond Road and Stratton Road in the suburb of Oran Park.

The position and extent for these features are recorded and shown within the Geographical Names Register of New South Wales. The proposal can be viewed and submissions lodged on the Geographical Names Board website at www.gnb.nsw.gov.au from 18 December 2019 to 25 January 2020. Alternatively, email submissions may be lodged with the Secretary, Geographical Names Board, at ss-gnb@customerservice.nsw.gov.au or written submissions mailed to 346 Panorama Ave, Bathurst, NSW 2795.

In accordance with Section 9 of the *Geographical Names Act 1966*, all submissions lodged may be subject to a Government Information (Public Access) application and may be viewed by a third party to assist the Board in considering this proposal.

NARELLE UNDERWOOD Chair Geographical Names Board PO Box 143 BATHURST NSW 2795

(n2019-4037)

GEOGRAPHICAL NAMES ACT 1966

PURSUANT to the provisions of Section 8 of the *Geographical Names Act 1966*, the Geographical Names Board hereby notifies that it proposes to assign the following reserve names in the suburb of Macquarie Park:

- Campbells Common located adjacent to Jarvis Circuit
- Tirriwan Reserve located on the corner of Halifax Street and Wicks Road

The position and extent for these features is recorded and shown within the Geographical Names Register of New South Wales. The proposal can be viewed and submissions lodged on the Geographical Names Board website at www.gnb.nsw.gov.au from 18 December 2019 to 24 January 2020. Alternatively, email submissions may be lodged with the Secretary, Geographical Names Board, at ss-gnb@customerservice.nsw.gov.au or written submissions mailed to 346 Panorama Ave, Bathurst, NSW 2795.

In accordance with Section 9 of the *Geographical Names Act 1966*, all submissions lodged may be subject to a Government Information (Public Access) application and may be viewed by a third party to assist the Board in considering this proposal.

NARELLE UNDERWOOD Chair Geographical Names Board PO Box 143 BATHURST NSW 2795

(n2019-4038)

GEOGRAPHICAL NAMES ACT 1966

PURSUANT to the provisions of Section 8 of the *Geographical Names Act 1966*, the Geographical Names Board hereby notifies that it proposes to assign the name:

Equality Green for an urban place comprising part Lot 1 DP874757 within Prince Alfred Park, in the suburb of Surry Hills.

The position and extent for this feature is recorded and shown within the Geographical Names Register of New South Wales. The proposal can be viewed, and submissions lodged on the Geographical Names Board website at www.gnb.nsw.gov.au from 17 December 2019 to 24 January 2020. Alternatively, email submissions may be lodged with the Secretary, Geographical Names Board, at ss-gnb@customerservice.nsw.gov.au or written submissions mailed to 346 Panorama Ave, Bathurst, NSW 2795.

In accordance with Section 9 of the *Geographical Names Act 1966*, all submissions lodged may be subject to a Government Information (Public Access) application and may be viewed by a third party to assist the Board in considering this proposal.

NARELLE UNDERWOOD Chair Geographical Names Board PO Box 143 BATHURST NSW 2795

(n2019-4039)

GEOGRAPHICAL NAMES ACT 1966

PURSUANT to the provisions of Section 8 of the *Geographical Names Act 1966*, the Geographical Names Board hereby notifies that it proposes to assign the name:

Baaka as a dual name for the geographical feature already named Darling River. The river commences near the town of Brewarrina and runs through to Bourke, Wilcannia, Menindee and Wentworth where it joins the Murray River.

The position and extent for this feature is recorded and shown within the Geographical Names Register of New South Wales. The proposal can be viewed and submissions lodged on the Geographical Names Board website at www.gnb.nsw.gov.au from 18 December 2019 to 28 January 2020. Alternatively, email submissions may be lodged with the Secretary, Geographical Names Board, at ss-gnb@customerservice.nsw.gov.au or written submissions mailed to 346 Panorama Ave, Bathurst, NSW 2795.

In accordance with Section 9 of the *Geographical Names Act 1966*, all submissions lodged may be subject to a Government Information (Public Access) application and may be viewed by a third party to assist the Board in considering this proposal.

NARELLE UNDERWOOD Chair Geographical Names Board PO Box 143 BATHURST NSW 2795

(n2019-4040)

GEOGRAPHICAL NAMES ACT 1966

PURSUANT to the provisions of Section 8 of the *Geographical Names Act 1966*, the Geographical Names Board hereby notifies that it proposes to assign the following reserve names in the suburb of Kembla Grange:

Stane Dyke Park located between Sheaffes Road and Bentley Road.

Mogomorra Park located between Paynes Road, Neeson Road and Saddleback Crescent.

McPhail Reserve located between Sheaffes Road, Stewards Drive, Farrier Place and Paynes Road.

The position and extent for these features is recorded and shown within the Geographical Names Register of New South Wales. The proposal can be viewed, and submissions lodged on the Geographical Names Board website at www.gnb.nsw.gov.au from 18 December 2019 to 24 January 2020. Alternatively, email submissions may be lodged with the Secretary, Geographical Names Board, at ss-gnb@customerservice.nsw.gov.au or written submissions mailed to 346 Panorama Ave, Bathurst, NSW 2795.

In accordance with Section 9 of the *Geographical Names Act 1966*, all submissions lodged may be subject to a Government Information (Public Access) application and may be viewed by a third party to assist the Board in considering this proposal.

NARELLE UNDERWOOD Chair Geographical Names Board PO Box 143 BATHURST NSW 2795

(n2019-4041)

GEOGRAPHICAL NAMES ACT 1966

PURSUANT to the provisions of Section 8 of the *Geographical Names Act 1966*, the Geographical Names Board hereby notifies that it proposes to assign the names:

Ashlar Park for a reserve bound by Fairwater Boulevard and Greenbank Drive in the suburb of Blacktown.

Edgar Barlow Park for a reserve bound by Kudgee Street and Piddington Street in the suburb of The Ponds.

The position and extent for these features are recorded and shown within the Geographical Names Register of New South Wales. The proposal can be viewed and submissions lodged on the Geographical Names Board website at www.gnb.nsw.gov.au from 18 December 2019 to 22 January 2020. Alternatively, email submissions may be lodged with the Secretary, Geographical Names Board, at ss-gnb@customerservice.nsw.gov.au or written submissions mailed to 346 Panorama Ave, Bathurst, NSW 2795.

In accordance with Section 9 of the *Geographical Names Act 1966*, all submissions lodged may be subject to a Government Information (Public Access) application and may be viewed by a third party to assist the Board in considering this proposal.

NARELLE UNDERWOOD Chair Geographical Names Board PO Box 143 BATHURST NSW 2795

(n2019-4042)

GEOGRAPHICAL NAMES ACT 1966

PURSUANT to the provisions of Section 7A (1) of the *Geographical Names Act 1966*, the Geographical Names Board has this day assigned the recorded names listed hereunder as geographical names.

Fairfax Reserve for a reserve bounded by Sir Warwick Fairfax Drive, Camden Valley Way and Fairwater Drive in the suburb of Harrington Park.

Gayline Reserve for a reserve located between the cul-de-sacs of Scobie Place and Morshead Road, in the suburb of Mount Annan.

Thornleigh Reserve for a reserve located between Phoenix Place and the Southern end of Scobie Place, in the suburbs of Narellan Vale and Mount Annan.

Elizabeth Macarthur Reserve for a reserve bordering the Nepean River to the east and running south towards Martine Avenue, in the Suburb of Camden South.

Kings Bush for a reserve located between Forrest Crescent and the Nepean River, in the suburb of Camden.

Rotary Cowpasture Reserve for a reserve located south of Argyle Street adjacent to the Nepean River, in the suburb of Camden.

Wetlands Reserve for a reserve located between Argyle Street and Forrest Crescent, in the suburb of Camden.

The position and extent for these features is recorded and shown within the Geographical Names Register of New South Wales. This information can be accessed through the Board's website at www.gnb.nsw.gov.au

NARELLE UNDERWOOD Chair Geographical Names Board PO Box 143 BATHURST NSW 2795

(n2019-4043)

GEOGRAPHICAL NAMES ACT 1966

PURSUANT to the provisions of Section 7A (1) of the *Geographical Names Act 1966*, the Geographical Names Board has this day assigned the recorded name listed hereunder as a geographical name.

Macquarie Reserve for a reserve bound by the Nepean River on the east and borders properties in Hawkey Crescent and Macquarie Avenue to the west, located in the suburb of Camden.

The position and extent for this feature is recorded and shown within the Geographical Names Register of New South Wales. This information can be accessed through the Board's website at www.gnb.nsw.gov.au

NARELLE UNDERWOOD Chair Geographical Names Board PO Box 143 BATHURST NSW 2795

(n2019-4044)

HEALTH ADMINISTRATION ACT 1982

LAND ACQUISITION (JUST TERMS COMPENSATION) ACT 1991

NOTICE OF ACQUISITION OF LAND BY COMPULSORY PROCESS FOR THE PURPOSES OF THE HEALTH ADMINISTRATION ACT 1982

Pursuant to section 10 of the *Health Administration Act 1982* and section 19(1) of the *Land Acquisition (Just Terms Compensation) Act 1991*, the Health Administration Corporation by its delegate declares, with the approval of the Governor, that the land described in the Schedule below is by this notice acquired by compulsory process for the purposes of the *Health Administration Act 1982*.

SIGNED at North Sydney this 17th day of December 2019.

Manager, Asset Services NSW Ministry of Health a duly authorised delegate of the Health Administration Corporation

SCHEDULE

Land

ALL THAT piece or parcel of land situated at Newee Creek in the Local Government Area of Nambucca, Parish of Nambucca, County of Raleigh being part of road 20.115 wide south of Lot 4 in DP 809906 and identified as Lot 120 in DP 1251118.

(n2019-4045)

INFRASTRUCTURE NSW ACT 2011

Powerhouse Precinct at Parramatta

Project Authorisation Order

I, GLADYS BEREJIKLIAN, Premier:

- 1. **NOMINATE** the Powerhouse Precinct at Parramatta Project as a major infrastructure project for the purposes of the *Infrastructure NSW Act 2011*.
- 2. **AUTHORISE** Infrastructure NSW, pursuant to sections 30 and 31 of the *Infrastructure NSW Act* 2011, to carry out the Powerhouse Precinct at Parramatta Project.
- 3. **DECLARE**, pursuant to section 32 of the *Infrastructure NSW Act 2011*, Infrastructure NSW to be responsible for any functions of Create NSW within the Department of Premier and Cabinet, insofar as those functions relate to the Powerhouse Precinct at Parramatta Project.

In this order:

Site means the land in Lot 1/DP 128474, Lot 1/DP 1247122 and Lot 2/DP 1247122

Powerhouse Precinct at Parramatta Project means the establishment of a new museum on the Site at Parramatta, including the design, construction and delivery of base building works, public spaces, presentation spaces (excluding fitout), concierge, retail, education, office, community and residential studios, and including all ancillary buildings, infrastructure, works, services and facilities.

This order is effective on and from the date it is signed.

Dated this 20th day of November 2019.

The Hon Gladys Berejiklian, MP Premier

(n2019-4046)

INFRASTRUCTURE NSW ACT 2011

Walsh Bay Arts Precinct Project

Revocation of Project Authorisation Order

Project Authorisation Order

I, GLADYS BEREJIKLIAN, Premier:

- 1. **REVOKE** the Project Authorisation Order made by the Premier on 31 October 2015 under sections 30 and 32 of the *Infrastructure NSW Act 2011* that nominated the Walsh Bay Arts Precinct Project as a major infrastructure project and declared Infrastructure NSW to be responsible for the functions of the Department of Justice in carrying out the project (31 October 2015 Project Authorisation Order). The making of this order does not affect any right, privilege, obligation or liability acquired, accrued or incurred under the 31 October 2015 Project Authorisation Order.
- 2. **NOMINATE** the Walsh Bay Arts Precinct Project as a major infrastructure project for the purposes of the *Infrastructure NSW Act 2011*, as I am of the opinion that it is a special project requiring oversight or co-ordination by Infrastructure NSW.
- 3. **AUTHORISE** Infrastructure NSW, pursuant to sections 30 and 31 of the *Infrastructure NSW Act* 2011, to carry out the Walsh Bay Arts Precinct Project.
- 4. **DECLARE**, pursuant to section 32 of the Infrastructure NSW Act 2011, Infrastructure NSW to be responsible for any functions of Create NSW within the Department of Premier and Cabinet, insofar as those functions relate to the Walsh Bay Arts Precinct Project.

In this order:

Walsh Bay Arts Precinct Project means the redevelopment of Piers 2/3 and Wharves 4/5 and associated shore sheds at Walsh Bay for use by arts organisations, for events and associated uses and commercial uses.

This order is effective on and from the date it is signed.

Dated this 20th day of November 2019.

The Hon Gladys Berejiklian, MP Premier

(n2019-4047)

INFRASTRUCTURE NSW ACT 2011

Stadium Australia

Project Authorisation Order

I, GLADYS BEREJIKLIAN, Premier:

- 1. **NOMINATE** the Stadium Australia Project as a major infrastructure project for the purposes of the *Infrastructure NSW Act 2011*.
- 2. **AUTHORISE** Infrastructure NSW, pursuant to sections 30 and 31 of the *Infrastructure NSW Act* 2011, to carry out the Stadium Australia Project.
- 3. **DECLARE**, pursuant to section 32 of the *Infrastructure NSW Act 2011*, Infrastructure NSW to be responsible for any functions of the Sydney Olympic Park Authority, Venues NSW and the Office of

Sport within the Department of Communities and Justice, insofar as those functions relate to the Stadium Australia Project.

In this order:

Site means the land on which Stadium Australia is located, being Lots 4000 and 4001 in DP1004512

Stadium Australia Project means the redevelopment of Stadium Australia, also known as ANZ Stadium, on the Site at Sydney Olympic Park, including the design, construction and delivery of a permanent rectangular-seating stadium with capacity of up to 70,000 seats, upgraded seating and upgraded corporate facilities, together with all ancillary buildings, infrastructure, works, services and facilities.

This order is effective on and from the date it is signed.

Dated this 20th day of November 2019.

The Hon Gladys Berejiklian, MP Premier

(n2019-4048)

PARTNERSHIP ACT 1892 (NSW)

Notice of Retirement from Partnership

Notice is hereby given, under section 36(2) of the *Partnership Act 1892* (NSW), that as from 6 December 2019, Rhiannon Dimaria has retired from the partnership of Adilla Colab and Adilla Barbers of 3/12 Cross Street, Double Bay, NSW 2028 and 6/12 Cross Street, Double Bay, NSW 2028. This notice is directed to all persons dealing with the partnership on or after 6 December 2019 and is given by Colm Richard Flanagan and Frankie Elena Endersbee, the current partners of Adilla Colab and Adilla Barbers.

Dated 19 December 2019

(n2019-4049)

POISONS AND THERAPEUTIC GOODS REGULATION 2008

ORDER

Withdrawal of Drug Authority

In accordance with the provisions of clause 175(1) of the *Poisons and Therapeutic Goods Regulation 2008* an Order has been made on **Dr John Hong Joon Pak (MED0001142747)**, of NEUTRAL BAY NSW 2089, prohibiting him until further notice, as a medical practitioner, from supplying or having possession of drugs of addiction as authorised by clause 101 of the Regulation and issuing a prescription for a drug of addiction as authorised by clause 77 of the Regulation.

This Order is to take effect on and from 17 December 2019.

Dated at Sydney, 12 December 2019.

ELIZABETH KOFF Secretary, NSW Health

(n2019-4050)

PRIVACY AND PERSONAL INFORMATION PROTECTION ACT 1998

Order

I, Mark Speakman, pursuant to section 31 of the *Privacy and Personal Information Protection Act 1998*, by this order, make the Privacy Code of Practice for Local Government, which is annexed to this Order.

The Privacy Code of Practice for Local Government will repeal and replace the 2000 Privacy Code of Practice for Local Government.

M Speakman

Attorney General

Signed at Sydney, this 11th day of December 2019.

PRIVACY CODE OF PRACTICE FOR LOCAL GOVERNMENT

1. Overview

- 1.1 This Privacy Code of Practice (the "Code") is made under Part 3 Division 1 of the *Privacy and Personal Information Protection Act 1998* (the "PPIP Act").
- 1.2 The effect of this Code is to modify:
 - (1) the information Protection Principles contained in Part 2, Division 1 of the PPIP Act, and
 - (2) the provisions of Part 6 of the PPIP Act.

as they relate to Local Government.

- 1.3 This Code replaces the Privacy Code of Practice for Local Government (gazetted on 1 July 2000).
- 1.4 This Code does not affect the operation of any exemption provided under Part 2, Division 3 of the PPIP Act. This is consistent with section 29(6) of the PPIP Act.

2. Interpretation

2.1 For the purpose of this Code:

Code means the Privacy Code of Practice for Local Government

Council refers to "councils", "county councils" and "joint organisations" as defined under the Local Government Act 1993

Information Protection Principles ("IPPs") means those principles contained in Part 2 Division 1 of the PPIP Act

Personal Information has the same meaning as in section 4 of the PPIP Act

PPIP Act means the Privacy and Personal Information Protection Act 1998 (NSW)

Privacy Management Plan means the Council's Privacy Management Plan

Public Sector Agency has the same meaning as in section 3 of the PPIP Act

Public Sector Official has the same meaning as in section 3 of the PPIP Act and includes an officer of a Council

Section refers to a section of the PPIP Act unless otherwise indicated

Utility Provider refers to a private sector organisation, state owned corporation or public sector agency that provides utility services to the public, including but not limited to gas, electricity, telecommunications or water.

3. Application

- 3.1 This Code applies to all Councils, County Councils and Joint Organisations.
- 3.2 This Code applies to that part of the information collected or held by Council that is personal information.
- 4. Modification of the Information Privacy Principles
- 4.1 The application of the Information Protection Principles (IPPs) under Part 2, Division 1 of the PPIP Act is modified to the extent described below.
 - (IPP 1) Section 8: Collection of personal information for lawful purposes
- 4.2 There is no intention to depart from this principle.
 - (IPP 2) Section 9: Collection of personal information directly from individual
- 4.3 Council is not required to comply with this principle where indirect collection of personal information is reasonably necessary when an award, prize, benefit or similar form of personal recognition is intended to be, or may be, conferred upon the person to whom the information relates.
 - (IPP 3) Section 10: Requirements when collecting personal information
- 4.4 Council may depart from this principle where indirect collection of personal information is reasonably necessary when an award, prize, benefit or similar form of personal recognition is intended to be, or may be, conferred upon the person to whom the information relates.
 - (IPP 4) Section 11: Other requirements relating to collection of personal information

- 4.5 There is no intention to depart from this principle.
 - (IPP 5) Section 12: Retention and security of personal information
- 4.6 There is no intention to depart from this principle.
 - (IPP 6) Section 13: Information about personal information held by agencies
- 4.7 There is no intention to depart from this principle.
 - (IPP 7) Section 14: Access to personal information held by agencies
- 4.8 There is no intention to depart from this principle.
 - (IPP 8) Section 15: Alteration of personal information
- 4.9 There is no intention to depart from this principle.
 - (IPP 9) Section 16: Agency must check accuracy of personal information before use
- 4.10 There is no intention to depart from this principle.
 - (IPP 10) Section 17: Limits on use of personal information
- 4.11 Council may use personal information for a purpose other than the purpose for which it was collected in the following circumstances:
 - (1) where the use is for the purpose of undertaking Council's lawful and proper function/s and Council is satisfied that the personal information is reasonably necessary for the exercise of such function/s, or
 - (2) where personal information is to be used for the purpose of conferring upon a particular person, an award, prize, benefit or similar form of personal recognition.
 - (IPP 11)Section 18: Limits on disclosure of personal information
- 4.12 There is no intention to depart from this principle except in the circumstances described below:
 - (1) Council may disclose personal information to public sector agencies or utility providers on condition that:
 - (i) the agency or utility provider has approached Council in writing
 - (ii) Council is satisfied that the information is to be used by that agency or utility provider for the proper and lawful function/s of that agency or utility provider, and
 - (iii) Council is satisfied that the personal information is reasonably necessary for the exercise of that agency or utility provider's function/s.
 - (2) Where personal information about an individual collected or held by Council is to be disclosed for the purpose of conferring upon that person, an award, prize, benefit or similar form of personal recognition.
 - (3) Where Council is requested by a potential employer, it may verify:
 - (i) that a current or former employee works or has worked for Council
 - (ii) the duration of their employment, and
 - (iii) the position occupied during their employment.

This exception shall not permit Council to give an opinion as to that person's suitability to a particular position with any potential employer unless Council is satisfied that the person has provided their consent for Council to provide a reference, which may include an opinion as to that person's suitability for the position for which he/she has applied.

- (IPP 12) Section 19: Special restrictions on disclosure of personal information
- 4.12 There is no intention to depart from this principle except in the circumstances described below:
 - (1) For the purposes of section 19(2), where Council is requested by a potential employer outside New South Wales, it may verify that:
 - (i) a current or former employee works or has worked for Council
 - (ii) the duration of their employment, and
 - (iii) the position occupied during their employment.

This exception shall not permit Council to give an opinion as to that person's suitability for a particular position with any potential employer unless Council is satisfied that the person has provided their consent

for Council to provide a reference, which may include an opinion as to that person's suitability for the position for which he/she has applied.

5. Modifications to Part 6 (Public Registers)

- 5.1 The application of section 57 is modified to the extent that Council may allow any person to:
 - (1) inspect a publicly available copy of a public register in council premises, and
 - (2) copy a single entry or a page of the register

without requiring the person to provide a reason for accessing the register and without determining that the proposed use of the register is consistent with the purpose of the register or the Act under which the register is kept.

- 5.2 The application of section 57 is modified to the extent that:
 - (1) Council should not require any person to provide a reason for inspecting the council's pecuniary interest register or any register on which the council records returns of interests made by councillors or designated persons under Part 4 of the Model Code of Conduct for Local Councils in NSW.
 - (2) Council should not require the making of a statutory declaration as to the intended use of any information obtained from an inspection the council's pecuniary interest register or any register on which the council records returns of interests made by councillors or designated persons under Part 4 of the Model Code of Conduct for Local Councils in NSW.
- 5.3 Council must ensure that the provisions of section 6 of the *Government Information (Public Access) Act* 2009 and sections 4.58 and 6.26 of the *Environmental Planning and Assessment Act* 1979 are complied with, where applicable.

6. Compliance

- 6.1 This Code will be made by an order published in the Government Gazette. This Code takes effect once the order making this Code is published (or such later date as may be specified in the order).
- 6.2 Any Council to which this Code applies must comply with its provisions.
- 6.3 The Council's Privacy Management Plan should include provisions to comply with the obligations imposed by the PPIP Act and the provisions of this Code.

7. Review

7.1 This Code will be reviewed within three years from the date of its gazettal.

(n2019-4051)

PROFESSIONAL STANDARDS ACT 1994

Notification pursuant to section 13

Pursuant to section 13 of the *Professional Standards Act 1994*, I authorise the publication of the New South Wales Bar Association Professional Standards Scheme. This scheme will commence on 1 July 2020.

KEVIN ANDERSON, MP

Minister for Better Regulation and Innovation

The New South Wales Bar Association Professional Standards Scheme

Professional Standards Act 1994 (NSW)

PREAMBLE

- A. The New South Wales Bar Association [NSWBA] is an occupational association.
- B. The NSWBA has made an application to the Professional Standards Council, appointed under the *Professional Standards Act 1994* (NSW) (the Act), for a scheme under the Act.
- C. The scheme is prepared by the NSWBA for the purposes of limiting occupational liability to the extent to which such liability may be limited under the Act.
- D. The scheme propounded by the NSWBA is to apply to all members of the New South Wales Bar Association who hold a NSW barrister's practising certificate issued by the NSWBA and who have professional indemnity insurance that is required under law to be held by New South Wales barristers in order to practise.

- E. The NSWBA has furnished the Councils with a detailed list of the risk management strategies intended to be implemented in respect of its members and the means by which those strategies are intended to be implemented.
- F. The scheme is intended to commence on 1 July 2020 and remain in force for five (5) years from its commencement unless, prior to that time, it is revoked, its operation ceases, or it is extended pursuant to s32 of the Act.
- G. The scheme is also intended to apply in Victoria, Western Australia, Australian Capital Territory, Northern Territory, Queensland, South Australia, Tasmania

1. Occupational Association

The New South Wales Bar Association (the Bar Association) is an occupational association whose business address is Selborne Chambers, 174 Phillip Street Sydney. The New South Wales Bar Association Scheme (the scheme) is a scheme under the *Professional Standards Act 1994* (NSW) (the Act). The scheme applies in New South Wales, the Australian Capital Territory, the Northern Territory, Queensland, Victoria, Western Australia, South Australia and Tasmania.

2. Persons to Whom the Scheme Applies (Participating Members & Other Persons)

- 2.1 The scheme applies to persons referred to in clause 2.2 and clause 2.3 of this scheme.
- 2.2 All members of the Bar Association who hold a NSW barrister's practising certificate issued by the Bar Association and who have professional indemnity insurance that is required under law to be held by New South Wales barristers in order to practise.
- 2.3 Persons to whom the scheme applies:
 - 2.3.1 In New South Wales by virtue of sections 18, 19, 20 and 20A of the Act; and
 - 2.3.2 In the Australian Capital Territory, the Northern Territory, Queensland, Victoria, Western Australia, South Australia and Tasmania by virtue of the comparable provisions to sections 18 and 19 of the Act in the corresponding legislation of those jurisdictions; and
 - 2.3.3 In the Australian Capital Territory, the Northern Territory, Victoria, Western Australia, South Australia and Tasmania by virtue of the comparable provision to section 20 of the Act in the corresponding legislation of those jurisdictions; and
 - 2.3.4 In Queensland by virtue of section 21A of the *Professional Standards Act 2004* (Qld), and in Western Australia by virtue of section 34A of the *Professional Standards Act 1997* (WA).

3. Limitation of Liability

- 3.1 Subject to clause 3.3 below, a person to whom the scheme applies against whom a cause of action relating to occupational liability is brought, is not liable in damages in relation to that cause of action for anything done or omitted on or after the commencement of the scheme above a monetary ceiling (a maximum amount of liability) of \$1,500,000.
- 3.2 For the purposes of the operation of the scheme in NSW 'occupational liability' has the same meaning as it has in the Act and excludes any liability which may not from time to time be limited pursuant to the Act. Similarly, for the purposes of the operation of the scheme in other jurisdictions in which it applies i.e. ACT, Northern Territory, Queensland, Victoria, Western Australia, South Australia and Tasmania, 'occupational liability' has the same meaning as it has in the corresponding legislation of those jurisdictions and excludes any liability which may not from time to time be limited pursuant to that legislation.
- 3.3 The person to whom the scheme applies must be able to satisfy the court that they have the benefit of:
 - 3.3.1 an insurance policy insuring them against that occupational liability, and
 - 3.3.2 an insurance policy under which the amount payable in respect of the occupational liability relating to that cause of action is not less than the maximum amount of liability specified in the scheme in relation to the person to whom the scheme applies and the kind of work to which the cause of action relates at the time at which the act or omission giving rise to the cause of action occurred.
- 3.4 Notwithstanding anything to the contrary contained in this scheme, if in particular circumstances giving rise to occupational liability, the liability of any person who is subject to this scheme should be capped both by this scheme and also by any other scheme under Professional Standards Legislation (whether of this jurisdiction or under the law of any other Australian state or territory) and, if the amount of such caps should differ, then the cap on the liability of such person arising from such circumstances which is higher shall be the applicable cap.

4. Commencement and duration

- 4.1. The scheme will commence:
 - 4.1.1. In New South Wales, the Northern Territory, Tasmania, and Western Australia, on 1 July 2020, or, if the date of its publication is later than 1 July 2020, two months after the date of its publication; and
 - 4.1.2. In Queensland, on 1 July 2020, or, if the date the Minister's notice of approval of the scheme is given later than 1 July 2020, two months after the date on which notice is given; and
 - 4.1.3. In Victoria, on 1 July 2020, or, if the date of its publication is later than 1 May 2020, two months after the date of its publication; and
 - 4.1.4. In the Australian Capital Territory and South Australia, on the date provided for in the notice giving approval of or publishing the scheme or, if no such date is specified, two months after the approval or scheme is published.
- 4.2. The scheme will remain in force in New South Wales, the Northern Territory, Tasmania, Western Australia, Queensland, Victoria, the Australian Capital Territory and South Australia until 30 June 2025 unless:
 - 4.2.1. in the case of New South Wales, in accordance with section 32 of the Act it is earlier revoked or ceases to have effect or its period of operation is extended for a period of up to 12 months; or
 - 4.2.2. in so far as the scheme operates in the Australian Capital Territory, the Northern Territory, Queensland, Victoria, Western Australia, South Australia, and Tasmania, in accordance with the law of those jurisdictions its operation in those jurisdictions is earlier revoked or ceases to have effect or its period of operation is extended for a period of up to 12 months, or it ceases to have effect in New South Wales.

(n2019-4052)

PROPERTY, STOCK AND BUSINESS AGENTS ACT 2002

NOTIFICATION OF APPROVAL OF AUTHORISED DEPOSIT-TAKING INSTITUTION

I, Rose Webb, Deputy Secretary and Commissioner for NSW Fair Trading, pursuant to section 87 of the *Property Stock and Business Agents act 2002*, have approved the authorised deposit-taking institution listed on the Schedule Below for the purpose of Part 7 of the Act.

SCHEDULE

Illawarra Credit Union Limited

Dated this 13th day of December 2019.

Rose Webb Deputy Secretary Commissioner for NSW Fair Trading

(n2019-4053)

TRANSPORT ADMINISTRATION ACT 1988 LAND ACQUISITION (JUST TERMS COMPENSATION) ACT 1991

Notice of Compulsory Acquisition of Land in the Local Government Area of Parramatta

Transport for NSW by its delegate declares, with the approval of Her Excellency the Governor, that the land described in Schedule 1 below is acquired by compulsory process and is excluded from Strata Scheme 82775 under the provisions of the Land Acquisition (Just Terms Compensation) Act 1991 as authorised by clause 11 of Schedule 1 of the Transport Administration Act 1988 for the purposes of the Transport Administration Act 1988

Program Director Parramatta Light Rail Transport for NSW

SCHEDULE 1

All that piece or parcel of land situated at North Parramatta in the Local Government Area of City of Parramatta, Parish of Field of Mars, County of Cumberland and State of New South Wales, comprising Lot 2 in Deposited Plan 1248551, being part of the land in Certificate of Title 13/SP82775, said to be in the possession of Naaman Graham Malouf and George Mark Malouf as tenants in common in equal shares (registered proprietors), All4kids Day Care (occupant) and Westpac Banking Corporation (mortgagee).

All that piece or parcel of land situated at North Parramatta in the Local Government Area of City of Parramatta, Parish of Field of Mars, County of Cumberland and State of New South Wales, comprising Lot 1 in Deposited Plan 1248551, being part of the land in Certificate of Title 14/SP82775, said to be in the possession of Naaman Graham Malouf and George Mark Malouf as tenants in common in equal shares (registered proprietors), Christophers Funeral Directors Pty Limited (lessee) and Westpac Banking Corporation (mortgagee).

(n2019-4054)

COUNCIL NOTICES

FEDERATION COUNCIL

NOTIFICATION OF CLOSING OF A ROAD

In pursuance of the provisions of the *Roads Act 1993*, the roads hereunder described in Schedule 1 below are hereby closed, and the land comprised therein ceases to be a public road and the rights of passage and access that previously existed in relation to the road are extinguished. On road closing, title to the land comprising the former public road vests in Federation Council.

SCHEDULE 1

Parishes - Granville, Gordon and Sandy Ridges;

County Hume; Land District Corowa;

L.G.A. Federation Council

Crown public roads being east Lot 78 DP 753759; Lot 1 DP 1093004; Lot 157 DP 753739 and Lot 155 DP 753739 and the intersection with the road on the northern boundary of Lot 155 DP 753739; north of Lots 57, 58, 155 and 180, DP 753739 and the intersection with the road on the western boundary of Lot 180 DP 753739; separating Lot 59 DP 753739 from Lot 157 DP 753739 and the intersection both ends with roads that run north-south separating Lot 54 DP 753738 from Lot 180 DP 753739; south Lot 54 DP 753738 and the intersection with the road on eastern boundary of Lot 54 DP 753738.

(n2019-4055)

GOULBURN MULWAREE COUNCIL

ROADS ACT 1993

LAND ACQUISITION (JUST TERMS COMPENSATION) ACT 1991 NOTICE OF COMPULSORY ACQUISITION OF LAND

ERRATUM

In the notice published in NSW Government Gazette No 173 of 13 December, 2019, page/number 5685, the words "And Lot 7304 DP147760" are replaced with "And Lot 7304 DP1147760". This notice corrects that error.

The gazettal date remains 11th day of December 2019.

Warwick Leslie Bennett General Manager Goulburn Mulwaree Council

(n2019-4056)

KEMPSEY SHIRE COUNCIL

Roads Act 1993

ROAD CLOSURE

NOTICE is hereby given by Kempsey Shire Council in pursuance of section 38D, Division 3 of Part 4 of the *Roads Act 1993*, that the road hereunder described is closed and the lands comprised therein cease to be a public road and the rights of passage and access that previously existed in relation to the road are extinguished. Upon closing, title to the land comprising the former public road will vest in Kempsey Shire Council as operational land for the purposes of the *Local Government Act 1993*.

CRAIG MILBURN General Manager Kempsey Shire Council PO Box 3078 WEST KEMPSEY NSW 2440

DESCRIPTION

Road Closed: Lot 1 DP1257201 Parish Palmerston County Macquarie

(n2019-4057)

LAKE MACQUARIE CITY COUNCIL

ROADS ACT 1993

Naming of Roads

Notice is hereby given that Lake Macquarie City Council, pursuant to section 162 of the *Roads Act 1993*, has officially named the road(s) as shown hereunder:

NameLocalityPAYNE STREETWyee

Description

Subdivision of Lot 100 DP 1232264, 450 Bushells Ridge Road WYEE

NameLocalityMCKINNON STREETWyee

Description

Subdivision of Lot 100 DP 1232264, 450 Bushells Ridge Road WYEE

NameLocalityMALONE STREETWyee

Description

Subdivision of Lot 100 DP 1232264, 450 Bushells Ridge Road WYEE

NameLocalityCUDMORE CRESCENTWyee

Description

Subdivision of Lot 100 DP 1232264, 450 Bushells Ridge Road WYEE

MORVEN CAMERON, Chief Executive Officer, Lake Macquarie City Council, PO Box 1906, WARABROOK NSW 2310

GNB Ref: 0251 (n2019-4058)

MID-WESTERN REGIONAL COUNCIL

ROADS ACT 1993

Naming of a Bridge on a Public Road

John Hawkins Bridge

NOTICE is hereby given that Mid-Western Regional Council, pursuant to Part 2 Division 1 Clause 7 (5) of the *Roads Regulation 2018*, has named the bridge shown hereunder:

Location Name

Bridge over Cudgegong River on Bylong Valley Way/ John Hawkins Bridge Louee Street in the town of RYLSTONE.

BRAD CAMM, General Manager, PO Box 156, 86 Market Street, MUDGEE NSW 2850, tel.: (02) 63782850, fax: (02) 63782815, email: council@midwestern.nsw.gov.au

(n2019-4059)

SHOALHAVEN CITY COUNCIL

ROADS ACT 1993

Naming of Roads

Notice is hereby given that Shoalhaven City Council, pursuant to section 162 of the *Roads Act 1993*, has officially named the road(s) as shown hereunder:

Name Locality
FIRETAIL STREET South Nowra

Description

Extension of existing road created in the staged subdivision of Lot 188 DP 755952.

Name Locality
ASPROMONTE DRIVE South Nowra

Description

New road created in the staged subdivision of Lot 188 DP 755952, off the extension of Firetail Street.

Name Locality
DANANTONIO CLOSE South Nowra

Description

New cul-de-sac created in the staged subdivision of Lot 188 DP 755952, off Aspromonte Drive.

Name Locality
CASA CIRCUIT South Nowra

Description

New road created in the staged subdivision of Lot 188 DP 755952, off Old Southern Road.

Name Locality
ANGELO STREET South Nowra

Description

New road created in the staged subdivision of Lot 188 DP 755952, off Casa Circuit.

STEPHEN DUNSHEA, Chief Executive Officer, Shoalhaven City Council, PO Box 42, NOWRA NSW 2541

GNB Ref: 0252 (n2019-4060)

WINGECARRIBEE SHIRE COUNCIL

Roads Act 1993

ROAD CLOSURE

NOTICE is hereby given by Wingecarribee Shire Council in pursuance of section 38D, Division 3 of Part 4 of the *Roads Act 1993*, that the road hereunder described is closed and the lands comprised therein cease to be public road and the rights of passage and access that previously existed in relation to the road is extinguished. Upon closing, title to the land, comprising the former public road, will vest in Wingecarribee Shire Council as operational land for the purposes of the *Local Government Act 1993*.

ANN PRENDERGAST General Manager Wingecarribee Shire Council PO Box 141 MOSS VALE NSW 2577

DESCRIPTION

Parish - Yarrunga; County - Camden

Land District – Wildes Meadow, LGA – Wingecarribee

Road Closed: Lot 1 DP 1257388

(n2019-4061)

WOLLONGONG CITY COUNCIL

Roads Act 1993

Notification of Road Closure

Notice is hereby given, under the provisions of the *Roads Act 1993*, that the road hereunder described is closed and the lands comprised therein cease to be public road and the rights of passage and access that previously existed in relation to the road is extinguished. Upon closing, title to the land, comprising the former public road, will vest in the body specified in the schedule hereunder.

GREG DOYLE General Manager Wollongong City Council

DESCRIPTION

Parish – Wollongong; County – Camden Land District – Unanderra; LGA – Wollongong

Road Closed: Lot 1 in DP 1254209 Council reference: 28.15.01.035

SCHEDULE

On closing, the land within Lot 1 DP 1254209 will vest in Wollongong City Council and is classified as operational land for the purposes of the *Local Government Act 1993*.

(n2019-4062)

WOLLONGONG CITY COUNCIL

Roads Act 1993

Notification of Road Closure

Notice is hereby given, under the provisions of the *Roads Act 1993*, that the road hereunder described is closed and the lands comprised therein cease to be public road and the rights of passage and access that previously existed in relation to the road is extinguished. Upon closing, title to the land, comprising the former public road, will vest in the body specified in the schedule hereunder.

GREG DOYLE General Manager Wollongong City Council

DESCRIPTION

Parish – Wollongong; County – Camden Land District – Unanderra; LGA – Wollongong

Road Closed: Lot 2 in DP 1254209 Council reference: 28.15.01.035

SCHEDULE

On closing, the land within Lot 2 DP 1254209 will vest in Wollongong City Council and is classified as operational land for the purposes of the *Local Government Act 1993*.

(n2019-4063)