

Government Gazette

of the State of

New South Wales

Number 60 Friday, 14 June 2019

The New South Wales Government Gazette is the permanent public record of official NSW Government notices. It also contains local council, private and other notices.

From 1 January 2019, each notice in the Government Gazette has a unique identifier that appears in round brackets at the end of the notice and that can be used as a reference for that notice (for example, (n2019-14)).

The Gazette is compiled by the Parliamentary Counsel's Office and published on the NSW legislation website (www.legislation.nsw.gov.au) under the authority of the NSW Government. The website contains a permanent archive of past Gazettes.

To submit a notice for gazettal – see Gazette Information.

By Authority
Government Printer

ISSN 2201-7534

GOVERNMENT NOTICES

Miscellaneous Instruments

CONSTITUTION ACT 1902

Pursuant to section 36(3) of the *Constitution Act 1902*, Her Excellency the Governor, with the advice of the Executive Council, has revoked the authority given on 5 June 2019 for the Honourable Sarah Mitchell MLC to act for and on behalf of the Minister for Skills and Tertiary Education on and from 8 June 2019 to 16 June 2019, inclusive.

Dated: 12 June 2019

GLADYS BEREJIKLIAN, MP

Premier

(n2019-1588)

Planning and Environment Notices

ENVIRONMENTAL PLANNING AND ASSESSMENT ACT 1979

Order under clause 6 of Schedule 2 to the Environmental Planning and Assessment (Savings, Transitional and Other Provisions) Regulation 2017

Under delegation from the Minister for Planning, I declare the development specified in column 1 of the table in Schedule 1 to this Order on the land specified in the corresponding row in column 2 of the table in Schedule 1 to this Order to be State significant development under clause 6 of Schedule 2 to the *Environmental Planning and Assessment (Savings, Transitional and Other Provisions) Regulation 2017*, for the purposes of the *Environmental Planning and Assessment Act 1979* (the Act).

This Order takes effect upon publication in the New South Wales Government Gazette.

Dated: 6 June 2019
CHRIS RITCHIE
Director Industry Assessments

SCHEDULE 1

Column 1	Column 2
Development	Land
Development known as the 'Woodlawn Alternative Waste Technology Project' (MP 06_0239), approved by the Minister under section 75J of the Act on 6 November 2007 as subsequently modified under 75W of the Act.	 Woodlawn Mechanical Biological Treatment Facility: Lot 1 DP 241092 Lots 33, 34, 69 & 97 DP 754919 Lot 4 DP 830765 Woodlawn Solid Recovered Fuel Facility: Lot 2 DP 1179305

(n2019-1589)

ENVIRONMENTAL PLANNING AND ASSESSMENT ACT 1979

Order under clause 6 of Schedule 2 to the Environmental Planning and Assessment (Savings, Transitional and Other Provisions) Regulation 2017

Under delegation from the Minister for Planning, I declare the development specified in column 1 of the table in Schedule 1 to this Order on the land specified in the corresponding row in column 2 of the table in Schedule 1 to this Order to be State significant development under clause 6 of Schedule 2 to the *Environmental Planning and Assessment (Savings, Transitional and Other Provisions) Regulation 2017*, for the purposes of the *Environmental Planning and Assessment Act 1979* (the Act).

This Order takes effect upon publication in the New South Wales Government Gazette.

Dated: 6 June 2019
CHRIS RITCHIE
Director Industry Assessments

SCHEDULE 1

Column 1	Column 2
Development	Land
Development known as the 'Woodlawn Waste Expansion Project' (MP 10_0012), approved by the Minister under section 75J of the Act on 16 March 2012 as subsequently modified under 75W of the Act.	 Woodlawn Bioreactor site: Lot 19 DP 827588 Lots 25, 30, 88 & 91 DP 754919 Woodlawn Solid Recovered Fuel Facility: Lot 2 DP 1179305 Crisps Creek Intermodal Facility site: Lot 1 DP 1045652

(n2019-1590)

ENVIRONMENTAL PLANNING AND ASSESSMENT ACT 1979

Order under clause 6 of Schedule 2 to the Environmental Planning and Assessment (Savings, Transitional and Other Provisions) Regulation 2017

Under delegation from the Minister for Planning, I declare the development specified in column 1 of the table in Schedule 1 to this Order on the land specified in the corresponding row in column 2 of the table in Schedule 1 to this Order to be State significant development under clause 6 of Schedule 2 to the *Environmental Planning and Assessment (Savings, Transitional and Other Provisions) Regulation 2017*, for the purposes of the *Environmental Planning and Assessment Act 1979* (the Act).

This Order takes effect upon publication in the New South Wales Government Gazette.

Dated: 7 June 2019

ANTHONY WITHERDIN Director, Regional Assessments

SCHEDULE 1

Column 1	Column 2
Development	Land
the Minister for Planning, under section 75J of the Act	All land identified by Lot and DP reference in Part A – Table of Schedule 1 of the approval to carry out the development known as the 'Casuarina Town Centre Stage 1 Project Approval (MP 06_0258)' as in force on the date of this Order.

(n2019-1591)

Roads and Maritime Notices

ROADS ACT 1993

LAND ACQUISITION (JUST TERMS COMPENSATION) ACT 1991

Notice of Compulsory Acquisition of Land at Annandale, Camperdown and St Peters in the Inner West Council Area

Roads and Maritime Services by its delegate declares, with the approval of the Governor, that the land described in the schedule below is acquired by compulsory process under the provisions of the *Land Acquisition (Just Terms Compensation) Act 1991* for the purposes of the *Roads Act 1993*.

S A WEBB

Manager, Compulsory Acquisition Subsurface Roads and Maritime Services

Schedule

All those pieces or parcels of land situated in the Inner West Council area, Parish of Petersham and County of Cumberland, shown as:

Lots 116, 120, 121 and 125 Deposited Plan 1248809, being parts of the land in Certificate of Title Auto Consol 1150-179 and said to be in the possession of Anna Walkowiak;

Lots 117 and 122 Deposited Plan 1248809, being parts of the land in Certificate of Title 1/916058 and said to be in the possession of Anne Jennifer Watson;

Lots 118 and 123 Deposited Plan 1248809, being parts of the land in Certificate of Title 1/915287 and said to be in the possession of Stephen James Nordon and Pamela Nordon (registered proprietors) and Australia and New Zealand Banking Group Limited (mortgagee);

Lots 119 and 124 Deposited Plan 1248809, being parts of the land in Certificate of Title 6/662007 and said to be in the possession of Peter Mavridis and Kyriaki Mavridis;

Lots 132 and 133 Deposited Plan 1248816, being parts of the land in Certificate of Title 1/100125 and said to be in the possession of George Giokas and Helen Giokas;

Lots 143 and 145 Deposited Plan 1248827, being parts of the land in Certificate of Title CP/SP76479 and said to be in the possession of The Owners - Strata Plan No. 76479;

Lots 4 and 7 Deposited Plan 1248920, being parts of the land in Certificate of Title A/442641 and said to be in the possession of Lisa Naismith (registered proprietor) and Commonwealth Bank of Australia (mortgagee);

Lots 5 and 8 Deposited Plan 1248920, being parts of the land in Certificate of Title B/442641 and said to be in the possession of Adrian Richard Virdun and Claudia Susan Virdun (registered proprietors) and Commonwealth Bank of Australia (mortgagee);

Lots 6 and 9 Deposited Plan 1248920, being parts of the land in Certificate of Title C/442641 and said to be in the possession of Nikola Brcin and Mark Kenneth Ames (registered proprietors) and Commonwealth Bank of Australia (mortgagee);

Lots 15 and 29 Deposited Plan 1248925, being parts of the land in Certificate of Title B/440796 and said to be in the possession of Deborah Ann Coulter (registered proprietor) and National Australia Bank Limited (mortgagee);

Lots 16 and 30 Deposited Plan 1248925, being parts of the land in Certificate of Title A/440796 and said to be in the possession of James Oliver McCarthy and Nicholas Arthur Michael O'Hagan (registered proprietors) and Commonwealth Bank of Australia (mortgagee);

Lots 17 and 31 Deposited Plan 1248925, being parts of the land in Certificate of Title 5/929561 and said to be in the possession of James Tainui Deerness (registered proprietor) and Westpac Banking Corporation (mortgagee);

Lots 18 and 32 Deposited Plan 1248925, being parts of the land in Certificate of Title 3/900890 and said to be in the possession of Garry Patrick Byrne (registered proprietor) and National Australia Bank Limited (mortgagee);

Lots 19 and 33 Deposited Plan 1248925, being parts of the land in Certificate of Title 4/3595 and said to be in the possession of Ethel Madge Barron;

Lots 20 and 34 Deposited Plan 1248925, being parts of the land in Certificate of Title 5/3595 and said to be in the possession of Akie Hector Dovitsas and Angela Dovitsas (registered proprietors) and Westpac Banking Corporation (mortgagee);

Lots 21 and 35 Deposited Plan 1248925, being parts of the land in Certificate of Title 6/3595 and said to be in the possession of Dimitra Tsiamis;

Lots 22 and 36 Deposited Plan 1248925, being parts of the land in Certificate of Title 7/3595 and said to be in the possession of Stuart Kevin Rigg and Meherose Borthwick (registered proprietors) and Macquarie Bank Limited (mortgagee);

Lots 23 and 37 Deposited Plan 1248925, being parts of the land in Certificate of Title 2/522550 and said to be in the possession of Nichole Kristina Willson and Travers John Willson (registered proprietors) and Commonwealth Bank of Australia (mortgagee);

Lots 24 and 38 Deposited Plan 1248925, being parts of the land in Certificate of Title 1/522550 and said to be in the possession of Sam David Harley (registered proprietor) and Macquarie Bank Limited (mortgagee);

Lots 25 and 39 Deposited Plan 1248925, being parts of the land in Certificate of Title 1/172901 and said to be in the possession of Matthew Royston Sandford and Josephine Sandford;

Lots 26 and 40 Deposited Plan 1248925, being parts of the land in Certificate of Title 3/172901 and said to be in the possession of Lee Janis Harris;

Lots 27 and 41 Deposited Plan 1248925, being parts of the land in Certificate of Title 13/3595 and said to be in the possession of Lee Janis Harris;

Lots 7 and 14 Deposited Plan 1249043, being parts of the land in Certificate of Title D/439216 and said to be in the possession of Jonathan Peter Barker and Joanne Lynn Barker (registered proprietors) and ING Bank (Australia) Limited (mortgagee);

Lots 8 and 15 Deposited Plan 1249043, being parts of the land in Certificate of Title C/439216 and said to be in the possession of Deborah Anne Fitzgerald (registered proprietor) and Westpac Banking Corporation (mortgagee);

Lots 9 and 16 Deposited Plan 1249043, being parts of the land in Certificate of Title B/439216 and said to be in the possession of Samuel Green and Jessica Grace Lindsay (registered proprietors) and Commonwealth Bank of Australia (mortgagee);

Lots 10, 11, 17 and 18 Deposited Plan 1249043, being parts of the land in Certificate of Title CP/SP60453 and said to be in the possession of The Owners - Strata Plan No. 60453;

Lots 12 and 19 Deposited Plan 1249043, being parts of the land in Certificate of Title 10/868511 and said to be in the possession of Lenjin Ivaneza and Anna-Marie Ivaneza (registered proprietors) and Commonwealth Bank of Australia (mortgagee);

Lots 13 and 20 Deposited Plan 1249043, being parts of the land in Certificate of Title 11/868511 and said to be in the possession of Daniel Jonathan Clare and Wendy Christine Clare (registered proprietors) and Intech Credit Union Limited (mortgagee);

Lots 13, 14, 15, 17, 18 and 19 Deposited Plan 1249049, being parts of the land in Certificate of Title CP/SP53308 and said to be in the possession of The Owners - Strata Plan No. 53308;

Lots 6 and 11 Deposited Plan 1249054, being parts of the land in Certificate of Title 10/247501 and said to be in the possession of Inner West Council (registered proprietor) and The Registrar General (caveator);

Lots 7 and 12 Deposited Plan 1249054, being parts of the land in Certificate of Title 8/247501 and said to be in the possession of Inner West Council;

Lots 9 and 14 Deposited Plan 1249054, being parts of the land in Certificate of Title 6/247501 and said to be in the possession of Classic Properties Pty Ltd (registered proprietor) and National Australia Bank Limited (mortgagee);

Lots 10 and 15 Deposited Plan 1249054, being parts of the land in Certificate of Title 5/247501 and said to be in the possession of EBRO Pty Limited (registered proprietor) and Homecare Window Decor Pty Ltd (lessee);

Lots 25 and 30 Deposited Plan 1249057, being parts of the land in Certificate of Title 8/3595 and said to be in the possession of Duncan James Wyllie and Lisa Wyllie (registered proprietors) and Qudos Mutual Ltd (mortgagee);

Lots 26 and 31 Deposited Plan 1249057, being parts of the land in Certificate of Title 14/3595 and said to be in the possession of Inner West Council (registered proprietor) and Vujo Vujasinovic (caveator);

Lots 27 and 32 Deposited Plan 1249057, being parts of the land in Certificate of Title 12/3595 and said to be in the possession of Vujo Vujasinovic (registered proprietor) and Nevenka Zvekic (caveator);

Lots 28 and 33 Deposited Plan 1249057, being parts of the land in Certificate of Title 1/912940 and said to be in the possession of Vujo Vujasinovic (registered proprietor) and Nevenka Zvekic (caveator);

Lots 29 and 34 Deposited Plan 1249057, being parts of the land in Certificate of Title 1/914153 and said to be in the possession of Dannielle Phuong Nguyen (registered proprietor) and Commonwealth Bank of Australia (mortgagee);

Lots 79 and 88 Deposited Plan 1249063, being parts of the land in Certificate of Title 23/804343 and said to be in the possession of Peter Kam Ho Cheung and Liza Yuk Yue Cheung;

Lots 80 and 89 Deposited Plan 1249063, being parts of the land in Certificate of Title 1/504539 and said to be in the possession of Eshlon Designs Pty Ltd (registered proprietor) and ING Bank (Australia) Limited (mortgagee);

Lots 81 and 90 Deposited Plan 1249063, being parts of the land in Certificate of Title 2/504539 and said to be in the possession of Alan Daniel Price;

Lots 82 and 91 Deposited Plan 1249063, being parts of the land in Certificate of Title 20/997149 and said to be in the possession of BK Property Group Pty Ltd (registered proprietor) and National Australia Bank Limited (mortgagee);

Lots 83 and 92 Deposited Plan 1249063, being parts of the land in Certificate of Title A/162084 and said to be in the possession of Astrid Karin Ottesen (registered proprietor) and Commonwealth Bank of Australia (mortgagee);

Lots 84 and 93 Deposited Plan 1249063, being parts of the land in Certificate of Title B/162084 and said to be in the possession of Riaan Harry Smith and Isobel Sarah Taylor (registered proprietors) and National Australia Bank Limited (mortgagee);

Lots 85 and 94 Deposited Plan 1249063, being parts of the land in Certificate of Title 18/547218 and said to be in the possession of Leilani Rebecca Jayne Seeto (registered proprietor) and Commonwealth Bank of Australia (mortgagee);

Lots 86 and 95 Deposited Plan 1249063, being parts of the land in Certificate of Title 16/742774 and said to be in the possession of Squire Australia Holdings Pty Ltd;

Lots 65 and 70 Deposited Plan 1249065, being parts of the land in Certificate of Title 22/6/111187 and said to be in the possession of Dean Stuart Morton (registered proprietor) and Westpac Banking Corporation (mortgagee);

Lots 66 and 71 Deposited Plan 1249065, being parts of the land in Certificate of Title 1/111742 and said to be in the possession of Mance Properties Pty Limited (registered proprietor) and Tim Cook Pty Ltd (lessee);

Lots 67 and 72 Deposited Plan 1249065, being parts of the land in Certificate of Title 3/447354 and said to be in the possession of Benjamin Paul O'Donnell and Claire Michelle O'Donnell (registered proprietors) and Commonwealth Bank of Australia (mortgagee);

Lots 68 and 73 Deposited Plan 1249065, being parts of the land in Certificate of Title 2/447354 and said to be in the possession of Kellie Anne Mir and Jamal Peter Mir (registered proprietors) and Bank of Queensland Limited (mortgagee);

Lots 23 and 26 Deposited Plan 1249072, being parts of the land in Certificate of Title A/438085 and said to be in the possession of Philip Andrew Senior and Meghan Isobella Louise Senior (registered proprietors) and Alan Ainsley Senior and Susanne Edith Senior (mortgagees);

Lots 24 and 27 Deposited Plan 1249072, being parts of the land in Certificate of Title B/438085 and said to be in the possession of Corrie Genelle Stewart (registered proprietor) and ING Bank (Australia) Limited (mortgagee);

Lots 25 and 28 Deposited Plan 1249072, being parts of the land in Certificate of Title C/438085 and said to be in the possession of Karen Lisa Paynton (registered proprietor) and Westpac Banking Corporation (mortgagee);

Lots 43 and 45 Deposited Plan 1249094, being parts of the land in Certificate of Title CP/SP89136 and said to be in the possession of The Owners - Strata Plan No. 89136;

Lots 55 and 60 Deposited Plan 1249135, being parts of the land in Certificate of Title 2/214193 and said to be in the possession of Peter Kam Ho Cheung and Liza Yuk-Yue Cheung;

Lots 56 and 61 Deposited Plan 1249135, being parts of the land in Certificate of Title 1/214193 and said to be in the possession of Kim Dorothy Reynolds and Mark Johnathan Reynolds (registered proprietors) and Merman Investments Pty Limited (caveator);

Lots 57 and 62 Deposited Plan 1249135, being parts of the land in Certificate of Title 701/739095 and said to be in the possession of Peter Kam Ho Cheung and Liza Yuk-Yue Cheung (registered proprietors) and Suncorp-Metway Limited (mortgagee);

Lots 58 and 63 Deposited Plan 1249135, being parts of the land in Certificate of Title 702/739095 and said to be in the possession of Vincent James Polito and Maja Frolich (registered proprietors) and Community First Credit Union Limited (mortgagee);

Lots 59 and 64 Deposited Plan 1249135, being parts of the land in Certificate of Title 51/712309 and said to be in the possession of SDA Developments Pty Ltd (registered proprietor), Australia and New Zealand Banking Group Limited (mortgagee) and BFD Lighting Pty Limited (lessee);

Lots 16 and 22 Deposited Plan 1249136, being parts of the land in Certificate of Title A/438510 and said to be in the possession of Peter Kam Ho Cheung and Lira Yuk Yue Cheung (registered proprietors) and Commonwealth Bank of Australia (mortgagee);

Lots 17 and 23 Deposited Plan 1249136, being parts of the land in Certificate of Title B/438510 and said to be in the possession of Peter Kam Ho Cheung and Liza Yuk Yue Cheung (registered proprietors) and Commonwealth Bank of Australia (mortgagee);

Lots 18 and 24 Deposited Plan 1249136, being parts of the land in Certificate of Title 3/608325 and said to be in the possession of Peter Alan Roberts (registered proprietor) and Commonwealth Bank of Australia (mortgagee);

Lots 19 and 25 Deposited Plan 1249136, being parts of the land in Certificate of Title 2/608325 and said to be in the possession of Lassity Ann Martin (registered proprietor) and Westpac Banking Corporation (mortgagee);

Lots 20 and 26 Deposited Plan 1249136, being parts of the land in Certificate of Title 1/608325 and said to be in the possession of Kain Hieng Tan;

Lots 39 and 48 Deposited Plan 1249142, being parts of the land in Certificate of Title 1/723549 and said to be in the possession of Phillip Luford and Susan Patricia Luford;

Lots 40 and 49 Deposited Plan 1249142, being parts of the land in Certificate of Title 1/924580 and said to be in the possession of Elizabeth Anne Ellis (registered proprietor) and Suncorp-Metway Limited (mortgagee);

Lots 41 and 50 Deposited Plan 1249142, being parts of the land in Certificate of Title 1/924612 and said to be in the possession of Catharine Treharne Hughes;

Lots 42 and 51 Deposited Plan 1249142, being parts of the land in Certificate of Title 1/924582 and said to be in the possession of Richard Allen Carter and Melinda Jean Robertson (registered proprietors) and Newcastle Permanent Building Society Limited (mortgagee);

Lots 43 and 52 Deposited Plan 1249142, being parts of the land in Certificate of Title 1/924613 and said to be in the possession of Bo Property 1 Pty Ltd (registered proprietor) and Westpac Banking Corporation (mortgagee);

Lots 44 and 53 Deposited Plan 1249142, being parts of the land in Certificate of Title 1/924581 and said to be in the possession of Cryton Investments No 9 Pty Limited;

Lots 45 and 54 Deposited Plan 1249142, being parts of the land in Certificate of Title 1/306671 and said to be in the possession of Anne Elizabeth Picot (registered proprietor) and National Australia Bank Limited (mortgagee);

Lots 46 and 55 Deposited Plan 1249142, being parts of the land in Certificate of Title 2/306671 and said to be in the possession of Jennifer Anne Killen;

Lots 47 and 56 Deposited Plan 1249142, being parts of the land in Certificate of Title 46/6/111187 and said to be in the possession of Bar-Yochai Elbaz; and

Lots 51 and 52 Deposited Plan 1249508, being parts of the land in Certificate of Title 200/1227922 and said to be in the possession of Cryton Investments No 9 Pty Ltd, James Barrie Garner and Jeanette Edith Garner.

(RMS Papers: SF2019/001804; RO SF2018/131957)

(n2019-1592)

ROADS ACT 1993

Notice of Dedication of Land as Public Road at Ashley in the Moree Plains Shire Council Area

Roads and Maritime Services, by its delegate, dedicates the land described in the schedule below as public road under section 10 of the *Roads Act 1993*.

K DURIE

Manager, Compulsory Acquisition & Road Dedication Roads and Maritime Services

All that piece or parcel of land situated in the Moree Plains Shire Council area, Parish of Bogree and County of Courallie, shown as Lot 10 Deposited Plan 1237097.

(RMS Papers: SF2019/118589; RO SF2017/157412)

(n2019-1593)

Mining and Petroleum Notices

Pursuant to section 136 of the Mining Act 1992 and section 16 of the Petroleum (Onshore) Act 1991

NOTICE is given that the following applications have been received:

EXPLORATION LICENCE APPLICATIONS

(T19-1064)

No. 5814, SA EXPLORATION PTY LTD (ACN 152 429 377), area of 102 units, for Group 1, dated 4 June 2019. (Inverell Mining Division).

(T19-1065)

No. 5815, PARADIGM RESOURCES PTY LTD (ACN 602 694 155), area of 39 units, for Group 1, dated 5 June 2019. (Wagga Wagga Mining Division).

(T19-1068)

No. 5816, PANDA MINING PTY LTD (ACN 137 548 237), area of 65 units, for Group 1 and Group 2, dated 7 June 2019. (Broken Hill Mining Division).

(T19-1069)

No. 5817, GILMORE METALS PTY LTD (ACN 617 943 227), area of 39 units, for Group 1, dated 11 June 2019. (Wagga Wagga Mining Division).

(n2019-1594)

NOTICE is given that the following application has been withdrawn:

EXPLORATION LICENCE APPLICATION

(T19-1042)

No. 5799, PANDA MINING PTY LTD (ACN 137 548 237), County of Farnell and County of Yancowinna, Map Sheet (7134). Withdrawal took effect on 3 June 2019.

(n2019-1595)

NOTICE is given that the following applications for renewal have been received:

EXPLORATION LICENCE

(EF19/18871)

Exploration Licence No. 6428, RENISON COAL PTY LTD (ACN 100 163 942) AND NORTHERN ENERGY CORPORATION LIMITED (ACN 081 244 395), area of 585 hectares. Application for renewal received 5 June 2019.

(EF19/18974)

Exploration Licence No. 8100, SCORPIO RESOURCES PTY LTD (ACN 109 158 769), area of 50 units. Application for renewal received 5 June 2019.

(EF19/18932)

Exploration Licence No. 8448, EMC METALS AUSTRALIA PTY LTD (ACN 160 223 325), area of 6 units. Application for renewal received 5 June 2019.

MINING LEASE

(EF19/19034)

Mining Lease No. 1450 (Act 1992), BENGALLA MINING COMPANY PTY LIMITED (ACN 053 909 470), area of 177.2 hectares. Application for renewal received 6 June 2019.

(n2019-1596)

REQUESTED CANCELLATIONS

(EF19/19170)

Exploration Licence No. 8501 (Act 1992), KIRTELLE PTY LTD (ACN 056 726 562), County of Roxburgh and County of Wellington, Map Sheet (8831), area of 9 units. Request for cancellation was received on 7 June 2019.

(EF19/18839)

Consolidated Mining Lease No. 20 (Act 1992), SIBELCO AUSTRALIA LIMITED (ACN 000 971 844), County of Westmoreland, Map Sheet (8829-2-N), area of 75.92 hectares. Request for cancellation was received on 29 May 2019.

(n2019-1597)

Primary Industries Notices

SUBORDINATE LEGISLATION ACT 1989

Department of Primary Industries

Stock Medicines Regulation 2019

NOTICE is given in accordance with the *Subordinate Legislation Act 1989* (the Act) of the release of the draft Stock Medicines Regulation 2019 and the Regulatory Impact Statement for public comment.

The object of this Regulation is to remake with minor amendments, the provisions of the *Stock Medicines Regulation 2010*, which is repealed on 1 September 2019 by the Act.

The proposed Stock Medicines Regulation 2019 and the Regulatory Impact Statement are available from the NSW Department of Primary Industries website at

www.dpi.nsw.gov.au/biosecurity/discussion-papers

Submissions on the proposed Regulation are invited and will be accepted up to 6:00pm on Thursday 11 July 2019.

You can provide your written submission (including name, organisation & contact details) in either of the following ways:

Email your submission to: biosecuritylegislation@dpi.nsw.gov.au

Post your written submission to:

Biosecurity and Food Safety Policy, Legislation, Performance and Consultation NSW Department of Primary Industries Locked Bag 21 ORANGE NSW 2800

(n2019-1598)

Crown Land Notices

1300 886 235 www.crownland.nsw.gov.au

ROADS ACT 1993

ORDER

Transfer of Crown Road to a Council

In pursuance of the provisions of Section 152I of the *Roads Act 1993*, the Crown Road specified in Schedule 1 is transferred to the roads authority specified in Schedule 2 hereunder as from the date of publication of this notice and as from that date the road specified in Schedule 1 ceases to be a Crown road.

The Hon. Melinda Pavey, MP

Minister for Water, Property and Housing

SCHEDULE 1

Parish: Pambula
County: Auckland
Land District: Bega

LGA: Bega Valley Shire Council

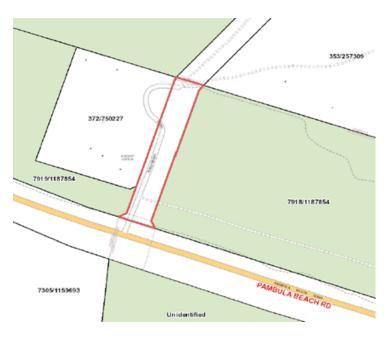
DESCRIPTION: East of Lots 7919 DP 1187854 and 372 DP 750227 as shown by red edge on diagram

below.

SCHEDULE 2

Roads Authority: Bega Valley Shire Council

Council's Ref: DA 97.1156 DoI Ref: 19/01022#01



SCHEDULE 1

Parish: Wyndham
County: Auckland
Land District: Bega

LGA: Bega Valley Shire Council

DESCRIPTION: North of Lots 176, 177 and 180 DP 750240 as shown by red edge on diagram below.

SCHEDULE 2

Roads Authority: Bega Valley Shire Council

Council's Ref: DA 2018.482 DoI Ref: 19/01022#02



SCHEDULE 1

Parish: Gnupa
County: Auckland
Land District: Bega

LGA: Bega Valley Shire Council

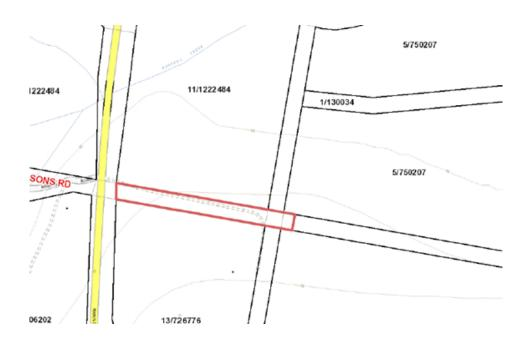
DESCRIPTION: South of Lot 11 DP 1222484 and part south of Lot 5 DP 750207 as shown by red edge

on diagram below.

SCHEDULE 2

Roads Authority: Bega Valley Shire Council

Council's Ref: DA 2018.219 DoI Ref: 19/01022#03



(n2019-1599)

NOTIFICATION OF CLOSING OF A ROAD

In pursuance of section 37 of the *Roads Act 1993* the road hereunder described is closed. The lands comprised therein cease to be public road and the rights of passage and access that previously existed in relation to the road are extinguished. Upon closing, title to the land, comprising the former public road, vests in the body specified in the Schedule hereunder.

The Hon Melinda Pavey, MP Minister for Water, Property and Housing

DESCRIPTION

Parish – Wollumbin; County – Rous

Land District – Murwillumbah; LGA Tweed

Road Closed: Lot 1 DP1249458

File No: 16/09660

SCHEDULE

On closing, the land within Lot/s Lot 1 DP1249458 will remain vested in The State of New South Wales as Crown land.

(n2019-1600)

NOTIFICATION OF DISPOSAL OF A CROWN ROAD

Section 152B Roads Act 1993

The road hereunder described has been disposed of under section 152B of the *Roads Act 1993*. In accordance with section 152H of that Act, the road comprised therein has ceased to be a Crown road and the rights of passage and access that previously existed in relation to the road are extinguished. Upon disposal, title to the land, comprising the former Crown road, is transferred to freehold.

The Hon Melinda Pavey, MP Minister for Water, Property and Housing

DESCRIPTION

Parish – Burrendong, Ironbarks; County – Wellington Land District – Wellington; LGA – Dubbo Regional

Road Disposed: Lots 1-9 DP 1227846

File No: 09/15503

(n2019-1601)

Section 152B Roads Act 1993

The road hereunder described has been disposed of under section 152B of the *Roads Act 1993*. In accordance with section 152H of that Act, the road comprised therein has ceased to be a Crown road and the rights of passage and access that previously existed in relation to the road are extinguished. Upon disposal, title to the land, comprising the former Crown road, is transferred to freehold.

The Hon Melinda Pavey, MP Minister for Water, Property and Housing

DESCRIPTION

Parish – Ironbarks; County – Wellington Land District – Wellington; LGA – Dubbo Regional

Road Disposed: Lot 1 DP 1238131

File No: 17/06163

(n2019-1602)

NOTIFICATION OF DISPOSAL OF A CROWN ROAD

Section 152B Roads Act 1993

The road hereunder described has been disposed of under section 152B of the *Roads Act 1993*. In accordance with section 152H of that Act, the road comprised therein has ceased to be a Crown road and the rights of passage and access that previously existed in relation to the road are extinguished. Upon disposal, title to the land, comprising the former Crown road, is transferred to freehold.

The Hon Melinda Pavey, MP Minister for Water, Property and Housing

DESCRIPTION

Parishes – Ironbarks, Cooper; County – Wellington Land District – Wellington; LGA – Dubbo Regional

Road Disposed: Lots 1-2 DP 1238129

File No: 17/06165

(n2019-1603)

NOTIFICATION OF DISPOSAL OF A CROWN ROAD

Section 152B Roads Act 1993

The road hereunder described has been disposed of under section 152B of the *Roads Act 1993*. In accordance with section 152H of that Act, the road comprised therein has ceased to be a Crown road and the rights of passage and access that previously existed in relation to the road are extinguished. Upon disposal, title to the land, comprising the former Crown road, is transferred to freehold.

The Hon Melinda Pavey, MP Minister for Water, Property and Housing

DESCRIPTION

Parish - Terraban; County - Bligh

Land District – Dunedoo; LGA – Warrumbungle

Road Disposed: Lot 1 DP 1238648

File No: 17/10112

(n2019-1604)

NOTIFICATION OF CLOSING OF A ROAD

In pursuance of the provisions of the *Roads Act 1993* and the savings and transitional provisions set out in clause 19A and 44 of Schedule 7 to the *Crown Land Management Act 2016*, which provide the Minister responsible for administering the *Crown Land Management Act 2016* with the power to close council roads under the provisions of the *Roads Act 1993* as in force immediately before the amendments had effect the road hereunder described is closed and the lands comprised therein cease to be public road and the rights of passage and access that previously existed in relation to the road is extinguished. Upon closing, title to the land, comprising the former public road, vests in the body specified in the Schedule hereunder.

The Hon Melinda Pavey, MP Minister for Water, Property and Housing

DESCRIPTION

Parish – Robertson; County – Buller Land District – Casino; LGA – Kyogle

Road Closed: Lots 1 and 2 DP1244140

File No: 07/2135

SCHEDULE

On closing, the land within Lot 1 DP1244140 will become vested in the State of New South Wales as Crown land. On closing, the land within Lot 2 DP1244140 will remain vested in the State of New South Wales as Crown land.

(n2019-1605)

NOTIFICATION OF DISPOSAL OF A CROWN ROAD

Section 152B Roads Act 1993

The road hereunder described has been disposed of under section 152B of the *Roads Act 1993*. In accordance with section 152H of that Act, the road comprised therein has ceased to be a Crown road and the rights of passage and access that previously existed in relation to the road are extinguished. Upon disposal, title to the land, comprising the former Crown road, is transferred to freehold.

The Hon Melinda Pavey, MP Minister for Water, Property and Housing

DESCRIPTION

Parish – Tuena; County – Georgiana

Land District – Crookwell; LGA – Upper Lachlan Shire

Road Disposed: Lot 2 DP 1251277

File No: GB06H235

(n2019-1606)

NOTIFICATION OF DISPOSAL OF A CROWN ROAD

Section 152B Roads Act 1993

The road hereunder described has been disposed of under section 152B of the *Roads Act 1993*. In accordance with section 152H of that Act, the road comprised therein has ceased to be a Crown road and the rights of passage and access that previously existed in relation to the road are extinguished. Upon disposal, title to the land, comprising the former Crown road, is transferred to freehold.

The Hon Melinda Pavey MP Minister for Water, Property and Housing

DESCRIPTION

Parish – Broughton; County – Camden Land District – Kiama; LGA – Kiama

Road Disposed: Lot 1 DP 1249272

File No: 17/11636

(n2019-1607)

Section 152B Roads Act 1993

The road hereunder described has been disposed of under section 152B of the *Roads Act 1993*. In accordance with section 152H of that Act, the road comprised therein has ceased to be a Crown road and the rights of passage and access that previously existed in relation to the road are extinguished. Upon disposal, title to the land, comprising the former Crown road, is transferred to freehold.

The Hon Melinda Pavey, MP Minister for Water, Property and Housing

DESCRIPTION

Parish – Hadleigh; County – Burnett Land District – Warialda; LGA – Gwydir

Road Disposed: Lot 18 DP 1239872

File No: 17/02882

(n2019-1608)

NOTIFICATION OF DISPOSAL OF A CROWN ROAD

Section 152B Roads Act 1993

The road hereunder described has been disposed of under section 152B of the *Roads Act 1993*. In accordance with section 152H of that Act, the road comprised therein has ceased to be a Crown road and the rights of passage and access that previously existed in relation to the road are extinguished. Upon disposal, title to the land, comprising the former Crown road, is transferred to freehold.

The Hon Melinda Pavey, MP Minister for Water, Property and Housing

DESCRIPTION

Parishes – Bringellet, Lowry; County – Bathurst Land District – Bathurst; LGA – Bathurst Regional

Road Disposed: Lot 1 DP 1251440

File No: 18/08252

(n2019-1609)

NOTIFICATION OF DISPOSAL OF A CROWN ROAD

Section 152B Roads Act 1993

The road hereunder described has been disposed of under section 152B of the *Roads Act 1993*. In accordance with section 152H of that Act, the road comprised therein has ceased to be a Crown road and the rights of passage and access that previously existed in relation to the road are extinguished. Upon disposal, title to the land, comprising the former Crown road, is transferred to freehold.

The Hon Melinda Pavey, MP Minister for Water, Property and Housing

DESCRIPTION

Parish – Birangan; County – Forbes Land District – Grenfell; LGA – Weddin

Road Disposed: Lot 1 DP 1216462

File No: CL/00212

(n2019-1610)

Section 152B Roads Act 1993

The road hereunder described has been disposed of under section 152B of the *Roads Act 1993*. In accordance with section 152H of that Act, the road comprised therein has ceased to be a Crown road and the rights of passage and access that previously existed in relation to the road are extinguished. Upon disposal, title to the land, comprising the former Crown road, is transferred to freehold.

The Hon Melinda Pavey, MP Minister for Water, Property and Housing

DESCRIPTION

Parish – Hardie; County – Urana

Land District – Deniliquin; LGA – Murrumbidgee

Road Disposed: Lot 3 DP 1246247

File No: 18/00113

(n2019-1611)

NOTIFICATION OF DISPOSAL OF A CROWN ROAD

Section 152B Roads Act 1993

The road hereunder described has been disposed of under section 152B of the *Roads Act 1993*. In accordance with section 152H of that Act, the road comprised therein has ceased to be a Crown road and the rights of passage and access that previously existed in relation to the road are extinguished. Upon disposal, title to the land, comprising the former Crown road, is transferred to freehold.

The Hon Melinda Pavey, MP Minister for Water, Property and Housing

DESCRIPTION

Parish – Pappinbarra; County – Macquarie

Land District – Port Macquarie; LGA – Port Macquarie-Hastings

Road Disposed: Lot 1 DP 1250679

File No: 11/07007

(n2019-1612)

NOTIFICATION OF DISPOSAL OF A CROWN ROAD

Section 152B Roads Act 1993

The road hereunder described has been disposed of under section 152B of the *Roads Act 1993*. In accordance with section 152H of that Act, the road comprised therein has ceased to be a Crown road and the rights of passage and access that previously existed in relation to the road are extinguished. Upon disposal, title to the land, comprising the former Crown road, is transferred to freehold.

The Hon Melinda Pavey, MP Minister for Water, Property and Housing

DESCRIPTION

Parish – Hampton; County – Bathurst Land District – Blayney; LGA – Blayney

Road Disposed: Lot 3 DP 1237337

File No: 13/03436

(n2019-1613)

Section 152B Roads Act 1993

The road hereunder described has been disposed of under section 152B of the *Roads Act 1993*. In accordance with section 152H of that Act, the road comprised therein has ceased to be a Crown road and the rights of passage and access that previously existed in relation to the road are extinguished. Upon disposal, title to the land, comprising the former Crown road, is transferred to freehold.

The Hon Melinda Pavey, MP Minister for Water, Property and Housing

DESCRIPTION

Parish – Hampton; County – Bathurst Land District – Blayney; LGA – Blayney

Road Disposed: Lot 2 DP 1237334

File No: 17/05931

(n2019-1614)

NOTIFICATION OF DISPOSAL OF A CROWN ROAD

Section 152B Roads Act 1993

The road hereunder described has been disposed of under section 152B of the *Roads Act 1993*. In accordance with section 152H of that Act, the road comprised therein has ceased to be a Crown road and the rights of passage and access that previously existed in relation to the road are extinguished. Upon disposal, title to the land, comprising the former Crown road, is transferred to freehold.

The Hon Melinda Pavey, MP Minister for Water, Property and Housing

DESCRIPTION

Parishes - Lowry, Bringellet; County - Bathurst Land District - Bathurst; LGA - Bathurst Regional

Road Disposed: Lot 4 DP 1251554, Lot 3 DP 1251555

File No: 18/08245

(n2019-1615)

NOTIFICATION OF DISPOSAL OF A CROWN ROAD

Section 152B Roads Act 1993

The road hereunder described has been disposed of under section 152B of the *Roads Act 1993*. In accordance with section 152H of that Act, the road comprised therein has ceased to be a Crown road and the rights of passage and access that previously existed in relation to the road are extinguished. Upon disposal, title to the land, comprising the former Crown road, is transferred to freehold.

The Hon Melinda Pavey, MP Minister for Water, Property and Housing

DESCRIPTION

Parish - Melrose; County - Roxburgh

Land District - Bathurst; LGA - Bathurst Regional

Road Disposed: Lot 2 DP 1251157

File No: 18/01560

(n2019-1616)

Section 152B Roads Act 1993

The road hereunder described has been disposed of under section 152B of the *Roads Act 1993*. In accordance with section 152H of that Act, the road comprised therein has ceased to be a Crown road and the rights of passage and access that previously existed in relation to the road are extinguished. Upon disposal, title to the land, comprising the former Crown road, is transferred to freehold.

The Hon Melinda Pavey, MP Minister for Water, Property and Housing

DESCRIPTION

Parish - Nelson; County - Wellesley

Land District - Cooma; LGA - Snowy Monaro Regional

Road Disposed: Lot 2 DP 1184058

File No: 11/04975

(n2019-1617)

NOTIFICATION OF DISPOSAL OF A CROWN ROAD

Section 152B Roads Act 1993

The road hereunder described has been disposed of under section 152B of the *Roads Act 1993*. In accordance with section 152H of that Act, the road comprised therein has ceased to be a Crown road and the rights of passage and access that previously existed in relation to the road are extinguished. Upon disposal, title to the land, comprising the former Crown road, is transferred to freehold.

The Hon Melinda Pavey, MP Minister for Water, Property and Housing

DESCRIPTION

Parish - Hunter; County - Hunter

Land District - Muswellbrook; LGA - Singleton

Road Disposed: Lot 1 DP 1241602

File No: 16/08735

(n2019-1618)

NOTIFICATION OF DISPOSAL OF A CROWN ROAD

Section 152B Roads Act 1993

The road hereunder described has been disposed of under section 152B of the *Roads Act 1993*. In accordance with section 152H of that Act, the road comprised therein has ceased to be a Crown road and the rights of passage and access that previously existed in relation to the road are extinguished. Upon disposal, title to the land, comprising the former Crown road, is transferred to freehold.

The Hon Melinda Pavey, MP Minister for Water, Property and Housing

DESCRIPTION

Parish - Norway; County - Westmoreland
Land District - Lithgow; LGA - Oberon

Road Disposed: Lot 3 DP 1241767

File No: 17/11672

(n2019-1619)

Section 152B Roads Act 1993

The road hereunder described has been disposed of under section 152B of the *Roads Act 1993*. In accordance with section 152H of that Act, the road comprised therein has ceased to be a Crown road and the rights of passage and access that previously existed in relation to the road are extinguished. Upon disposal, title to the land, comprising the former Crown road, is transferred to freehold.

The Hon Melinda Pavey, MP Minister for Water, Property and Housing

DESCRIPTION

Parish - Bringellet; County - Bathurst

Land District - Bathurst; LGA - Bathurst Regional

Road Disposed: Lot 2 DP 1250718

File No: 18/08249

(n2019-1620)

NOTIFICATION OF DISPOSAL OF A CROWN ROAD

Section 152B Roads Act 1993

The road hereunder described has been disposed of under section 152B of the *Roads Act 1993*. In accordance with section 152H of that Act, the road comprised therein has ceased to be a Crown road and the rights of passage and access that previously existed in relation to the road are extinguished. Upon disposal, title to the land, comprising the former Crown road, is transferred to freehold.

The Hon Melinda Pavey, MP Minister for Water, Property and Housing

DESCRIPTION

Parish - Tabrabucca; County - Roxburgh

Land District - Rylstone; LGA - Mid-Western Regional

Road Disposed: Lot 1 DP 1238841

File No: 10/15952

(n2019-1621)

NOTIFICATION OF DISPOSAL OF A CROWN ROAD

Section 152B Roads Act 1993

The road hereunder described has been disposed of under section 152B of the *Roads Act 1993*. In accordance with section 152H of that Act, the road comprised therein has ceased to be a Crown road and the rights of passage and access that previously existed in relation to the road are extinguished. Upon disposal, title to the land, comprising the former Crown road, is transferred to freehold.

The Hon Melinda Pavey, MP Minister for Water, Property and Housing

DESCRIPTION

Parishes - Narratoola, Wonnue; County - Townsend Land District - Deniliquin; LGA - Murray River

Road Disposed: Lots 11-13 DP 1248474

File No: 16/10953

(n2019-1622)

Section 152B Roads Act 1993

The road hereunder described has been disposed of under section 152B of the *Roads Act 1993*. In accordance with section 152H of that Act, the road comprised therein has ceased to be a Crown road and the rights of passage and access that previously existed in relation to the road are extinguished. Upon disposal, title to the land, comprising the former Crown road, is transferred to freehold.

The Hon Melinda Pavey, MP Minister for Water, Property and Housing

DESCRIPTION

Parish - Daley; County - Lincoln

Land District - Dubbo; LGA - Dubbo Regional

Road Disposed: Lot 1 DP 1250415

File No: 16/04112

(n2019-1623)

NOTIFICATION OF DISPOSAL OF A CROWN ROAD

Section 152B Roads Act 1993

The road hereunder described has been disposed of under section 152B of the *Roads Act 1993*. In accordance with section 152H of that Act, the road comprised therein has ceased to be a Crown road and the rights of passage and access that previously existed in relation to the road are extinguished. Upon disposal, title to the land, comprising the former Crown road, is transferred to freehold.

The Hon Melinda Pavey, MP Minister for Water, Property and Housing

DESCRIPTION

Parish - Nurung; County - Harden

Land District - Boorowa; LGA - Hilltops

Road Disposed: Lots 5, 7-8 DP 1250176

File No: 14/06842

(n2019-1624)

NOTIFICATION OF DISPOSAL OF A CROWN ROAD

Section 152B Roads Act 1993

The road hereunder described has been disposed of under section 152B of the *Roads Act 1993*. In accordance with section 152H of that Act, the road comprised therein has ceased to be a Crown road and the rights of passage and access that previously existed in relation to the road are extinguished. Upon disposal, title to the land, comprising the former Crown road, is transferred to freehold.

The Hon Melinda Pavey, MP Minister for Water, Property and Housing

DESCRIPTION

Parishes – Gooramma, Nurung; County – Harden

Land District – Boorowa; LGA – Hilltops

Road Disposed: Lots 1-4, 6, 9-15 DP 1250176

File No: 07/3029

(n2019-1625)

Section 152B Roads Act 1993

The road hereunder described has been disposed of under section 152B of the *Roads Act 1993*. In accordance with section 152H of that Act, the road comprised therein has ceased to be a Crown road and the rights of passage and access that previously existed in relation to the road are extinguished. Upon disposal, title to the land, comprising the former Crown road, is transferred to freehold.

The Hon Melinda Pavey, MP Minister for Water, Property and Housing

DESCRIPTION

 $Parish-Jillett;\ County-Bourke$

Land District – Wyalong; LGA – Bland

Road Disposed: Lot 1 DP 1249705 subject to easement for public access created by Deposited Plan 1249705

File No: 18/05816

(n2019-1626)

ROADS ACT 1993

ORDER

Transfer of Crown Road to a Council

In pursuance of the provisions of Section 152I of the *Roads Act 1993*, the Crown road specified in Schedule 1 is transferred to the roads authority specified in Schedule 2 hereunder as from the date of publication of this notice and as from that date the road specified in Schedule 1 ceases to be a Crown road.

The Hon Melinda Pavey, MP Minister for Water, Property and Housing

SCHEDULE 1

Parish: Deepwater and Parkes

County: Gough
Land District: Tenterfield

LGA: Glen Innes Severn

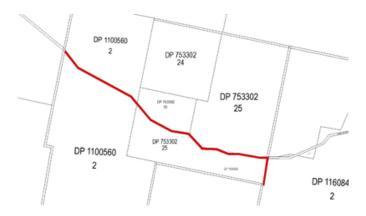
DESCRIPTION: Crown public road located within Lot 2 DP 1100560, road north and within Lot 25 DP

753302 and road east of Lot 25 DP 753302 as shown on diagram below.

SCHEDULE 2

Roads Authority: Glen Innes Severn Council

DoI Ref: 19/05198



(n2019-1627)

Section 152B Roads Act 1993

The road hereunder described has been disposed of under section 152B of the *Roads Act 1993*. In accordance with section 152H of that Act, the road comprised therein has ceased to be a Crown road and the rights of passage and access that previously existed in relation to the road are extinguished. Upon disposal, title to the land, comprising the former Crown road, is transferred to freehold.

The Hon Melinda Pavey, MP Minister for Water, Property and Housing

Road Disposed: Lot 1 DP 1208523

DESCRIPTION

Parish – Mooball; County – Rous

Land District – Murwillumbah; LGA – Tweed

File No: 14/03544

(n2019-1628)

NOTIFICATION OF CLOSING OF A ROAD

In pursuance of the provisions of the *Roads Act 1993* and the savings and transitional provisions set out in clause 19A and 44 of Schedule 7 to the *Crown Land Management Act 2016*, which provide the Minister responsible for administering the *Crown Land Management Act 2016* with the power to close council roads under the provisions of the *Roads Act 1993* as in force immediately before the amendments had effect the road hereunder described is closed and the lands comprised therein cease to be public road and the rights of passage and access that previously existed in relation to the road is extinguished. Upon closing, title to the land, comprising the former public road, vests in the body specified in the Schedule hereunder.

The Hon Melinda Pavey, MP Minister for Water, Property and Housing

DESCRIPTION

Parish – Warrie & Murrumbidgerie; County – Lincoln Land District – Dubbo; LGA – Dubbo Regional

Road Closed: Lots 1, 2 & 3 DP 1252807

File No: 18/04453

SCHEDULE

On closing, the land within Lots 1, 2 & 3 DP1252807 will remain vested or will become vested in the State of New South Wales as Crown land.

(n2019-1629)

ERRATUM

IN the NSW Government Gazette of 11 January 1991, folios 343 – 344 under the heading "Declaration of Roads to be Public Roads – Town of Wentworth", the reference to Road adjacent to north-western boundaries of DP763036, DP763037, DP763038, DP763039, part DP763040, Portions 143, 144 should have read Road adjacent to north-western boundaries of Lots 3036 and 3037 DP 765233, Lots 3038, 3039 and 3040 DP 765234 and Portions 143 and 144.

File Reference: WL90 H127 The Hon. Melinda Pavey, M.P.

Minister for Water, Property and Housing

(n2019-1630)

FORESTRY ACT 2012

REVOCATION OF DEDICATION

In pursuance of the provisions of clause 7 of Schedule 2 of the *Forestry Act 2012*, I, PAUL TOOLE, Minister for Lands and Forestry, being the Minister of the Crown charged with the administration of the *Forestry Act 2012*, having considered a report from the Forestry Corporation of New South Wales, DO HEREBY revoke the dedication of the hereinafter described land and declare the land is transferred to the Forestry Corporation of New South Wales.

PAUL TOOLE, MP Minister for Lands and Forestry

EASTERN DIVISION

LAND DISTRICT OF BATHURST; OBERON COUNCIL AREA;

NORTHERN FORESTRY REGION

All those pieces or parcels of land situated in the Parish of Swatchfield, County of Westmoreland, being Lot 158 in Deposited Plan 757072 Crown Plan 4166.1502 and Lot 159 in Deposited Plan 757072 Crown Plan 4167.1502 and being part of Vulcan State Forest No. 621 No. 12 Extension dedicated 11 January 1957 and Lot 6216 in Deposited Plan 1202677 being part of Vulcan State Forest No. 621 No. 3 Extension dedicated 18 October 1929.

[F2012/00782]

(n2019-1631)

NOTIFICATION OF DISPOSAL OF A CROWN ROAD

Section 152B Roads Act 1993

The road hereunder described has been disposed of under section 152B of the *Roads Act 1993*. In accordance with section 152H of that Act, the road comprised therein has ceased to be a Crown road and the rights of passage and access that previously existed in relation to the road are extinguished. Upon disposal, title to the land, comprising the former Crown road, is transferred to freehold.

The Hon Melinda Pavey, MP Minister for Water, Property and Housing

DESCRIPTION

Parish - Lismore; County - Rous Land District - Lismore; LGA - Lismore

Road Disposed: Lots 1-2 DP 1243938

File No: 18/02869

(n2019-1632)

NOTIFICATION OF CLOSING OF A ROAD

In pursuance of the provisions of the *Roads Act 1993* and the savings and transitional provisions set out in clause 19A and 44 of Schedule 7 to the *Crown Land Management Act 2016*, which provide the Minister responsible for administering the *Crown Land Management Act 2016* with the power to close council roads under the provisions of the *Roads Act 1993* as in force immediately before the amendments had effect the road hereunder described is closed and the lands comprised therein cease to be public road and the rights of passage and access that previously existed in relation to the road is extinguished. Upon closing, title to the land, comprising the former public road, vests in the body specified in the Schedule hereunder.

The Hon Melinda Pavey, MP Minister for Water, Property and Housing

DESCRIPTION

Parish - Hebden, Napier; County - Urana Land District - Urana; LGA - Lockhart

Road Closed: Lots 31 & 32 DP1251504

File No: 18/08136

SCHEDULE

On closing, the land within Lot 31 DP1251504 will remain vested in the State of New South Wales as Crown land. On closing, the land within Lot 32 DP1251504 will become vested in the State of New South Wales as Crown land.

(n2019-1633)

NOTIFICATION OF DISPOSAL OF A CROWN ROAD

Section 152B Roads Act 1993

The road hereunder described has been disposed of under section 152B of the *Roads Act 1993*. In accordance with section 152H of that Act, the road comprised therein has ceased to be a Crown road and the rights of passage and access that previously existed in relation to the road are extinguished. Upon disposal, title to the land, comprising the former Crown road, is transferred to freehold.

The Hon Melinda Pavey, MP Minister for Water, Property and Housing

DESCRIPTION

Parish - Wayo; County - Argyle

Land District - Goulburn; LGA - Goulburn Mulwaree

Road Disposed: Lot 1 DP 1246149

File No: 18/04125

(n2019-1634)

NOTIFICATION OF DISPOSAL OF A CROWN ROAD

Section 152B Roads Act 1993

The road hereunder described has been disposed of under section 152B of the *Roads Act 1993*. In accordance with section 152H of that Act, the road comprised therein has ceased to be a Crown road and the rights of passage and access that previously existed in relation to the road are extinguished. Upon disposal, title to the land, comprising the former Crown road, is transferred to freehold.

The Hon Melinda Pavey, MP Minister for Water, Property and Housing

DESCRIPTION

Parish - Teven; County - Rous Land District - Lismore; LGA - Byron

Road Disposed: Lot 2 DP 1245323

File No: 18/03413

(n2019-1635)

CROWN LAND MANAGEMENT ACT 2016

REVOCATION OF RESERVATION OF CROWN LAND

Pursuant to section 2.11 of the *Crown Land Management Act 2016*, the reservation of Crown land specified in Column 1 of the following Schedule is revoked to the extent specified opposite in Column 2 of the Schedule.

The Hon Melinda Pavey, MP Minister for Water, Property and Housing

Column 1	Column 2
Land District: Armidale	The part being
Local Government Area: Armidale Regional Council	Whole Lots: Lots 387-388, 395 DP 755834 Parish Metz
Locality: Hillgrove	County Sandon
Reserve No. 96204	Area: about 3104 square metres

Column 1	Column 2
Public Purpose: future public requirements	
Notified: 20 August 1982	
County Sandon	
File Reference: AE83H124	

(n2019-1636)

REVOCATION OF RESERVATION OF CROWN LAND

Pursuant to section 2.11 of the Crown Lands Management Act 2016, the reservation of Crown land specified in Column 1 of the Schedule hereunder is revoked to the extent specified opposite thereto in Column 2 of the Schedule.

The Hon Melinda Pavey, MP Minister for Water, Property and Housing

SCHEDULE

Column 1	Column 2
Parish: Picton	The part of reserve 78319 overlaying
County: Yancowinna	Lot 5661 DP 757298 being an area of
Land District: Willyama	approximately 727 m ²
Local Government Area: Broken Hill	
Locality: Broken Hill	These parts co-exists with Western
Reserve No: 78319	Lands Lease 13426
Public Purpose: Future Public Requirements	
Notified: 10 February 1956	
File Reference WLL13426-1#01	

(n2019-1637)

REVOCATION OF RESERVATION OF CROWN LAND

Pursuant to section 2.11 of the *Crown Lands Management Act 2016*, the reservation of Crown land specified in Column 1 of the Schedule hereunder is revoked to the extent specified opposite thereto in Column 2 of the Schedule.

The Hon Melinda Pavey, MP

Minister for Water, Property and Housing

SCHEDULE

Column 1	Column 2
Parish: Kerie	The whole of reserve 45792 being the
County: Yanda	part of Lot 6190 DP 769040 with an
Land District: Bourke	area of approximately 4.24 ha
Local Government Area: Bourke	
Locality: Louth	This part co-exists with Western Lands
Reserve No: 45792	Lease 2253
Public Purpose: Trigonometrical Station	
Notified: 28 September 1910	
File Reference WLL980-1#01	

(n2019-1638)

CROWN LAND MANAGEMENT ACT 2016

NOTICE - CROWN LAND TO BE USED OR OCCUPIED FOR OTHER PURPOSE UNDER S 2.18(2)(b)

Pursuant to section 2.18(2)(b) of the *Crown Land Management Act 2016*, the Crown land specified in Column 2 of the following Schedule is proposed to be used or occupied under a relevant interest granted for the purpose(s) specified in Column 1 of the following Schedule.

The Hon Melinda Pavey, MP Minister for Water, Property and Housing

Schedule

Column 1	Column 2
recreation	Reserve No. 90863
(relevant interest - Licence 601456)	Public Purpose: water supply
golf course	Notified: 12 August 1977
(relevant interest - Licence 601456)	File Reference: WL92H484
club house	
(relevant interest - Licence 601456)	

Schedule

Column 1	Column 2
dugout	Reserve No. 1013834
(relevant interest - Licence 609293)	Public Purpose: future public requirements
	Notified: 29 June 2007
	File Reference: WL86H167

Schedule

Column 1	Column 2
club house	Reserve No. 1013834
(relevant interest - Licence 601456)	Public Purpose: future public requirements
recreation	Notified: 29 June 2007
(relevant interest - Licence 601456)	File Reference: WL92H484
golf course	
(relevant interest - Licence 601456)	

Schedule

Column 1	Column 2
motor cycle training track	Reserve No.1013791
(relevant interest - Licence 604487)	Public Purpose: future public requirements
	Notified: 29 June 2007
	File Reference: 19/02149

Column 1	Column 2
bridge	Reserve No. 42811
(relevant interest - Licence 606032)	Public Purpose: travelling stock
temporary site office	Notified: 17 June 1908
(relevant interest - Licence 606032)	File Reference: 19/03139
road construction	

Column 1	Column 2
(relevant interest - Licence 606032)	
site investigation	
(relevant interest - Licence 606032)	

Column 1	Column 2
access	Reserve No. 48582
(relevant interest - Licence 601207)	Public Purpose: camping, travelling stock
earthworks	Notified: 5 March 1913
(relevant interest - Licence 601207)	File Reference: 18/09523

Schedule

Column 1	Column 2
access	Reserve No. 73242
(relevant interest - Licence 602389)	Public Purpose: public utility
	Notified: 29 July 1949
	File Reference: 18/09880

Schedule

Column 1	Column 2
communication facilities	Reserve No. 752048
(relevant interest - Licence 609284)	Public Purpose: future public requirements
	Notified: 29 June 2007
	File Reference: 08/6163

Schedule

Column 1	Column 2
access	Reserve No. 15267
(relevant interest - Licence 601207)	Public Purpose: camping, travelling stock
earthworks	Notified: 27 February 1892
(relevant interest - Licence 601207)	File Reference: 18/09523
storage area	
(relevant interest - Licence 601207)	

Column 1	Column 2
access	Reserve No. 25263
(relevant interest - Licence 601207)	Public Purpose: camping, travelling stock
earthworks	Notified: 23 December 1896
(relevant interest - Licence 601207)	File Reference: 18/09523

Column 1	Column 2
access	Reserve No. 47789
(relevant interest - Licence 601207)	Public Purpose: camping, water
earthworks	Notified: 12 June 1912
(relevant interest - Licence 601207)	File Reference: 18/09523

Schedule

Column 1	Column 2
access	Reserve No. 83688
(relevant interest - Licence 601207)	Public Purpose: public pound
earthworks	Notified: 19 January 1962
(relevant interest - Licence 601207)	'File Reference: 18/09523

Schedule

Column 1	Column 2
access	Reserve No. 87509
(relevant interest - Licence 601207)	Public Purpose: travelling stock
earthworks	Notified: 14 November 1969
(relevant interest - Licence 601207)	File Reference: 18/09523
storage area	
(relevant interest - Licence 601207)	

Schedule

Column 1	Column 2
access	Reserve No. 190003
(relevant interest - Licence 601207)	Public Purpose: preservation of native flora and fauna
earthworks	Notified: 20 June 1986
(relevant interest - Licence 601207)	File Reference: 18/09523

Schedule

Column 1	Column 2
earthworks	Reserve No. 755113
(relevant interest - Licence 601207)	Public Purpose: future public requirements
access	Notified: 29 June 2007
(relevant interest - Licence 601207)	File Reference: 18/09523

Column 1	Column 2
slipway	Reserve No. 56146
(relevant interest - Licence 599364)	Public Purpose: generally
jetty	Notified: 11 May 1923
(relevant interest - Licence 599364)	File Reference: 18/06812
seawall	
(relevant interest - Licence 590888)	
reclamation	

Column 1	Column 2
(relevant interest - Licence 590888)	
ramp	
(relevant interest - Licence 590888)	
pontoon	
(relevant interest - Licence 590888)	
piles	
(relevant interest - Licence 590888)	
reclamation	
(relevant interest - Licence 578729)	

Column 1	Column 2
reclamation	Reserve No. 1011268
(relevant interest - Licence 578729)	Public Purpose: future public requirements
seawall	Notified: 3 February 2006
(relevant interest - Licence 590888)	File Reference: 17/00659
reclamation	
(relevant interest - Licence 590888)	
ramp	
(relevant interest - Licence 590888)	
pontoon	
(relevant interest - Licence 590888)	
piles	
(relevant interest - Licence 590888)	
slipway	
(relevant interest - Licence 599364)	
jetty	
(relevant interest - Licence 599364)	

(n2019-1639)

NOTIFICATION OF CLOSING OF A ROAD

In pursuance of the provisions of the *Roads Act 1993* and the savings and transitional provisions set out in clause 44 of Schedule 7 to the *Crown Land Management Act 2016*, the road hereunder described is closed and the lands comprised therein cease to be public road and the rights of passage and access that previously existed in relation to the road is extinguished. Upon closing, title to the land, comprising the former public road, vests in the body specified in the Schedule hereunder.

The Hon Melinda Pavey, MP Minister for Water, Property and Housing

DESCRIPTION

Parish - Mooball & Nullum; County - Rous Land District - Murwillumbah; LGA - Tweed

Road Closed: Lot 1 DP 1240279 and Lot 2 DP 1240279

File No: 17/02077

SCHEDULE

On closing, the land within Lot 1 DP 1240279 and Lot 2 DP 1240279 will remain vested in the State of New South Wales as Crown land.

(n2019-1640

NOTIFICATION OF DISPOSAL OF A CROWN ROAD

Section 152B Roads Act 1993

The road hereunder described has been disposed of under section 152B of the *Roads Act 1993*. In accordance with section 152H of that Act, the road comprised therein has ceased to be a Crown road and the rights of passage and access that previously existed in relation to the road are extinguished. Upon disposal, title to the land, comprising the former Crown road, is transferred to freehold.

The Hon Melinda Pavey, MP Minister for Water, Property and Housing

DESCRIPTION

Parish - Vernon; County - Parry Land District - Walcha; LGA - Walcha

Road Disposed: Lot 1 DP 1224354

File No: 15/09945

(n2019-1641)

NOTIFICATION OF DISPOSAL OF A CROWN ROAD

Section 152B Roads Act 1993

The road hereunder described has been disposed of under section 152B of the *Roads Act 1993*. In accordance with section 152H of that Act, the road comprised therein has ceased to be a Crown road and the rights of passage and access that previously existed in relation to the road are extinguished. Upon disposal, title to the land, comprising the former Crown road, is transferred to freehold.

The Hon Melinda Pavey, MP Minister for Water, Property and Housing

DESCRIPTION

Parish - Timbarra; County - Drake Land District - Casino; LGA - Tenterfield

Road Disposed: Lot 1 DP 1244476

File No: 16/05011

(n2019-1642)

NOTIFICATION OF DISPOSAL OF A CROWN ROAD

Section 152B Roads Act 1993

The road hereunder described has been disposed of under section 152B of the *Roads Act 1993*. In accordance with section 152H of that Act, the road comprised therein has ceased to be a Crown road and the rights of passage and access that previously existed in relation to the road are extinguished. Upon disposal, title to the land, comprising the former Crown road, is transferred to freehold.

The Hon Melinda Pavey, MP Minister for Water, Property and Housing

DESCRIPTION

Parish - Breadalbane; County - Argyle

Land District - Goulburn; LGA - Goulburn Mulwaree

Road Disposed: Lot 3 DP 1241495

File No: 17/10912

(n2019-1643)

CROWN LAND MANAGEMENT ACT 2016

NOTICE – CROWN LAND TO BE USED OR OCCUPIED FOR OTHER PURPOSE UNDER S 2.18(2)(b)

Pursuant to section 2.18(2)(b) of the *Crown Land Management Act 2016*, the Crown land specified in Column 2 of the following Schedule is proposed to be used or occupied under a relevant interest granted for the purpose(s) specified in Column 1 of the following Schedule.

The Hon. Melinda Pavey, MP Minister for Water, Property and Housing

Schedule

Column 1	Column 2
pump station	Reserve No. 89099
(relevant interest – Licence 602059)	Public Purpose: public recreation
pipeline	Notified: 7 December 1973
(relevant interest – Licence 602059)	File Reference: 18/09588
rock armouring	
(relevant interest – Licence 602059)	

(n2019-1644)

Water Notices

NATURAL RESOURCES ACCESS REGULATOR

Lower Gwydir Valley Floodplain

An application has been received from **Kenneth Bruce and Amanda Margaret Harris** to authorise **existing levees** for the prevention of inundation of land and water storage on Lots 6,7,8,9,11,12,16 & 27 DP 750496, Lot 21 DP 1199222, Lot 11 DP 822948 and Lot 4 DP 1216188 Parish of Pially, County of Benarba and Lots 30,32,33,34 DP 750496, Lot 111 DP 1199221 Parish of Dangar County of Benarba, (Ref: 90CW811055).

The subject of the application is within a Proclaimed (declared) Local Area under section 5(4) of the *Water Act* 1912, for approval under section 167(1) of part 8 of the Act.

Objections to the granting of the approval must be registered in writing to the Natural Resources Access Regulator, 4 Marsden Park Road, CALALA NSW 2340 within 28 days of this notice being published. The objection must include your name, address and specification of the grounds of objection.

Direct any queries to Chris Binks, Water Regulation Officer, on (02) 6763 1465.

(n2019-1645)

NOTICE OF PETITION FOR A PRIVATE WATER SUPPLY DISTRICT PURSUANT TO SECTION 144 (3) OF THE WATER MANAGEMENT ACT 2000

Pursuant to Section 144 of the *Water Management Act 2000* a petition has been received from landholders for the addition of lands to the Gunbar Private Water Supply District. Particulars of the petition including the plan showing the boundary of the private irrigation district, the names and the titles are available for viewing on request at the offices of the Department of Industry Natural Resources Access Regulator, 209 Cobra St Dubbo NSW 2830. Any queries please call (02) 68417447 Jeanette Nestor, Water Regulation Officer.

Objections to the petition must be registered in writing to the Natural Resources Access Regulator, PO Box 717, Dubbo NSW 2830 within 28 days of the publication of this notice. The objection must include your name and address and specify the grounds of the objection.

Signed at 209 Cobra Street, Dubbo this 11th day of June 2019.

Graeme White
Director Regional Water Regulation (West-Murray Darling)
Natural Resources Access Regulator
Department of Industry
Signed for the Minister for Water, Property and Housing
(by delegation)

(n2019-1646)

SUBORDINATE LEGISLATION ACT 1989

Proposed Dams Safety Regulation 2019

Notice is given, under section 5 (2) (a) of the *Subordinate Legislation Act 1989* that the Department of Industry invites comments and submissions by those who are interested in the proposed Dams Safety Regulation 2019.

The object of this Regulation is to provide for the following matters under the Dams Safety Act 2015:

- (a) the declaration of dams,
- (b) the consequence category of declared dams,
- (c) operation and maintenance plans and emergency plans for declared dams,
- (d) safety management systems for declared dams,
- (e) other safety requirements for declared dams,
- (f) the provision of dams safety standards reports to Dams Safety NSW,
- (g) the keeping of records,
- (h) the appointment of authorised officers,
- (i) savings and transitional provisions consequent on the commencement of the Dams Safety Act 2015.

The proposed Regulation and regulatory impact statement are available online on the Dams Safety website www.damsafety.nsw.gov.au and the Have Your Say website at www.nsw.gov.au/improving-nsw/have-your-say/. Face to face and phone consultation session dates and times are published on the Dams Safety website.

Comments and submissions close on 5 July 2019.

(n2019-1647)

Other Government Notices

APPRENTICESHIP AND TRAINEESHIP ACT 2001

NOTICE is given under Section 5 of the *Apprenticeship and Traineeship Act 2001* that the Commissioner for Vocational Training has:

Designated and repealed the following traineeship vocations:

1 Vocational Training Orders

Designated the following traineeship vocation:

• Property Services – Real Estate Practice

Repealed the following traineeship vocations:

- Property Services Agency
- Property Services Operations
- Property Services Real Estate
- Property Services Stock and Station Agency

Designated the following traineeship vocations:

- Furnishing Blinds, Awnings, Security Screens and Grilles
- Furnishing Kitchen and Bathroom Design

Repealed the following traineeship vocations:

- Furnishing Blinds, Awnings, Security Screens and Grills
- Furnishing Designs of Kitchens, Bathrooms and Interior Spaces
- Furnishing Kitchens and Bathrooms Retail Services

Under Section 6 of the Apprenticeship and Traineeship Act 2001.

The made Vocational Training Orders specify the following matters in relation to requirements of the vocation including:

- the nominal term of the traineeship
- the probationary period
- the qualification awarded in regard to the vocation, and
- any other appropriate matters.

A copy of made Vocational Training Orders may be obtained at any NSW Training Services Regional Office of the Department of Industry.

2 Commencement

These Vocational Training Order will commence on 14 June 2019 the day on which it is published in the NSW Government Gazette and take effect when published on the same day on the Training Services NSW website at https://www.training.nsw.gov.au/cib_vto/index.html.

(n2019-1648)

ASSOCIATIONS INCORPORATION ACT 2009

Cancellation of Registration pursuant to Section 76

TAKE NOTICE that the registration of the following associations is cancelled by this notice pursuant to section 76 of the *Associations Incorporation Act 2009*.

ACCESS TO JUSTICE FOR WESTERN SYDNEY INCORPORATED	INC1301131
ADL OFFICIAL LEAGUE INCORPORATED	INC1301493
ASSOCIATION OF AUSTRALIAN MUSICIANS INCORPORATED	INC1301174
ASSOCIATION OF BONG CITIZENS IN AUSTRALIA (ABCA) INCORPORATED	INC1301483

AUSTRALIA JIANGSU PROVINCE ASSOCIATION OF COMMERCE AND INDUSTRY INCORPORATED	INC1301137
AUSTRALIA LIGHT & SALT CHURCH INCORPORATED	INC9896519
AUSTRALIA-CHINA AGRICULTURAL TECHNOLOGY INCORPORATED	INC1301025
AUSTRALIAN AND CHINESE ARTISTS INCORPORATED	INC1301111
AUSTRALIAN LEBANESE HAWKERS RUGBY UNION FOOTBALL CLUB INCORPORATED	INC1301105
AUSTRALIAN PALESTINIAN WOMEN ASSOCIATION INCORPORATED	INC1301107
AUSTRALIA'S FRIEND TO SOUTH SUDAN-NSW INCORPORATED	INC1301488
BANGLADESH POLICY FORUM (B.P.F) INCORPORATED	INC1301164
BINDA PROGRESS ASSOCIATION INCORPORATED	INC9879567
BINNAWAY SWIMMING CLUB INCORPORATED	INC1301472
BUSTED KNUCKLE CAR CLUB INCORPORATED	INC9897613
CENTRAL COAST COLLECTIVE INC	INC1301154
CENTRE FOR NEPALI RELIGIONS INCORPORATED	INC1301086
CREATING HOPE IN CAMBODIA INCORPORATED	INC1301410
CULBURRA BEACH SENIOR TOUCH FOOTBALL ASSOCIATION INCORPORATED	INC1200147
CYSTIC FIBROSIS FUNDRAISING RIVERINA INCORPORATED	INC1301460
DAWAH ON THE STREET INCORPORATED	INC1301431
DYLAN'S RIDE FOR CANCER INCORPORATED	INC1301396
EASTERN SUBURBS NETBALL ASSOCIATION INCORPORATED	INC1301017
ETIHADIA QARABAGH INCORPORATED	INC9895642
FED UP CAMPAIGN INCORPORATED	INC1301442
FILIPINO AUSTRALIAN BASKETBALL INCORPORATED	INC1300906
FILIPINO NURSES ASSOCIATION OF AUSTRALIA (NSW)	INC1301046
GOULBURN MUSICAL SOCIETY INCORPORATED	INC9875213
GRAFTON FLYERS INCORPORATED	INC1301037
GRENFELL AGRICULTURAL BUREAU INCORPORATED	INC9879080
GRG DAD'S CLUB INCORPORATED	INC1301389
HOJU TONGSAMO INCORPORATED	INC1301409
HORSES IN DROUGHT INCORPORATED	INC9880430
IRAQI FUTURE FORUM INCORPORATED	INC1301400
KIDS CANCER RELIEF NSW INC	INC9895423
KS FUND INCORPORATED	INC9893769
LEICHHARDT FLYING CLUB INC.	Y0826226
MINANG SAIYO SYDNEY INCORPORATED	INC9896248
MJD INCORPORATED	INC1301027
NEPALI TOUCH AUSTRALIA INCORPORATED	INC1300880
NIKS VISION INCORPORATED	INC1301406
NO OPEN CUT MINE FOR AWABA INCORPORATED	INC9885213
NORTH GOSFORD DOG OWNERS ASSOCIATION INCORPORATED	INC1301109
NSW APOSTOLIC SPDC YOUTH INCORPORATED	INC1301056
OVERSEAS INDIAN CULTURAL CONGRESS (OICC) SYDNEY INCORPORATED	INC1301138

PHILIPPINE AUSTRALIAN DISASTER EMERGENCY RESPONSE (PADER) INCORPORATED	INC1301445
RICHMOND GREYHOUND SOCIAL CLUB INCORPORATED	INC1301544
ROOFTOP APPRECIATION SOCIETY INCORPORATED	INC1301471
SICILIAN CULTURAL CENTRE OF AUSTRALIA INCORPORATED	INC1301038
SOUTH CREEK FOOTBALL CLUB INCORPORATED	INC1300973
SOUTH SYDNEY TOUCH ASSOCIATION INCORPORATED	INC9885430
STEP UP INLE INCORPORATED	INC1301159
SUDANESE AUSTRALIAN WELFARE SUPPORT SERVICES INCORPORATED	INC1301160
SWEET MANDARIN LANGUAGE ACADEMY INC	INC1301458
SYDNEY COVENANT UNITING CHURCH INCORPORATED	INC9895725
SYDNEY TRINITY CHURCH INCORPORATED	INC1301385
TARALGA LANDSCAPE GUARDIANS INCORPORATED	INC9882714
THAI PONGAL ASSOCIATION INCORPORATED	INC1301449
THE ROUND HUT VILLAGE INCORPORATED	INC1301153
WAGGA WAGGA SOARING CLUB INCORPORATED	INC9888060
WORKING EQUITATION NSW INCORPORATED	INC1301102
YENDA MUSIC CLUB INCORPORATED	INC1301415
YENEUNG COMMUNITY CHURCH INCORPORATED	INC1300885
YESUMAUL MUTUAL AID SOCIETY INCORPORATED	INC1301404
YOUNG CHRISTIAN ASSOCIATION OF SOUTH SUDAN INCORPORATED	INC1301170

Cancellation is effective as at the date of gazettal.

Dated this 12th day of June 2019.

Diane Duggan Delegate of the Commissioner NSW Fair Trading

(n2019-1649)

GEOGRAPHICAL NAMES ACT 1966

PURSUANT to the provisions of Section 8 of the *Geographical Names Act 1966*, the Geographical Names Board hereby notifies that it proposes to assign the name:

Beckenham Reserve for a reserve located at the corner of Botany Road and Wentworth Avenue in Mascot.

The position and extent for this feature is recorded and shown within the Geographical Names Register of New South Wales. The proposal can be viewed and submissions lodged on the Geographical Names Board website at www.gnb.nsw.gov.au from 11 June until 11 July 2019. Alternatively, email submissions may be lodged with the Secretary, Geographical Names Board, at ss-gnb@finance.nsw.gov.au or written submissions mailed to 346 Panorama Ave, Bathurst, NSW 2795.

In accordance with Section 9 of the *Geographical Names Act 1966*, all submissions lodged may be subject to a Government Information (Public Access) application and may be viewed by a third party to assist the Board in considering this proposal.

NARELLE UNDERWOOD Chair Geographical Names Board PO Box 143 BATHURST NSW 2795

(n2019-1650)

POISONS AND THERAPEUTIC GOODS REGULATION 2008

ORDER

Withdrawal of Drug Authority

In accordance with the provisions of clause 175(1) of the *Poisons and Therapeutic Goods Regulation 2008* an Order has been made on **Dr Susan Sara Boyd (MED0001653907)**, of SYDNEY NSW 2000, prohibiting her until further notice, as a medical practitioner, from supplying or having possession of drugs of addiction as authorised by clause 101 of the Regulation and issuing a prescription for a drug of addiction as authorised by clause 77 of the Regulation.

This Order is to take effect on and from 14 June 2019.

Dated at Sydney, 6 June 2019.

ELIZABETH KOFF Secretary, NSW Health

(n2019-1651)

SUBORDINATE LEGISLATION ACT 1989

Department of Primary Industries

Fisheries Management (General) Regulation 2019

NOTICE is given in accordance with the *Subordinate Legislation Act 1989* (the Act) of the release of the draft Fisheries Management (General) Regulation 2019 and the Regulatory Impact Statement for public comment.

The object of this Regulation is to remake with amendments, the provisions of the *Fisheries Management* (General) Regulation 2010, which is repealed on 1 September 2019 by the Act.

The proposed Fisheries Management (General) Regulation 2019, the Regulatory Impact Statement, an online survey form and more information are available from the NSW Department of Primary Industries website at https://www.dpi.nsw.gov.au/about-us/legislation/list/staged-repeal-of-fisheries-management-general-regulation-2010

More information is available NSW Government's Have Your Say website at www.nsw.gov.au/improving-nsw/have-your-say/

Submissions on the proposed Regulation are invited and will be accepted up to 11:59pm on Tuesday 9 July. Submissions should be submitted via the Have Your Say website, DPI website, email (fisheries.submissions@dpi.nsw.gov.au) or post to:

Fisheries Management (General) Regulation Submission NSW Department of Primary Industries, Fisheries PO Box 7526 Silverwater NSW 1811

(n2019-1652)

COUNCIL NOTICES

BALLINA SHIRE COUNCIL

ROADS ACT 1993

Naming of Roads

ERRATUM

In the notice published in NSW Government Gazette No 57 of 7 June 2019, page/number 1894, the words "FRANGIPANI COURT" are replaced with "FRANGIPANI CIRCUIT". This notice corrects that error.

The gazettal date remains 7 June 2019.

PAUL HICKEY General Manager Ballina Shire Council PO Box 450, BALLINA NSW 2478

(n2019-1653)

BLACKTOWN CITY COUNCIL

ROADS ACT 1993

LAND ACQUISITION (JUST TERMS COMPENSATION) ACT 1991 NOTICE OF COMPULSORY ACQUISITION OF LAND

Blacktown City Council declares with the approval of His Excellency the Governor that the land described in the Schedule below is acquired by compulsory process in accordance with the provisions of the *Land Acquisition (Just Terms Compensation) Act 1991* for public road widening.

Dated at Blacktown this 28th day of February 2019

General Manager

Schedule

Lot 8 DP 1232418 being part of the land comprised in Certificate of Title Folio 4/579020

(n2019-1654)

BLACKTOWN CITY COUNCIL

ROADS ACT 1993

LAND ACQUISITION (JUST TERMS COMPENSATION) ACT 1991 NOTICE OF COMPULSORY ACQUISITION OF LAND

Blacktown City Council declares with the approval of His Excellency the Governor that the lands described in the Schedule 1 below, excluding the interest described in Schedule 2 below are acquired by compulsory process in accordance with the provisions of the *Land Acquisition (Just Terms Compensation) Act 1991* for public road widening.

Dated at Blacktown this 28th day of February 2019

General Manager

Schedule 1

Lot 6 DP 1232418 being part of the land comprised in Certificate of Title Folio 1A/361935

Lot 111 DP 1246790 being part of the land comprised in Certificate of Title Folio 1A/361935

Schedule 2

J808757 – Easement for transmission line affecting the part of the land above described shown so burdened in VOL 5957 FOL 11

(n2019-1655)

CLARENCE VALLEY COUNCIL

ROADS ACT 1993

Naming of Roads

Notice is hereby given that Clarence Valley Council, pursuant to section 162 of the *Roads Act 1993*, has officially named the road(s) as shown hereunder:

Name	Locality
BEE EATER LANE	Ashby Heights
Description	

The road is an un-named road off of Old Murrayville Road, Ashby. The road is part Crown Road and private road to give access to numerous properties. The gazette only covers the Crown Road. The intent of the proposal is to help minimise confusion and aid postal and emergency services to access dwellings that use this road as their sole means of access.

Name	Locality
TIMARU CRESCENT	Ashby Heights
Description	

The road is an existing unsealed road running north off Old Murrayville Road, Ashby, approximately 850m north of the Murrayville Road intersection. The intent of the proposal is to help minimise confusion and aid postal and emergency services to access dwellings that use this road as their sole means of access.

JAMES HAMILTON, Development Assessment Planner, Clarence Valley Council, Locked Bag 23, GRAFTON NSW 2460

GNB Ref: 0088 (n2019-1656)

COWRA SHIRE COUNCIL

ROADS ACT 1993

Naming of Roads

Notice is hereby given that Cowra Shire Council, pursuant to section 162 of the *Roads Act 1993*, has officially named the road(s) as shown hereunder:

Name	Locality
SEOUL STREET	Cowra
Description	

Road 2 (created as part of the subdivision approved in accordance with DA 81/2016) which commences from its intersection with London Drive and extends eastbound for approximately 130m before ending at the intersection with (proposed) Tokyo Terrace.

Name	Locality
TOKYO TERRACE	Cowra
Description	,

Road 1 (created as part of the subdivision approved in accordance with DA 81/2016) which commences from its intersection with London Drive and extends eastbound for approximately 130m before turning southbound and extending for a further 150m.

PAUL DEVERY, General Manager, Cowra Shire Council, 116 Kendal Street, COWRA NSW 2794

GNB Ref: 0093 (n2019-1657)

GOULBURN MULWAREE COUNCIL

ROADS ACT 1993

Naming of Roads

Notice is hereby given that Goulburn Mulwaree Council, pursuant to section 162 of the *Roads Act 1993*, has officially named the road(s) as shown hereunder:

Name	Locality	
KIMRIDGE LANE	Brayton	
Description		
Naming of a crown lane adjoining a property on Bulls Pit Road, Brayton Lot 11 DP 1195256		

WARWICK BENNETT, General Manager, Goulburn Mulwaree Council, Locked Bag 22, GOULBURN NSW 2580

GNB Ref: 0092 (n2019-1658)

GRIFFITH CITY COUNCIL

ROADS ACT 1993

LAND ACQUISITION (JUST TERMS COMPENSATION) ACT 1991

NOTICE OF COMPULSORY ACQUISITION OF LAND

Griffith City Council declares with the approval of His Excellency the Governor that the land described in the Schedule below is acquired by compulsory process in accordance with the provisions of the *Land Acquisition (Just Terms Compensation) Act 1991* for a public road.

Dated at Griffith this 12th day of June 2019

Brett Stonestreet General Manager

Schedule

Lot 1 DP1244744 being part of the land

Comprised in Certificate of Title Folio 882/751709

(n2019-1659)

KEMPSEY SHIRE COUNCIL

ROADS ACT 1993

Section 10

Dedication of Land as Public Road

NOTICE is hereby given that pursuant to Section 10 of the *Roads Act 1993*, the Kempsey Shire Council hereby dedicates the land described in the Schedule below as public road.

Schedule

Lot 1 Deposited Plan 1248079 being land situated between 34 and 38 Rudder Street, East Kempsey.

Craig Milburn, General Manager, Kempsey Shire Council, 22 Tozer Street, West Kempsey, NSW 2440

(n2019-1660)

KEMPSEY SHIRE COUNCIL

ROADS ACT 1993

Section 10

Dedication of Land as Public Road

NOTICE is hereby given that pursuant to Section 10 of the *Roads Act 1993*, the Kempsey Shire Council hereby dedicates the land described in the Schedule below as public road.

Schedule

Lot 3 Deposited Plan 1239823 being land situated on Saleyards Road, West Kempsey.

Craig Milburn, General Manager, Kempsey Shire Council, 22 Tozer Street, West Kempsey, NSW 2440

(n2019-1661)

LITHGOW CITY COUNCIL

ROADS ACT 1993

Naming of Roads

Notice is hereby given that Lithgow City Council, pursuant to section 162 of the *Roads Act 1993*, has officially named the road(s) as shown hereunder:

Name	Locality
CALOOLA HALT ROAD	Megalong Valley
Description	

Allocate road name to an existing privately owned and maintained Right of Carriageway (ROW) (approximately 1.653 kilometres in length) located off Wards Road Megalong Valley NSW 2785, which provides vehicular access to approximately nine (9) properties.

GRAEME FAULKNER, General Manager, Lithgow City Council, PO Box 19, Lithgow NSW 2790

GNB Ref: 0091 (n2019-1662)

MAITLAND CITY COUNCIL

Roads Act 1993, Section 10

In accordance with section 10 of the *Roads Act 1993*, Maitland City Council dedicates the land held by Council and described in the Schedule below as public road.

DAVID EVANS General Manager Maitland City Council

SCHEDULE

Lot 1 in Deposited Plan 1228477.

(n2019-1663)

NAMBUCCA SHIRE COUNCIL

ROADS ACT 1993

Naming of Roads

Notice is hereby given that Nambucca Shire Council, pursuant to section 162 of the *Roads Act 1993*, has officially named the road(s) as shown hereunder:

Name	Locality
DARRUYA ROAD	North Macksville
Description	

This is a new access road being constructed to a new hospital and is an intersecting road off Old Coast Road and the Pacific Highway Interchange and off Letitia Close. The length is 880m.

MICHAEL COULTER, General Manager, Nambucca Shire Council, PO Box 177, MACKSVILLE NSW 2447

GNB Ref: 0089 (n2019-1664)

SINGLETON COUNCIL

ROADS ACT 1993

Naming of Roads

Notice is hereby given that Singleton Council, pursuant to section 162 of the *Roads Act 1993*, has officially named the road(s) as shown hereunder:

Name	Locality	
BOXTREE LANE	Bridgman	
Description		
Starting at Bridgman Road at the junction of Lot 911 DP794486 and Lot 71 DP1186193 and extending in a easterly direction for an approximate length of 2.687km		

Name	Locality
LANCASTER CLOSE	Wattle Ponds
Description	
Unnamed road within Lot 244 DP 1220157	

Name	Locality
FREEMAN CLOSE	Wattle Ponds
Description	
Unnamed road within Lot 224 DP 1220157	

JASON LINNANE, General Manager, Singleton Council, PO Box 314, SINGLETON NSW 2330

GNB Ref: 0090 (n2019-1665)