

**Government Gazette** 

## of the State of

New South Wales

Number 152 Friday, 10 July 2020

The New South Wales Government Gazette is the permanent public record of official NSW Government notices. It also contains local council, non-government and other notices.

Each notice in the Government Gazette has a unique reference number that appears in parentheses at the end of the notice and can be used as a reference for that notice (for example, (n2019-14)).

The Gazette is compiled by the Parliamentary Counsel's Office and published on the NSW legislation website (www.legislation.nsw.gov.au) under the authority of the NSW Government. The website contains a permanent archive of past Gazettes.

To submit a notice for gazettal, see Gazette Information.

By Authority Government Printer



# NOTICE OF PORT OPERATOR DIRECTION

## (NO UNAUTHORISED WORKS) Port Botany & Enfield ILC

#### Ports and Maritime Administration Act 1995 (NSW) NSW Ports – Direction 1 of 2020

#### Powers & functions of the port operator of a private port

This notice contains a port operator direction issued by NSW Ports in its capacity as the port operator of the private port of Port Botany (including land compromising Enfield Intermodal Logistics Centre), under Part 3A of the *Ports and Maritime Administration Act* 1995 (NSW) (**PAMA Act**), for the purposes of maintaining and improving security and/or safety given that works (defined below) pose a risk to safety and/or security at Port Botany (**Notice**).

This Notice was issued on 6 July 2020 to the Harbour Master of Port Botany as required under the PAMA Act.

Pursuant to section 38(2) of the PAMA Act, a port operator direction given by notice published on a port operator's website is of no effect until a copy of the notice has been published in the Gazette.

This Notice takes effect on the later of 20 July 2020 or the date on which it is published in the Gazette.

## \*\*\*PORT OPERATOR DIRECTION\*\*\*

TAKE NOTICE: Persons are PROHIBITED from undertaking any Works on, to, over or under land within the port land lease boundary of Port Botany comprising a Prescribed Road or Prescribed Area as depicted in location maps in Annexure A to this notice without the prior written consent of NSW Ports.

#### **Compliance & Enforcement**

# FAILING TO COMPLY WITH THIS NOTICE IS A CONTRAVENTION OF SECTION 39 OF THE PAMA ACT.

NSW Ports can enforce compliance with this Notice by:

- removing from Port Botany any person who is contravening this Notice;
- removing from Port Botany or moving within Port Botany any vehicle (including a trailer) in contravention of this Notice at the non-complying party's cost;
- removing from Port Botany or moving within Port Botany any goods stored or left unattended in contravention of this Notice at the non-complying party's cost; or
- carrying out work that a person has failed to carry out in contravention of the direction or that is reasonably required to be carried out to remedy a contravention (provided, other than in an emergency, no less than 7 days' notice is provided to the person who failed to carry out the work), at the non-complying party's cost.

A person who obstructs or interferes with an Authorised Officer of the port operator performing their functions (including giving or enforcing a direction under this Direction) faces a **maximum penalty of 50 penalty units**, being \$5,500.00 (at the date of issue).



#### For the purposes of this Notice:

Authorised Officer means an employee of NSW Ports or its agent.

**NSW Ports** means Port Botany Operations Pty Limited the port operator under the PAMA Act for the private port of Port Botany.

*Port Botany* means the land within the port land lease boundary at Port Botany and Enfield ILC as identified in the location maps in Annexure A.

*Prescribed Area* means the area marked as a prescribed area as identified in the location maps in Annexure A.

**Prescribed Road** means a roadway identified as a prescribed road in the location maps in Annexure A, falling within the port land lease boundary of Port Botany, including the shoulder and any adjoining nature strip.

*Works* means any activity howsoever described including building, construction, repair, maintenance, engineering, structural, surveying, inspection, environmental, rectification or remediation works (including the taking of photos or video footage).

#### What you must do in order to obtain the written consent of NSW Ports to undertake Works:

In order for NSW Ports to properly consider providing its consent for you to undertake any proposed Works, you must do the following:

- 1. Notify the appropriate contact person (see contact details below) at **least 7 days prior to commencement of such Works**, and provide the following information (as a minimum):
  - exact location(s) of the proposed Works, including a layout plan or marked-up map or diagram;
  - date(s) on which the Works are to be performed;
  - a scope of works for the Works;
  - details of persons engaged to perform Works;
  - contact details for a designated person who will supervise/manage the Works;
  - a communication plan to notify other relevant stakeholders (e.g. neighbouring tenants) as required; and
  - provide applicable safe work method statements, job safety analyses and/or safety management plans that address any risks or hazards relevant to the location and the proposed Works including, but not limited to, those which may be advised to you by NSW Ports;
- Complete the registration of all persons undertaking the Works in NSW Ports' *Rapid Global* system (or as otherwise directed by NSW Ports), which involves providing relevant contact details, submitting insurances and answering a HSE pre-qualification questionnaire (NSW Ports contact person will supply details on how to do this step); and
- 3. Provide evidence, which in the opinion of the contact person is satisfactory, that all persons nominated as undertaking the Works have successfully completed all applicable induction/s (via *Rapid Global* or as otherwise directed by NSW Ports) plus any other relevant third-party inductions.



#### Contact details:

For proposed Works at **Port Botany**, limited to the taking of photos or recording video footage:

**Corporate Affairs Lead** Email: enquiries@nswports.com.au Phone: 1300 922 524

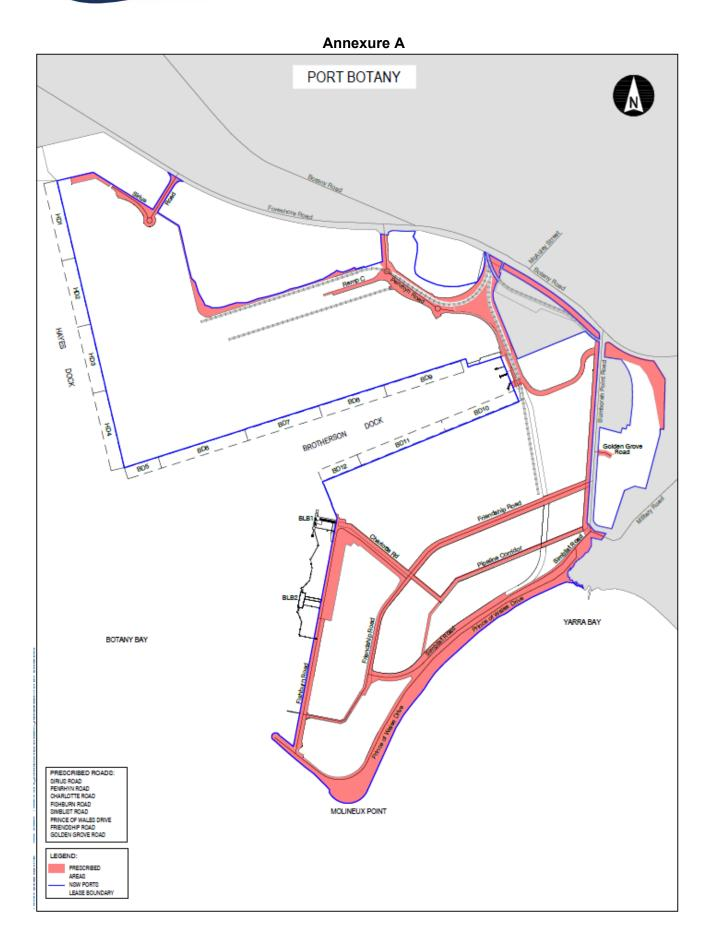
For all other proposed Works at **Port Botany**:

Port Development Manager Email: pbam@nswports.com.au Phone: 1300 922 524

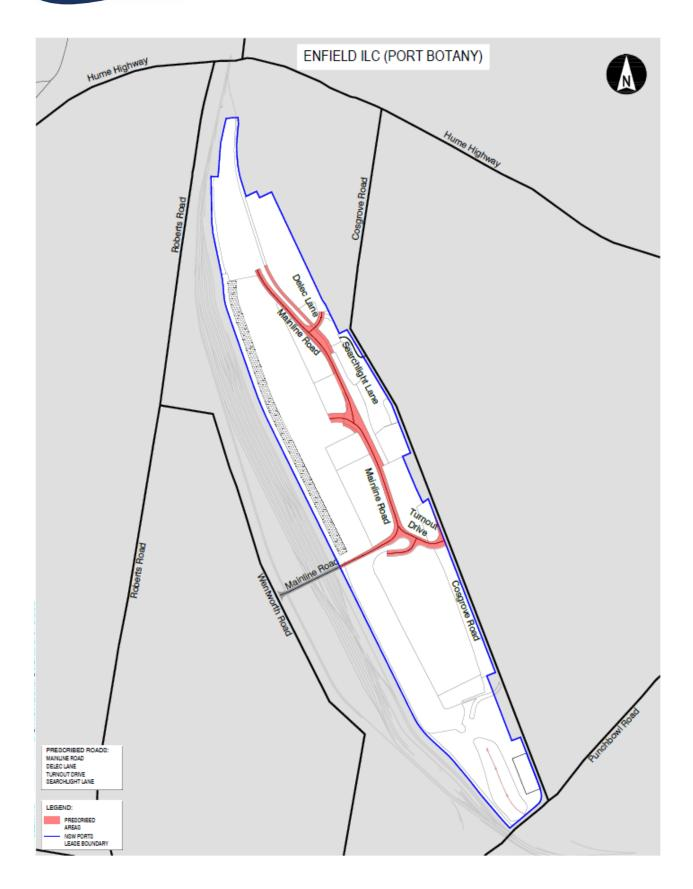
For General Enquires:

#### Company Secretary









Reference number:(n2020-3196)



## NOTICE OF PORT OPERATOR DIRECTION (STOPPING AND PARKING OR VEHICLES, UNATTENDED TRAILERS AND GOODS) Port Botany & Enfield ILC

#### Ports and Maritime Administration Act 1995 (NSW) NSW Ports – Direction 2 of 2020

#### Powers & functions of the port operator of a private port

This notice contains a port operator direction issued by NSW Ports in its capacity as the port operator of the private port of Port Botany (including land compromising Enfield Intermodal Logistics Centre), under Part 3A of the *Ports and Maritime Administration Act* 1995 (NSW) (**PAMA Act**), for the purposes of maintaining and improving security and/or safety given that works (defined below) pose a risk to safety and/or security at Port Botany (**Notice**).

This Notice was issued to the Harbour Master of Port Botany on 6 July 2020 as required under the PAMA Act.

Pursuant to section 38(2) of the PAMA Act, a port operator direction given by notice published on a port operator's website is of no effect until a copy of the notice has been published in the Gazette.

This Notice takes effect on the later of 20 July 2020 or the date on which it is published in the Gazette.

## \*\*\*PORT OPERATOR DIRECTION\*\*\*

TAKE NOTICE: Persons are PROHIBITED from:

- parking vehicles (including trailers) in a place not prescribed as a parking space or in any way contrary to a parking line, parking sign or parking zone;
- leaving trailers unattached or unattended; and
- leaving goods (including containers) unattended (including leaving goods unattended on or in vehicles or trailers),

on a Prescribed Road or in a Prescribed Area as identified in location maps in Annexure A to this Notice.

#### **Compliance & Enforcement**

## FAILING TO COMPLY WITH THIS NOTICE IS A CONTRAVENTION OF SECTION 39 OF THE PAMA ACT.

NSW Ports can enforce compliance with this Notice by:

- removing from Port Botany any person who is contravening of this Notice;
- removing from Port Botany or moving within the Port Botany and vehicle (including a trailer or container) that is stopped or parked in contravention of this Notice, at the non-complying party's cost;



• removing from Port Botany or moving within Port Botany any goods stored or left unattended in contravention of this Notice, at the non-complying party's cost.

A person who obstructs or interferes with an Authorised Officer of the port operator performing their functions (including giving or enforcing a direction under this Notice) faces a **maximum penalty of 50 penalty units**, being \$5,500.00 (at the date of issue).

#### For the purposes of this Notice:

Authorised Officer means an employee of NSW Ports or its agent.

**NSW Ports** means Port Botany Operations Pty Limited the port operator under the PAMA Act for the private port of Port Botany.

*Port Botany* means the land within the port land lease boundary at Port Botany and Enfield ILC as identified in the location maps in Annexure A.

*Prescribed Area* means the area marked as a prescribed area as identified in the location maps in Annexure A.

**Prescribed Road** means a roadway identified as a prescribed road (including the shoulder and any adjoining nature strip) in the location maps in Annexure A.

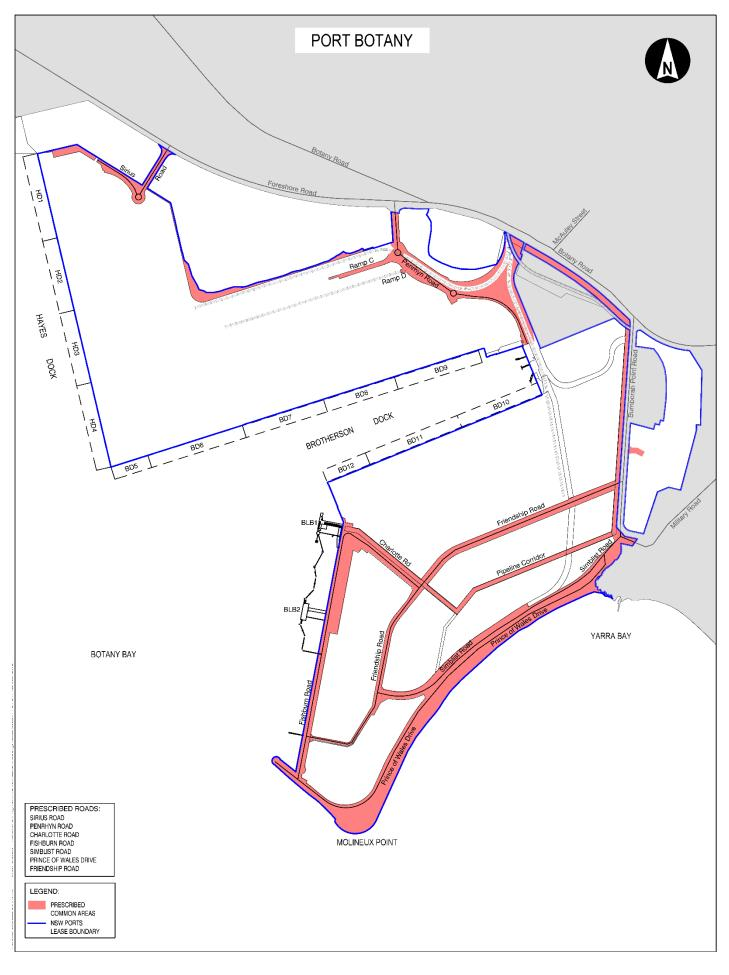
#### Contact details:

For General Enquires:

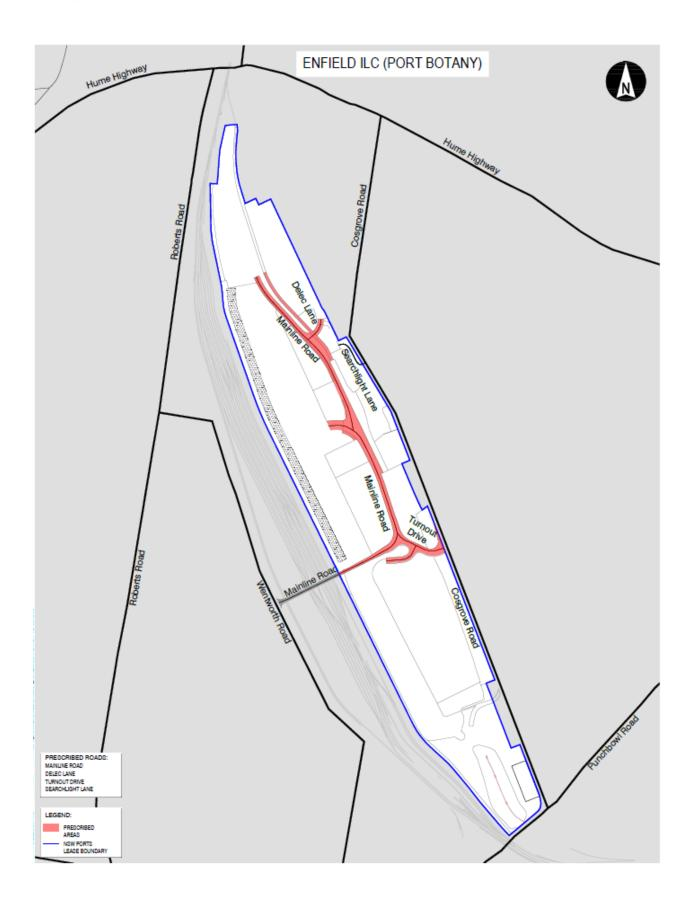
#### **Company Secretary**



#### Annexure A









## NOTICE OF PORT OPERATOR DIRECTION

(NO UNAUTHORISED WORKS)

### **Port Kembla**

#### Ports and Maritime Administration Act 1995 (NSW) NSW Ports – Direction 3 of 2020

#### Powers & functions of the port operator of a private port

This notice contains a port operator direction issued by NSW Ports in its capacity as the port operator of the private port of Port Kembla under Part 3A of the *Ports and Maritime Administration Act* 1995 (NSW) (**PAMA Act**), for the purposes of maintaining and improving security and/or safety given that work (defined below) pose a risk to safety and/or security at Port Kembla (**Notice**).

This Notice was issued to the Harbour Master of Port Kembla on 6 July 2020 as required under the PAMA Act.

Pursuant to section 38(2) of the PAMA Act, a port operator direction given by notice published on a port operator's website is of no effect until a copy of the notice has been published in the Gazette.

This Notice takes effect on the later of 20 July 2020 or the date on which it is published in the Gazette.

### \*\*\*PORT OPERATOR DIRECTION\*\*\*

TAKE NOTICE: Persons are PROHIBITED from undertaking any Works on, to, over or under land within the port land lease boundary of Port Kembla comprising a Prescribed Road or Prescribed Area as depicted in location map in Annexure A to this Notice without the prior written consent of NSW Ports.

#### **Compliance & Enforcement**

# FAILING TO COMPLY WITH THIS DIRECTION IS A CONTRAVENTION OF SECTION 39 OF THE PAMA ACT.

NSW Ports can enforce compliance with this direction by:

- removing from Port Kembla any person who is contravening this Notice;
- removing from Port Kembla or moving within Port Kembla any vehicle (including a trailer) in contravention of this Notice at the non-complying party's cost;
- removing from Port Kembla or moving within Port Kembla any goods stored in contravention of this Notice at the non-complying party's cost; or
- carrying out work at Port Kembla that a person has failed to carry out in contravention
  of this Notice or that is reasonably required to be carried out to remedy a contravention
  (provided, other than in an emergency, no less than 7 days' notice is provided to the
  person who failed to carry out the work), at the non-complying party's cost.

A person who obstructs or interferes with an authorised officer of the port operator performing their functions (including giving or enforcing a direction under this Notice) faces a **maximum penalty of 50 penalty units**, being \$5,500.00 (at the date of issue).



#### For the purposes of this Notice:

Authorised Officer means an employee of Port Botany Operations Pty Limited or its agent.

*NSW Ports* means Port Kembla Operations Pty Limited the port operator under the PAMA Act for the private port of Port Kembla.

*Port Kembla* means the land within the port land lease boundary comprising Port Kembla as identified in the location maps in Annexure A.

*Prescribed Area* means the area marked as a prescribed area as identified in the location maps in Annexure A.

**Prescribed Road** means a roadway identified as a prescribed road in the location maps in Annexure A, falling within the port land lease boundary of Port Kembla, including the shoulder and any adjoining nature strip.

*Works* means any activity howsoever described including building, construction, repair, maintenance, engineering, structural, surveying, inspection, environmental, rectification or remediation works (including the taking of photos or video footage).

## What you must do in order to obtain the written consent of NSW Ports to undertake Works:

In order for NSW Ports to properly consider providing its consent for you to undertake any proposed Works, you must do the following:

- Notify the appropriate contact person (see contact details overleaf) at least 7 days prior to commencement of such Works, and provide the following information (as a minimum):
  - exact location(s) of the proposed Works, including a layout plan or marked-up map or diagram;
  - date(s) on which the Works are to be performed;
  - a scope of works for the Works;
  - details of persons engaged to perform Works;
  - contact details for a designated person who will supervise/manage the Works;
  - a communication plan to notify other relevant stakeholders (e.g. neighbouring tenants) as required; and
  - provide applicable safe work method statements, job safety analyses and/or safety management plans that address any risks or hazards relevant to the location and the proposed Works including, but not limited to, those which may be advised to you by NSW Ports;
- 2. Complete the registration of all persons undertaking the Works in NSW Ports' *Rapid Global* system (or as otherwise directed by NSW Ports), which involves providing relevant contact details, submitting insurances and answering a HSE pre-qualification questionnaire (NSW Ports contact person will supply details on how to do this step); and



3. Provide evidence, which in the opinion of the contact person is satisfactory, that all persons nominated as undertaking the Works have successfully completed all applicable induction/s (via *Rapid Global* or as otherwise directed by NSW Ports) plus any other relevant third-party inductions.

#### Contact details:

For proposed Works at **Port Kembla**, limited to the taking of photos or recording video footage:

#### **Corporate Affairs Lead**

Email: enquiries@nswports.com.au Phone: 1300 922 524

For all other proposed Works at **Port Kembla**:

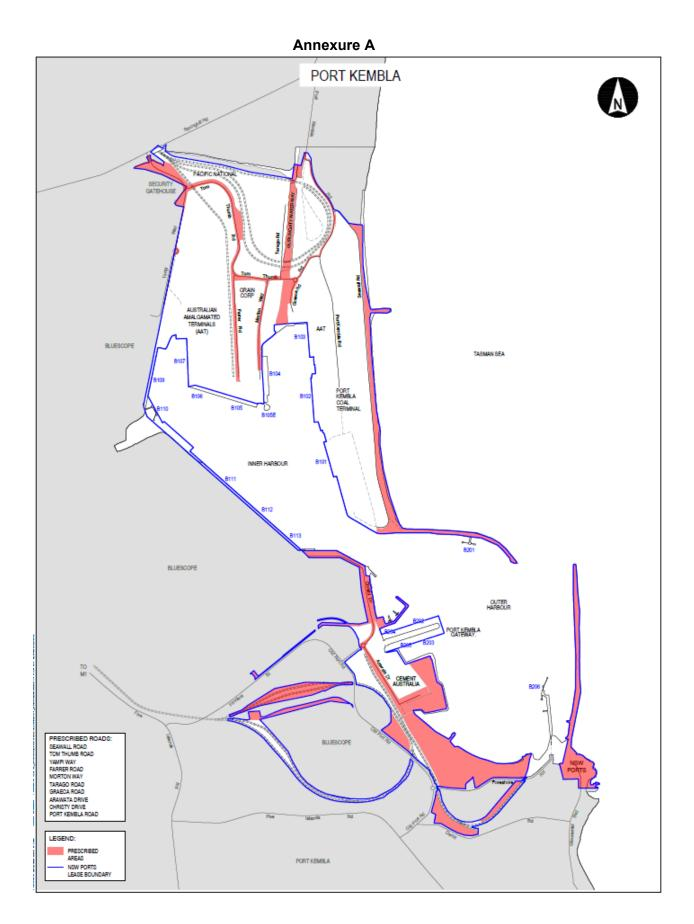
#### **Asset Manager**

Email: pkam@nswports.com.au Phone: 1300 922 524

For General Enquires:

#### **Company Secretary**







## NOTICE OF PORT OPERATOR DIRECTION

(STOPPING AND PARKING OR VEHICLES, UNATTENDED TRAILERS AND GOODS) Port Kembla

#### Ports and Maritime Administration Act 1995 (NSW) NSW Ports – Direction 4 of 2020

#### Powers & functions of the port operator of a private port

This notice contains a port operator direction issued by NSW Ports in its capacity as the port operator of the private port of Port Kembla under Part 3A of the *Ports and Maritime Administration Act* 1995 (NSW) (**PAMA Act**), for the purposes of maintaining and improving security and/or safety given that works (defined below) pose a risk to safety and/or security at Port Kembla (**Notice**).

This Notice was issued to the Harbour Master of Port Kembla on 6 July 2020 as required under the PAMA Act.

Pursuant to section 38(2) of the PAMA Act, a port operator direction given by notice published on a port operator's website is of no effect until a copy of the notice has been published in the Gazette.

This Notice takes effect on the later of 20 July 2020 or the date on which it is published in the Gazette.

### \*\*\*PORT OPERATOR DIRECTION\*\*\*

#### TAKE NOTICE: Persons are PROHIBITED from:

- parking vehicles (including trailers) in a place not prescribed as a parking space or in any way contrary to a parking line, parking sign or parking zone;
- leaving trailers unattached or unattended; and
- leaving goods (including containers) unattended (including leaving goods unattended on or in vehicles or trailers),

on a Prescribed Road or Prescribed Area as identified in location map in Annexure A to this Notice.

#### **Compliance & Enforcement**

# FAILING TO COMPLY WITH THIS NOTICE IS A CONTRAVENTION OF SECTION 39 OF THE PAMA ACT.

NSW Ports can enforce compliance with this direction by:

- removing from Port Kembla any person who is contravening of this Notice;
- removing from Port Kembla or moving within the Port Kembla and vehicle (including a trailer) that is stopped or parked in contravention of this Notice, at the non-complying party's cost; or
- removing from Port Kembla or moving within Port Kembla any goods stored or left unattended in contravention of this Notice, at the non-complying party's cost.



A person who obstructs or interferes with an Authorised Officer of the port operator performing their functions (including giving or enforcing a direction) faces a **maximum penalty of 50 penalty units**, being \$5,500.00 (at the date of issue).

#### For the purposes of this Notice:

Authorised Officer means an employee of NSW Ports or its agent.

*NSW Ports* means Port Kembla Operations Pty Limited the port operator under the PAMA Act for the private port of Port Kembla.

*Port Kembla* means the land within the port land lease boundary at Port Kembla as identified in the location map in Annexure A.

*Prescribed Area* means the area marked as a prescribed area as identified in the location map in Annexure A.

**Prescribed Road** means a roadway identified as a prescribed road (including the shoulder and any adjoining nature strip) in the location map in Annexure A.

#### **Contact details:**

For General Enquires:

#### **Company Secretary**



