

Government Gazette

of the State of

New South Wales

Number 51 Friday, 20 March 2020

The New South Wales Government Gazette is the permanent public record of official NSW Government notices. It also contains local council, non-government and other notices.

Each notice in the Government Gazette has a unique reference number that appears in parentheses at the end of the notice and can be used as a reference for that notice (for example, (n2019-14)).

The Gazette is compiled by the Parliamentary Counsel's Office and published on the NSW legislation website (www.legislation.nsw.gov.au) under the authority of the NSW Government. The website contains a permanent archive of past Gazettes.

To submit a notice for gazettal, see Gazette Information.

By Authority Government Printer

GOVERNMENT NOTICES Roads and Maritime Notices

MARINE SAFETY ACT 1998

MARINE NOTICE

Section 12(2)

REGULATION OF VESSELS – EXCLUSION ZONE

Location

Farm Cove, Sydney Harbour.

Duration

•

24 hours per day – during deconstruction, from Friday 20 March 2020 to Friday 3 April 2020

Detail

The Handa Opera event was planned to take place at Farm Cove however due to COVID 19 the performance period has been cancelled and the site will move directly to the deconstruction period.

A 100 metre EXCLUSION ZONE from the stage construction and deconstruction site is specified during the times listed at the above location.

Unauthorised vessels and persons are strictly prohibited from entering the exclusion zone.

Penalties may apply (section 12(5) - Marine Safety Act 1998).

For full details visit the Transport for NSW website - www.transport.nsw.gov.au/maritime

Marine Notice: SE0620

Date: 18 March 2020

Drew Jones Senior Special Aquatic Events Officer Delegate

Reference number:(n2020-752)

ROAD TRANSPORT ACT 2013

TRANSPORT FOR NSW

NSW VEHICLE MONITORING DEVICE EXEMPTION ORDER 2020

I, Roger Weeks, Director Compliance, Safety Environment and Regulation, Transport for NSW, pursuant to section 158 of the *Road Transport Act 2013* and clause 55 of the *Road Transport (General) Regulation 2013*, make this Order.

Roger Weeks Delegate Dated this 12th day of March 2020

Part 1 – PRELIMINARY

Explanatory Note

The object of this Order is to exempt buses (and any driver or responsible person for any such bus) from the requirement under the *Road Transport Act 2013* to ensure that a monitoring device is fitted to the bus. The Order applies to buses that are used to carry out services under a current and valid passenger service contract under the *Passenger Transport Act 2014*.

In addition, this Order applies where a bus that is normally used to carry out services under a passenger service contract, is used (by the same operator) to deliver a charter service, *but only* where the charter service journey is no greater than a 100km radius from the garage address of the bus.

This Order is made under section 158 of the *Road Transport Act 2013* and clause 55 of the *Road Transport (General) Regulation 2013*.

1 Name of Order

This Order is the NSW Vehicle Monitoring Device Exemption Order 2020

2 Commencement

This Order has effect on and from the date of publication in the NSW Government Gazette.

3 Effect

This order remains in force up to and including 30 March 2023 unless it is revoked earlier.

4 Interpretation

Words and expressions used in this Order have the same meaning as in the *Road Transport Act 2013* and *Road Transport (General) Regulation 2013* except for the following:

'Accredited bus operator' means a bus operator that holds an accreditation under Part 2 of the Passenger Transport Act 1990;

'Bus', 'bus service', 'charter service', 'community transport service', 'public passenger service', and 'passenger service contract' have the same meaning as in the definitions in Part 1 of the *Passenger Transport Act 2014*;

Part 2 – APPLICATION OF ORDER

5 Vehicles and persons to which this Order applies

- 5.1 This Order applies to a bus (and any driver or responsible person for the bus) used to provide public passenger services conducted according to regular routes and timetables under a passenger service contract between the accredited bus operator and Transport for NSW
- 5.2 This Order also applies to a bus (and any driver or responsible person for the bus) used by an accredited bus operator that is a party to a passenger service contract, and where the bus is being used to provide charter services where the charter journey is within a 100km radius from the garage address of the bus. This includes bus services operating as community transport services.
- 5.3 This Order applies to a bus when it is used as a school bus to transport children from home to school and back under a passenger service contract.
- 5.4 This Order applies to buses, drivers and responsible persons for buses whether or not:
 - a) the buses are registered in NSW, or
 - b) the drivers hold NSW driver licences, or
 - c) the responsible persons ordinarily reside (or, being corporations, are incorporated or have their principal places of business) in NSW.

6 Exclusions

- 6.1 This Order does not apply to any vehicle, driver or responsible person for a vehicle where:
 - a) the vehicle is a bus conducting a charter service where the journey takes the bus outside a 100km radius from the garage address of the bus;
 - b) the vehicle is a bus that is not used under a passenger service contract from time to time;
 - c) the operator of the bus ceases to be an accredited bus operator or ceases to hold a passenger service contract; and
 - d) the vehicle is any vehicle other than a bus which has a GVM exceeding 13.9 tonnes.
- 6.2 This Order not exempt any vehicle, driver or responsible person from any provision of the *Road Transport Act 2013* other than those in Part 6.1, and does not provide any exemption from provisions or obligations under any other legislation, for instance the *Heavy Vehicle National Law (NSW)*, the *Passenger Transport Act 1990* or the *Passenger Transport Act 2014*.

Reference number:(n2020-753)

ROADS ACT 1993

LAND ACQUISITION (JUST TERMS COMPENSATION) ACT 1991

Notice of Compulsory Acquisition of Land at Tempe in the Inner West Council Area

Transport for NSW by its delegate declares, with the approval of Her Excellency the Governor, that the land described in the schedules below is acquired by compulsory process under the provisions of the *Land Acquisition* (Just Terms Compensation) Act 1991 for the purposes of the Roads Act 1993.

K DURIE

Manager, Compulsory Acquisition & Road Dedication Transport for NSW

Schedule 1

All those pieces or parcels of land situated in the Inner West Council area, Parish of Petersham and County of Cumberland, shown as:

Lots 11 and 12 in Deposited Plan 1258949, exclusive of any existing easements including but not limited to the easement for water supply purposes 8 wide vide dealing AG641842 together with any leases and related mortgages that pertain specifically to the said easement, being part of the land in Certificate of Title 25/1227132 and said to be in the possession of Inner West Council;

Lots 8 and 10 in Deposited Plan 1258949, exclusive of any existing easements, being part of the land in Certificate of Title 304/1136081 and said to be in the possession of Inner West Council (registered proprietor) and Tyne Container Services Pty Limited and Tiger Container Hire, Sales and Modifications Pty Limited (lessees);

Lot 9 in Deposited Plan 1258949, exclusive of any existing easements, being part of the land in Certificate of Title 305/1136081 and said to be in the possession of Inner West Council (registered proprietor), Tenbria Pty Ltd (registered lessee) and Whitcurt Pty Ltd (reputed lessee);

Lot 7 in Deposited Plan 1258949, exclusive of any existing easements, being part of the land in Certificate of Title 303/1136081 and said to be in the possession of Inner West Council (registered proprietor) and Tyne Container Services Pty Limited and Tiger Container Hire, Sales and Modifications Pty Limited (lessees); and

Lot 202 in Deposited Plan 1097238, exclusive of any existing easements including but not limited to the easement for water supply purposes 8 wide and variable vide dealing AG641842 together with any leases and related mortgages that pertain specifically to the said easement, being the whole of the land in Certificate of Title 202/ 1097238 and said to be in the possession of Inner West Council.

Schedule 2

A construction, access and maintenance easement, as described in Memorandum AP721425 recorded at NSW Land Registry Services, over the land situated in the Inner West Council area, Parish of Petersham and County of Cumberland described below as the easement site:

Easement Site

The site designated (P1) in Deposited Plan 1258949, and described thereon as "proposed easement for construction, access and maintenance variable width (limited in stratum)", being part of the land in Certificate of Title 25/1227132 and said to be in the possession of Inner West Council.

Schedule 3

A lease for a period of four years and eleven months, as described in Memorandum AP892348 recorded at NSW Land Registry Services, of and applying to all those pieces or parcels of land situated in Inner West Council area, Parish of Petersham and County of Cumberland, shown as:

Lot A in TfNSW Sketch No. SR5245-CA, exclusive of any existing rights and privileges of any person to go, pass and repass with or without animals or vehicles, or both, over the said Lot A, being part of the land in Certificate of Title 25/1227132 and said to be in the possession of Inner West Council;

Lots B and C in TfNSW Sketch No. SR5245-CA, exclusive of existing easements, being part of the land in Certificate of Title 25/1227132 and said to be in the possession of Inner West Council;

Lot 5 in Deposited Plan 1258949, exclusive of existing easements, being part of the land in Certificate of Title 304/ 1136081 and said to be in the possession of Inner West Council (registered proprietor) and Tyne Container Services Pty Limited and Tiger Container Hire, Sales and Modifications Pty Limited (lessees); Lot 4 in Deposited Plan 1258949, exclusive of existing easements, being part of the land in Certificate of Title 305/ 1136081 and said to be in the possession of Inner West Council (registered proprietor), Tenbria Pty Ltd (registered lessee) and Whitcurt Pty Ltd (reputed lessee);

Lot 6 in Deposited Plan 1258949, being part of the land in Certificate of Title 303/1136081 and said to be in the possession of Inner West Council (registered proprietor) and Tyne Container Services Pty Limited and Tiger Container Hire, Sales and Modifications Pty Limited (lessees); and

Lot D in TfNSW Sketch No. SR5245-CA, being part of the land in Certificate of Title 24/1227132 and said to be in the possession of Inner West Council.

(TfNSW Papers: SF2019/148173)

Reference number:(n2020-754)

ROADS ACT 1993

LAND ACQUISITION (JUST TERMS COMPENSATION) ACT 1991

Notice of Compulsory Acquisition and Dedication as Public Road of Land at Coonamble in the Coonamble Shire Council Area

Transport for NSW by its delegate declares, with the approval of Her Excellency the Governor, that the land described in the schedule below is acquired by compulsory process under the provisions of the *Land Acquisition* (*Just Terms Compensation*) Act 1991 for the purposes of the *Roads Act 1993* and further dedicates the land as public road under Section 10 of the *Roads Act 1993*.

K DURIE

Manager, Compulsory Acquisition & Road Dedication Transport for NSW

Schedule

All those pieces or parcels of land situated in the Coonamble Shire Council area, Parish of Yoee and County of Leichhardt, shown as:

Lot 7 Deposited Plan 1238744, being part of the land in Certificate of Title 7002/1030546 and said to be in the possession of the Crown and Central West Local Lands services (reserve trust manager); and

Lot 8 Deposited Plan 1238744, being part of alienated Crown Land.

(TfNSW Papers: SF2019/148180; RO SF2017/297604)

Reference number:(n2020-755)

ROADS ACT 1993

Notice of Dedication of Land as Public Road at Raymond Terrace in the Port Stephens Council Area

Transport for NSW, by its delegate, dedicates the land described in the schedule below as public road under section 10 of the *Roads Act 1993*.

K DURIE

Manager, Compulsory Acquisition & Road Dedication Transport for NSW

Schedule

All those pieces or parcels of land situated in the Port Stephens Council area, Parish of Eldon and County of Gloucester, shown as:

Lot 2 Deposited Plan 553463; and

Lots 6 to 10 inclusive, 12, 13 and 15 to 19 inclusive Deposited Plan 238822.

(TfNSW Papers: SF2020/010766; RO SF2013/018854)

Reference number:(n2020-756)

TRANSPORT ADMINISTRATION ACT 1988

LAND ACQUISITION (JUST TERMS COMPENSATION) ACT 1991

Notice of Compulsory Acquisition of Land in the Local Government Area of Northern Beaches

Transport for NSW by its delegate declares, with the approval of Her Excellency the Governor, that the land described in the schedules below is acquired by compulsory process under the provisions of the *Land Acquisition* (*Just Terms Compensation*) Act 1991 as authorised by clause 11 of Schedule 1 of the *Transport Administration Act* 1988 for the purposes of the *Transport Administration Act* 1988.

Peter Church Head of Rail Delivery Infrastructure and Place Transport for NSW

SCHEDULE 1

A lease on the terms set out in lease document TNB012018 for a term of fifty (50) years commencing on the date that this notice of compulsory acquisition is published in the New South Wales Government Gazette. The lease shall in respect of the parcel of land described in Schedule 2, be between the registered proprietor of the land described in Schedule 2 (as Lessor) and Transport for NSW (as Lessee). A copy of lease document TNB012018 is located in the office of Transport for NSW at Chatswood and in the office of the Northern Beaches Council at Dee Why.

SCHEDULE 2

All that piece of land situated in the Local Government Area of Northern Beaches, Parish of Narrabeen and County of Cumberland shown as Lot 1 in Deposited Plan 1250192, being part of the land in Folio Identifier 1/1064208, said to be in the possession of Northern Beaches Council (registered proprietor), <u>but excluding from the acquisition</u>:

- reservations and conditions in the Crown Grant(s), and
- minerals reserved by the grant of Portion 40.

Transport for NSW Document Number: 6422015_1

Reference number:(n2020-757)

MARINE SAFETY REGULATION 2016

EXEMPTION ORDER

Clause 140(1)

I, Alex Barrell, Acting Executive Director, Maritime, a delegate of Transport for NSW (TfNSW), pursuant to clause 140(1) of the Marine Safety Regulation 2016 (the Regulation), hereby **EXEMPT** the Organiser of a Sailing Event from the requirement to hold an aquatic licence under clause 97 of the Regulation. In addition, by this Order, the operator of any vessel participating in a Sailing Event is **EXEMPT** (subject to the limitation in General Condition 8 of this Order) from compliance with rule 12 of the International Regulations for Preventing Collisions at Sea ('COLREGS'—as adopted under clause 5(1) of the Regulation).

This Exemption Order is subject to the General Conditions set out in Schedule 1.

In addition, where a Sailing Event is to take place in a specified waterway, Area Specific Conditions are set out in *Schedule 2* of this Order

Object

The object of this Order is to reduce administrative burden of event organisers by enabling low risk aquatic activities to take place without an aquatic licence. Safety concerns are addressed by the requirement to comply with the General Conditions of the Order.

Breach

A breach of the General Conditions in Schedule 1 or the Area Specific Conditions in Schedule 2 renders this Exemption Order inoperative and the Organiser is required to comply with the marine legislation in full (including requirements relating to the holding of an aquatic licence).

Definitions:

In this Order:

Adequate Safety Briefing means a verbal or written briefing given to participants prior to commencement of the Sailing Event. The Adequate Safety Briefing must include but is not limited to:

- details of the Operational Plan and Risk Assessment;
- planned shipping movements and the requirement to keep clear of Seagoing Ships and Ferries;
- any area specific requirements and applicable navigational safety warnings;

Authorised Officer means an authorised officer under the Marine Safety Act 1998.

Designated Liaison Officer means a person appointed by the Organiser to represent the Organiser in dealings with TfNSW and other authorities.

Exclusive Use means the creation of exclusive use rights or an "exclusion zone" under the marine legislation.

Ferry means a Ferry (as defined under the *Passenger Transport Act 2014*) operating in accordance with an approved timetable as published on <u>www.transportnsw.info</u>.

Injury means a fatality or any injury that requires first aid, and is apparently caused by the operation of a vessel and/or the actions of crew.

Operational Plan means a document detailing the planning, management and emergency response functions for the duration of the Sailing Event. An Operational Plan template is available on the TfNSW website.

Organiser means a natural person or legal entity responsible for the planning & management of the Sailing Event and the overall conduct of participants in the Sailing Event.

PANSW means the Port Authority of NSW

Relevant Authorities means any authority with responsibilities or functions in the area in which the Sailing Event is taking place and includes but is not limited to Australian Defence Forces, Police, Marine Estate Management Authorities, Port Authorities and Local Government Authorities.

Risk Assessment means a document detailing potential risks to any person, property or the environment arising from the Sailing Event. The Risk Assessment must provide appropriate mitigations and controls to address the risks identified. An example of a format used to capture identified risks, mitigations and controls-is available on the TfNSW website.

Sailing Event means an organised aquatic activity the subject of this Order, involving sailing vessels (primarily propelled by wind) **including** sailboards or kiteboards, **and** where a notification has been sent to TfNSW under General Condition 9 of this Order **and** for which TfNSW has not subsequently advised that the Order should not apply. The Sailing Event includes the event itself but also includes any associated preparation, training and finalisation activities that take place immediately before and after the event.

Seagoing Ship means a vessel of more than 45.72 metres in length that is used or intended to be used to carry cargo or passengers for hire or reward and that normally operates on voyages between ports.

Significant Damage means any damage to a vessel from an incident requiring repairs costing the lesser of \$5000 or 10% of the purchase cost of the vessel.

Written Warning means a warning in writing which is given to the participants of the Sailing Event and describes the safety risks identified by the Risk Assessment. The written warning must clearly advise all participants whether or not their participation in the Sailing Event is covered by a policy of insurance taken out by the Organiser with respect to any injury or loss, and should advise participants to consider obtaining any further insurance cover. (note: the Written Warning may be incorporated on an application form, entry form or notice of race completed by the participant).

Effect

This Order revokes and replaces the Exemption Order (for Organisers of Sailing Events) published on 28 July 2017 in the New South Wales Government Gazette No. 83 at pages 4233-4238.

Publication

Pursuant to clause 140(3)(b) of the Regulation, this Order is published in the NSW Government Gazette.

This Order takes effect on publication and will continue in force until revoked.

This Order may be revoked at any time by TfNSW.

Date: 16 March 2020

ALEX BARRELL

Delegate

SCHEDULE 1

GENERAL CONDITIONS

- 1. The Organiser must at all times ensure compliance with all applicable provisions of the marine and environmental legislation (other than provisions from which this Order grants an exemption).
- 2. The Sailing Event must not be of a nature which requires the Exclusive Use of a waterway (or part thereof). Should Exclusive Use of the waterway be required (as determined by TfNSW), this Order ceases to apply and the Organiser must obtain an aquatic licence.
- 3. The Sailing Event must not cause an unreasonable impact on the normal use of navigable waters.
- 4. The Organiser must prepare an Operational Plan and Risk Assessment. The Organiser must review and update the Operational Plan and Risk Assessment at least once every 12 months. Evidence of such documentation must be produced to an Authorised Officer on request.
- 5. The Organiser must ensure that a Written Warning is provided to all participants prior to allowing participants to take part in the Sailing Event.
- 6. The Organiser must ensure that an Adequate Safety Briefing is provided to all participants prior to allowing participants to take part in the Sailing Event.
- 7. The Sailing Event must be conducted under World Sailing Racing Rules or Australian Sailing Annexes to World Sailing Racing Rules. If the Sailing Event is conducted under any other set of sailing racing rules, the rules must be approved in writing by TfNSW prior to the commencement of the Sailing Event.
- 8. Participant vessel operators are exempt from rule 12 of the COLREGS relating to the "give way" rules applicable to sailing vessels, but only insofar as between vessels taking part in the Sailing Event. The exemption from rule 12 **does not apply** if there is a risk of collision between a participant in the Sailing Event and a passing non-participant vessel.
- 9. The Organiser must notify TfNSW a minimum of 6 weeks prior to the commencement of the proposed Sailing Event by completion of the notification form available on the TfNSW website, unless an alternate notification period has been approved by TfNSW.
- 10. The Organiser must ensure that the Sailing Event is conducted in accordance with the notification form as originally provided to TfNSW.
- 11. The Organiser must make enquiries to identify all Relevant Authorities affected by the Sailing Event and must provide a copy of the notification form to the Relevant Authorities a minimum of 6 weeks prior to the event unless an alternate notification period has been approved by TfNSW. Evidence of such notification must be produced to an Authorised Officer on request. The Organiser must comply with any additional conditions required by the Relevant Authorities.
- 12. The Organiser must make enquiries to identify all stakeholders impacted by the Sailing Event and must provide impacted stakeholders a copy of the notification form a minimum of 6 weeks prior to the event unless an alternate notification period has been approved by TfNSW. Organisers must ensure that any concerns raised by impacted stakeholders are resolved prior

to the commencement of a Sailing Event. Evidence of any such notification must be produced to an Authorised Officer on request.

- 13. The Organiser must ensure that the written permission of the owner/occupier of any land (including Local Government Authorities) which is intended to be used as a departure or arrival point has been obtained. Evidence of any such permission must be produced to an Authorised Officer on request.
- 14. The Organiser or the Designated Liaison Officer must comply with any direction given by an Authorised Officer involving the navigation of any vessel, the temporary or complete cessation of any event activity or the provision of safety control measures.
- 15. The Organiser must ensure that no navigation piles or buoys are used as rounding marks during the Sailing Event.
- 16. The Organiser must ensure that no temporary buoys or marks are laid in channels or fairways except with written approval of TfNSW.
- 17. The Organiser must ensure that any temporary buoys or marks are not laid before sunrise on the day of the Sailing Event and are removed from navigable waters before sunset on the day of the event, except with written approval of TfNSW.
- 18. The Organiser must ensure that all temporary buoys or marks display club identification marks, club pennant or other identifying club insignia.
- 19. The Organiser must ensure that Sailing Event participants do not navigate between moorings during the Sailing Event except when transiting to and from the location of the event.
- 20. The Organiser must ensure that Sailing Event participants maintain a minimum distance of 1 cable (185.2 metres) from all islands, headlands and charted hazards when operating in open waters during the Sailing Event.
- 21. The Organiser must ensure that Sailing Event participants maintain a minimum distance of 500 metres from the bow and 30 metres from the side or stern of any Seagoing Ship underway.
- 22. The Organiser must report any incident involving an Injury or Significant Damage to TfNSW within 24 hours of occurrence using the sailing event incident report form available on the Transport for NSW (roads and maritime) website. The Organiser must then report, in writing, the findings of an inquiry into the incident within 28 days of the incident. The Organiser must retain a copy of the written report for a minimum of six months and must produce the report to an Authorised Officer on request.
- 23. The Organiser expressly and unreservedly indemnifies TfNSW from all liability associated with the Sailing Event and releases TfNSW from any actions or proceedings of any nature that may be instituted in relation to the Sailing Event. Availing of the exemptions and conducting an activity under this Order constitutes irrevocable acceptance of this condition.

SCHEDULE 2

AREA SPECIFIC CONDITIONS

1. EDEN

- a. The Organiser must ensure that the Sailing Event is not conducted within a 600 metres radius of the Navy Wharf.
- b. The Organiser must ensure that Sailing Event is not conducted within a 100 metre radius of the woodchip berth.

2. COFFS HARBOUR

- a. The Organiser must ensure that the Sailing Event is not conducted within a 60 metre radius of the Coffs Harbour boat ramp entrance.
- b. The Organiser must ensure that the Sailing Event is not conducted within a 60 metre radius of the Coffs Harbour marina entrance.
- c. The Organiser must ensure that the Sailing Event is not conducted within 100 metres of the northern and southern perimeters of the harbour if conducted east of the Coffs Harbour jetty structure.
- d. The Organiser must ensure that the Sailing Event does not close the Coffs Harbour outer harbour or obstruct vessels entering or leaving the outer harbour.

3. NEWCASTLE

- a. The Organiser must ensure that no turning marks for the Sailing Event are placed within the restricted area east of Nobbys Head without prior written approval from the Harbour Master for the Port of Newcastle.
- b. The Organiser must ensure that Sailing Event participants do not anchor in the restricted area east of Nobbys Head.

Note: The restricted area east of Nobbys Head is the area contained within a three nautical mile radius of Nobbys Head as depicted on Hydrographic Charts AUS 207 and AUS 208.

4. PORT KEMBLA

- a. The Organiser must ensure that Sailing Event participants maintain a minimum distance of 500 metres from the bow and 50 metres from the side or stern of any Seagoing Ship underway.
- b. The Organiser of any Sailing Event taking place within the port limits of Port Kembla must contact PANSW Port Kembla Vessel Traffic Information Centre (VTIC) and advise:
 - i. When the first vessel in the fleet reaches abeam of the Bellambi Reef on course south to Flinders Islet and the estimated time of rounding of Flinders Islet.
 - ii. While the fleet remains within the Bellambi Reef to Flinders Islet precinct, the location of the fleet at intervals not less than one hour.
 - iii. As the last vessel heads north and reaches abeam of Bellambi Reef.
- c. The Organiser must ensure that Sailing Event participants rounding Flinders Islet do so with the Islet to the vessel's port side.
- d. The Organiser must ensure that Sailing Event participants do not make any passage between Martin Island and Big Island.

Note: The PANSW Port Kembla VTIC can be contacted 24 hours on: (02) 4274 4571 or on VHF Channel 11.

- 5. SYDNEY HARBOUR AND BOTANY BAY
 - a. The Organiser must ensure that Sailing Event participants do not pass between the bow of any Seagoing Ship and a dedicated PANSW escort vessel whilst on escort duty and within the distance prescribed under general condition 21.
 - b. The Organiser must ensure that Sailing Event participants maintain a minimum distance of 200m from the bow, and 30m from the sides or stern of any Ferry underway.
 - c. The Organiser must ensure that Sailing Event participants navigating in the vicinity of the safe water mark, 350 metres southeast of Bradleys Head, pass to the north of the buoy when proceeding westward, and must pass to the south of the buoy when proceeding eastward, or if that is not practicable participants must maintain a safe distance from other vessels.

Note: Organisers can find the planned shipping movements on the <u>Daily Vessel</u> <u>Movements</u> page of the PANSW — Sydney Harbour website or listen to PANSW Vessel Traffic Service (VTS) on VHF channel 13 in Sydney Harbour at five minutes past each odd hour and VHF Channel 12 in Botany Bay each even hour for shipping and navigational safety broadcast information.

- 6. YAMBA
 - a. The Organiser of any Sailing Event taking place within the limits of the Port of Yamba must comply with the <u>Harbour Masters Directions</u> available on the PANSW — Port of Yamba website.

Reference number:(n2020-758)

Mining and Petroleum Notices

Pursuant to section 136 of the Mining Act 1992 and section 16 of the Petroleum (Onshore) Act 1991

NOTICE is given that the following applications have been received:

EXPLORATION LICENCE APPLICATIONS

(TMS-APP41)

No. 5932, DELTA GOLD PTY LTD, area of 55 units, for Group 1, dated 9 March 2020. (Sydney Mining Division).

(TMS-APP42)

No. 5933, DELTA GOLD PTY LTD, area of 30 units, for Group 1, dated 10 March 2020. (Sydney Mining Division).

(TMS-APP43)

No. 5934, JARVIS MINERALS PTY LIMITED (ACN 611 252 307), area of 22 units, for Group 1, dated 10 March 2020. (Sydney Mining Division).

(TMS2020-33)

No. 5935, ALEXANDRA BONNER, area of 12 units, for Group 1, dated 10 March 2020. (Sydney Mining Division).

(TMS-APP44)

No. 5936, PANDA MINING PTY LTD (ACN 137548237), area of 36 units, for Group 1 and Group 2, dated 12 March 2020. (Broken Hill Mining Division).

(TMS2020-43)

No. 5937, KAISER REEF LIMITED (ACN 635 910 271), area of 5 units, for Group 1, dated 11 March 2020. (Orange Mining Division).

(TMS2020-46)

No. 5938, FMG RESOURCES PTY LTD (ACN 095 546 428), area of 33 units, for Group 1, dated 16 March 2020. (Orange Mining Division).

Reference number:(n2020-759)

NOTICE is given that the following applications have been granted:

EXPLORATION LICENCE APPLICATION

(T19-1147)

No. 5881, now Exploration Licence No. 8953, FREEPORT-MCMORAN EXPLORATION AUSTRALIA PTY LTD (ACN 626423845), Counties of Roxburgh and Wellington, Map Sheet (8831, 8832), area of 248 units, for Group 1, dated 10 March 2020, for a term until 10 March, 2026.

MINING LEASE APPLICATIONS

(T14-1506)

Orange No. 475, now Mining Lease No. 1798 (Act 1992), ULAN COAL MINES LTD (ACN 000 189 248), Parish of Bligh, County of Bligh; Parish of Bungaba, County of Bligh; and Parish of Cope, County of Bligh, Map Sheet (8833-4-S), area of 278.1 hectares, to mine for coal, dated 19 February, 2020, for a term until 19 February, 2041. As a result of the grant of this title, Exploration Licence No. 7542 has partly ceased to have effect.

(T15-1614)

Orange No. 507, now Mining Lease No. 1799 (Act 1992), ULAN COAL MINES LTD (ACN 000 189 248), Parish of Ulan, County of Bligh; Parish of Lennox, County of Phillip; and Parish of Moolarben, County of Phillip, Map Sheet (8833-2-N, 8833-3-N), area of 235.8 hectares, for the purpose of any building or mining plant, any cable, conveyor, pipeline, telephone line or signal, removal of overburden, any reservoir, dam, drain or water race and any road, railway, tramway, bridge or jetty, dated 26 February, 2020, for a term until 26 February, 2041. As a result of the grant of this title, Exploration Licence No. 6288 has partly ceased to have effect.

Reference number:(n2020-760)

NOTICE is given that the following application has been withdrawn:

EXPLORATION LICENCE APPLICATION

(TMS2020-33)

No. 5935, ALEXANDRA BONNER, County of Beresford, Map Sheet (8725). Withdrawal took effect on 10 March 2020.

Reference number:(n2020-761)

NOTICE is given that the following applications for renewal have been received:

(T20-1003)

Exploration Licence No. 8245, LASSETER GOLD PTY LTD (ACN 139 612 427), area of 30 units. Application for renewal received 11 March 2020.

(TMS-REN96)

Exploration Licence No. 8538, GODOLPHIN TENEMENTS PTY LTD (ACN 634 219 999), area of 100 units. Application for renewal received 16 March 2020.

(TMS-REN93)

Exploration Licence No. 8727, COBALT MAGNETIC PTY. LTD. (ACN 622 880 611), area of 50 units. Application for renewal received 12 March 2020.

(TMS-REN94)

Consolidated Coal Lease No. 716 (Act 1973), TAHMOOR COAL PTY LTD (ACN 076 663 968), area of 4080 hectares. Application for renewal received 12 March 2020.

(TMS-REN95)

Consolidated Mining Lease No. 6 (Act 1973), PERILYA BROKEN HILL LIMITED (ACN 099 761 289), area of 1822.15 hectares. Application for renewal received 16 March 2020.

Reference number:(n2020-762)

TRANSFER OF PART OF AN AUTHORITY

(Z16-1468)

Coal Lease No. 382 (Act 1973), held by HV COKING COAL PTY LIMITED (ACN 605 492 804) has been transferred in part to MT OWEN TENEMENTS PTY LIMITED (ACN 613 930 975). The transfer was registered on 11 March 2020.

Pursuant to Section 123 of the Mining Act 1992:

- (1) Coal Lease No. 382 (Act 1973) has been cancelled as to the area transferred; and
- (2) Mining Lease No. 1741 (Act 1992) has been granted to MT OWEN TENEMENTS PTY LIMITED (ACN 613 930 975) over the area transferred for a period until 11 November 2033.

Description of area part transferred

An area of about 3087 hectares. For further information contact Titles Branch.

Reference number:(n2020-763)

REQUESTED CANCELLATIONS

Notice is given that the following authority has been cancelled:

(MARCH 2020)

Exploration Licence No. 8485, BMEX LIMITED (ACN 615 217 680), County of Yancowinna, Map Sheet (7134), area of 80 units. Cancellation took effect on 4 March 2020.

Reference number:(n2020-764)

Crown Land Notices

1300 886 235 www.crownland.nsw.gov.au

NOTIFICATION OF DISPOSAL OF A CROWN ROAD

Section 152B Roads Act 1993

The road hereunder described has been disposed of under section 152B of the *Roads Act 1993*. In accordance with section 152H of that Act, the road comprised therein has ceased to be a Crown road and the rights of passage and access that previously existed in relation to the road are extinguished. Upon disposal, title to the land, comprising the former Crown road, is transferred to freehold.

The Hon Melinda Pavey, MP Minister for Water, Property & Housing

DESCRIPTION

Parish - Narira; County - Dampier

Land District - Bega; LGA - Bega Valley

Road Disposed: Lot 2 DP 1258477

File No : 19/05378

Reference number:(n2020-765)

NOTIFICATION OF DISPOSAL OF A CROWN ROAD

Section 152B Roads Act 1993

The road hereunder described has been disposed of under section 152B of the *Roads Act 1993*. In accordance with section 152H of that Act, the road comprised therein has ceased to be a Crown road and the rights of passage and access that previously existed in relation to the road are extinguished. Upon disposal, title to the land, comprising the former Crown road, is transferred to freehold.

The Hon Robert Stokes, MP Minister for Planning and Public Spaces

DESCRIPTION

Parish - Manly Cove; County - Cumberland

Land District - Metropolitan; LGA - Northern Beaches

Road Disposed: Lot 2 DP 1257207

File No : 16/04008

Reference number:(n2020-766)

NOTIFICATION OF DISPOSAL OF A CROWN ROAD

Section 152B Roads Act 1993

The road hereunder described has been disposed of under section 152B of the *Roads Act 1993*. In accordance with section 152H of that Act, the road comprised therein has ceased to be a Crown road and the rights of passage and access that previously existed in relation to the road are extinguished. Upon disposal, title to the land, comprising the former Crown road, is transferred to freehold.

The Hon Robert Stokes, MP Minister for Planning and Public Spaces

DESCRIPTION

Parish - Manly Cove; County - Cumberland

Land District - Metropolitan; LGA - Northern Beaches

Road Disposed: Lot 1 DP 1257207

File No : 16/04002

Reference number:(n2020-767)

NOTIFICATION OF DISPOSAL OF A CROWN ROAD

Section 152B Roads Act 1993

The road hereunder described has been disposed of under section 152B of the *Roads Act 1993*. In accordance with section 152H of that Act, the road comprised therein has ceased to be a Crown road and the rights of passage and access that previously existed in relation to the road are extinguished. Upon disposal, title to the land, comprising the former Crown road, is transferred to freehold.

The Hon Melinda Pavey, MP Minister for Water, Property & Housing

DESCRIPTION

Parish – Quat Quatta; County – Hume

Land District – Corowa; LGA – Federation

Road Disposed: Lots 1-2 DP 1255602

File No: 19/04987

Reference number:(n2020-768)

ERRATUM

IN the Government Gazette No. 46 of 13 March 2020, folio 879 under the heading "Notification of Closing of a Road", the reference in Column 4 to the following titles in Column 1 of the Schedule below should have read as shown in Column 2 of the Schedule below.

Schedule

Column 1	Column 2
5870/768763	175/760750
5870/768764	5675/768575
5870/768765	2097/764097
5870/768766	3465/765754
5870/768767	5666/768566
5870/768768	3493/765785
5870/768769	3578/765930
5870/768770	3579/765931
5870/768771	4940/720965

File Reference: 18/02859

Reference number:(n2020-769)

NOTIFICATION OF DISPOSAL OF A CROWN ROAD

Section 152B Roads Act 1993

The road hereunder described has been disposed of under section 152B of the *Roads Act 1993*. In accordance with section 152H of that Act, the road comprised therein has ceased to be a Crown road and the rights of passage and access that previously existed in relation to the road are extinguished. Upon disposal, title to the land, comprising the former Crown road, is transferred to freehold.

The Hon Melinda Pavey, MP Minister for Water, Property & Housing

DESCRIPTION

Parishes – Lindesay, Therribri, Willuri, Leard; County – Nandewar Land District – Narrabri; LGA – Narrabri

Road Disposed: Lot 1 DP 1257639, Lot 4 DP 1257866, Lot 2 DP 1257867, Lot 3 DP 1259552 File No: 17/09696

Reference number:(n2020-770)

ROADS ACT 1993

ORDER

Transfer of Crown Road to a Council

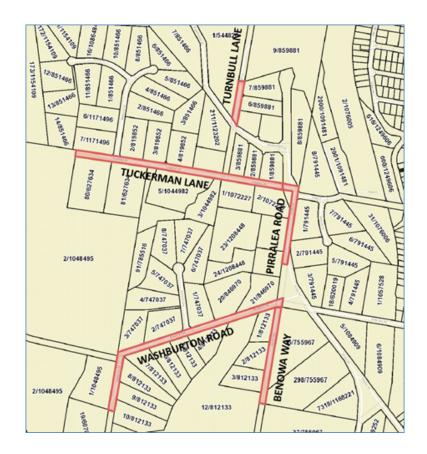
In pursuance of the provisions of Section 152I of the *Roads Act 1993*, the Crown road specified in Schedule 1 is transferred to the roads authority specified in Schedule 2 hereunder as from the date of publication of this notice and as from that date the road specified in Schedule 1 ceases to be a Crown road.

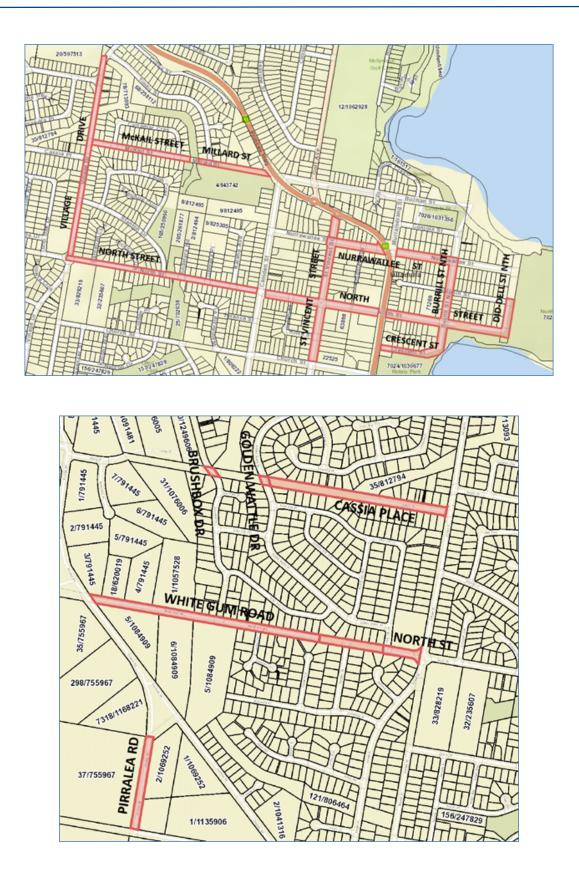
The Hon Melinda Pavey, MP Minister for Water, Property and Housing

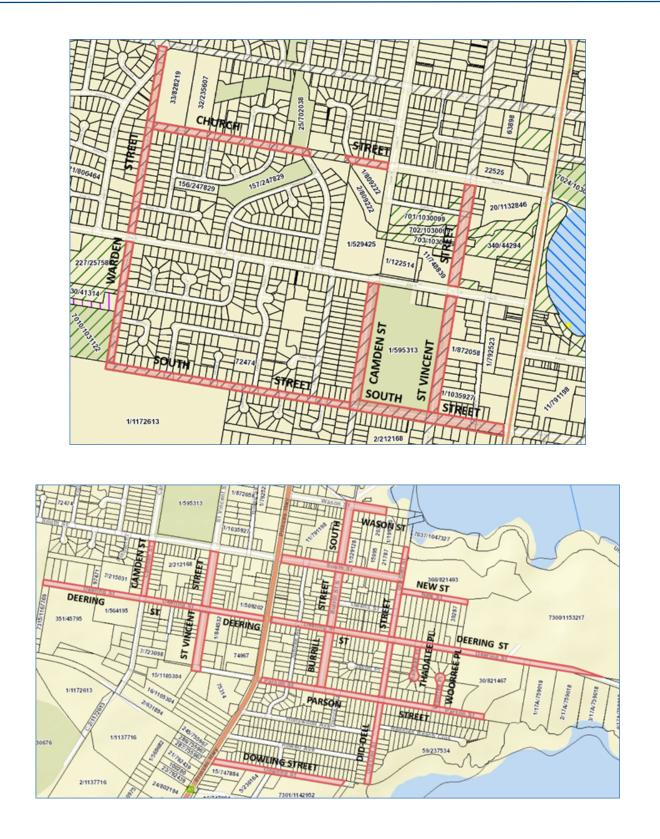
SCHEDULE 1

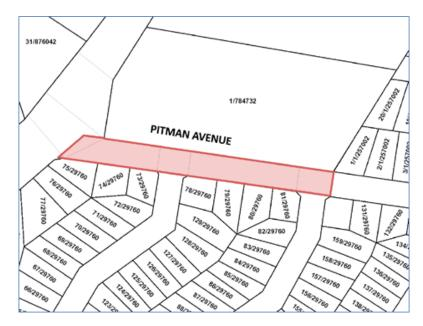
Parish and Town:	Ulladulla
County:	St Vincent
Land District:	Nowra
LGA:	Shoalhaven City Council
DESCRIPTION:	Crown roads known as BE

Crown roads known as BENOWA WAY, BURRILL ST STH, CAMDEN ST, CASSIA
PL, CHURCH ST, DEERING ST, DID-DELL ST, DOWLING ST, MCKAIL ST,
MILLARD ST, NEW ST, NORTH ST, PARSON ST, PITMAN AVE, SOUTH ST, ST
VINCENT ST, THADALEE PL, TUCKERMAN RD, TURNBULL LANE, VILLAGE
DR, WARDEN ST, WASHBURTON RD, WHITE GUM RD, WOORREE PL,
PIRRALEA ROAD, CRESCENT ST, NURRAWALLEE ST, BURRILL ST NTH,
DID-DELL ST NORTH and WASON ST (or parts thereof) in the locality and town of
Ulladulla and as shown by red colour on the 6 diagrams below.









SCHEDULE 2

Roads Authority:	Shoalhaven City Council
Council's Ref:	2921E (D18/40008)
DoI-Lands & Water Ref:	20/00849

Reference number:(n2020-771)

ROADS ACT 1993

ORDER

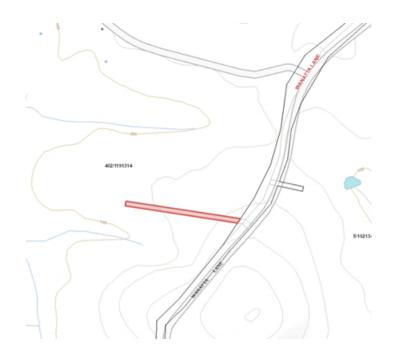
Transfer of Crown Road to a Council

In pursuance of the provisions of Section 152I of the *Roads Act 1993*, the Crown Road specified in Schedule 1 is transferred to the roads authority specified in Schedule 2 hereunder as from the date of publication of this notice and as from that date the road specified in Schedule 1 ceases to be a Crown road.

The Hon Melinda Pavey, MP Minister for Water, Property and Housing

SCHEDULE 1

Parish:	Kameruka		
County:	Auckland		
Land District:	Bega		
LGA:	Bega Valley Shire Council		
DESCRIPTION:	Road off Wanatta Lane at Wolumla and within Lot 402 DP 1191314 shown by red edge on diagram below.		
	SCHEDULE 2		
Roads Authority:	Bega Valley Shire Council		
Council's Ref:	Central waste facility		
DoI Ref:	20/00449#02		



Reference number:(n2020-772)

REVOCATION OF RESERVATION OF CROWN LAND

Pursuant to section 2.11 of the Crown Lands Management Act 2016, the reservation of Crown land specified in Column 1 of the Schedule hereunder is revoked to the extent specified opposite thereto in Column 2 of the Schedule.

The Hon Melinda Pavey, MP Minister for Water, Property and Housing

SCHEDULE

Column 1	Column 2
Parish: Gundabloui Land District: Walgett North	The part of reserve 162 (extension) on the eastern side of Lot 3968 DP 766441 being an area of approximately
Local Government Area: Walgett	99.18 ha
Locality: Collarenebri Reserve No: 162 (extension)	This part co-exists with Western Lands Lease 8321
Public Purpose: Travelling Stock Notified: 7 April 1879	
File Reference WLL1091-1#01	

Column 1	Column 2
Parish: Gundabloui, Burrawandool	The whole of reserve 80303 being part Lot 3968 DP
Land District: Walgett North	766441 with an area of approximately 398.4 ha
Local Government Area: Walgett	
Locality: Collarenebri	This co-exists with Western Lands Lease 8321
Reserve No: 80303	
Public Purpose: Travelling Stock	
Notified: 24 January 1958	
File Reference WLL1091-1#01	

Reference number:(n2020-773)

ERRATUM

In the notice published in NSW Government Gazette No 46 of 13 March 2020, Folio 871-872 under the heading 'REVOCATION OF RESERVATION OF CROWN LAND' in relation to Reserve No. 507, Column 2 should have read

"The whole being Part Lot 46 DP 760419, Part Lot 5277 DP 768192, Lots 7001 & 7002 DP 756174, Lots 7001 & 7002 DP 756187, Lot 7004 DP 756187 and Lot 7006 DP 756187, Area: about 1253 hectares"

This notice corrects that error. The gazettal date remained 13 March 2020.

File ref: 20/01765

The Hon Melinda Pavey MP Minister for Water, Property and Housing

Reference number:(n2020-774)

APPOINTMENT OF CROWN LAND MANAGER

Pursuant to clause 3.3 of Part 3 to the *Crown Land Management Act 2016*, the persons specified in Column 1 of the Schedule hereunder are appointed, for the terms of office specified in that Column, as Crown land manager of the land referred to in Column 2 of the Schedule.

It is a condition of the appointment that the employees, contractors, volunteers and board members of the appointed organisation specified in Column 1 must comply with the Department of Industry *Crown reserve code of conduct: for non-council Crown land managers and commons trusts* (as may be amended or replaced from time to time) when performing duties as Crown land manager.

The Hon Melinda Pavey, MP Minister for Water, Property and Housing

Schedule

Column 1	Column 2
Howlong Local Thrifty Store Incorporated	Reserve No. 220029
ABN: 54 582 900 573	Public Purpose: public hall
	Notified: 11 August 1989
For a term commencing the date of this notice	
5	File Reference: WA89R16
	Reference number:(n2020-775

CROWN LAND MANAGEMENT ACT 2016

APPOINTMENT OF STATUTORY LAND MANAGER BOARD MEMBERS

Pursuant to clause 4(1) of Schedule 5 to the *Crown Land Management Act 2016*, the persons specified in Column 1 of the Schedule hereunder are appointed, for the terms of office specified in that Column, as board members for the statutory land manager specified opposite in Column 2, which has been appointed as Crown land manager of the land referred to in Column 3 of the Schedule.

It is a condition of the appointment that the board member must comply with the Department of Industry *Crown reserve code of conduct: For non-council Crown land managers and commons trusts* (as may be amended or replaced from time to time).

The Hon Melinda Pavey, MP Minister for Water, Property & Housing

Schedule

Column 1

Wayne Frederick Madden (reappointment)

David Lawrence Larsen (reappointment)

Amanda Daphne Clark (reappointment)

David Stanley Morris (reappointment)

Jennifer Kay Wallis (reappointment)

Brent Edward Clark (new member)

For a term commencing the date of this notice and expiring 19th March 2025.

Column 2

Eulah Creek Recreation Reserve Land Manager

Column 3

Reserve No. 62112 Public Purpose: public recreation Notified: 12 September 1930

File Reference: ME81R12-003

Reference number:(n2020-776)

CROWN LAND MANAGEMENT ACT 2016

APPOINTMENT OF STATUTORY LAND MANAGER BOARD MEMBERS

Pursuant to clause 4(1) of Schedule 5 to the *Crown Land Management Act 2016*, the persons specified in Column 1 of the Schedule hereunder are appointed, for the terms of office specified in that Column, as board members for the statutory land manager specified opposite in Column 2, which has been appointed as Crown land manager of the land referred to in Column 3 of the Schedule.

It is a condition of the appointment that the board member must comply with the Department of Industry *Crown* reserve code of conduct: For non-council Crown land managers and commons trusts (as may be amended or replaced from time to time).

The Hon Melinda Pavey, MP Minister for Water, Property & Housing

Schedule

Column 1Column 2Column 3Brian Richard Cullis (new member)Bermagui Flora And Fauna Reserve
Land ManagerReserve No. 88847
Public Purpose: preservation of
fauna, preservation of native flora
Notified: 16 February 1973For a term commencing the date of
this notice and expiring 19th
December 2020.File Reference: NA80R24

Reference. NA80K24

Reference number:(n2020-777)

AUTHORISATION OF USE FOR ADDITIONAL PURPOSE UNDER S 2.14

Pursuant to section 2.14 of the *Crown Land Management Act 2016*, the Crown land specified in Column 2 of the following Schedule is authorised to be used for the additional purpose(s) specified opposite in Column 1 of the Schedule.

The Hon Melinda Pavey, MP Minister for Water, Property & Housing

Column 1 government purposes community purposes

Schedule

Column 2

Reserve No. 120045 Public Purpose: public buildings Notified: 27 November 1987 File Reference: DB84R28

Reference number:(n2020-778)

NOTIFICATION OF DISPOSAL OF A CROWN ROAD

Section 152B Roads Act 1993

The road hereunder described has been disposed of under section 152B of the *Roads Act 1993*. In accordance with section 152H of that Act, the road comprised therein has ceased to be a Crown road and the rights of passage and access that previously existed in relation to the road are extinguished. Upon disposal, title to the land, comprising the former Crown road, is transferred to freehold.

The Hon Melinda Pavey, MP Minister for Water, Property & Housing

DESCRIPTION

Parish – Melville; County – Cumberland Land District – Penrith; LGA – Fairfield

Road Disposed: Lot 1 DP1224633 File No: MN02H313

Reference number:(n2020-779)

CROWN LAND MANAGEMENT ACT 2016 NOTICE - CROWN LAND TO BE USED OR OCCUPIED FOR OTHER PURPOSE UNDER S 2.18(2)(b)

Pursuant to section 2.18(2)(b) of the Crown Land Management Act 2016, the Crown land specified in Column 2 of the following Schedule is proposed to be used or occupied under a relevant interest granted for the purpose(s) specified in Column 1 of the following Schedule.

The Hon Melinda Pavey, MP Minister for Water, Property & Housing

Column 1

stockyard (relevant interest - Licence 611297) storage area (relevant interest - Licence 611297) grazing (relevant interest - Licence 611297)

Column 1

stockyard (relevant interest - Licence 611297) grazing (relevant interest - Licence 611297) storage area (relevant interest - Licence 611297)

Column 1

stockyard (relevant interest - Licence 611297) storage area (relevant interest - Licence 611297)

Column 1

communication facilities (relevant interest - Licence 617843) access (relevant interest - Licence 617843)

Column 1

irrigation channel (relevant interest - Licence 612836) pipeline (relevant interest - Licence 612836) pump site (relevant interest - Licence 612836)

Column 1 grazing (relevant interest - Licence 609852) Schedule

Column 2 Reserve No. 67555 Public Purpose: quarantine Notified: 29 April 1938 File Reference: 19/07510

Schedule

Column 2 Reserve No. 86434 Public Purpose: quarantine Notified: 15 September 1967 File Reference: 19/07510

Schedule

Column 2 Reserve No. 751039 Public Purpose: future public requirements Notified: 29 June 2007 File Reference: 19/07510

Schedule

Column 2 Reserve No. 753263 Public Purpose: future public requirements Notified: 29 June 2007 File Reference: 08/6163

Schedule

Column 2 Reserve No. 10143 Public Purpose: camping, travelling stock Notified: 16 November 1889 File Reference: 19/08786

Schedule

Column 2 Reserve No. 90112 Public Purpose: access, preservation of trees Notified: 5 May 1972 File Reference: 19/06479

NSW Government Gazette No 51 of 20 March 2020

Column 1

road construction (relevant interest - Licence 614459) bridge (relevant interest - Licence 614459) landscaping (relevant interest - Licence 614459) foreshore stabilisation (relevant interest - Licence 614459) stockpile (relevant interest - Licence 614459) storage area (relevant interest - Licence 614459) access (relevant interest - Licence 614459)

Column 1

road construction (relevant interest - Licence 614459) bridge (relevant interest - Licence 614459) landscaping (relevant interest - Licence 614459) access (relevant interest - Licence 614459) jetty (relevant interest - Licence 614459) pontoon (relevant interest - Licence 614459) landing/platform (relevant interest - Licence 614459) stockpile (relevant interest - Licence 614459) storage area (relevant interest - Licence 614459)

Column 1

access (relevant interest - Licence 617784) communication facilities (relevant interest - Licence 617784)

Column 1

road construction (relevant interest - Licence 614459) bridge (relevant interest - Licence 614459)

Column 1

road construction (relevant interest - Licence 614459) bridge (relevant interest - Licence 614459) landscaping (relevant interest - Licence 614459) foreshore stabilisation (relevant interest - Licence 614459)

Schedule

Column 2 Reserve No. 68918 Public Purpose: public recreation Notified: 22 December 1939 File Reference: 19/10127

Schedule

Column 2 Reserve No. 70802 Public Purpose: public recreation Notified: 22 January 1943 File Reference: 19/10127

Schedule

Column 2 Reserve No. 180065 Public Purpose: community purposes, public recreation Notified: 30 December 1994 File Reference: 08/6163

Schedule

Column 2 Reserve No. 751258 Public Purpose: future public requirements Notified: 29 June 2007 File Reference: 19/10127

Schedule

Column 2 Reserve No. 755952 Public Purpose: future public requirements Notified: 29 June 2007 File Reference: 19/10127

Column 1

road construction (relevant interest - Licence 614459) bridge (relevant interest - Licence 614459) amenities building (relevant interest - Licence 614459) landscaping (relevant interest - Licence 614459) foreshore stabilisation (relevant interest - Licence 614459) stockpile (relevant interest - Licence 614459) storage area (relevant interest - Licence 614459) jetty (relevant interest - Licence 614459) pontoon (relevant interest - Licence 614459) landing/platform (relevant interest - Licence 614459) Access (relevant interest - Licence 614459)

Column 1

pipeline (relevant interest - Licence 614480)

Column 1

bore site (relevant interest - Licence 614480) pipeline (relevant interest - Licence 614480) pump site (relevant interest - Licence 614480)

Column 1 pipeline (relevant interest - Licence 614480)

Column 1

dam (relevant interest - Licence 613639) grazing (relevant interest - Licence 613639)

Column 1 dam

(relevant interest - Licence 613639)

Schedule

Column 2 Reserve No. 1011528 Public Purpose: access and public requirements, tourism purposes and environmental and heritage conservation Notified: 9 June 2006 File Reference: 19/10127

Schedule

Column 2 Reserve No. 84334 Public Purpose: generally Notified: 22 March 1963 File Reference: 19/10161

Schedule

Column 2 Reserve No. 87037 Public Purpose: public recreation Notified: 10 January 1969 File Reference: 19/10161

Schedule

Column 2 Reserve No. 1013815 Public Purpose: future public requirements Notified: 29 June 2007 File Reference: 19/10161

Schedule

Column 2 Reserve No. 64187 Public Purpose: preservation of trees Notified: 6 October 1933 File Reference: 19/09492

Schedule

Column 2 Reserve No. 94789 Public Purpose: future public requirements Notified: 15 May 1981 File Reference: 19/09492

Column 1

steps (relevant interest - Licence 613009) seawall (relevant interest - Licence 613009) reclamation (relevant interest - Licence 613009) ramp (relevant interest - Licence 613009) pontoon (relevant interest - Licence 613009) jetty (relevant interest - Licence 613009) slipway (relevant interest - Licence 616203) seawall (relevant interest - Licence 616203) reclamation (relevant interest - Licence 616203) iettv (relevant interest - Licence 616203) jetty (relevant interest - Licence 613555) pipeline (relevant interest - Licence 612836) landing/platform (relevant interest - Licence 614459) pontoon (relevant interest - Licence 614459) jetty (relevant interest - Licence 614459) bridge (relevant interest - Licence 614459) road construction (relevant interest - Licence 614459)

Column 1

jetty (relevant interest - Licence 613555) slipway (relevant interest - Licence 616203) seawall (relevant interest - Licence 616203) reclamation (relevant interest - Licence 616203) jetty (relevant interest - Licence 616203) steps (relevant interest - Licence 613009) seawall (relevant interest - Licence 613009) reclamation (relevant interest - Licence 613009) ramp (relevant interest - Licence 613009) pontoon (relevant interest - Licence 613009) jetty (relevant interest - Licence 613009) pipeline (relevant interest - Licence 612836) landing/platform (relevant interest - Licence 614459) pontoon (relevant interest - Licence 614459) jetty (relevant interest - Licence 614459) bridge (relevant interest - Licence 614459) Schedule

Column 2 Reserve No. 56146 Public Purpose: generally Notified: 11 May 1923 File Reference: 13/03963

Schedule

Column 2 Reserve No. 1011268 Public Purpose: future public requirements Notified: 3 February 2006 File Reference: 17/09048 road construction (relevant interest - Licence 614459) pipeline (relevant interest - Licence 614480)

Column 1

access (relevant interest - Licence 617430)

Column 1

communication facilities (relevant interest - Licence 617430) access (relevant interest - Licence 617430)

Column 1

access (relevant interest - Licence 617430)

Column 1

access (relevant interest - Licence 617430) communication facilities (relevant interest - Licence 617430)

Column 1 access (relevant interest - Licence 617430)

Schedule

Column 2 Reserve No. 778 Public Purpose: travelling stock Notified: 2 July 1875 File Reference: 08/6163

Schedule

Column 2 Reserve No. 1806 Public Purpose: trigonometrical purposes Notified: 4 September 1882 File Reference: 08/6163

Schedule

Column 2 Reserve No. 72532 Public Purpose: travelling stock Notified: 19 December 1947 File Reference: 08/6163

Schedule

Column 2 Reserve No. 753943 Public Purpose: future public requirements Notified: 29 June 2007 File Reference: 08/6163

Schedule

Column 2 Reserve No. 1033628 Public Purpose: nature conservation, travelling stock Notified: 4 November 2011 File Reference: 08/6163

Reference number:(n2020-780)

Other Government Notices

ANTI-DISCRIMINATION ACT 1977

EXEMPTION ORDER

Under the provisions of section 126 of the *Anti-Discrimination Act 1977* (NSW), an exemption is given from sections 8 and 51 of the *Anti-Discrimination Act 1977* (NSW) to University of Notre Dame Australia to advertise, designate and recruit for the positions of Indigenous Student Support Officer and Aboriginal and/or Torres Strait Islander Associate Lecturer or Lecturer in the School of Nursing (Sydney), for Aboriginal and/or Torres Strait Islander persons only.

This exemption will remain in force for 3 years.

Dated this 10 day of March 2020

Elizabeth Wing Senior Manager, Operations Delegate of the President Anti-Discrimination NSW

Reference number:(n2020-781)

ASSOCIATIONS INCORPORATION ACT 2009

Cancellation of association pursuant to section 76

ERRATUM

THE NOTICE that appeared in the New South Wales Government Gazette No 46 of 13 March 2020, cancelling the BRIGHT KIDS' CORNER INCORPORATED – INC9887201 was published in error.

The above association remains an Incorporated Association under the Associations Incorporation Act 2009.

This notice corrects this error

DATED this 17th day of March 2020

Diane Duggan Delegate of the Commissioner NSW Fair Trading

Reference number:(n2020-782)

ASSOCIATIONS INCORPORATION ACT 2009

Cancellation of incorporation pursuant to section 74

TAKE NOTICE that the incorporation of the following associations is cancelled by this notice pursuant to section 74 of the *Associations Incorporation Act 2009*.

BACK O' BOURKE RIDE FOR CANCER INC	INC1700093
MISSION OUTREACH (AUSTRALIA) INC	Y0269329
THE AUSTRALIAN CONTEMPLATIVE OBSERVATORY INCORPORATED	INC1300421

Cancellation is effective as at the date of gazettal.

Dated this 18th day of March 2019.

Diane Duggan Delegate of the Commissioner NSW Fair Trading

Reference number:(n2020-783)

CRIMES (ADMINISTRATION OF SENTENCES) ACT 1999

State Parole Authority

Reappointment of Community Member

Her Excellency the Governor, with the advice of the Executive Council and pursuant to the provisions of the *Crimes (Administration of Sentences) Act 1999*, has reappointed Mr Robert Cosman as a community member of the State Parole Authority for a period of three (3) years from 16 March 2020.

Anthony Roberts MP Minister for Counter Terrorism and Corrections

Reference number:(n2020-784)

GAS AND ELECTRICITY (CONSUMER SAFETY) ACT 2017

Order under Section 8(3)

WHERE a model of declared electrical article is;

- approved by a scheme listed in schedule 1; and
- is approved by that scheme on or from the corresponding date listed in schedule 1; and
- the approval is offered in accordance with the *Conditions to be imposed by the Minister pursuant to section 19 (3) of the Electricity (Consumer Safety) Regulation 2006*; and
- the approval is offered in accordance with the conditions imposed on the scheme by JAS ANZ for the operation of that scheme; and;
- the model of declared electrical article is marked in accordance with the approval certificate;

then a person who sells such an electrical article, on and from the corresponding date listed in schedule 1 is, by this order, exempt from the operation of section 8(1) and 8(2)(2) of the *Gas and Electricity (Consumer Safety) Act 2017*.

This Order expires 30 June 2020

RON KEELTY Director Testing Services Signed this 16 day of March 2020

Schedule 1 List of schemes

The Australian Gas Association	8/2/2018
Australian Safety Approval Pty Ltd	7/6/2018
Conformity Certification Services Pty Ltd T/as EESS Conformity Certification	24/10/2019
Global Mark Pty Ltd	3/8/2017
Market Access (AUS) Pty Ltd T/as Certification Body Australia	3/8/2017
SAA Approvals Pty Ltd	15/11/2018
SAI Global certification services Pty Ltd	8/2/2018
SGS Australia Pty Ltd	8/2/2018
TUV Rheinland Australia Pty Ltd	12/8/2016
	Reference number:(n2020-785)

GEOGRAPHICAL NAMES ACT 1966

PURSUANT to the provisions of Section 7A (1) of the *Geographical Names Act 1966*, the Geographical Names Board has this day assigned the recorded names listed hereunder as geographical names.

Banks Reserve for a reserve located at 15A Flinders Avenue, in the suburb of Camden South.

Barker Reserve for a reserve located at 7 Barker Close, in the suburb of Camden South.

Bransby Reserve for a reserve located at 1D Watson Road, in the suburb of Mount Annan.

Camden Apex Park for a reserve located at 24 Barsden Street, in the suburb of Camden.

George Caley Reserve for a reserve located at 92 Mount Annan Drive, in the suburb of Mount Annan.

Camden Bicentennial Equestrian Park for a reserve located at 30 Cawdor Road, in the suburb of Camden.

Don Moon Memorial Reserve for a reserve located at 11 Kimbarra Avenue, in the suburb of Camden.

Flinders Reserve for a reserve located at 52 Flinders Avenue, in the suburb of Camden South.

Hume Reserve for a reserve located at 105 Old Hume Highway, in the suburb of Camden.

Belgenny Reserve for a reserve located east of Belgenny Avenue adjacent to the Nepean River, in the suburb of Camden.

The position and extent for these features are recorded and shown within the Geographical Names Register of New South Wales. This information can be accessed through the Board's website at www.gnb.nsw.gov.au

NARELLE UNDERWOOD Chair Geographical Names Board PO Box 143 BATHURST NSW 2795

Reference number:(n2020-786)

PARENTS AND CITIZENS ASSOCIATIONS INCORPORATION ACT 1976

Section 13 (4)

NOTICE OF INCORPORATION OF PARENTS AND CITIZENS ASSOCIATIONS

The following associations are hereby incorporated under the *Parents and Citizens Associations Incorporation Act* 1976.

- 1. Beresford Road Public School
- 2. Strathfield North Public School

Michael Waterhouse General Counsel Department of Education 12 March 2020

Reference number:(n2020-787)

POISONS AND THERAPEUTIC GOODS ACT 1966

Order under section 36

EXEMPTION

Exemption to Enable Supply by Automatic Machine

I, JUDITH MACKSON, Chief Pharmacist, a duly appointed delegate of the Minister for Health and Medical Research, pursuant to section 36(4) of the *Poisons and Therapeutic Goods Act 1966*, do hereby exempt the following regulated goods from the operation of sections 36(1) and 36(2):

- tampons
- menstrual cups.

This Order is to take effect on and from 1 April 2020.

JUDITH MACKSON Chief Pharmacist, NSW Ministry of Health Date: 11 March 2020

Reference number:(n2020-788)

POISONS AND THERAPEUTIC GOODS REGULATION 2008

ORDER

Withdrawal of Drug Authority

In accordance with the provisions of clause 175(1) of the *Poisons and Therapeutic Goods Regulation 2008* an Order has been made on **Theresa Ibrahim PHA0001804248** of The Rocks NSW 2000 prohibiting her, until further notice, as a pharmacist, from supplying or having possession of, or manufacturing any preparation, admixture or extract of a drug of addiction as authorised by Clauses 101(1) and 102 of the Regulation.

This Order is to take effect on and from 17 March 2020.

Dated at Sydney, 12 March 2020

Elizabeth Koff Secretary, NSW Health

Reference number:(n2020-789)

POISONS AND THERAPEUTIC GOODS REGULATION 2008

ORDER

Restoration of Drug Authority

In accordance with the provisions of clause 175(1) of the *Poisons and Therapeutic Goods Regulation 2008* a direction has been issued that the Order that took effect on and from 15 March 2017, on **Dr Shravan KUMAR** (**DEN0001822822**) of Wattle Grove NSW 2173, prohibiting him as a dental practitioner from supplying or having possession of drugs of addiction as authorised by clause 101 of the Regulation, and issuing a prescription for a drug of addiction as authorised by clause 77 of the Regulation, shall cease to operate on and from 20 March 2020.

Dated at Sydney, 17 March 2020

ELIZABETH KOFF Secretary NSW Health

Reference number:(n2020-790)

RETENTION OF TITLE

Her Excellency the Governor has been pleased to approve retention of the title 'The Honourable' by Justice Michael Andrew Pembroke. The Honourable Justice Michael Andrew Pembroke was appointed as a Judge of the Supreme Court of New South Wales on 12 April 2010 and will enter into retirement with his last day of service being 12 April 2020.

Reference number:(n2020-791)

COUNCIL NOTICES

QUENABEYAN-PALERANG REGIONAL COUNCIL

ROADS ACT 1993

Naming of Roads

Notice is hereby given that Queanbeyan-Palerang Regional Council, pursuant to section 162 of the *Roads Act 1993*, has officially named the road(s) as shown hereunder:

Name

ELLERTON DRIVE

Locality

Queanbeyan East, Greenleigh, Karabar

Description

Ellerton Drive extends from the intersection of Bungendore Road and Yass Road and continues through to the intersection of Edwin Land Parkway and Cooma Street.

Peter Tegart, Chief Executive Officer, Queanbeyan-Palerang Regional Council, 10 Majara Street, BUNGENDORE NSW 2621

Reference number:(n2020-792)

SHELLHARBOUR CITY COUNCIL

ROADS ACT 1993

Notification of Road Closure

Notice is hereby given, under the provisions of the *Roads Act 1993*, that the road as set out in the Schedule below is closed and the lands comprised therein cease to be a public road and the rights of passage and access that previously existed in relation to the road are extinguished. Upon closing, the title to the land comprising the former public road will vest in Shellharbour City Council and is classified as operational land for the purposes of the *Local Government Act 1993*.

Dated 13 March 2020

Carey McIntyre General Manager Shellharbour City Council

Schedule

The road reserve separating Lots 93 and 94 DP 218456 and Lots 117 and 118 DP 218456 between Girraween Avenue and Beaton Street Warilla now defined as Lots 1 and 2 DP 1261244.

Reference number:(n2020-793)

TENTERFIELD SHIRE COUNCIL

Local Government Act 1993, Section 713

Sale of Land for Overdue Rates

Notice is hereby given to the owner/s of the properties listed hereunder that Tenterfield Shire Council has resolved on 18 December 2019, in accordance of Section 713 of the *Local Government Act 1993*, to sell the land described hereunder and on which the amount of rates stated in each case as at 14 January 2020 is due:

Owners or persons having an interest in the land (a)	Description of the Land (b)	Amount of rates (including extra charges) overdue for more than five (5) years (c) \$	Amount of rates (including extra charges) due and in arrears (d) \$	TOTAL AMOUNT OUTSTANDING (e) \$
*Peter Graham Smith – Mortgage to Perpetual Corporate Trust Ltd	Lot 2 DP 611507 – 177 Killarney Road, Acacia Creek, NSW 2476 Lot 2 DP778489 – 177 Killarney Road, Acacia Creek, NSW 2476	786.24	16,498.78	17,285.02
*David Richard Best – Mortgage to Bendigo & Adelaide Bank Ltd	Lot 8-10 Section 8 DP 758540 – 58 Duke Street, Jennings, NSW 2373	2,802.65	14,476.15	17,278.80
*Kerry Anne Brown	Lot 5 Section 16 DP 7688 – 22 Boomi Street, Urbenville, NSW 2475	1,703.59	22,962.55	24,666.14
Joanne Maree Spence – Caveat by Circuit Finance Australia Ltd	Lot 3 DP 264584 – 524 Plains Station Road, Tabulam, NSW 2469	2,920.93	8,967.06	11,887.99
Arthur Sidney Sorrenti	Lot 18 & Lot 19 DP 774325 – Chauvel Road, Tabulam NSW 2469	1,902.20	10,202.12	12,104.32
Oliver Holmes Woodward	Lot 15 Section 44 DP 758359 – Allison Street, Drake, NSW 2469	6,237.55	7,570.07	13,807.62
*Damian Cudmore, Mortgage to Summerland Credit Union Ltd, Writ by Credit Corp Services Pty Ltd	Lot 1, DP 799912 – 64 Manners Street, Tenterfield, NSW 2372	3,474.23	22,863.53	26,337.76
*Allan Thomas Crotty, Mortgage to Robert Fletcher	Lots 1-6 DP 781996 – 30 Railway Avenue, Tenterfield, NSW 2372	3,827.81	33,758.68	37,586.49

Owners or persons having an interest in the land (a)	Description of the Land (b)	Amount of rates (including extra charges) overdue for more than five (5) years (c) \$	Amount of rates (including extra charges) due and in arrears (d) \$	TOTAL AMOUNT OUTSTANDING (e) \$
Allan Thomas Crotty, Mortgage to Commonwealth Bank of Australia	Lot 2 DP 597093 – 138 Miles Street, Tenterfield, NSW 2372	3,169.03	23,723.31	26,892.34
Athol John Hickey & Louise Jeanette Hickey	Lot 13 Section 1 DP 758252 – Pyes Creek Road, Bolivia, NSW 2372	3,505.75	6,909.51	10,415.26
Reginald James Murphy	Lot 2 DP 113261 – Clarence Way, Urbenville, NSW 2475	517.05	5,220.35	5,737.39
George Brown	Lot 10 DP 1128520 – Bruxner Highway, Drake, NSW 246	2,892.43	5,952.85	8,845.28
Alfred John Lynn, Mortgage to Westpac Bank Corporation, Caveat to Lismore Management Pty Ltd	Lot 11, DP 1172249 – Killarney Rd, Legume NSW 2476	612.80	4,331.69	4,944.49
John Robert Polglase	Lots 1-3 DP 795374 – Simpson Street, Drake, NSW 2469	509.69	6,590.32	7,100.01
Clarence Leonard Easterbrook	Lot 4 Section 40 DP 758359 – Bruxner Highway, Drake, NSW 2496	2,398.40	6,666.62	9,065.02
John Gabor Lanczy	Lot 190 DP 753323 – Torrington Road, Stannum, NSW 2371	288.88	5,180.41	5,469.29
George Edward Ryan	Lot 165 DP 1054742 – New England Highway, Bolivia, NSW 2372	2,892.43	5,985.47	8,877.90

In default of payment to the Council of the amount stated above, and any other rates (including extra charges) becoming due and payable after the 14 January 2020, before the time fixed for the sale, the said land will be offered for sale by public auction to be held at 10.00 am on Friday the 26 June 2020 at The Sir Henry Parkes Memorial School of Arts located at: 201-205 Rouse Street Tenterfield NSW 2372. Auctioneer: Alford & Duff, First National Real Estate of 277 Rouse St, Tenterfield NSW 2372

• Occupancy of dwellings unknown. Vacant possession is the responsibility of the purchaser.

Reference number:(n2020-794)