

# Government Gazette

of the State of

New South Wales

Number 112-Crown Land Friday, 18 March 2022

The New South Wales Government Gazette is the permanent public record of official NSW Government notices. It also contains local council, non-government and other notices.

Each notice in the Government Gazette has a unique reference number that appears in parentheses at the end of the notice and can be used as a reference for that notice (for example, (n2019-14)).

The Gazette is compiled by the Parliamentary Counsel's Office and published on the NSW legislation website (www.legislation.nsw.gov.au) under the authority of the NSW Government. The website contains a permanent archive of past Gazettes.

To submit a notice for gazettal, see the Gazette page.

**By Authority**Government Printer

ISSN 2201-7534

#### REVOCATION OF RESERVATION OF CROWN LAND

In pursuance of Section 61A of the *Commons Management Act 1989*, the setting aside of Crown land as a common as specified in Column 1 of the Schedule hereunder, is hereby revoked to the extent specified opposite thereto in Column 2 of the Schedule.

The Hon. Kevin John Anderson, M.P. Minister for Lands and Water

# **SCHEDULE**

## **COLUMN 1**

Reserve No: ----

Purpose: Temporary Common Notified: 11 March 1873 Locality: Balranald Parish: Balranald County: Caira Reserve File No: ----

# **COLUMN 2**

That part within Lot 5 DP1274249 for an area of 0.6635 ha That part within Lot 6 DP1274249

for an area of 2.187 ha

That part within Lot 7 DP1274249

for an area of 4.09 ha

That part within Lot 8 DP1274249

for an area of 1.963 ha

That part within Lot 9 DP1274249

for an area of 0.4079 ha

That part within Lot 10 DP1274249

for an area of 0.004399 ha

That part within Lot 11 DP1274249

for an area of 0.1358 ha

That part within Lot 12 DP1274249

for an area of 0.1738 ha

That part within Lot 13 DP1274249

for an area of 1.13 ha

That part within Lot 15 DP1274249

for an area of 3.543 ha

That part within Lot 16 DP1274249

for an area of 0.1954 ha

That part within Lot 17 DP1274249

for an area of 2.742 ha

Reserve No: 55713 That part within Lot 33 DP1274249 For an area of 0.4015 ha

Notified: 13 October 1922 Locality: Brewarrina Parish: Brewarrina County: Clyde

Reserve File No: WL92R0001

Note: The land specified in Column 2 is being used as public road known as Moa Street (part), Ivanhoe Road (part), and McCabe Street (part), Balranald and Charlton Rd (part), Brewarrina.

# WITHDRAWAL OF LANDS FROM WESTERN LANDS LEASES

IT is hereby notified that in pursuance of Clause 52(2) in Schedule 3 of the *Crown Land Management Act 2016*, the land particularised in Column 1 has been withdrawn from the Western Lands Leases identified in Column 2 for the purpose of being dedicated as public road.

The Hon. Kevin John Anderson, M.P. Minister for Lands and Water

Description

Parishes – Varies Counties – Varies Land District – Varies LGAs – Carrathool; Brewarrina; Hay

Column 1	Column 2	Column 3	Column 4	Column 5
Land Withdrawn from Western Lands Lease (Lot/DP)	Western Lands Lease affected by Withdrawal	Folio ID affected by Withdrawal	Area Withdrawn from Lease (ha)	Area of Lease following Withdrawal (ha)
34/1274249	2760	6547/769351*; 4067/766542	0.8291	3636.1709
36/1274249	2760	6547/769351*; 4067/766542	17.74	3618.4309
38/1274249	2760	6547/769351*; 4067/766542	1.313	3617
27/1274249	3520	5181/769187*; 1403/763088	5.173	3049
22/1274249	3629	6017/763149	30.06	839.74
24/1274249	3629	6017/763149	0.5075	839.2
29/1274249	13643	5143/769417	2.153	690.9

Note: \* Folio directly affected by land specified in Column 1.

IT is hereby notified that in pursuance of Section 12 of the *Roads Act 1993*, the crown land particularised below is, from the date of publication of this notice, dedicated as public road. The public road hereby dedicated is declared not to be crown road within the meaning of the *Roads Act 1993*. Consequently, pursuant to Sections 7(4), 7(5), and 145(3) of the *Roads Act 1993*, these public roads are vested to **The State of New South Wales** as the appropriate roads authority.

The Hon. Kevin John Anderson, M.P.

Minister for Lands and Water

————

Description

Parish – Hermitage County – Tongowoko Land District – Willyama LGA – Unincorporated Area

Lot/DP	
1/1274249	
2/1274249	
3/1274249	
4/1274249	

Note: Affected parts of Crown Reserve 11335 is hereby revoked by this dedication.

IT is hereby notified that in pursuance of Section 12 of the *Roads Act 1993*, the crown land particularised below is, from the date of publication of this notice, dedicated as public road. The public road hereby dedicated is declared not to be crown road within the meaning of the *Roads Act 1993*. Consequently, pursuant to Sections 7(4), 7(5), and 145(3) of the *Roads Act 1993*, these public roads are vested to **Balranald Shire Council** as the appropriate roads authority.

The Hon. Kevin John Anderson, M.P.

Minister for Lands and Water

————

Description

Parish – Balranald County – Caira Land District – Balranald LGA – Balranald

Lot/DP	Lot/DP	Lot/DP	Lot/DP
5/1274249	9/1274249	13/1274249	17/1274249
6/1274249	10/1274249	14/1274249	
7/1274249	11/1274249	15/1274249	
8/1274249	12/1274249	16/1274249	

Note: Affected parts of Crown Reserve 45873 is hereby revoked by this dedication.

Affected parts of the Crown Reserve for Balranald Temporary Common was revoked in this Gazette dated 18 March 2022.

IT is hereby notified that in pursuance of Section 12 of the *Roads Act 1993*, the crown land particularised below is, from the date of publication of this notice, dedicated as public road. The public road hereby dedicated is declared not to be crown road within the meaning of the *Roads Act 1993*. Consequently, pursuant to Sections 7(4), 7(5), and 145(3) of the *Roads Act 1993*, these public roads are vested to **Wentworth Shire Council** as the appropriate roads authority.

The Hon. Kevin John Anderson, M.P.
Minister for Lands and Water
\_\_\_\_\_

Description

Parish – Mourquong County – Wentworth Land District – Coomealla LGA – Wentworth

**Lot/DP** 18/1274249

Note: Affected parts of Crown Reserve 1031488 was previously revoked in Gazette dated 11 February 2022 Reference [n2022-0174].

File No.: 08/2056

#### DEDICATION OF CROWN LAND AS PUBLIC ROAD

IT is hereby notified that in pursuance of Section 12 of the *Roads Act 1993*, the crown land particularised below is, from the date of publication of this notice, dedicated as public road. The public road hereby dedicated is declared not to be crown road within the meaning of the *Roads Act 1993*. Consequently, pursuant to Sections 7(4), 7(5), and 145(3) of the *Roads Act 1993*, these public roads are vested to **Carrathool Shire Council** as the appropriate roads authority.

The Hon. Kevin John Anderson, M.P. Minister for Lands and Water

Description

Parish – Uranaway County – Blaxland Land District – Hillston North LGA – Carrathool

Lot/DP
34/1274249
35/1274249
36/1274249
37/1274249
38/1274249

IT is hereby notified that in pursuance of Section 12 of the *Roads Act 1993*, the crown land particularised below is, from the date of publication of this notice, dedicated as public road. The public road hereby dedicated is declared not to be crown road within the meaning of the *Roads Act 1993*. Consequently, pursuant to Sections 7(4), 7(5), and 145(3) of the *Roads Act 1993*, these public roads are vested to **Brewarrina Shire Council** as the appropriate roads authority.

The Hon. Kevin John Anderson, M.P.

Minister for Lands and Water

————

Description

Parish – Varies County – Varies Land District – Varies LGA – Brewarrina

Lot/DP	Lot/DP
19/1274249	30/1274249
27/1274249	32/1274249
28/1274249	33/1274249
29/1274249	

Note: Affected parts of Crown Reserves 41888, 68003, 68096, and 88136 are hereby revoked by this dedication.

Affected parts of Crown Reserve 55713 was revoked in this Gazette dated 18 March 2022.

IT is hereby notified that in pursuance of Section 12 of the *Roads Act 1993*, the crown land particularised below is, from the date of publication of this notice, dedicated as public road. The public road hereby dedicated is declared not to be crown road within the meaning of the *Roads Act 1993*. Consequently, pursuant to Sections 7(4), 7(5), and 145(3) of the *Roads Act 1993*, these public roads are vested to **Bourke Shire Council** as the appropriate roads authority.

The Hon. Kevin John Anderson, M.P. Minister for Lands and Water

Description

Parish – Varies County – Varies Land District – Bourke LGA – Bourke

Lot/DP	
20/1274249	
21/1274249	
26/1274249	

Note: Affected parts of Crown Reserve 7401 is hereby revoked by this dedication.

File No.: 08/2056

# **DEDICATION OF CROWN LAND AS PUBLIC ROAD**

IT is hereby notified that in pursuance of Section 12 of the *Roads Act 1993*, the crown land particularised below is, from the date of publication of this notice, dedicated as public road. The public road hereby dedicated is declared not to be crown road within the meaning of the *Roads Act 1993*. Consequently, pursuant to Sections 7(4), 7(5), and 145(3) of the *Roads Act 1993*, these public roads are vested to **Hay Shire Council** as the appropriate roads authority.

The Hon. Kevin John Anderson, M.P. Minister for Lands and Water

Description

Parish – Thononga County – Franklin Land District – Hay North LGA – Hay

Lot/DP
22/1274249
23/1274249
24/1274249

Note: Affected parts of Crown Reserve 5364 is hereby revoked by this dedication.

### **ROADS ACT 1993**

### **ORDER**

### Transfer of Crown Road to a Council

In pursuance of the provisions of Section 152I of the *Roads Act 1993*, the Crown Road specified in Schedule 1 is transferred to the roads authority specified in Schedule 2 hereunder as from the date of publication of this notice and as from that date the road specified in Schedule 1 ceases to be a Crown road.

The Hon. Kevin John Anderson, MP Minister for Lands and Water

# SCHEDULE 1

Parish: Wayo
County: Argyle
Land District: Goulburn

LGA: Goulburn Mulwaree Council

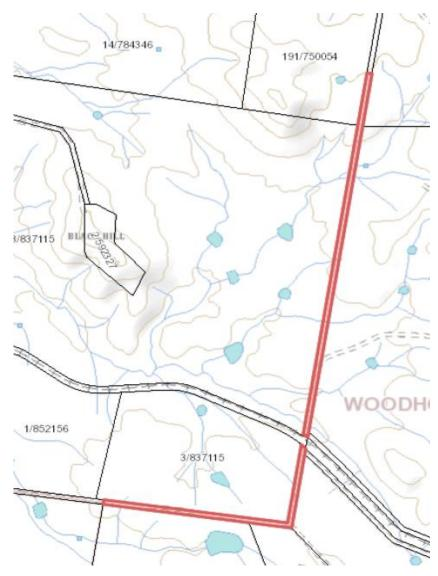
DESCRIPTION: Part of road known as Graywood Siding Road at Woodhouselee as

shown by red edge on diagram below.

### SCHEDULE 2

Roads Authority: Goulburn Mulwaree Council

Lands Reference: 22/00898#01



### **ROADS ACT 1993**

#### **ORDER**

### Transfer of Crown Road to a Council

In pursuance of the provisions of Section 152I of the *Roads Act 1993*, the Crown Road specified in Schedule 1 is transferred to the roads authority specified in Schedule 2 hereunder as from the date of publication of this notice and as from that date the road specified in Schedule 1 ceases to be a Crown road.

The Hon. Kevin John Anderson, MP Minister for Lands and Water

#### SCHEDULE 1

Parish: Wayo
County: Argyle
Land District: Goulburn

LGA: Upper Lachlan Shire Council

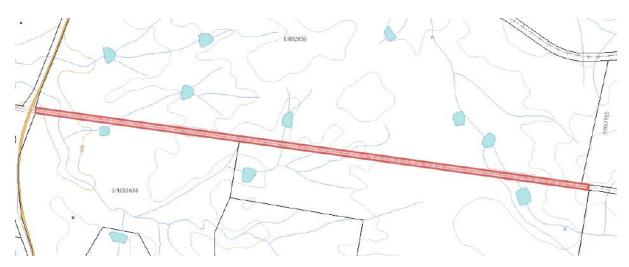
DESCRIPTION: Part road known as Graywood Siding Road at Woodhouselee as

shown by red edge on diagram below.

### **SCHEDULE 2**

Roads Authority: Upper Lachlan Shire Council

Council Reference: F16/275 Lands Reference: 22/00511#01



IT is hereby notified that in pursuance of Section 12 of the *Roads Act 1993*, the crown land particularised below is, from the date of publication of this notice, dedicated as public road. The public road hereby dedicated is declared not to be crown road within the meaning of the *Roads Act 1993*. Consequently, pursuant to Sections 7(4), 7(5), and 145(3) of the *Roads Act 1993*, these public roads are vested to **Cobar Shire Council** as the appropriate roads authority.

The Hon. Kevin John Anderson, M.P.

Minister for Lands and Water

————

Description

Parishes – Varies Counties – Blaxland Land District – Hillston North LGA – Cobar

Lot/DP
2/1201119
59/1201119

Note: Affected parts of Crown reserves 2361 and 84973 were revoked in Gazette dated 11 February 2022 Reference [n2022-0174].

Other parts of DP1201119 were dedicated as public road in Gazette dated 13 September 2019 Folio 3791.

File No.: 13/13852

# ${\it CROWN LAND MANAGEMENT\ ACT\ 2016} \\ {\it NOTICE-CROWN\ LAND\ TO\ BE\ USED\ OR\ OCCUPIED\ FOR\ OTHER\ PURPOSE\ UNDER\ S\ 2.18(2)(b)}$

Pursuant to section 2.18(2)(b) of the Crown Land Management Act 2016, the Crown land specified in Column 2 of the following Schedule is proposed to be used or occupied under a relevant interest granted for the purpose(s) specified in Column 1 of the following Schedule.

The Hon. Kevin Anderson MP Minister for Lands and Water

Column 1

Business Purposes (relevant interest - Licence 632186)

Schedule

Column 2

Reserve No. 79276

Public Purpose: Future Public Requirements

Notified: 8-Feb-1957

File Reference: R79276/PURP001/001

Column 1

Pump Site (relevant interest - Licence 619132) Pipeline (relevant interest - Licence 619132) Schedule

Column 2

Reserve No. 56146 Public Purpose: Generally

Notified: 11-May-1923

File Reference: R56146/PURP425/001

Column 1

Pump Site (relevant interest - Licence 619132) Pipeline (relevant interest - Licence 619132) Schedule

Column 2 Reserve No. 1011268

Public Purpose: Future Public Requirements

Notified: 3-Feb-2006

File Reference: R1011268/PURP435/001

Column 1

Pump Site (relevant interest - Licence 619132) Pipeline (relevant interest - Licence 619132) Schedule

Column 2 Reserve No. 1631

Public Purpose: Access To Water, Extension

Notified: 1-Dec-1879

File Reference: R1631 (1002567)/PURP001/001

Column 1

Pipeline (relevant interest - Licence 630413)

Schedule Column 2

Reserve No. 56146

Public Purpose: Generally Notified: 11-May-1923

File Reference: R56146/PURP426/001

Column 1

Pipeline (relevant interest - Licence 630413)

Schedule

Column 2

Reserve No. 1011268

Public Purpose: Future Public Requirements

Notified: 3-Feb-2006

File Reference: R1011268/PURP436/001

Column 1

Pipeline (relevant interest - Licence 630413)

Schedule Column 2

Reserve No. 1011949

Public Purpose: Access And Public Requirements, Rural Services, Tourism Purposes And Environmental And Heritage Conservation

Notified: 25-Aug-2006

File Reference: R1011949/PURP006/001

# $CROWN \ LAND \ MANAGEMENT \ ACT \ 2016$ NOTICE - CROWN LAND TO BE USED OR OCCUPIED FOR OTHER PURPOSE UNDER S 2.18(2)(b)

Pursuant to section 2.18(2)(b) of the Crown Land Management Act 2016, the Crown land specified in Column 2 of the following Schedule is proposed to be used or occupied under a relevant interest granted for the purpose(s) specified in Column 1 of the following Schedule.

The Hon. Kevin Anderson MP Minister for Lands and Water

Column 1

Piles (relevant interest - Licence 628699) Pontoon (relevant interest - Licence 628699) Ramp (relevant interest - Licence 628699) Reclamation (relevant interest - Licence 628699) Schedule

Column 2

Reserve No. 56146 Public Purpose: Generally Notified: 11-May-1923

File Reference: R56146/PURP427/001

### **CROWN LAND MANAGEMENT ACT 2016** NOTICE - CROWN LAND TO BE USED OR OCCUPIED FOR OTHER PURPOSE UNDER S 2.18(2)(b)

Pursuant to section 2.18(2)(b) of the Crown Land Management Act 2016, the Crown land specified in Column 2 of the following Schedule is proposed to be used or occupied under a relevant interest granted for the purpose(s) specified in Column 1 of the following Schedule.

The Hon. Kevin Anderson MP Minister for Lands and Water

# Column 1

Communication Facilities (relevant interest - Licence 633460) Access (relevant interest - Licence 633460)

#### Schedule

#### Column 2

Reserve No. 755904

Public Purpose: Future Public Requirements

Notified: 29-Jun-2007

File Reference: R755904/PURP001/001

### Column 1

Communication Facilities (relevant interest - Licence 633467) Access (relevant interest - Licence 633467)

#### Schedule

Column 2

Reserve No. 750912

Public Purpose: Future Public Requirements

Notified: 29-Jun-2007

File Reference: R750912/PURP001/001

#### Column 1

Communication Facilities (relevant interest - Licence 633567) Access (relevant interest - Licence 633567)

#### Schedule

#### Column 2

Reserve No. 753196

Public Purpose: Future Public Requirements

Notified: 29-Jun-2007

File Reference: R753196/PURP001/001

#### Column 1

Communication Facilities (relevant interest - Licence 633608) Access (relevant interest - Licence 633608)

#### Schedule

Column 2

Reserve No. 90024

Public Purpose: Trigonometrical Purposes

Notified: 29-Oct-1971

File Reference: R90024/PURP006/001

#### Column 1

Communication Facilities (relevant interest - Licence 633609) Access (relevant interest - Licence 633609)

# Schedule

#### Column 2

Reserve No. 23905

Public Purpose: Trigonometrical Purposes

Notified: 1-Apr-1896

File Reference: R23905/PURP004/001

### Schedule

Communication Facilities (relevant interest - Licence 633610) Access (relevant interest - Licence 633610)

# Column 2

Reserve No. 26232

Public Purpose: Trigonometrical Purposes

Notified: 24-Jul-1897

File Reference: R26232/PURP006/001

## Communication Facilities (relevant interest - Licence 633610) Access (relevant interest - Licence 633610)

#### Schedule

# Column 2

Reserve No. 87330

Public Purpose: Public Recreation

Notified: 15-Aug-1969

File Reference: R87330/PURP006/001

#### Schedule

#### Column 1

Communication Facilities (relevant interest - Licence 633611) Access (relevant interest - Licence 633611)

# Column 2

Reserve No. 84154

Public Purpose: Public Recreation

Notified: 25-Jan-1963

File Reference: R84154/PURP006/001

#### Column 1

Communication Facilities (relevant interest - Licence 633612) Access (relevant interest - Licence 633612)

#### Schedule

Column 2

Reserve No. 47990

Public Purpose: Trigonometrical Purposes

Notified: 31-Jul-1912

File Reference: R47990/PURP004/001

#### Column 1

Communication Facilities (relevant interest - Licence 633613) Access (relevant interest - Licence 633613)

#### Schedule

Column 2

Reserve No. 52017

Public Purpose: Public Recreation

Notified: 9-Mar-1917

File Reference: R52017/PURP003/001

### Column 1

Communication Facilities (relevant interest - Licence 633614) Access (relevant interest - Licence 633614)

### Schedule

Column 2 Reserve No. 25655

Public Purpose: Trigonometrical Purposes

Notified: 20-Mar-1897

File Reference: R25655/PURP003/001

# Column 1

Communication Facilities (relevant interest - Licence 633614) Access (relevant interest - Licence 633614)

#### Schedule

Column 2

Reserve No. 751419

Public Purpose: Future Public Requirements

Notified: 29-Jun-2007

File Reference: R751419/PURP002/001

# $CROWN \ LAND \ MANAGEMENT \ ACT \ 2016$ NOTICE - CROWN LAND TO BE USED OR OCCUPIED FOR OTHER PURPOSE UNDER S 2.18(2)(b)

Pursuant to section 2.18(2)(b) of the Crown Land Management Act 2016, the Crown land specified in Column 2 of the following Schedule is proposed to be used or occupied under a relevant interest granted for the purpose(s) specified in Column 1 of the following Schedule.

The Hon. Kevin Anderson MP Minister for Lands and Water

Column 1

Piles (relevant interest - Licence 628699) Pontoon (relevant interest - Licence 628699) Ramp (relevant interest - Licence 628699) Reclamation (relevant interest - Licence 628699) Schedule

Column 2

Reserve No. 1011268 Public Purpose: Future Public Requirements Notified: 3-Feb-2006

File Reference: R1011268/PURP437/001

# CROWN LAND MANAGEMENT ACT 2016 APPOINTMENT OF STATUTORY LAND MANAGER BOARD MEMBERS

Pursuant to clause 4(1) of Schedule 5 to the *Crown Land Management Act 2016*, the persons specified in Column 1 of the Schedule hereunder are appointed, for the terms of office specified in that Column, as board members for the statutory land manager specified opposite in Column 2, which has been appointed as Crown land manager of the land referred to in Column 3 of the Schedule. It is a condition of the appointment that the board member must comply with the Department of Planning and Environment - Crown Lands *Crown reserve code of conduct: For non-council Crown land managers and commons trusts* (as may be amended or replaced from time to time).

The Hon. Kevin Anderson MP Minister for Lands and Water

	Schedule	-
Column 1	Column 2	Column 3
The person for the time being holding the office of Councillor, Wentworth Shire Council (ex-officio member)	Bottle Bend Reserve Land Manager	Reserve No. 1028348 Purpose: Nature Conservation Notified: 2-Jul-2010
For a term commencing the date of this notice and expiring 10-Mar-2027		File Reference: SLM/APP502/001

# CROWN LAND MANAGEMENT ACT 2016 APPOINTMENT OF STATUTORY LAND MANAGER BOARD MEMBERS

Pursuant to clause 4(1) of Schedule 5 to the *Crown Land Management Act 2016*, the persons specified in Column 1 of the Schedule hereunder are appointed, for the terms of office specified in that Column, as board members for the statutory land manager specified opposite in Column 2, which has been appointed as Crown land manager of the land referred to in Column 3 of the Schedule. It is a condition of the appointment that the board member must comply with the Department of Planning and Environment - Crown Lands *Crown reserve code of conduct: For non-council Crown land managers and commons trusts* (as may be amended or replaced from time to time).

The Hon. Kevin Anderson MP Minister for Lands and Water

	Schedule	
Column 1	Column 2	Column 3
Mrs Janice Margaret Fletcher	Old Piggabeen School (R1002621)	Reserve No. 1002621
Mrs Marlene Anne Protheroe	Reserve Land Manager	Purpose: Community Purposes Environmental Protection
Mr Richard Jobson		Notified: 23-Apr-1999
Mr Norman Leslie Hunt		File Reference: SLM/APP459/001
Mrs Susan Lea Gallagher		
For a term commencing date of this notice and expiring 17-Mar-2027		

#### **ALTERATION OF PURPOSE/CONDITIONS OF A WESTERN LANDS LEASE**

It is hereby notified that in pursuance of the provisions of Section 7.3 of the Crown Land Management Act 2016, the purpose and conditions of the undermentioned Western Lands Lease have been altered as shown.

The Hon. Kevin John Anderson, M.P. Minister for Lands and Water

Administrative District – Bourke Shire – Brewarrina, County – Narran

The purpose of Western Lands Lease 69, being the land contained within Folio Identifier 5881/768773 has been altered from "Pastoral Purposes" to "Grazing & Conservation" effective from 17 March 2022.

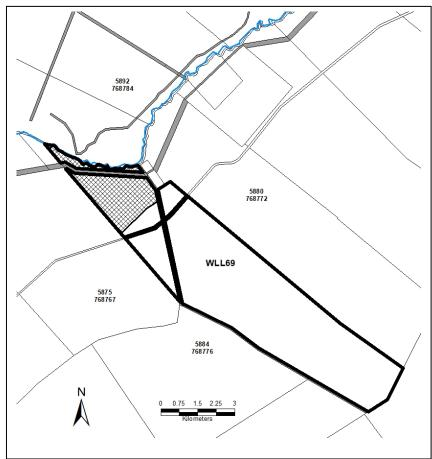
As a consequence of the alteration of purpose/conditions rent will be assessed annually in line with the Crown Land Management Act 2016 and Regulations.

The conditions have been altered by the inclusion of the special conditions following.

### SPECIAL CONDITIONS ATTACHED TO WESTERN LANDS LEASE 69

- 1. The Leaseholders undertake the Biodiversity Stewardship Agreement (the Agreement) at the sole risk of the Leaseholders.
- 2. The Leaseholders release to the full extent permitted by law the Minister, the Crown in right of New South Wales and their respective officers, agents, servants, contractors and employees and anyone claiming through or under them from all suits, actions, demands, claims or damages of every kind arising out of or in connection with the Agreement, except to the extent directly and solely caused by an act or omission of the Minister, the Crown in the right of New South Wales or their respective officers, agents, servants, contractors or employees.
- 3. The Leaseholders indemnify and keep indemnified the Minister and the Crown in right of New South Wales and their respective officers, agents, servants, contractors and employees from and against all liability, claim, action, loss, damage, costs or expense (including reasonable legal costs and expenses) which may be suffered or incurred by any of those indemnified arising out of or in connection with:
  - (a) the Agreement:
  - (b) the carrying out of the Agreement by the Leaseholders;
  - (c) any requirement for relinquishment of rights in relation the Agreement;
  - (d) any declaration that the Land is subject to a Biodiversity Stewardship Agreement;
  - (e) any penalty or fine incurred by those indemnified arising out of or in connection with the Agreement,
  - except to the extent directly and solely caused by an act or omission of the Minister, the Crown in the right of New South Wales or their respective officers, agents, servants, contractors or employees.
- 4. The Leaseholders agree to indemnify those indemnified under these clauses despite that any such liability, claim, action, loss, damage or expense resulted from any act or thing that the Leaseholders may be authorised or obliged to do under the Agreement.
- 5. The Leaseholders further agree that the obligation of the Leaseholders under these clauses will continue after the expiration or other determination of the Agreement in respect of any act, deed, matter or thing happening before such expiration or determination.

- 6. If for any reason the Leases are forfeited or surrendered under the *Crown Land Management Act 2016* then the Leaseholder must, within 90 days of the date of such forfeiture or surrender:
  - (a) comply with any requirement under the *Biodiversity Conservation Act 2016* to relinquish any rights issued in relation to the Agreement;
  - (b) pay any penalty under the *Biodiversity Conservation Act 2016* for failure to comply with any requirements under the *Biodiversity Conservation Act 2016*;
  - (c) do all acts and things which are necessary to have the Agreement terminated in accordance with the provisions of the *Biodiversity Conservation Act 2016*, including relinquishment of rights issued in relation to the Agreement and declaration of termination of any obligation in relation to the Agreement on the Land. This may include (but is not limited to):
    - provision of consent to the termination of the Agreement;
    - preparation and submission of a request to the Minister for Environment and Energy for the termination of the Agreement in accordance with Section 5.10(7) of the *Biodiversity Conservation Act 2016*, including preparing the form and paying the application fee;
    - provision of offset requirements if the Agreement is terminated under Section 5.10(3) and Section 5.10(4) of the *Biodiversity Conservation Act 2016*; and
    - payment of any penalty in order to satisfy all conditions under the *Biodiversity Conservation*Act 2016 for the termination of the Agreement in relation to the Land
- 7. The Leaseholders agree to provide the Department with the date/s of any reporting period for the Agreement.
- 8. The lease must only be used for the purpose of **Grazing & Conservation**
- 9. An area of 551.14 hectares has been set aside for Conservation and is shown cross hatched on the diagram hereunder.



File No:WLL69-1

# CROWN LAND MANAGEMENT ACT 2016 DISSOLUTION OF STATUTORY LAND MANAGER

Pursuant to clause 34(1) of Schedule 5 to the *Crown Land Management Act 2016*, the statutory land manager specified in Column 1 of the Schedule hereunder is dissolved by this Act.

All assets, rights and liabilities of the dissolved statutory land manager are transferred to the Minister.
The Hon. Kevin Anderson MP
Minister for Lands and Water
Schedule
Column 1
Laggan Recreation Reserve Land Manager
Laggan Recreation Reserve Land Manager

Pursuant to clause 3.3 of Part 3 to the Crown Land Management Act 2016

Correction of wording

#### **ERRATUM**

In the notice published in the NSW Government Gazette No 95 of 11 March 2022, Folio 0401, under the heading 'Appointment of Crown Land Manager', Schedule 2, Reserve No. 1039792, Reserve Purpose, the reserve purpose 'Passive Recreation, Conservation' should be 'Nature Conservation, Passive Recreation'. This notice corrects that error.

The gazettal date remains 11 March 2022.

The Hon. Kevin Anderson MP Minister for Lands and Water