

**Government Gazette** 

of the State of

New South Wales

Number 361–Crown Land Friday, 18 August 2023

The New South Wales Government Gazette is the permanent public record of official NSW Government notices. It also contains local council, non-government and other notices.

Each notice in the Government Gazette has a unique reference number that appears in parentheses at the end of the notice and can be used as a reference for that notice (for example, (n2019-14)).

The Gazette is compiled by the Parliamentary Counsel's Office and published on the NSW legislation website (www.legislation.nsw.gov.au) under the authority of the NSW Government. The website contains a permanent archive of past Gazettes.

To submit a notice for gazettal, see the Gazette page.

By Authority Government Printer

# CROWN LAND MANAGEMENT ACT 2016 REVOCATION OF RESERVE OF CROWN LAND

Pursuant to Section 2.11 of the *Crown Land Management Act 2016*, the reservations of Crown land specified in Column 1 of the following Schedule is revoked to the extent specified opposite in Column 2 of the Schedule.

The Hon. Stephen Kamper, M.P. Minister for Lands and Property

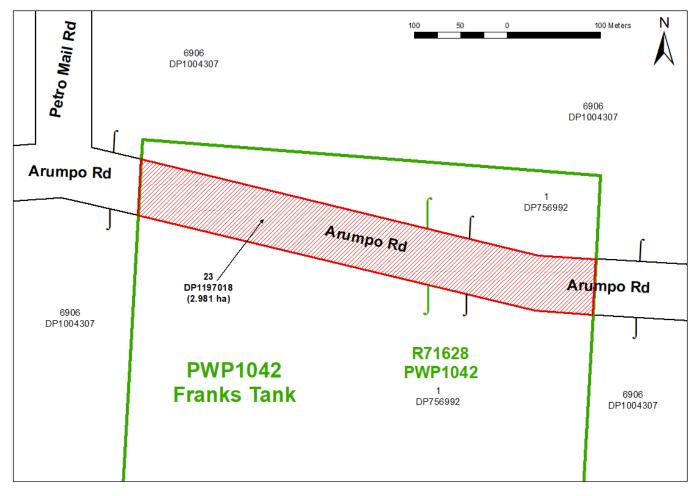
\_\_\_\_

Schedule		
Column 1	Column 2	
Land District: Wentworth	The part being	
Local Government Area: Wentworth	Part Lots: Lot 1 DP756992 being Lot 23 DP1197018 (LRN Plan 58) as shown by red hatching on the diagram below.	
Locality: Arumpo	Parish: Ulong	
Reserve No. 71628	County: Wentworth	
Public Purpose: Travelling Stock & Camping	Area: about 2.981 hectares	
Natified 21 August 1045		

Notified: 31 August 1945

File Reference: 14/00517; WL98R1150-1

Note: The land being revoked is currently being used as public road (Arumpo Rd).



# DIS-ESTABLISHMENT OF STOCK WATERING PLACE

I, Stephen Kamper, being the Minister administering the *Crown Land Management Act 2016*, do hereby order that, pursuant to section 106 of the *Local Land Services Act 2013*, the establishment of the stock watering place specified in Column 1 of the Schedule hereunder is hereby dis-established to the extent specified opposite thereto in Column 2 of the Schedule.

The Hon. Stephen Kamper, M.P. Minister for Lands and Property

# SCHEDULE

Column 1	Column 2
Stock Watering Place No. 1042	The part within Lot 23 DP1197018 as shown by red hatching on diagram below for an area of 2.981 hectares
Established: Gazette 14 March 1947; Folio 582	
Name: Franks Tank	
Locality: Arumpo	
Parish: Ulong	
County: Wentworth	

Note: The land specified in Column 2 is being used as public road known as Arumpo Rd. Stock Watering Place No. 1042 was established as Public Watering Place No. 1042.

Petro Mail Rd 100 Meters Ν 100 50 0 6906 DP1004307 6906 DP1004307 Arumpo Rd 1 DP756992 Animpo Rd 23 Arumpo Rd DP1197018 (2.981 ha) 6906 DP1004307 R71628 **PWP1042 PWP1042** Franks Tank 1 DP756992 6906 DP1004307

14/00517

File No.

# CROWN LAND MANAGEMENT ACT 2016 REVOCATION OF RESERVE OF CROWN LAND

Pursuant to Section 2.11 of the *Crown Land Management Act 2016*, the reservations of Crown land specified in Column 1 of the following Schedule is revoked to the extent specified opposite in Column 2 of the Schedule.

The Hon. Stephen Kamper, M.P. Minister for Lands and Property

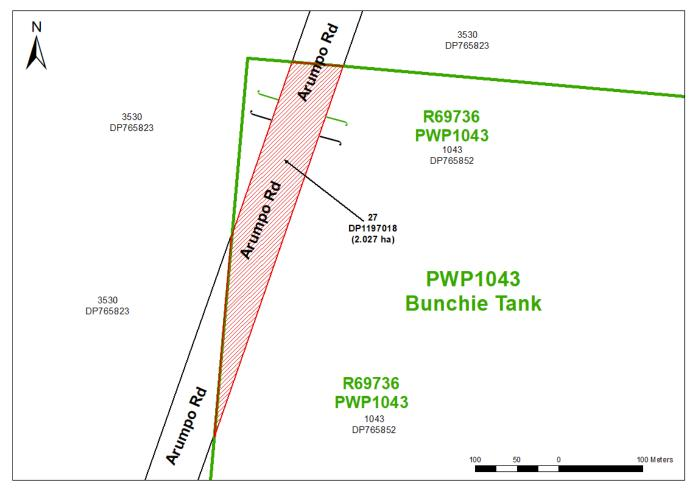
\_\_\_

Schedule		
Column 1	Column 2	
Land District: Wentworth	The part being	
Local Government Area: Wentworth	Part Lots: Lot 1043 DP765820 being Lot 27 DP1197018 (LRN Plan 58) as shown by red hatching on the diagram below.	
Locality: Arumpo	Parish: Bunchie	
Reserve No. 69736	County: Taila	
Public Purpose: Travelling Stock & Camping	Area: about 2.027 hectares	

Notified: 13 December 1940

File Reference: 14/00517; WL98R1148-1

Note: The land being revoked is currently being used as public road (Arumpo Rd).



# CROWN LAND MANAGEMENT ACT 2016 REVOCATION OF RESERVE OF CROWN LAND

Pursuant to Section 2.11 of the *Crown Land Management Act 2016*, the reservations of Crown land specified in Column 1 of the following Schedule is revoked to the extent specified opposite in Column 2 of the Schedule.

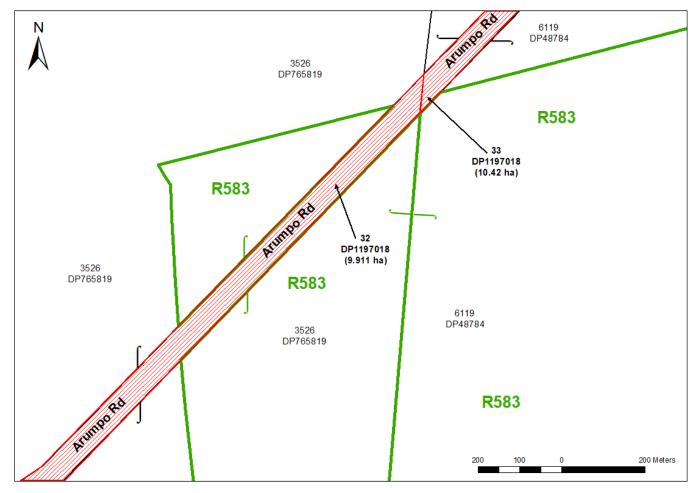
The Hon. Stephen Kamper, M.P. Minister for Lands and Property

\_\_\_

Schedule		
Column 1	Column 2	
Land District: Wentworth	The part being	
Local Government Area: Wentworth	Part Lots: Lot 3526 DP765819; Lot 6119 DP48784 being Lots 32 & 33 DP1197018 (LRN Plan 58) as shown by red hatching on the diagram below.	
Locality: Arumpo	Parish: Buraguy; Arumpo	
Reserve No. 583	County: Wentworth	
Public Purpose: Travelling Stock	Area: about 5 hectares	
Notified: 10 March 1884		

File Reference: 14/00517; WL98R0118-1

Note: The land being revoked is currently being used as public road (Arumpo Rd).



# DIS-ESTABLISHMENT OF STOCK WATERING PLACE

I, Stephen Kamper, being the Minister administering the *Crown Land Management Act 2016*, do hereby order that, pursuant to section 106 of the *Local Land Services Act 2013*, the establishment of the stock watering place specified in Column 1 of the Schedule hereunder is hereby dis-established to the extent specified opposite thereto in Column 2 of the Schedule.

The Hon. Stephen Kamper, M.P. Minister for Lands and Property

# SCHEDULE

Column 1	l		Column 2
Stock Wa	atering Place No	o. 1043	The part within Lot 27 DP1197018 as shown by red hatching on diagram below for an area of 2.027 hectares
Establish	ed: Gazette 14	March 1941; Folio 1022	
Name: B	unchie Tank		
Locality:	Arumpo		
Parish: B	unchie		
County: -	Taila		
Note:		_	ised as public road known as Arumpo Rd. Iblished as Public Watering Place No. 1043.
File No.	14/00517		
Ň		Arrithmoo Rd	3530 DP765823
	3530 DP765823	The second secon	R69736 PWP1043 <sup>1043</sup> DP765852
	3530	DP1	27 197018 27 ha) PWP1043 Bunchie Tank

Arumpo Rd

R69736 PWP1043 1043 DP765852

100 Meters

# DEDICATION OF CROWN LAND AS PUBLIC ROAD

IT is hereby notified that in pursuance of Section 12 of the *Roads Act 1993*, the crown land particularised below is, from the date of publication of this notice, dedicated as public road. The public road hereby dedicated is declared not to be crown road within the meaning of the *Roads Act 1993*. Consequently, pursuant to Sections 7(4), 7(5), and 145(3) of the *Roads Act 1993*, these public roads are vested to **Wentworth Shire Council** as the appropriate roads authority.

The Hon. Stephen Kamper, M.P. Minister for Lands and Property

-----

Description

Parishes – Ulong; Bunchie; Buraguy; Arumpo Counties – Wentworth; Taila Land District – Wentworth LGA – Wentworth

Lot/DP
23/1197018
27/1197018
32/1197018
33/1197018

Note: Affected parts of Crown Reserve 381 are hereby revoked by this dedication.

Affected parts of Crown Reserves 583, 69736, and 71628 were revoked in this Gazette.

Affected parts of Stock Watering Points 1042 and 1043 were dis-established in this Gazette.

Other parts of DP1197018 were dedicated as public road in Gazette dated 2 March 2018 Folio 850.

File No.: 14/00517

# **ROADS ACT 1993**

# DEDICATION OF CROWN LAND AS PUBLIC ROAD

Pursuant to Section 12 of the Roads Act 1993, the Crown land described hereunder is, from the date of publication of this notice, dedicated as public road. The public road hereby dedicated is declared to be a Crown road within the meaning of the Roads Act 1993.

The Hon. Stephen Kamper, MP Minister for Lands and Property

# Description

The bed of Gap Creek shown by yellow highlighted area in the diagram below abutting Pointers Road extending and terminating at the middle thread of the stream.

Locality - Martinsville Parish – Dora County – Northumberland Land District – Newcastle Local Government Area – Lake Macquarie

Note: The affected part of the bed of Gap Creek being Reserve 56146 from Sale or Lease Generally, notified 11 May 1923 (Folio 2253) is hereby revoked (as per the description) and shown by the yellow highlighted areas in the diagram below.

File reference 21/01091#01



## MAITLAND OFFICE 516 High Street MAITLAND NSW 2320 PO Box 2215 DANGAR NSW 2309 Phone: 1300 886 235

# **ROADS ACT 1993**

## ORDER

## Transfer of a Crown road to a Council

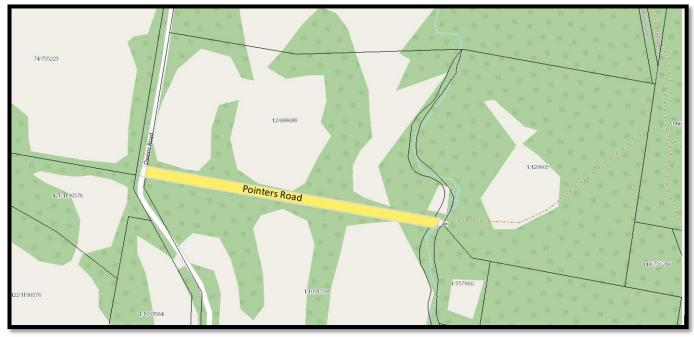
In pursuance of the provisions of Section 152I, Roads Act 1993, the Crown road specified in Schedule 1 is transferred to the Roads Authority specified in Schedule 2, hereunder, as from the date of publication of this notice and as from that date, the road specified in Schedule 1 ceases to be a Crown road.

The Hon. Stephen Kamper, MP Minister for Lands and Property

# **SCHEDULE 1**

Parish – Dora County – Northumberland Land District – Newcastle Local Government Area – Lake Macquarie

Crown public road at Martinsville being Pointers Road, as highlighted in the diagram below comprising an area of approximately 11,764 m2 commencing at the intersection of Owens Road extending east and terminating at the middle thread of Gap Creek.



# SCHEDULE 2

Roads Authority: Lake Macquarie City Council Councils Reference: F2020/00959 Lands File Reference: 21/01091#02

#### CROWN LAND MANAGEMENT ACT 2016 APPOINTMENT OF STATUTORY LAND MANAGER BOARD MEMBERS

Pursuant to clause 4(1) of Schedule 5 to the *Crown Land Management Act 2016*, the persons specified in Column 1 of the Schedule hereunder are appointed, for the terms of office specified in that Column, as board members for the statutory land manager specified opposite in Column 2, which has been appointed as Crown land manager of the land referred to in Column 3 of the Schedule. It is a condition of the appointment that the board member must comply with the Department of Planning and Environment - Crown Lands *Crown reserve code of conduct: For non-council Crown land managers and commons trusts* (as may be amended or replaced from time to time).

The Hon. Stephen Kamper MP Minister for Lands and Property

Column 1 Mr Matthew Terence Drum

Mrs Kathleen Margaret Nixon

Mr Brendon Wood

For a term commencing 25-Oct-2023 and expiring 24-Oct-2028

Schedule Column 2 Balldale Recreation Reserve Land Manager

Column 3 Reserve No. 620011 Purpose: Public Recreation Notified: 21-Sep-1917

File Reference: SLM/APP789/001

## CROWN LAND MANAGEMENT ACT 2016 APPOINTMENT OF STATUTORY LAND MANAGER BOARD MEMBERS

Pursuant to clause 4(1) of Schedule 5 to the *Crown Land Management Act 2016*, the persons specified in Column 1 of the Schedule hereunder are appointed, for the terms of office specified in that Column, as board members for the statutory land manager specified opposite in Column 2, which has been appointed as Crown land manager of the land referred to in Column 3 of the Schedule. It is a condition of the appointment that the board member must comply with the Department of Planning and Environment - Crown Lands *Crown reserve code of conduct: For non-council Crown land managers and commons trusts* (as may be amended or replaced from time to time).

The Hon. Stephen Kamper MP Minister for Lands and Property

**Column 1** Helen Briscoe

Grant Anthony Vlach

Matthew Ross Anderson

Rodney Alan Brasen

For a term commencing 5-Sep-2023 and expiring 04-Sep-2028

Schedule Column 2 Harwood Public Hall Reserve Land Manager

Column 3 Reserve No. 90881 Purpose: Public Hall Notified: 26-Aug-1977

File Reference: SLM/APP781/001

## CROWN LAND MANAGEMENT ACT 2016 ADDITION TO RESERVED CROWN LAND

Pursuant to section 2.9 of the Crown Land Management Act 2016, the Crown land specified in Column 1 of the following Schedule is added to the reserved land specified opposite in Column 2 of the Schedule.

The Hon. Stephen Kamper MP Minister for Lands and Property

#### Column 1

Land District: Walgett North Local Government Area: Walgett Locality: Lightning Ridge

Whole Lot: Lots 343 DP 1076808 Parish Wallangulla County Finch Schedule

**Column 2** Reserve No. 1024168 Public Purpose: Opal Mining And Exploration And Public Access Notified: 4-Dec-2009

New Area: about 15,964.91 hectares

Area: about: 2598 square metres

File Reference: 09/18582-02#32

Notes: Does not revoke underlying reserves

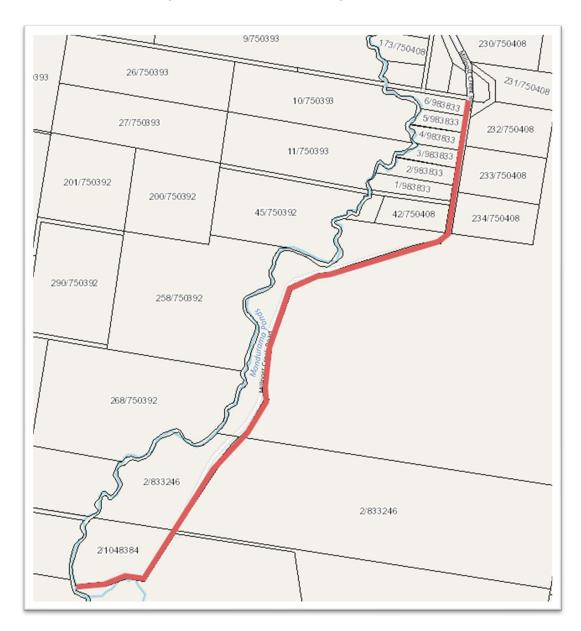
# ROADS ACT 1993 ORDER Transfer of Crown Road to Council

IN pursuance of the provisions of Section 152I, Roads Act 1993, the Crown public road specified in Schedule 1 is transferred to the Roads Authority specified in Schedule 2 hereunder, and as from the date of publication of this notice, the road specified in Schedule 1 ceases to be Crown public road.

The Hon. Stephen Kamper, MP Minister for Lands and Property

# **SCHEDULE 1**

Parish – Somers; County – Bathurst Land District – Blayney; Locality – Mandurama Local Government Area – Blayney Shire Council Description: The Crown public road known as Millpost Creek Road at Mandurama as denoted by red colour on the diagram below and comprising of approx. 7.2616ha.



SCHEDULE 2 Roads Authority: Blayney Shire Council Council Ref: Jacob Hogan File Ref: 23/05665, W642120

## CROWN LAND MANAGEMENT ACT 2016 CHANGE TO STATUTORY LAND MANAGER NAME

Pursuant to clause 3(1) of Schedule 5 to the *Crown Land Management Act 2016*, the name of the statutory land manager specified in Column 1 hereunder, which is the Crown land manager of the land referred to in Column 2, is altered to the name specified in Column 3.

The Hon. Stephen Kamper MP Minister for Lands and Property

Column 1 Tuggerah Lake (R1003002) Reserve Land Manager Schedule 1

**Column 2** Reserve No. 1003002 Reserve Purpose: Public Recreation And Coastal Environmental Protection Notified: 22-Jun-2001

File Reference: BOARD/CHGNAME051/001 **Column 3** Central Coast Wetlands - Pioneer Dairy Land Manager

# ROADS ACT 1993 ORDER Transfer of Crown Road to Council

IN pursuance of the provisions of Section 152I, Roads Act 1993, the Crown public road specified in Schedule 1 is transferred to the Roads Authority specified in Schedule 2 hereunder, and as from the date of publication of this notice, the road specified in Schedule 1 ceases to be Crown public road.

The Hon. Stephen Kamper, MP Minister for Lands and Property

# **SCHEDULE 1**

Parish – Lucan & Somers; County – Bathurst Land District – Blayney; Locality – Mandurama & Garland Local Government Area – Blayney Shire Council Description: The Crown public road known as Snake Creek Road at Mandurama and Garland as denoted by red colour on the diagram below and comprising of approx. 15.00ha.



SCHEDULE 2 Roads Authority: Blayney Shire Council Council Ref: Jacob Hogan File Ref: 23/05659, W642117

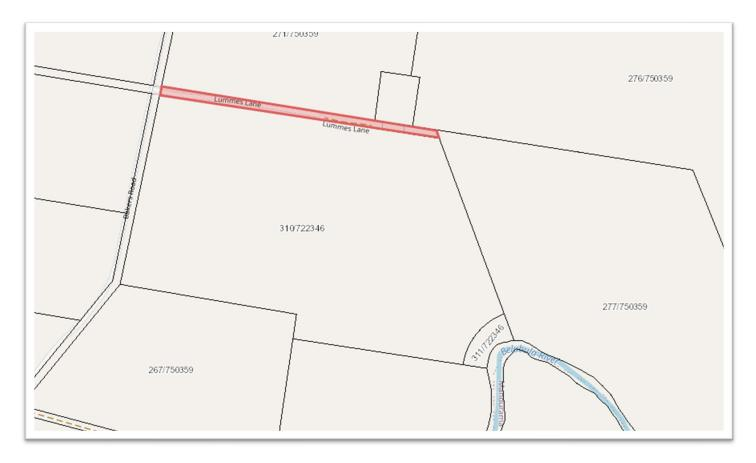
# ROADS ACT 1993 ORDER Transfer of Crown Road to Council

IN pursuance of the provisions of Section 152I, Roads Act 1993, the Crown public road specified in Schedule 1 is transferred to the Roads Authority specified in Schedule 2 hereunder, and as from the date of publication of this notice, the road specified in Schedule 1 ceases to be Crown public road.

The Hon. Stephen Kamper, MP Minister for Lands and Property

# SCHEDULE 1

Parish – Belubula; County – Bathurst Land District – Blayney; Locality – Burnt Yards Local Government Area – Blayney Shire Council Description: The Crown public road known as Lummes Lane at Burnt Yards as denoted by red colour on the diagram below and comprising of approx. 14,048m2.



SCHEDULE 2 Roads Authority: Blayney Shire Council Council Ref: Jacob Hogan File Ref: 23/05657, W642115

### CROWN LAND MANAGEMENT ACT 2016 APPOINTMENT OF CROWN LAND MANAGER

Pursuant to clause 3.3 of Part 3 to the *Crown Land Management Act 2016*, the persons specified in Schedule 1 hereunder are appointed, for the terms of office specified in that Schedule, as Crown land manager of the land referred to in Schedule 2.

It is a condition of the appointment that the employees, contractors, volunteers and board members of the appointed organisation specified in Column 1 must comply with the Department of Planning and Environment - Crown Lands *Crown reserve code of conduct: for non-council Crown land managers and commons trusts* (as may be amended or replaced from time to time) when performing duties as Crown land manager.

The Hon. Stephen Kamper MP Minister for Lands and Property

Schedule 1

National Association for Loss and Grief NSW Incorporated (ABN: 15 910 650 287)

For a term commencing 4-Oct-2023

Schedule 2

Reserve No. 93699 Reserve Purpose: Non-Profit Making Organisations Notified: 3-Oct-1980

File Reference: R93699/MGT001/001

## CROWN LAND MANAGEMENT ACT 2016 APPOINTMENT OF CROWN LAND MANAGER

Pursuant to clause 3.3 of Part 3 to the *Crown Land Management Act 2016*, the persons specified in Schedule 1 hereunder are appointed, for the terms of office specified in that Schedule, as Crown land manager of the land referred to in Schedule 2.

It is a condition of the appointment that the employees, contractors, volunteers and board members of the appointed organisation specified in Column 1 must comply with the Department of Planning and Environment - Crown Lands *Crown reserve code of conduct: for non-council Crown land managers and commons trusts* (as may be amended or replaced from time to time) when performing duties as Crown land manager.

The Hon. Stephen Kamper MP Minister for Lands and Property

Schedule 1

Peak View Volunteer Bushfire Brigade Association Inc.

For a term commencing the day of this notice

Reserve No. 56109 Reserve Purpose: Public Recreation Notified: 6-Apr-1923

File Reference: R56109/MGT001/002

Schedule 2

## CROWN LAND MANAGEMENT ACT 2016 APPOINTMENT OF CROWN LAND MANAGER

Pursuant to clause 3.3 of Part 3 to the *Crown Land Management Act 2016*, the persons specified in Schedule 1 hereunder are appointed, for the terms of office specified in that Schedule, as Crown land manager of the land referred to in Schedule 2.

It is a condition of the appointment that the performance of duties as Crown land manager must be in compliance with the code of conduct adopted under section 440 of the *Local Government Act 1993*.

The Hon. Stephen Kamper MP Minister for Lands and Property

Schedule 1

Georges River Council (ABN: 57789014855)

For a term commencing the day of this notice

Schedule 2

Reserve No. 71245 Reserve Purpose: Public Recreation Notified: 30-Jun-1944

File Reference: R71245/MGT001/001

#### **CROWN LAND MANAGEMENT ACT 2016** TRANSFER OF ASSETS, RIGHTS AND LIABILITIES - END OF CROWN LAND MANAGER APPOINTMENT

Pursuant to Division 3.2 Section 3.12 (3) of the Crown Land Management Act 2016, the appointment of the Crown land manager specified in Column 1 of Schedule 1 over the land specified in Column 2 of Schedule 1 is ending. The assets, rights and liabilities specified in Column 1 of Schedule 2 transfer to the person(s) specified in Column 2 of Schedule 2 on the date that person(s) is appointed as Crown land manager of the land specified in Column 2 of Schedule 1.

The Hon. Stephen Kamper MP Minister for Lands and Property

Column 1 Snowy Monaro Regional Council Schedule 1 Column 2 Reserve No. 56109

Column 2

Lot/DP: Purpose: Public Recreation Notified: 6-Apr-1923

File Reference: R56109/MGT001/002

Schedule 2

Column 1

All maintenance equipment, improvements, financial documents and management documentation

Peak View Volunteer Bushfire Brigade Association Inc.

## **CROWN LAND MANAGEMENT ACT 2016**

### TRANSFER OF ASSETS, RIGHTS AND LIABILITIES - END OF CROWN LAND MANAGER APPOINTMENT

Pursuant to Division 3.2 Section 3.12 (3) of the Crown Land Management Act 2016, the appointment of the Crown land manager specified in Column 1 of Schedule 1 over the land specified in Column 2 of Schedule 1 is ending. The assets, rights and liabilities specified in Column 1 of Schedule 2 transfer to the person(s) specified in Column 2 of Schedule 2 on the date that person(s) is appointed as Crown land manager of the land specified in Column 2 of Schedule 1.

The Hon. Stephen Kamper MP Minister for Lands and Property

#### Column 1

Schedule 1 Column 2

Dubbo Community For Non-Profit Making Organisation (R93699) Reserve Land Manager

Reserve No. 93699 Purpose: Non-Profit Making Organisations Notified: 3-Oct-1980

File Reference: R93699/MGT001/001

#### Column 1

Schedule 2

All maintenance equipment, improvements, financial documents and management documentation

Column 2 National Association for Loss and Grief NSW Incorporated

#### CROWN LAND MANAGEMENT ACT 2016 APPOINTMENT OF STATUTORY LAND MANAGER BOARD MEMBERS

Pursuant to clause 4(1) of Schedule 5 to the *Crown Land Management Act 2016*, the persons specified in Column 1 of the Schedule hereunder are appointed, for the terms of office specified in that Column, as board members for the statutory land manager specified opposite in Column 2, which has been appointed as Crown land manager of the land referred to in Column 3 of the Schedule. It is a condition of the appointment that the board member must comply with the Department of Planning and Environment - Crown Lands *Crown reserve code of conduct: For non-council Crown land managers and commons trusts* (as may be amended or replaced from time to time).

The Hon. Stephen Kamper MP Minister for Lands and Property

Column 1 Mr Matthew Terence Drum

Mrs Kathleen Margaret Nixon

Mr Brendon Wood

For a term commencing 25-Oct-2023 and expiring 24-Oct-2028

Schedule Column 2 Balldale Recreation Reserve Land Manager

Column 3 Reserve No. 620011 Purpose: Public Recreation Notified: 21-Sep-1917

File Reference: SLM/APP789/001

## CROWN LAND MANAGEMENT ACT 2016 APPOINTMENT OF STATUTORY LAND MANAGER BOARD MEMBERS

Pursuant to clause 4(1) of Schedule 5 to the *Crown Land Management Act 2016*, the persons specified in Column 1 of the Schedule hereunder are appointed, for the terms of office specified in that Column, as board members for the statutory land manager specified opposite in Column 2, which has been appointed as Crown land manager of the land referred to in Column 3 of the Schedule. It is a condition of the appointment that the board member must comply with the Department of Planning and Environment - Crown Lands *Crown reserve code of conduct: For non-council Crown land managers and commons trusts* (as may be amended or replaced from time to time).

The Hon. Stephen Kamper MP Minister for Lands and Property

**Column 1** Helen Briscoe

Grant Anthony Vlach

Matthew Ross Anderson

Rodney Alan Brasen

For a term commencing 5-Sep-2023 and expiring 04-Sep-2028

Schedule Column 2 Harwood Public Hall Reserve Land Manager

Column 3 Reserve No. 90881 Purpose: Public Hall Notified: 26-Aug-1977

File Reference: SLM/APP781/001

## CROWN LAND MANAGEMENT ACT 2016 NOTICE - CROWN LAND TO BE USED OR OCCUPIED FOR OTHER PURPOSE UNDER S 2.18(2)(b)

Pursuant to section 2.18(2)(b) of the Crown Land Management Act 2016, the Crown land specified in Column 2 of the following Schedule is proposed to be used or occupied under a relevant interest granted for the purpose(s) specified in Column 1 of the following Schedule.

The Hon. Stephen Kamper MP Minister for Lands and Property

**Column 1** Dugout (relevant interest - Licence 638312) Schedule

**Column 2** Reserve No. 1013834 Public Purpose: Future Public Requirements Notified: 29-Jun-2007 File Reference: R1013834/PURP024/001

## CROWN LAND MANAGEMENT ACT 2016 NOTICE - CROWN LAND TO BE USED OR OCCUPIED FOR OTHER PURPOSE UNDER S 2.18(2)(b)

Pursuant to section 2.18(2)(b) of the Crown Land Management Act 2016, the Crown land specified in Column 2 of the following Schedule is proposed to be used or occupied under a relevant interest granted for the purpose(s) specified in Column 1 of the following Schedule.

The Hon. Stephen Kamper MP Minister for Lands and Property

#### Column 1

Column 1

Rail Line (relevant interest - Licence 639859)

Rail Line (relevant interest - Licence 639859)

Schedule

Column 2 Reserve No. 1098 Public Purpose: Quarry Notified: 11-Nov-1876 File Reference: R1098 (1039834)/PURP002/001

Schedule

## Column 2

Reserve No. 90411 Public Purpose: Future Public Requirements Notified: 29-Mar-1974 File Reference: R90411/PURP002/001

**Column 1** Rail Line (relevant interest - Licence 639859)

**Column 1** Rail Line (relevant interest - Licence 639859)

#### Schedule

**Column 2** Reserve No. 1011268 Public Purpose: Future Public Requirements Notified: 3-Feb-2006 File Reference: R1011268/PURP786/001

# Schedule

**Column 2** Reserve No. 56146 Public Purpose: Generally Notified: 11-May-1923 File Reference: R56146/PURP724/001

Column 1 Pipeline (relevant interest - Licence 640064)

### Schedule

Column 2 Reserve No. 56146 Public Purpose: Generally Notified: 11-May-1923 File Reference: R56146/PURP725/001

**Column 1** Pipeline (relevant interest - Licence 640064)

## Schedule

**Column 2** Reserve No. 1011268 Public Purpose: Future Public Requirements Notified: 3-Feb-2006 File Reference: R1011268/PURP787/001

#### Column 1

Channel (relevant interest - Licence 639465)

#### Schedule

**Column 2** Reserve No. 752098 Public Purpose: Future Public Requirements Notified: 29-Jun-2007 File Reference: R752098/PURP002/001

Column 1 Bridge (relevant interest - Licence 640289) Schedule

**Column 2** Reserve No. 56146 Public Purpose: Generally Notified: 11-May-1923 File Reference: R56146/PURP726/001

Column 1

Bridge (relevant interest - Licence 640289)

Schedule

Column 2 Reserve No. 1011268 Public Purpose: Future Public Requirements Notified: 3-Feb-2006 File Reference: R1011268/PURP788/001

**Column 1** Grazing (relevant interest - Licence 638587)

## Schedule

Column 2 Reserve No. 52930 Public Purpose: Rifle Range Notified: 16-Aug-1918 File Reference: R52930/PURP001/001

## CROWN LAND MANAGEMENT ACT 2016 NOTICE - CROWN LAND TO BE USED OR OCCUPIED FOR OTHER PURPOSE UNDER S 2.18(2)(b)

Pursuant to section 2.18(2)(b) of the Crown Land Management Act 2016, the Crown land specified in Column 2 of the following Schedule is proposed to be used or occupied under a relevant interest granted for the purpose(s) specified in Column 1 of the following Schedule.

The Hon. Stephen Kamper MP Minister for Lands and Property

## Column 1

Ramp (relevant interest - Licence 627053) Pontoon (relevant interest - Licence 627053) Schedule

Column 2 Reserve No. 1011268 Public Purpose: Future Public Requirements Notified: 3-Feb-2006 File Reference: R1011268/PURP785/001

Column 1

Ramp (relevant interest - Licence: 627053) Pontoon (relevant interest - Licence 627053)

## Schedule

Column 2 Reserve No. 56146 Public Purpose: Generally Notified: 11-May-1923 File Reference: R56146/PURP723/001

#### CROWN LAND MANAGEMENT ACT 2016 REVOCATION OF APPOINTMENT OF CROWN LAND MANAGER

Pursuant to section 3.10 (1) of the *Crown Land Management Act 2016*, the appointment of the person specified in Column 1 of the Schedule hereunder, as Crown land manager of the land, or part(s) of the land, specified opposite thereto in Column 2 of the Schedule, is revoked.

The Hon. Stephen Kamper MP Minister for Lands and Property

**Column 1** Crown Land Manager: Shoalhaven Heads Bushland (R1003018) Reserve Land Manager

File Reference: R1003018/MGT001/001

## Schedule

**Column 2** Reserve No. 1003018 Purpose: Environmental Protection, Public Recreation Notified: 19-Oct-2001 Parish Coolangatta County Camden Area: about 27.90 hectares

## CROWN LAND MANAGEMENT ACT 2016 REVOCATION OF APPOINTMENT OF CROWN LAND MANAGER

Pursuant to section 3.10 (1) of the *Crown Land Management Act 2016*, the appointment of the person specified in Column 1 of the Schedule hereunder, as Crown land manager of the land, or part(s) of the land, specified opposite thereto in Column 2 of the Schedule, is revoked.

The Hon. Stephen Kamper MP Minister for Lands and Property

#### Column 1

Crown Land Manager: Snowy Monaro Regional Council Reserve No. 56109 Purpose: Public Recreation Notified: 6-Apr-1923 File Reference: R56109/MGT001/002 Schedule

**Column 2** The whole being Whole Lots: Lot 59 DP 750541 Parish Good Good County Beresford Area: about 1.90 hectares

### CROWN LAND MANAGEMENT ACT 2016 REVOCATION OF APPOINTMENT OF CROWN LAND MANAGER

Pursuant to section 3.10 (1) of the *Crown Land Management Act 2016*, the appointment of the person specified in Column 1 of the Schedule hereunder, as Crown land manager of the land, or part(s) of the land, specified opposite thereto in Column 2 of the Schedule, is revoked.

The Hon. Stephen Kamper MP Minister for Lands and Property

Column 1 Crown Land Manager: Thuddungra Recreation Reserve Land Manager

File Reference: R530010/MGT001/001

Schedule

**Column 2** Reserve No. 530010 Purpose: Public Recreation Notified: 2-Apr-1895 Parish Kikiamah County Monteagle Area: about 3.14 hectares