

Government Gazette

of the State of

New South Wales

Number 455-Rural Fires Tuesday, 3 October 2023

The New South Wales Government Gazette is the permanent public record of official NSW Government notices. It also contains local council, non-government and other notices.

Each notice in the Government Gazette has a unique reference number that appears in parentheses at the end of the notice and can be used as a reference for that notice (for example, (n2019-14)).

The Gazette is compiled by the Parliamentary Counsel's Office and published on the NSW legislation website (www.legislation.nsw.gov.au) under the authority of the NSW Government. The website contains a permanent archive of past Gazettes.

To submit a notice for gazettal, see the Gazette page.

By AuthorityGovernment Printer

ISSN 2201-7534





TOTAL FIRE BAN ORDER

PROHIBITION ON THE LIGHTING, MAINTENANCE AND USE OF FIRES IN THE OPEN AIR

Being of the opinion that it is necessary or expedient in the interests of public safety to do so, I direct by this order that the following parts of the State for the periods specified the lighting, maintenance or use of any fire in the open air is prohibited (subject to the exemptions specifically listed hereunder and further set out in the *Schedule of standard exemptions to total fire bans* published in the NSW Government Gazette No 16 of 9 February 2018):

Fire Weather Area	Classes of Exemption (Special Conditions)
Greater Sydney	2,3,4,5,6,7,8,9,10,11,12,13,14,15,16,17,18
Greater Hunter	
Far South Coast	
Northern Slopes	
North Western	
Upper Central West Plains	
Lower Central West Plains	
Central Ranges	

This direction shall apply for the periods specified hereunder:

00:01 hours to 23:59 hours on 3 October 2023.

ROB ROGERS, AFSM

Commissioner

By delegation from the Minister for Emergency Services

TOTAL FIRE BAN

NSW Rural Fire Service State Operations Centre

Telephone: 1800 679 737 Facsimile: (02) 8741 5300

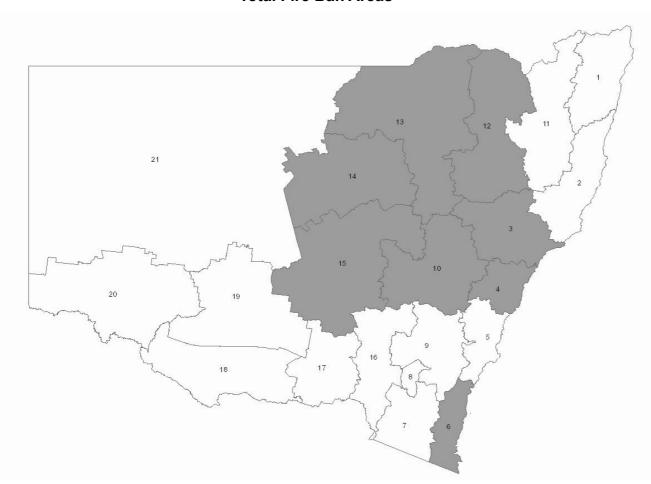
The Commissioner NSW Rural Fire Service, has imposed a Total Fire Ban for Fire Area(s)

Greater Hunter, Greater Sydney Region, Far South Coast, Central Ranges, Northern Slopes, North

Western, Upper Central West Plains and Lower Central West Plains

From 00:00 to 23:59 on Tuesday 03 October 2023

Total Fire Ban Areas



1. Far North Coast

Ballina, Byron, Clarence Valley, Kyogle, Lismore, Richmond Valley and Tweed

2. North Coast

Bellingen, Port Macquarie-Hastings, Coffs Harbour, Mid-Coast, Kempsey and Nambucca

3. Greater Hunter

Cessnock, Dungog, Lake Macquarie, Maitland, Muswellbrook, Newcastle, Port Stephens, Singleton and Upper Hunter

4. Greater Sydney Region

All Sydney Metropolitan councils plus Blue Mountains, Central Coast and Hawkesbury

5. Illawarra/Shoalhaven

Kiama, Shellharbour, Shoalhaven, Wingecarribee, Wollondilly and Wollongong

6. Far South Coast

Bega Valley and Eurobodalla

7. Monaro Alpine

Bombala, Cooma-Monaro and Snowy River

9. Southern Ranges

Goulburn Mulwaree, Queanbeyan-Palerang, Upper Lachlan and Yass Valley

10. Central Ranges

Bathurst Regional, Blayney, Cabonne, Cowra, Lithgow, Mid Western Regional, Oberon and Orange

11. New England

Armidale Regional, GlenInnes / Severn, Tenterfield, Uralla and Walcha

12. Northern Slopes

Gunnedah, Gwydir, Inverell, Liverpool Plains and Tamworth Regional

13. North Western

Warrumbungles, Moree Plains, Narrabri and Walgett

14. Upper Central West Plains

Bogan, Coonamble, Gilgandra and Warren

15. Lower Central West Plains

Bland, Dubbo, Forbes, Lachlan, Narromine, Parkes, Temora and Weddin

16. Southern Slopes

Cootamundra-Gundagai, Hilltops and Snowy Valleys

17. Eastern Riverina

Albury, Coolamon, Greater Hume, Junee, Lockhart and Wagga Wagga

18. Southern Riverina

Berrigan, Edward River, Federation, Murray River and Southern parts of Murrumbidgee

19. Northern Riverina

Carrathool, Northern parts of Murrumbidgee, Griffith, Hay, Leeton and Narrandera

20. South Western

Balranald and Wentworth

21. Far Western

Bourke, Brewarrina, Broken Hill, Central Darling, Cobar and Unincorporated NSW





TOTAL FIRE BAN ORDER

PROHIBITION ON THE LIGHTING, MAINTENANCE AND USE OF FIRES IN THE OPEN AIR

Being of the opinion that it is necessary or expedient in the interests of public safety to do so, I direct by this order that the following parts of the State for the periods specified the lighting, maintenance or use of any fire in the open air is prohibited (subject to the exemptions specifically listed hereunder and further set out in the *Schedule of standard exemptions to total fire bans* published in the NSW Government Gazette No 16 of 9 February 2018):

Fire Weather Area	Classes of Exemption (Special Conditions)
SOUTH WESTERN	2,3,4,5,6,7,8,9,10,11,12,13,14,15,16,17,18

This direction shall apply for the periods specified hereunder:

00:01 hours to 23:59 hours on 02/10/2023

ROB ROGERS, AFSM

Commissioner

By delegation from the Minister for Emergency Services

[n2023-1799]

TOTAL FIRE BAN

NSW Rural Fire Service State Operations Centre

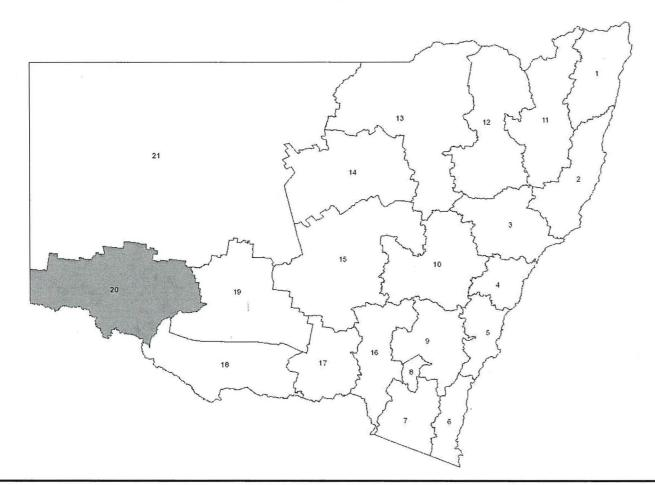
Telephone: 1800 679 737 Facsimile: (02) 8741 5300

The Commisioner NSW Rural Fire Service, has imposed a Total Fire Ban for Fire Area(s)

South Western

From 00:00 to 23:59 on Monday 02 October 2023

Total Fire Ban Areas



1. Far North Coast

Ballina, Byron, Clarence Valley, Kyogle, Lismore, Richmond Valley and Tweed

2. North Coast

Bellingen, Port Macquarie-Hastings, Coffs Harbour, Mid-Coast, Kempsey and Nambucca

3. Greater Hunter

Cessnock, Dungog, Lake Macquarie, Maitland, Muswellbrook, Newcastle, Port Stephens, Singleton and Upper Hunter

4. Greater Sydney Region

All Sydney Metropolitan councils plus Blue Mountains, Central Coast and Hawkesbury

5. Illawarra/Shoalhaven

Kiama, Shellharbour, Shoalhaven, Wingecarribee, Wollondilly and Wollongong

6. Far South Coast

Bega Valley and Eurobodalla

7. Monaro Alpine

Bombala, Cooma-Monaro and Snowy River

9. Southern Ranges

Goulburn Mulwaree, Queanbeyan-Palerang, Upper Lachlan and Yass Valley

10. Central Ranges

Bathurst Regional, Blayney, Cabonne, Cowra, Lithgow, Mid Western Regional, Oberon and Orange

11. New England

Armidale Regional, GlenInnes / Severn, Tenterfield, Uralla and Walcha

12. Northern Slopes

Gunnedah, Gwydir, Inverell, Liverpool Plains and Tamworth Regional

13. North Western

Warrumbungles, Moree Plains, Narrabri and Walgett

14. Upper Central West Plains

Bogan, Coonamble, Gilgandra and Warren

15. Lower Central West Plains

Bland, Dubbo, Forbes, Lachlan, Narromine, Parkes, Temora and Weddin

16. Southern Slopes

Cootamundra-Gundagai, Hilltops and Snowy Valleys

17. Eastern Riverina

Albury, Coolamon, Greater Hume, Junee, Lockhart and Wagga Wagga

18. Southern Riverina

Berrigan, Edward River, Federation, Murray River and Southern parts of Murrumbidgee

19. Northern Riverina

Carrathool, Northern parts of Murrumbidgee, Griffith, Hay, Leeton and Narrandera

20. South Western

Balranald and Wentworth

21. Far Western

Bourke, Brewarrina, Broken Hill, Central Darling, Cobar and Unincorporated NSW





TOTAL FIRE BAN ORDER

PROHIBITION ON THE LIGHTING, MAINTENANCE AND USE OF FIRES IN THE OPEN AIR

Being of the opinion that it is necessary or expedient in the interests of public safety to do so, I direct by this order that the following parts of the State for the periods specified the lighting, maintenance or use of any fire in the open air is prohibited (subject to the exemptions specifically listed hereunder and further set out in the Schedule of standard exemptions to total fire bans published in the NSW Government Gazette No 16 of 9 February 2018):

Fire Weather Area	Classes of Exemption (Special Conditions)
GREATER HUNTER	2,3,4,5,6,7,8,9,10,11,12,13,14,15,16,17,18
GREATER SYDNEY REGION	
FAR SOUTH COAST	
MONARO ALPINE	
SOUTHERN RANGES	
CENTRAL RANGES	
NORTHERN SLOPES	
NORTH WESTERN	
UPPER CENTRAL WEST PLAINS	

This direction shall apply for the periods specified hereunder:

00:01 hours to 23/59 hours on 01/10/2023

ROB ROGERS.

Commissioner

By delegation from the Minister for Emergency Services

TOTAL FIRE BAN

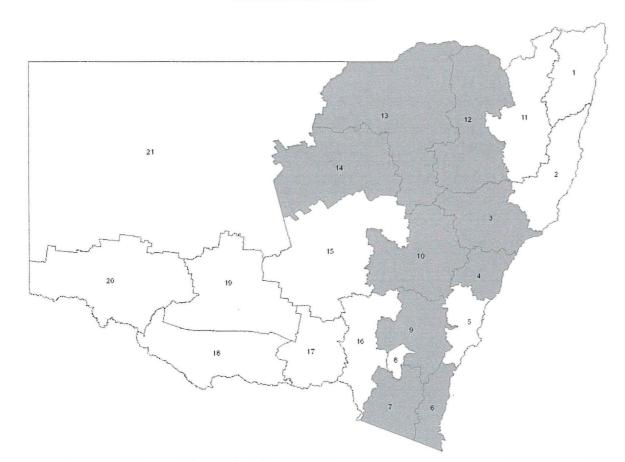
NSW Rural Fire Service State Operations Centre

Telephone: 1800 679 737 Facsimile: (02) 8741 5300

The Commisioner NSW Rural Fire Service, has imposed a Total Fire Ban for Fire Area(s) Greater Hunter, Greater Sydney Region, Far South Coast, Monaro Alpine, Southern Ranges, Central Ranges, Northern Slopes, North Western and Upper Central West Plains

From 00:01 to 23:59 on Sunday 01 October 2023

Total Fire Ban Areas



1. Far North Coast

Ballina, Byron, Clarence Valley, Kyogle, Lismore, Richmond Valley and Tweed

2. North Coast

Bellingen, Port Macquarie-Hastings, Coffs Harbour, Mid-Coast, Kempsey and Nambucca

3. Greater Hunter

Cessnock, Dungog, Lake Macquarie, Maitland, Muswellbrook, Newcastle, Port Stephens, Singleton and Upper Hunter

4. Greater Sydney Region

All Sydney Metropolitan councils plus Blue Mountains, Central Coast and Hawkesbury

5. Illawarra/Shoalhaven

Kiama, Shellharbour, Shoalhaven, Wingecarribee, Wollondilly and Wollongong

6. Far South Coast

Bega Valley and Eurobodalla

7. Monaro Alpine

Bombala, Cooma-Monaro and Snowy River

9. Southern Ranges

Goulburn Mulwaree, Queanbeyan-Palerang, Upper Lachlan and Yass Valley

10. Central Ranges

Bathurst Regional, Blayney, Cabonne, Cowra, Lithgow, Mid Western Regional, Oberon and Orange

11. New England

Armidale Regional, GlenInnes / Severn, Tenterfield, Uralla and Walcha

12. Northern Slopes

Gunnedah, Gwydir, Inverell, Liverpool Plains and Tamworth Regional

13. North Western

Warrumbungles, Moree Plains, Narrabri and Walgett

14. Upper Central West Plains

Bogan, Coonamble, Gilgandra and Warren

15. Lower Central West Plains

Bland, Dubbo, Forbes, Lachlan, Narromine, Parkes, Temora and Weddin

16. Southern Slopes

Cootamundra-Gundagai, Hilltops and Snowy Valleys

17. Eastern Riverina

Albury, Coolamon, Greater Hume, Junee, Lockhart and Wagga Wagga

18. Southern Riverina

Berrigan, Edward River, Federation, Murray River and Southern parts of Murrumbidgee

19. Northern Riverina

Carrathool, Northern parts of Murrumbidgee, Griffith, Hay, Leeton and Narrandera

20. South Western

Balranald and Wentworth

21. Far Western

Bourke, Brewarrina, Broken Hill, Central Darling, Cobar and Unincorporated NSW