

# Government Gazette

of the State of

New South Wales

Number 157-Crown Land Friday, 3 May 2024

The New South Wales Government Gazette is the permanent public record of official NSW Government notices. It also contains local council, non-government and other notices.

Each notice in the Government Gazette has a unique reference number that appears in parentheses at the end of the notice and can be used as a reference for that notice (for example, (n2019-14)).

The Gazette is compiled by the Parliamentary Counsel's Office and published on the NSW legislation website (www.legislation.nsw.gov.au) under the authority of the NSW Government. The website contains a permanent archive of past Gazettes.

To submit a notice for gazettal, see the Gazette page.

**By Authority**Government Printer

ISSN 2201-7534

# ROADS ACT 1993 TRANSFER OF CROWN ROAD TO ROADS AUTHORITY

In pursuance of the provisions of Section 152I of the *Roads Act 1993*, the Crown road specified in Schedule 1 is transferred to the Roads Authority specified in Schedule 2 hereunder, and as from the date of publication of this notice, the road specified in Schedule 1 ceases to be Crown road.

The Hon. Stephen Kamper, MP Minister for Lands and Property

#### Schedule 1

Parish – Morisset; County – Northumberland Land District –Gosford; Locality – Wyee Local Government Area – Lake Macquarie

Crown public road at Wyee forming an intersection with Ruttleys Road, adjoining Lot 100 DP 1118057 and Lot 2 DP 256663 comprising an area of approximately 524m<sup>2</sup> as highlighted in red on the diagram below.



Schedule 2

Roads Authority: Lake Macquarie File Ref: 23/02852

# **ROADS ACT 1993**

#### **ORDER**

#### Transfer of Crown Road to a Council

In pursuance of the provisions of Section 152I of the *Roads Act 1993*, the Crown road specified in Schedule 1 is transferred to the roads authority specified in Schedule 2 hereunder as from the date of publication of this notice and as from that date the road specified in Schedule 1 ceases to be a Crown road.

The Hon. Stephen Kamper, MP Minister for Lands and Property

#### SCHEDULE 1

Parish: Mundiwa, North Deniliquin and Coolagali

County: Townsend Land District: Deniliquin

LGA: Edward River Council

DESCRIPTION: Aratula North Road between the Riverina Highway to the south and

Moonee Swamp Road to the north, McEwans Lane north of Lot 34 DP756310, Fawns Road north of Lots 14 & 15 DP756301 and Lot 4

DP111292 having an area of approximately 42.0162 ha.

as shown by red colour on diagram below.



# SCHEDULE 2

Roads Authority: Edward River Council
Council's Ref: Michael Todd
DPE – Crown Lands Ref: 24/00110#02

# **ROADS ACT 1993**

#### **ORDER**

#### Transfer of Crown Road to a Council

In pursuance of the provisions of Section 152I of the *Roads Act 1993*, the Crown road specified in Schedule 1 is transferred to the roads authority specified in Schedule 2 hereunder as from the date of publication of this notice and as from that date the road specified in Schedule 1 ceases to be a Crown road.

The Hon. Stephen Kamper MP Minister for Lands and Property

#### SCHEDULE 1

Parish: North Deniliquin
County: Townsend
Land District: Deniliquin

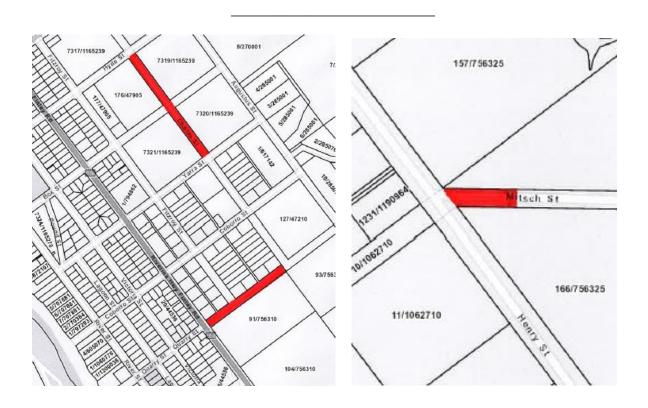
LGA: Edward River Council

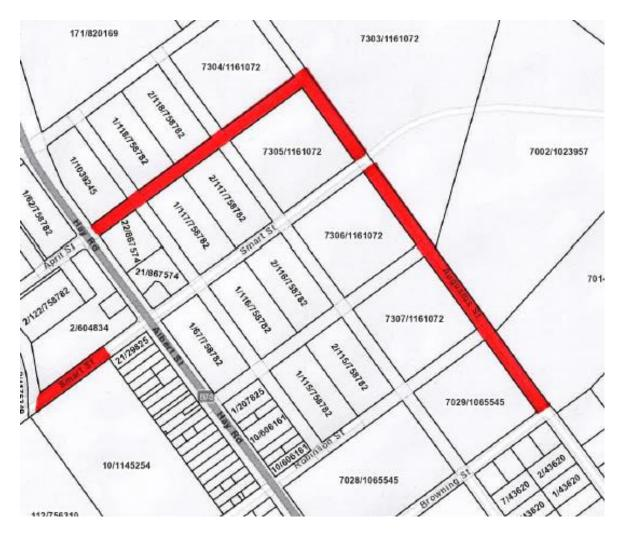
DESCRIPTION: Crown roads within the town of Deniliquin being Quarry Street between

Finley Road and Charles Street, Charles Street between Yarra Street and Hyde Street, Augustus Street between Browning Street and Smart Street, Augustus Street between Smart Street and April Street, April Street between Augustus Street and the Cobb Highway, part Smart Street adjoining Lot 10 DP1145254, part Mitsch Street 100 metres in length from

Henry Street. Approximate total area of roads 7.1474ha.

as shown by red colour on diagrams below.





SCHEDULE 2

Roads Authority: Edward River Council
Council's Ref: Michael Todd
DPHI – Crown Lands Ref: 24/00110#01

# CROWN LAND MANAGEMENT ACT 2016 REVOCATION OF RESERVATION OF CROWN LAND

Pursuant to Section 2.11 of the *Crown Land Management Act 2016*, the reservation of Crown land specified in Column 1 of the Schedule hereunder is revoked to the extent specified in Column 2 of the Schedule hereunder.

The Hon. Stephen Kamper MP Minister for Lands and Property

#### Schedule

#### Column 1

Reserve No. 15088 Land District: Tumut

Local Government Area: Snowy Valleys

Locality: Gadara

Public Purpose: Travelling Stock Notified: 05 March 1892 File Reference: 24/01506

#### Column 2

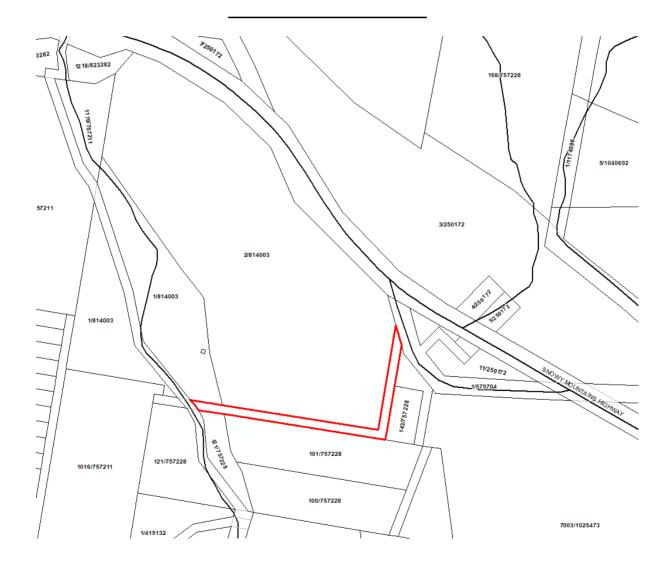
The Part of the reserve being:

Crown Road adjoining south and east of lot 1 DP 814003

and lot 2 DP 814003 shown in red on map

Parish Gadara County Wynyard

Area: about 1.25ha



# ${\it CROWN LAND MANAGEMENT\ ACT\ 2016} \\ {\it NOTICE-CROWN\ LAND\ TO\ BE\ USED\ OR\ OCCUPIED\ FOR\ OTHER\ PURPOSE\ UNDER\ S\ 2.18(2)(b)}$

Pursuant to section 2.18(2)(b) of the Crown Land Management Act 2016, the Crown land specified in Column 2 of the following Schedule is proposed to be used or occupied under a relevant interest granted for the purpose(s) specified in Column 1 of the following Schedule.

The Hon. Stephen Kamper MP Minister for Lands and Property

Column 1

Grazing (relevant interest - Licence 620370)

Schedule

Column 2

Reserve No. 16030

Public Purpose: Public Recreation

Notified: 23-Jul-1892

File Reference: R16030/PURP001/001

Column 1

Grazing (relevant interest - Licence 620370)

Schedule

Reserve No. 1011828

Column 2

Public Purpose: Access And Public Requirements, Tourism Purposes

And Environmental And Heritage Conservation

Notified: 11-Aug-2006

File Reference: R1011828/PURP005/001

Column 1

Grazing (relevant interest - Licence 620485)

Schedule

Column 2

Reserve No. 94551 Public Purpose: Access Notified: 6-Apr-1981

File Reference: R94551/PURP001/001

Column 1

Jetty (relevant interest - Licence 60755) Pipeline (relevant interest - Licence 60755) Schedule

Column 2

Reserve No. 84334 Public Purpose: Generally Notified: 22-Mar-1963

File Reference: R84334/PURP078/001

Column 1

Jetty (relevant interest - Licence 640755) Pipeline (relevant interest - Licence 640755) Schedule

Column 2

Reserve No. 1011268

Public Purpose: Future Public Requirements

Notified: 3-Feb-2006

File Reference: R1011268/PURP1111/001

#### ROADS ACT 1993 TRANSFER OF CROWN ROAD TO ROADS AUTHORITY

In pursuance of the provisions of Section 152I of the *Roads Act 1993*, the Crown road specified in Schedule 1 is transferred to the Roads Authority specified in Schedule 2 hereunder, and as from the date of publication of this notice, the road specified in Schedule 1 ceases to be Crown road.

The Hon. Stephen Kamper, MP Minister for Lands and Property

#### Schedule 1

Parish – Dora and Mandolong; County – Northumberland Land District – Maitland; Locality – Cooranbong Local Government Area – Lake Macquarie

Crown public roads at Cooranbong being parts of Narara Road, Baber Road, Taylors Road, Mannerings Road and Frost Road comprising a total area of approximately 30,828 m2, as highlighted in red on the diagram below.



Schedule 2 Roads Authority: Lake Macquarie City Council File Ref: 20/04588#04

[n2024-0764] NSW Government Gazette 3 May 2024

# MAITLAND OFFICE 516 High Street MAITLAND NSW 2320 PO Box 2215 DANGAR NSW 2309

Phone: 1300 886 235

## **ROADS ACT 1993**

## **ORDER**

# Transfer of a Crown Road to a Council

In pursuance of the provisions of Section 152I, *Roads Act 1993*, the Crown Road specified in Schedule 1 is transferred to the Roads Authority specified in Schedule 2, hereunder, as from the date of publication of this notice and as from that date, the road specified in Schedule 1 will cease to be a Crown Road.

The Hon. Stephen Kamper, MP Minister for Lands and Property

-----

## **SCHEDULE 1**

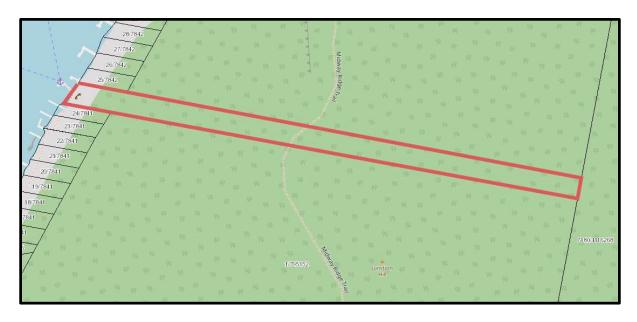
Parish – Patonga

County – Northumberland

Land District – Gosford

Local Government Area – Central Coast Council

Description - Crown public road at Little Wobby adjoining Lot 24 DP7841, Lot 25 DP7842, Lots 1 & 2 DP795352 and Lot 7180 DP1116268 comprising an area of 9,641 m<sup>2</sup> as shown by red edge on the diagram below.



# **SCHEDULE 2**

Roads Authority: Central Coast Council Lands File Reference: 23/02456#02

# CROWN LAND MANAGEMENT ACT 2016 NOTICE - CROWN LAND TO BE USED OR OCCUPIED FOR OTHER PURPOSE UNDER S 2.18(2)(b)

Pursuant to section 2.18(2)(b) of the Crown Land Management Act 2016, the Crown land specified in Column 2 of the following Schedule is proposed to be used or occupied under a relevant interest granted for the purpose(s) specified in Column 1 of the following Schedule.

The Hon. Stephen Kamper MP Minister for Lands and Property

#### Column 1

Jetty (relevant interest - 623887) Pontoon (relevant interest - 623887) Ramp (relevant interest - 623887) Seawall (relevant interest - 623887) Steps (relevant interest - 623887)

#### Column 1

Jetty (relevant interest - 623887) Pontoon (relevant interest - 623887) Ramp (relevant interest - 623887) Seawall (relevant interest - 623887) Steps (relevant interest - 623887)

#### Column 1

Jetty (relevant interest - 623887) Pontoon (relevant interest - 623887) Ramp (relevant interest - 623887) Seawall (relevant interest - 623887) Steps (relevant interest - 623887)

#### Column 1

Jetty (relevant interest - 623887) Pontoon (relevant interest - 623887) Ramp (relevant interest - 623887) Seawall (relevant interest - 623887) Steps (relevant interest - 623887)

## Column 1

Jetty (relevant interest - 623887) Pontoon (relevant interest - 623887) Ramp (relevant interest - 623887) Seawall (relevant interest - 623887) Steps (relevant interest - 623887)

#### Column 1

Jetty (relevant interest - 623887) Pontoon (relevant interest - 623887) Ramp (relevant interest - 623887) Seawall (relevant interest - 623887) Steps (relevant interest - 623887)

#### Schedule

#### Column 2

Reserve No. 56146 Public Purpose: Generally Notified: 11-May-1923

File Reference: R56146/PURP1034/001

#### Schedule

#### Column 2

Reserve No. 1011268 Public Purpose: Future Public Requirements Notified: 3-Feb-2006

File Reference: R1011268/PURP1112/001

#### Schedule

#### Column 2

Reserve No. 1011268
Public Purpose: Future Public Requirements

Notified: 3-Feb-2006

File Reference: R1011268/PURP1112/001

#### Schedule

#### Column 2

Reserve No. 1011268

Public Purpose: Future Public Requirements

Notified: 3-Feb-2006

File Reference: R1011268/PURP1112/001

#### Schedule

## Column 2

Reserve No. 1011268

Public Purpose: Future Public Requirements

Notified: 3-Feb-2006

File Reference: R1011268/PURP1112/001

#### Schedule

#### Column 2

Reserve No. 1011268

Public Purpose: Future Public Requirements

Notified: 3-Feb-2006

File Reference: R1011268/PURP1112/001

# CROWN LAND MANAGEMENT ACT 2016 AUTHORISATION OF USE FOR ADDITIONAL PURPOSE UNDER S 2.14

Pursuant to section 2.14 of the Crown Land Management Act 2016, the Crown land specified in Column 2 of the following Schedule is authorised to be used for the additional purpose(s) specified opposite in Column 1 of the Schedule.

The Hon. Stephen Kamper MP Minister for Lands and Property

#### Schedule

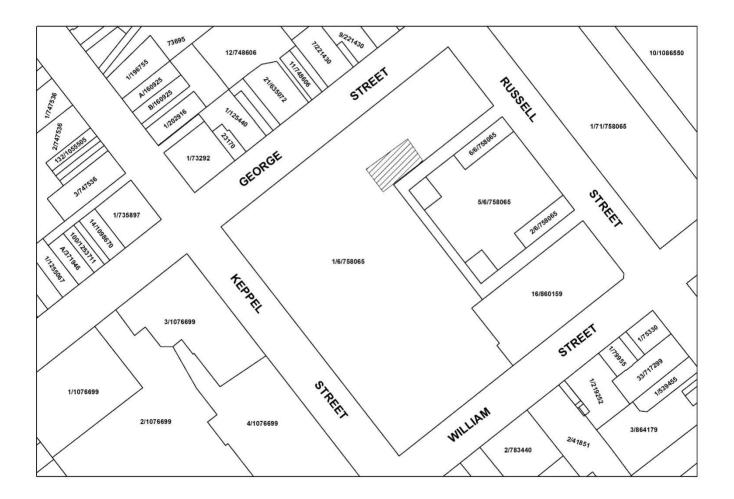
**Column 1**Community Purposes (Part - The building which was once the old caretakers cottage)

Column 2 Dedication No. 590114

Public Purpose: Public Recreation

Notified: 10-Dec-1904

File Reference: R590114/PURP001/001



# CROWN LAND MANAGEMENT ACT 2016 ADDITION TO RESERVED CROWN LAND

Pursuant to section 2.9 of the *Crown Land Management Act 2016*, the Crown land specified in Column 1 of the following Schedule is added to the reserved land specified opposite in Column 2 of the Schedule.

The Hon. Stephen Kamper MP Minister for Lands and Property

Column 1

Land District: Gunnedah Local Government Area: Gunnedah Locality: Carroll, Gunnedah

Whole Lots: Lot 31 DP 1289911

Parish Cooridoon County Buckland Area: about 1.27 hectares

File Reference: R5682/UPD001/001

Notes: Does not revoke underlying reserves

Schedule

Column 2

Reserve No. 5682

Public Purpose: Camping, Travelling Stock

Notified: 26-May-1888

Parish Cooridoon County Buckland

New Area: about 68.43 hectares

[n2024-0768] NSW Government Gazette 3 May 2024

# CROWN LAND MANAGEMENT ACT 2016 APPOINTMENT OF CROWN LAND MANAGER

Pursuant to clause 3.3 of Part 3 to the *Crown Land Management Act 2016*, the persons specified in Schedule 1 hereunder are appointed, for the terms of office specified in that Schedule, as Crown land manager of the land referred to in Schedule 2.

It is a condition of the appointment that the performance of duties as Crown land manager must be in compliance with the code of conduct adopted under section 440 of the *Local Government Act 1993*.

The Hon. Stephen Kamper MP Minister for Lands and Property

Schedule 1

Gwydir Shire Council (ABN: 11 636 419 850)

For a term commencing the day of this notice

Schedule 2

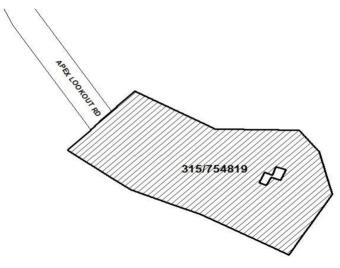
Part Reserve No. 89552

Reserve Purpose: Public Recreation

Notified: 22-Aug-1975

Notes: Gwydir Shire Council is appointed as Crown Land Manager over Part Reserve 89552 an area of approx 1.4002ha as shown by

hatching diagram below.



File Reference: R89552/MGT001/002

[n2024-0769] NSW Government Gazette 3 May 2024

# SYDNEY METROPOLITAN OFFICE DEPARTMENT OF PLANNING, HOUSING AND INFRASTRUCTURE Level 28, 4 Parramatta Square, 12 Darcy St, Parramatta NSW 2150 PO Box 2185 Dangar NSW 2309 Phone 1300 886 235

# **ROADS ACT, 1993**

## ORDER

## Transfer of a Crown Road to Council

In pursuance of the provisions of Section 152I, *Roads Act 1993*, the Crown public road specified in Schedule 1 is transferred to the Roads Authority specified in Schedule 2, as from the date of publication of this notice and from that date the road specified in Schedule 1 ceases to be a Crown public road.

The Hon. Stephen Kamper, M.P.

Minister for Lands and Property

SCHEDULE 1

Parish: Hunters Hill County: Cumberland Land District: Metropolitan

LGA: Ryde

DESCRIPTION: Crown public road known as Princes Street as identified in red outline in diagram below.

[n2024-0770] NSW Government Gazette 3 May 2024



# SCHEDULE 2

Roads Authority: City of Ryde

DPHI Ref: 24/02801