

Government Gazette

of the State of

New South Wales

Number 27-Crown Land Friday, 2 February 2024

The New South Wales Government Gazette is the permanent public record of official NSW Government notices. It also contains local council, non-government and other notices.

Each notice in the Government Gazette has a unique reference number that appears in parentheses at the end of the notice and can be used as a reference for that notice (for example, (n2019-14)).

The Gazette is compiled by the Parliamentary Counsel's Office and published on the NSW legislation website (www.legislation.nsw.gov.au) under the authority of the NSW Government. The website contains a permanent archive of past Gazettes.

To submit a notice for gazettal, see the Gazette page.

By AuthorityGovernment Printer

ISSN 2201-7534

MAITLAND OFFICE 516 High Street MAITLAND NSW 2320 PO Box 2215 DANGAR NSW 2309

Phone: 1300 886 235

ROADS ACT 1993

ORDER

Transfer of a Crown Road to a Council

In pursuance of the provisions of Section 152I, Roads Act 1993, the Crown road specified in Schedule 1 is transferred to the Roads Authority specified in Schedule 2, hereunder, as from the date of publication of this notice and as from that date, the road specified in Schedule 1 ceases to be a Crown road.

The Hon. Stephen Kamper, MP Minister for Lands and Property

SCHEDULE 1

Parish – Denman County – Brisbane Land District – Maitland Local Government Area – Muswellbrook

Crown public road at Denman being part Almond Street, extending for approximately 1,680 metres south of Merriwa Road comprising an area of approximately 33,506 m2 as highlighted in red on the diagram below.

SCHEDULE 2



Roads Authority: Muswellbrook Shire Council

Councils Reference:

Lands File Reference: 14/06927#01

ROADS ACT 1993 TRANSFER OF CROWN ROAD TO ROADS AUTHORITY

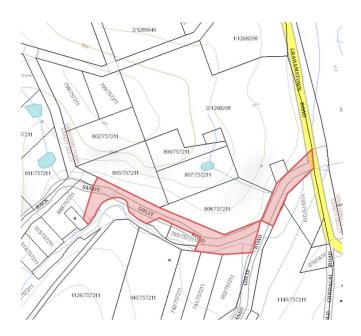
In pursuance of the provisions of Section 152I of the *Roads Act 1993*, the Crown road specified in Schedule 1 is transferred to the Roads Authority specified in Schedule 2 hereunder, and as from the date of publication of this notice, the road specified in Schedule 1 ceases to be Crown road.

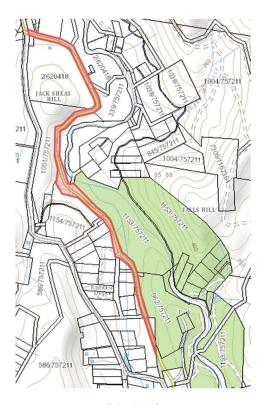
The Hon. Stephen Kamper, MP Minister for Lands and Property

Schedule 1

Parish –Adelong; County – Wynyard Land District –Tumut; Locality – Grahamstown Local Government Area – Snowy Valleys

Description: Crown Road, known as Back Sandy Gully Road, being the Crown Road portion of a shared Council/ Crown Road bounded by lots 1155/757211, 1143/757211, 808/757211, 805/757211, 808/





Schedule 2 Roads Authority: Snowy Valleys File Ref: 18/08839#07

Cemeteries and Crematoria Act 2013 (NSW) - Section 61

Cemetery operator to determine interment right holder of Woronora Memorial Park Roman Catholic Monumental Section 12 position 1163.

Metropolitan Memorial Parks intends to make a decision regarding the interment right holder of Roman Catholic Monumental Section 12 position 1163 in which the late Thomas Doyle is interred.

Notice is hereby given, that Metropolitan Memorial Parks intends to make a decision that Juliet Clough is the interment right holder under section 61(4) of the *Cemeteries and Crematoria Act 2013* (NSW) [the Act].

Dated 23 January 2024

Simon Officer A/Chief Executive Officer Metropolitan Memorial Parks

ROADS ACT 1993 TRANSFER OF CROWN ROAD TO ROADS AUTHORITY

In pursuance of the provisions of Section 152I of the *Roads Act 1993*, the Crown road specified in Schedule 1 is transferred to the Roads Authority specified in Schedule 2 hereunder, and as from the date of publication of this notice, the road specified in Schedule 1 ceases to be Crown road.

The Hon. Stephen Kamper, MP Minister for Lands and Property

Schedule 1

Parish – Morisset; County – Northumberland Land District – Gosford; Locality – Wyee Local Government Area – Lake Macquarie

Crown public road at Wyee being part Digary Road, extending approximately 340 metres from the intersection of Hue Hue Road comprising of approximately 6,600m2 as highlighted in red on the diagram below.



Schedule 2

Roads Authority: Lake Macquarie File Ref: 21/04031

[n2024-0174] NSW Government Gazette 2 February 2024

CROWN LAND MANAGEMENT ACT 2016 NOTICE - CROWN LAND TO BE USED OR OCCUPIED FOR OTHER PURPOSE UNDER S 2.18(2)(b)

Pursuant to section 2.18(2)(b) of the Crown Land Management Act 2016, the Crown land specified in Column 2 of the following Schedule is proposed to be used or occupied under a relevant interest granted for the purpose(s) specified in Column 1 of the following Schedule.

The Hon. Stephen Kamper MP Minister for Lands and Property

Column 1

Rail Line, Temporary Site Office, Parking, Storage, Access (relevant interest - Licence 639855)

Column 1

Rail Line, Temporary Site Office, Parking, Storage, Access (relevant interest - Licence 639855)

Column 1

Rail Line, Temporary Site Office, Parking, Storage, Access (relevant interest - Licence 639855)

Column 1

Rail Line, Temporary Site Office, Parking, Storage, Access (relevant interest - Licence 639855)

Column 1

Rail Line, Temporary Site Office, Parking, Storage, Access (relevant interest - Licence 639855)

Column 1

Rail Line, Temporary Site Office, Parking, Storage, Access (relevant interest - Licence 639855)

Column 1

Rail Line, Temporary Site Office, Parking, Storage, Access (relevant interest - Licence 639855)

Schedule

Column 2

Reserve No. 93694

Public Purpose: Future Public Requirements

Notified: 26 September 1980 File Reference: 22/03549#02

Schedule

Column 2

Reserve No. 43452

Public Purpose: Camping, Travelling Stock

Notified: 6 January 1909 File Reference: 22/03549#02

Schedule

Column 2

Reserve No. 560008

Public Purpose: Public Recreation Notified: 6 December 1902 File Reference: 22/03549#02

Schedule

Column 2

Reserve No. 27999

Public Purpose: Travelling Stock

Notified: 16 July 1898 File Reference: 22/03549#02

Schedule

Column 2

Reserve No. 73358 Public Purpose: Generally Notified: 4 November 1949 File Reference: 22/03549#02

Schedule

Column 2

Reserve No. 752564

Public Purpose: Future Public Requirements

Notified: 29 June 2007 File Reference: 22/03549#02

Schedule

Column 2

Reserve No. 1011268

Public Purpose: Future Public Requirements

Notified: 3 February 2006 File Reference: 22/03549#02

Column 1

Rail Line, Temporary Site Office, Parking, Storage, Access (relevant interest - Licence 639855)

Column 1

Rail Line, Temporary Site Office, Parking, Storage, Access (relevant interest - Licence 639855)

Column 1

Rail Line, Temporary Site Office, Parking, Storage, Access (relevant interest - Licence 639855)

Column 1

Rail Line, Temporary Site Office, Parking, Storage, Access (relevant interest - Licence 639855)

Column 1

Rail Line, Temporary Site Office, Parking, Storage, Access (relevant interest - Licence 639855)

Column 1

Rail Line, Temporary Site Office, Parking, Storage, Access (relevant interest - Licence 639855)

Column 1

Rail Line, Temporary Site Office, Parking, Storage, Access (relevant interest - Licence 639855)

Column 1

Rail Line, Temporary Site Office, Parking, Storage, Access (relevant interest - Licence 639855)

Column 1

Rail Line, Temporary Site Office, Parking, Storage, Access (relevant interest - Licence 639855)

Schedule

Column 2

Reserve No. 56146

Public Purpose: Sale or Lease Generally

Notified: 11 May 1923 File Reference: 22/03549#02

Schedule

Column 2

Reserve No. 80126

Public Purpose: Future Public Requirements

Notified: 8 November 1957 File Reference: 22/03549#02

Schedule

Column 2

Reserve No. 44590

Public Purpose: Travelling Stock Notified: 10 November 1909 File Reference: 22/03549#02

Schedule

Column 2

Reserve No. 941

Public Purpose: Travelling Stock Notified: 13 October 1875 File Reference: 22/03549#02

Schedule

Column 2

Reserve No. 44591

Public Purpose: Camping, Water Notified: 10 November 1909 File Reference: 22/03549#02

Schedule

Column 2

Reserve No. 34248

Public Purpose: Travelling Stock Notified: 19 April 1902 File Reference: 22/03549#02

Schedule

Column 2

Reserve No. 83224

Public Purpose: Future Public Requirements

Notified: 9 June 1961 File Reference: 22/03549#02

Schedule

Column 2

Reserve No. 48093 Public Purpose: Travelling Stock Notified: 11 September 1912

File Reference: 22/03549#02

Schedule

Column 2

Reserve No. 23332

Public Purpose: Travelling Stock Notified: 27 November 1895 File Reference: 22/03549#02

Column 1

Rail Line, Temporary Site Office, Parking, Storage, Access (relevant interest - Licence 639855)

Column 1

Rail Line, Temporary Site Office, Parking, Storage, Access (relevant interest - Licence 639855)

Column 1

Rail Line, Temporary Site Office, Parking, Storage, Access (relevant interest - Licence 639855)

Column 1

Rail Line, Temporary Site Office, Parking, Storage, Access (relevant interest - Licence 639855)

Schedule

Column 2

Reserve No. 2335 Public Purpose: Water Notified: 27 November 1895 File Reference: 22/03549#02

Schedule

Column 2

Reserve No. 751492

Public Purpose: Future Public Requirements

Notified: 29 June 2007 File Reference: 22/03549#02

Schedule

Column 2

Reserve No. 3420

Public Purpose: Travelling Stock

Notified: 7 May 1887 File Reference: 22/03549#02

Schedule

Column 2

Reserve No. 887 Public Purpose: Driftway Notified: 11 November 1878 File Reference: 22/03549#02

${\it CROWN LAND MANAGEMENT\ ACT\ 2016} \\ {\it NOTICE-CROWN\ LAND\ TO\ BE\ USED\ OR\ OCCUPIED\ FOR\ OTHER\ PURPOSE\ UNDER\ S\ 2.18(2)(b)}$

Pursuant to section 2.18(2)(b) of the Crown Land Management Act 2016, the Crown land specified in Column 2 of the following Schedule is proposed to be used or occupied under a relevant interest granted for the purpose(s) specified in Column 1 of the following Schedule.

The Hon. Stephen Kamper MP Minister for Lands and Property

Column 1

Dam (relevant interest - Licence 638387) Grazing (relevant interest - Licence 638387) Schedule

Column 2 Reserve No. 1027068

Reserve No. 1027006

Public Purpose: Travelling Stock, Rural Services

Notified: 16-Apr-2010

File Reference: R1027068/PURP001/001

Column 1

Dam (relevant interest - Licence 638387) Grazing (relevant interest - Licence 638387) Schedule

Column 2 Reserve No. 1027048 Public Purpose: Rural Services

Notified: 16-Apr-2010

File Reference: R1027048/PURP001/001

Column 1

Electricity Supply (relevant interest - Licence 643920)

Schedule

Column 2 Reserve No. 56146

Public Purpose: Generally Notified: 11-May-1923

File Reference: R56146/PURP860/001

Column 1

Electricity Supply (relevant interest - Licence 643920)

Schedule Column 2

Reserve No. 1011268

Public Purpose: Future Public Requirements

Notified: 3-Feb-2006

File Reference: R1011268/PURP933/001

Column 1

Electricity Supply (relevant interest - Licence 643920)

Schedule

Column 2

Reserve No. 1012048

Public Purpose: Access And Public Requirements, Tourism Purposes

And Environmental And Heritage Conservation

Notified: 4-Aug-2006

File Reference: R1012048/PURP018/001

Schedule

Column 1

Access (relevant interest - Licence 636719)

Column 2

Reserve No. 50423

Public Purpose: Camping, Travelling Stock

Notified: 16-Dec-1914

File Reference: R50423/PURP001/001

[n2024-0176] NSW Government Gazette 2 February 2024

CROWN LAND MANAGEMENT ACT 2016 NOTICE - CROWN LAND TO BE USED OR OCCUPIED FOR OTHER PURPOSE UNDER S 2.18(2)(b)

Pursuant to section 2.18(2)(b) of the Crown Land Management Act 2016, the Crown land specified in Column 2 of the following Schedule is proposed to be used or occupied under a relevant interest granted for the purpose(s) specified in Column 1 of the following Schedule.

The Hon. Stephen Kamper MP Minister for Lands and Property

Schedule

Column 1

Communication Facilities (relevant interest - Licence 644346) Access (relevant interest - Licence 644346)

Column 2

Reserve No. 28348

Public Purpose: Trigonometrical Purposes

Notified: 15-Oct-1898

File Reference: R28348/PURP003/001

Schedule

Column 1

Communication Facilities (relevant interest - Licence 644348) Access (relevant interest - Licence 644348)

Column 2

Reserve No. 28348

Public Purpose: Trigonometrical Purposes

Notified: 15-Oct-1898

File Reference: R28348/PURP004/001

[n2024-0177] NSW Government Gazette 2 February 2024

CROWN LAND MANAGEMENT ACT 2016 NOTICE - CROWN LAND TO BE USED OR OCCUPIED FOR OTHER PURPOSE UNDER S 2.18(2)(b)

Pursuant to section 2.18(2)(b) of the Crown Land Management Act 2016, the Crown land specified in Column 2 of the following Schedule is proposed to be used or occupied under a relevant interest granted for the purpose(s) specified in Column 1 of the following Schedule.

The Hon. Stephen Kamper MP Minister for Lands and Property

Column 1

Jetty (relevant interest - Licence 632811) Landing/Platform (relevant interest - Licence 632811) Reclamation (relevant interest - Licence 632811) Seawall (relevant interest - Licence 632811)

Schedule

Column 2

Reserve No. 56146 Public Purpose: Generally Notified: 11-May-1923

File Reference: R56146/PURP861/001

Column 1

Jetty (relevant interest - Licence 632811) Landing/Platform (relevant interest - Licence 632811) Reclamation (relevant interest - Licence 632811) Seawall (relevant interest - Licence 632811)

Schedule

Column 2

Reserve No. 1011268

Public Purpose: Future Public Requirements

Notified: 3-Feb-2006

File Reference: R1011268/PURP934/001

Column 1

Concrete Ramp (relevant interest - Licence 634662) Jetty (relevant interest - Licence 634662) Reclamation (relevant interest - Licence 634662) Rock Groyne (relevant interest - Licence 634662) Seawall (relevant interest - Licence 634662)

Berthing Area (relevant interest - Licence 634662)

Schedule

Column 2

Reserve No. 56146 Public Purpose: Generally Notified: 11-May-1923

File Reference: R56146/PURP862/001

Column 1

Berthing Area (relevant interest - Licence 634662) Concrete Ramp (relevant interest - Licence 634662) Jetty (relevant interest - Licence 634662) Reclamation (relevant interest - Licence 634662) Rock Groyne (relevant interest - Licence 634662) Seawall (relevant interest - Licence 634662)

Schedule

Column 2

Reserve No. 1011268

Public Purpose: Future Public Requirements

Notified: 3-Feb-2006

File Reference: R1011268/PURP935/001

Column 1

Berthing Area (relevant interest - Licence 349710) Jetty (relevant interest - Licence 349710) Piles (relevant interest - Licence 349710)

Schedule

Column 2

Reserve No. 56146 Public Purpose: Generally Notified: 11-May-1923

File Reference: R56146/PURP863/001

Column 1

Berthing Area (relevant interest - Licence 349710) Jetty (relevant interest - Licence 349710) Piles (relevant interest - Licence 349710)

Schedule

Column 2

Reserve No. 1011268

Public Purpose: Future Public Requirements

Notified: 3-Feb-2006

File Reference: R1011268/PURP936/001

Schedule

Column 1 Column 2

[n2024-0178] NSW Government Gazette 2 February 2024

Jetty (relevant interest - Licence 623280) Landing/Platform (relevant interest - Licence 623280) Reserve No. 56146 Public Purpose: Generally Notified: 11-May-1923

File Reference: R56146/PURP864/001

Column 1

Jetty (relevant interest - Licence 623280) Landing/Platform (relevant interest - Licence 623280)

Schedule

Column 2

Reserve No. 1011268

Public Purpose: Future Public Requirements

Notified: 3-Feb-2006

File Reference: R1011268/PURP937/001

Sch Column 1

Boatshed (relevant interest - Licence 607750)

Deck (relevant interest - Licence 607750)

Jetty (relevant interest - Licence 607750)

Piles (relevant interest - Licence 607750)

Pontoon (relevant interest - Licence 607750)

Ramp (relevant interest - Licence 607750)

Reclamation (relevant interest - Licence 607750)

Seawall (relevant interest - Licence 607750)

Steps (relevant interest - Licence 607750)

Schedule

Column 2

Reserve No. 56146 Public Purpose: Generally Notified: 11-May-1923

File Reference: R56146/PURP865/001

Column 1

Boatshed (relevant interest - Licence 607750)

Deck (relevant interest - Licence 607750)

Jetty (relevant interest - Licence 607750)

Piles (relevant interest - Licence 607750)

Pontoon (relevant interest - Licence 607750)

Ramp (relevant interest - Licence 607750)

Reclamation (relevant interest - Licence 607750)

Seawall (relevant interest - Licence 607750)

Steps (relevant interest - Licence 607750)

Schedule

Column 2

Reserve No. 1011268

Public Purpose: Future Public Requirements

Notified: 3-Feb-2006

File Reference: R1011268/PURP938/001

CROWN LAND MANAGEMENT ACT 2016 ADDITION TO RESERVED CROWN LAND

Pursuant to section 2.9 of the *Crown Land Management Act 2016*, the Crown land specified in Column 1 of the following Schedule is added to the reserved land specified opposite in Column 2 of the Schedule.

The Hon. Stephen Kamper, MP Minister for Lands and Property

Column 1

Land District: Walgett North Local Government Area: Walgett Locality: Lightning Ridge

Whole Lots:

Lots 1-4 DP 1272765 Lot 1 DP 1260758

And all areas shown cross hatched on diagrams below

Parish Birben County Finch Area: about: 2313.2 hectares File Reference: 15/07009#26

Notes: Does not revoke underlying reserves

Schedule

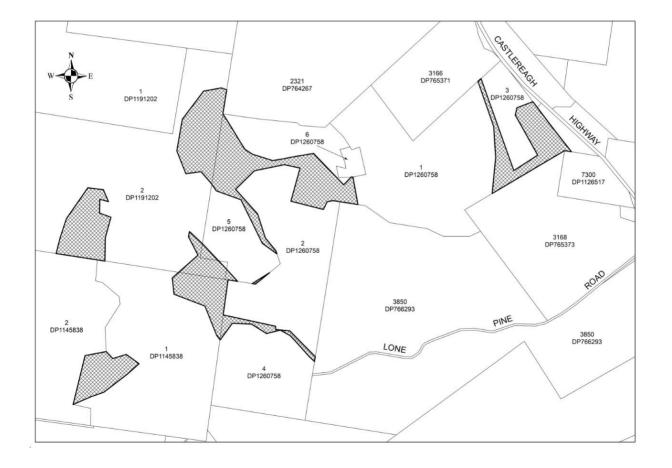
Column 2

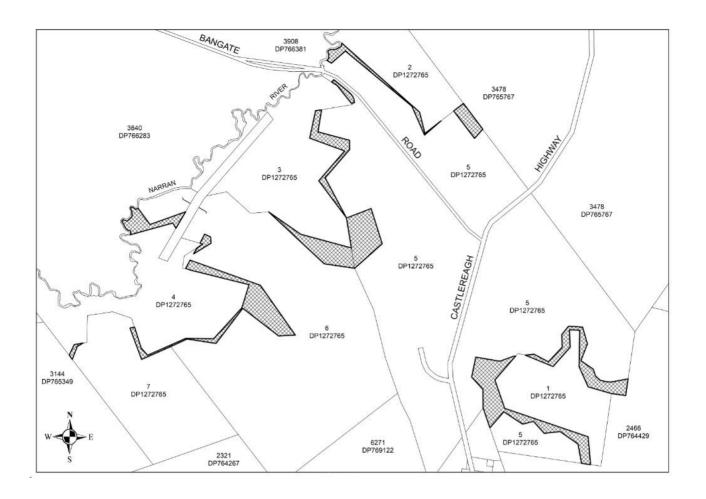
Reserve No. 1024168

Public Purpose: Opal Mining And Exploration And Public Access

Notified: 4-Dec-2009

New Area: about 18,278.11 hectares





CROWN LAND MANAGEMENT ACT 2016 APPOINTMENT OF STATUTORY LAND MANAGER BOARD MEMBERS

Pursuant to clause 4(1) of Schedule 5 to the *Crown Land Management Act 2016*, the persons specified in Column 1 of the Schedule hereunder are appointed, for the terms of office specified in that Column, as board members for the statutory land manager specified opposite in Column 2, which has been appointed as Crown land manager of the land referred to in Column 3 of the Schedule. It is a condition of the appointment that the board member must comply with the Department of Planning, Housing and Infrastructure - Crown Lands *Crown reserve code of conduct: For non-council Crown land managers and commons trusts* (as may be amended or replaced from time to time).

The Hon. Stephen Kamper MP Minister for Lands and Property

Schedule

Column 1 Column 2
Mr Michael Hudson Eumungeri

Eumungerie Recreation Reserve Land

Manager

Column 3

Reserve No. 47512

Purpose:

Public Recreation Notified: 21-Feb-1912

File Reference: SLM/APP853/001

Mr Edward Busbridge

Mrs Carolyn Hudson

Miss Debra Streek

For a term commencing the day of this notice and expiring 04-Sep-2028

CROWN LAND MANAGEMENT ACT 2016 APPOINTMENT OF STATUTORY LAND MANAGER BOARD MEMBERS

Pursuant to clause 4(1) of Schedule 5 to the *Crown Land Management Act 2016*, the persons specified in Column 1 of the Schedule hereunder are appointed, for the terms of office specified in that Column, as board members for the statutory land manager specified opposite in Column 2, which has been appointed as Crown land manager of the land referred to in Column 3 of the Schedule. It is a condition of the appointment that the board member must comply with the Department of Planning, Housing and Infrastructure - Crown Lands *Crown reserve code of conduct: For non-council Crown land managers and commons trusts* (as may be amended or replaced from time to time).

Weethalle War Memorial Hall Land

Manager

The Hon. Stephen Kamper MP Minister for Lands and Property

Schedule Column 1 Column 2

Mr Brian George Johnson

Mrs Diane Maree Studholme

Ms Nina Susanne Waldron

For a term commencing the date of this notice and expiring 19-Jan-2026

Column 3

Reserve No. 85212

Purpose: Hall

War Memorial Notified: 29-Jan-1965

Reserve No. 559018

Purpose: Public Hall

Notified: 23-Nov-1934

File Reference: SLM/APP834/001

CROWN LAND MANAGEMENT ACT 2016 REVOCATION OF RESERVE OF CROWN LAND

Pursuant to section 2.11 of the *Crown Land Management Act 2016*, the reservation of Crown land specified in Column 1 of the following Schedule is revoked to the extent specified opposite in Column 2 of the Schedule.

The Hon. Stephen Kamper MP Minister for Lands and Property

Schedule

Column 1
Land District: Cooma

Local Government Area: Snowy Monaro Regional

Locality: Ingebirah Reserve No. 92161

Public Purpose: Future Public Requirements

Notified: 18-Apr-1980

File Reference: R92161 (1040292)/REV001/001

Column 2

The whole being

Whole Lots: Lots 14-15 DP 756695

Parish Grose County Wallace

Area: about 461.76 hectares

[n2024-0181] NSW Government Gazette 2 February 2024